



500 Capitol Mall, Suite 1600 Sacramento, California 95814 main 916,447,0700 fax 916,447,4781 www.stocl.com

MELISSA A. FOSTER Direct (916) 319-4673 mafoster@stoel.com

December 11, 2012

VIA EMAIL

Ms. Felicia Miller, Siting Project Manager California Energy Commission 1516 Ninth Street Sacramento, CA 95814

Re: Huntington Beach Energy Project (12-AFC-02) Applicant's Supplemental Data Response to Data Request #68 (Visual)

Dear Ms. Miller:

On November 16, 2012, Applicant AES Southland Development, LLC's consultant, Thomas Priestly (CH2M Hill, Inc.) received a telephone call from California Energy Commission Staff, Jeanine Hinde. Specifically, Ms. Hinde had questions related to figures the Applicant submitted in response to Data Request #68. In response to Ms. Hinde's inquiries, enclosed herein for docketing, please find a new figure (Figure DR68-1) and revised Figures 5.13-1a and 5.13-1b. Due to file size limitations, these documents will be served to all parties pursuant to the enclosed Proof of Service.

Respectfully submitted,

Melissa A. Foster

MAF:jmw Enclosure cc: Proof of Service List

Supplemental Data Response to Visual Resources DR68

BACKGROUND

Telephone call from Jeanine Hinde, California Energy Commission, to Thomas Priestley, CH2M HILL, on November 16, 2012 (1:00 PM), regarding questions she had related to Figures 5.13-1a R1 and 5.13-1b R1 that were submitted in response to Data Request 68 (part of Data Response Set 1a) docketed on November 2, 2012.

INFORMAL DATA REQUEST

2. In reviewing these two map figures, the location of Viewpoint 1, the point from which the photo of the view toward the proposed parking area at the Alamitos Generating Station had been taken, was difficult to find. This viewpoint was shown on both figures on a small inset map. Ms. Hinde indicated that these small inset maps did not provide her with the information she needed to understand the location of this viewpoint and its relationship to its surroundings, and that she would like a map figure that zooms in on this location to show it in more detail. Additionally, on Figures 5.13-1a R1 and 5.13-1b R1, the labeling of the arrows for Viewpoint 2 and KOP 4 appeared to have been reversed.

Response:

A new figure, Figure DR68-1, which is a map on an air photo base, has been prepared to provide a close-up of the location from Viewpoint 1, the point from which the photo was taken that was used in the AFC (Figure 5.13-2) to depict the view of the area on the Alamitos Generating Station site that will be used for construction parking.

Additionally, a Google Earth kmz was provided via email to Ms. Hinde on November 16, 2012 (1:48 PM), showing the viewpoint's precise location (see Attachment DR68-1).

Figures 5.13-1a R1 and 5.13-1b R1 have been modified to correct the labeling of the arrows for Viewpoint 2 and KOP 4, which were inadvertently reversed in the original responses. The revised figures are attached as Figures 5.13-1a R2 and 5.13-1b R2.

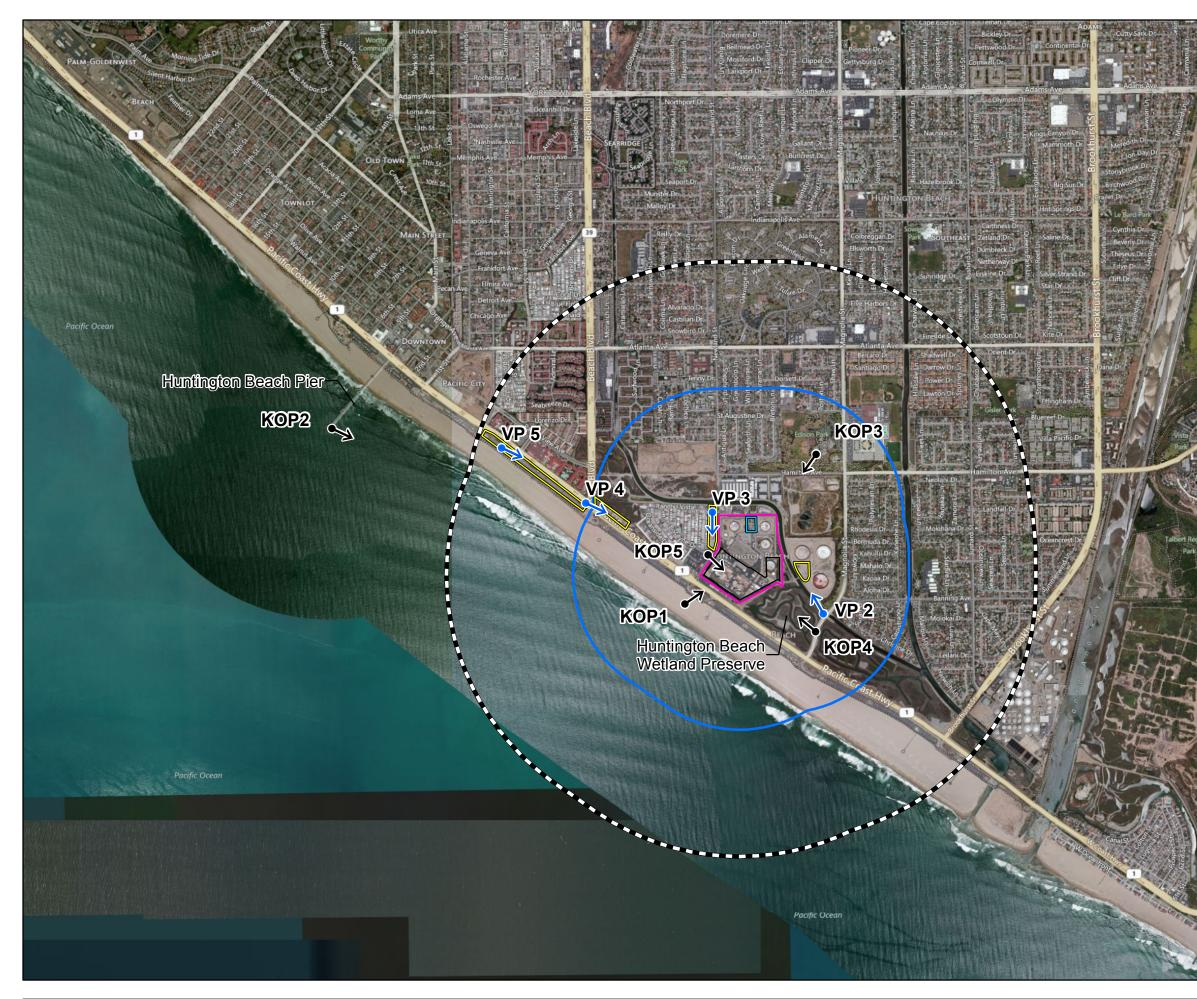


Viewpoint (VP)

Ν

AES Huntington Beach Offsite Generating Station

Figure DR68-1 Location of Viewpoint 1 Offsite Construction Parking Area at Alamitos Generating Station AES Huntington Beach Energy Project Huntington Beach, California





Legend

Key Observation Point (KOP)

Viewpoint (VP)

AES Huntington Beach Generating Station

AES Huntington Beach Energy Project

Offsite Construction Parking

Onsite Construction Parking

0.5-Mile Radius From Project Site

1-Mile Radius From Project Site

Imagery Source: USGS 7.5 Minute Quadrangle http://goto.arcgisonline.com/maps/USA_Topo_Maps

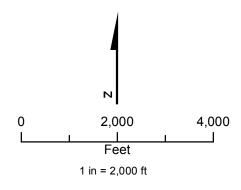
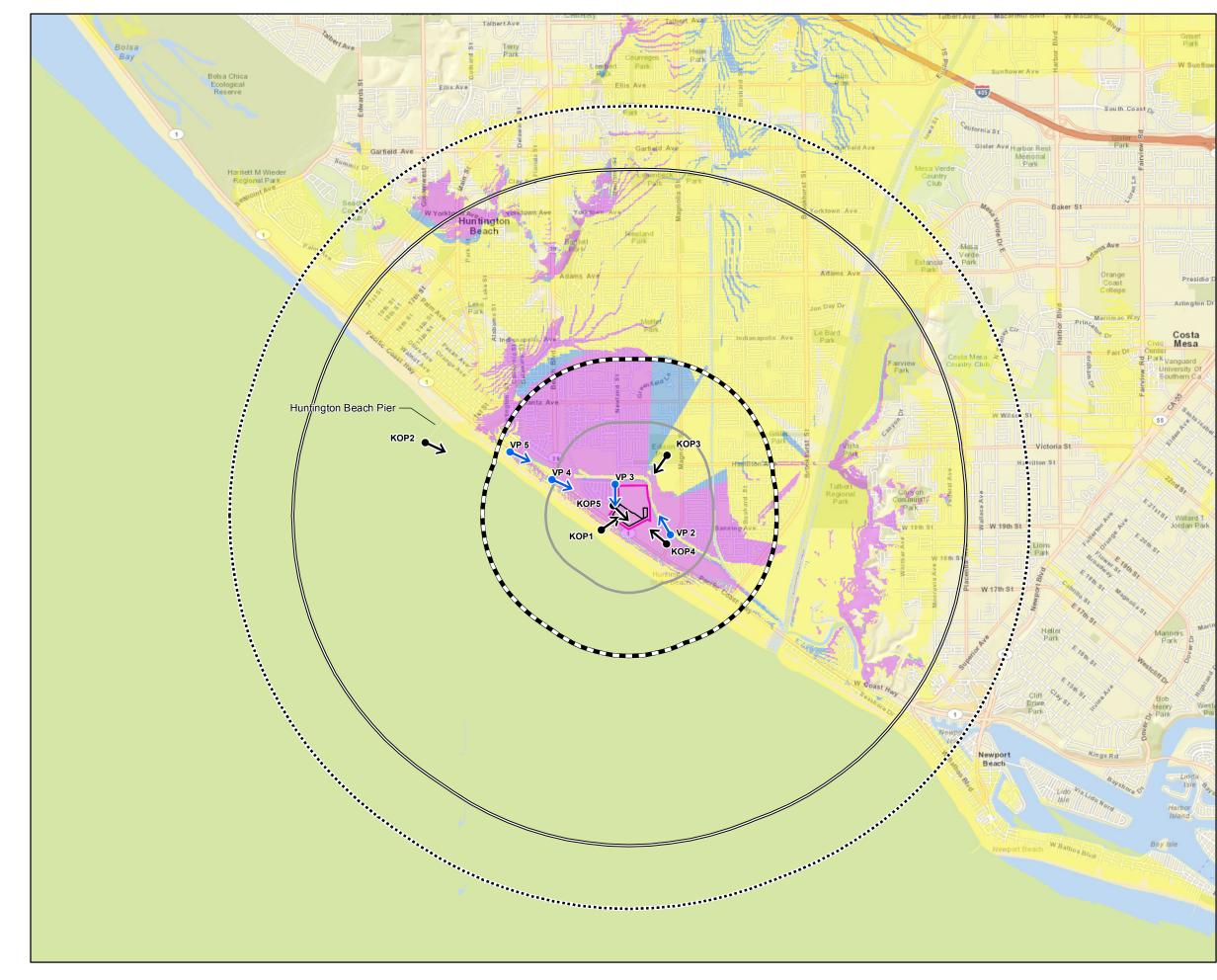
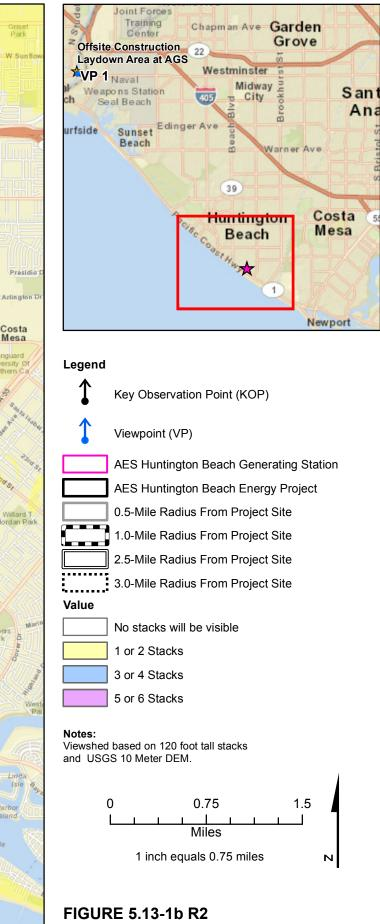


FIGURE 5.13-1a R2 **Project Site and Locations of** Viewpoints and KOPs

AES Huntington Beach Energy Project Huntington Beach, California





Project Viewshed

AES Huntington Beach Energy Project Huntington Beach, California

Attachment DR68-1 Records of Conversation

CH2MHILL® TELEPHONE CONVERSATION RECORD

Call To: Thomas Priestley, CH2M HILL

Phone No.: (916) 651-3755	Date: 11/16/2012
Call From: Jeannine Hinde, CEC	Time: 1:00 pm
Message Taken By: Thomas Priestley	

Subject: AES Huntington Beach Data Request 68

Project No.: 458993

Jennifer Hinde of the CEC staff called me to discuss questions she had related to Figures 5.13-1a R1 and 5.13-1b R1 that had been submitted in response to Data Request 68 as a part of Data Response Set 1a that had been filed on November 2, 2012.

The first issue she raised was that in reviewing these two map figures, she couldn't find the location of Viewpoint 1, the point from which the photo of the view toward the proposed parking area at the Alamitos Generating Station had been taken. I pointed out to her that this viewpoint was shown on both figures on a small inset map. She indicated that these small inset maps did not provide her with the information she needed to understand the location of this viewpoint and its relationship to its surroundings, and that she would like a map figure that zooms in on this location to show it in more detail. In addition to agreeing to provide Jeannine the additional map figure she requested, to provide her with an immediate response to her desire to learn more about the location of Viewpoint 1, I indicated to her that after our call, I would send her a Google Earth kmz that would provide her with the viewpoint's precise location. I e-mailed this kmz to Jeannine after the call, at 1:48.

Jeannine also pointed out that on Figures 5.13-1a R1 and 5.13-1b R1, the labeling of the arrows for Viewpoint 2 and KOP 4 appeared to have been reversed. I confirmed that she was correct in this assessment and indicated that we would provide her with revised versions of the two figures on which this error had been corrected.

1

Hello Tom,

Thanks again for your time in going over my questions on the HBEP visual resources graphics.

Here is my contact info:

Jeanine Hinde Planner II California Energy Commission Siting, Transmission, and Environmental Protection Division 1516 9th Street, MS 40 Sacramento, CA 95814 Jeanine.Hinde@energy.ca.gov Tele Direct: (916) 651-3755

From:	Hinde, Jeanine@Energy
То:	Priestley, Tom/LAC
Cc:	Flores, David@Energy
Subject:	RE: Google Earth Placemark: Viewpoint 1 - Laydown Area at Alamitos Power Plant.kmz
Date:	Friday, November 16, 2012 2:39:16 PM

Tom,

I meant to ask about your availability for an early December site visit to view the HBEP project site and surrounding area and the KOP locations. I'm copying Dave Flores as he will also attend. We are proposing Wednesday, December 5. Please let me know whether that date would work for you.

Candace Hill will also attend as the staff member preparing the traffic and transportation analysis for the project.

Thank you again, Jeanine

-----Original Message-----From: Tom.Priestley@CH2M.com [mailto:Tom.Priestley@CH2M.com] Sent: Friday, November 16, 2012 1:48 PM To: Hinde, Jeanine@Energy Subject: Google Earth Placemark: Viewpoint 1 - Laydown Area at Alamitos Power Plant.kmz

Jeannine,

Attached is the kmz for Viewpoint 1, the view toward the construction laydown area at the Alamitos Power Plant.

Tom Priestley

Google Earth streams the world over wired and wireless networks enabling users to virtually go anywhere on the planet and see places in photographic detail. This is not like any map you have ever seen. This is a 3D model of the real world, based on real satellite images combined with maps, guides to restaurants, hotels, entertainment, businesses and more. You can zoom from space to street level instantly and then pan or jump from place to place, city to city, even country to country.

Get Google Earth. Put the world in perspective.

(<u>http://earth.google.com</u>)

Robert,

Here is the e-mail I sent to Jeannine with the kmz for the location of the photo of the view toward the proposed laydown area on the Alamitos site.

Tom

-----Original Message-----From: Priestley, Tom/LAC Sent: Friday, November 16, 2012 4:48 PM To: 'Hinde, Jeanine@Energy' Subject: Google Earth Placemark: Viewpoint 1 - Laydown Area at Alamitos Power Plant.kmz

Jeannine,

Attached is the kmz for Viewpoint 1, the view toward the construction laydown area at the Alamitos Power Plant.

Tom Priestley

Google Earth streams the world over wired and wireless networks enabling users to virtually go anywhere on the planet and see places in photographic detail. This is not like any map you have ever seen. This is a 3D model of the real world, based on real satellite images combined with maps, guides to restaurants, hotels, entertainment, businesses and more. You can zoom from space to street level instantly and then pan or jump from place to place, city to city, even country to country.

Get Google Earth. Put the world in perspective.

(http://earth.google.com)

From:	Hinde, Jeanine@Energy
To:	Priestley, Tom/LAC
Cc:	Flores, David@Energy; Mason, Robert/SCO
Subject:	RE: Google Earth Placemark: Viewpoint 1 - Laydown Area at Alamitos Power Plant.kmz
Date:	Thursday, November 29, 2012 9:58:18 AM

Tom,

That all sounds good. I look forward to talking with you soon.

Jeanine

-----Original Message-----From: Tom.Priestley@CH2M.com [mailto:Tom.Priestley@CH2M.com] Sent: Thursday, November 29, 2012 9:04 AM To: Hinde, Jeanine@Energy Cc: Flores, David@Energy; Robert.Mason@CH2M.com Subject: RE: Google Earth Placemark: Viewpoint 1 - Laydown Area at Alamitos Power Plant.kmz

Jeanine,

I am back from my week on the East Coast, and am getting caught up on the loose ends on my various projects.

The revisions to the figures that you requested are underway, and we will be docketing the revised figures shortly.

My apologies for not closing the loop with you sooner on the site visit. I wasn't able to get back to you right away because I am not authorized to make plans for these kinds of visits with CEC Staff. I passed your request on to my project manager, and he will be coordinating with Felicia Miller to make the arrangements for the visit. I look forward to meeting you in Huntington Beach sometime soon.

Tom

-----Original Message-----From: Hinde, Jeanine@Energy [mailto:Jeanine.Hinde@energy.ca.gov] Sent: Friday, November 16, 2012 2:39 PM To: Priestley, Tom/LAC Cc: Flores, David@Energy Subject: RE: Google Earth Placemark: Viewpoint 1 - Laydown Area at Alamitos Power Plant.kmz

Tom,

I meant to ask about your availability for an early December site visit to view the HBEP project site and surrounding area and the KOP locations. I'm copying Dave Flores as he will also attend. We are proposing Wednesday, December 5. Please let me know whether that date would work for you.

Candace Hill will also attend as the staff member preparing the traffic and transportation analysis for the project.

Thank you again, Jeanine

-----Original Message-----

From: Tom.Priestley@CH2M.com [mailto:Tom.Priestley@CH2M.com] Sent: Friday, November 16, 2012 1:48 PM To: Hinde, Jeanine@Energy Subject: Google Earth Placemark: Viewpoint 1 - Laydown Area at Alamitos Power Plant.kmz

Jeannine,

Attached is the kmz for Viewpoint 1, the view toward the construction laydown area at the Alamitos Power Plant.

Tom Priestley

Google Earth streams the world over wired and wireless networks enabling users to virtually go anywhere on the planet and see places in photographic detail. This is not like any map you have ever seen. This is a 3D model of the real world, based on real satellite images combined with maps, guides to restaurants, hotels, entertainment, businesses and more. You can zoom from space to street level instantly and then pan or jump from place to place, city to city, even country to country.

Get Google Earth. Put the world in perspective.

(http://earth.google.com)



BEFORE THE ENERGY RESOURCES CONSERVATION AND DEVELOPMENT COMMISSION OF THE STATE OF CALIFORNIA 1516 NINTH STREET, SACRAMENTO, CA 95814 1-800-822-6228 – WWW.ENERGY.CA.GOV

APPLICATION FOR CERTIFICATION FOR THE HUNTINGTON BEACH ENERGY PROJECT

APPLICANT

Stephen O'Kane AES Southland, LLC 690 Studebaker Road Long Beach, CA 90803 Stephen.Okane@aes.com

Jennifer Didlo AES Southland LLC 690 Studebaker Road Long Beach, CA 90803 Jennifer.Didlo@aes.com

APPLICANT'S CONSULTANT

Robert Mason, Project Manager CH2MHill 6 Hutton Centre Drive, Suite 700 Santa Ana, CA 92707 Robert.Mason@CH2M.com

COUNSEL FOR APPLICANT

Melissa A. Foster Stoel Rives, LLP 500 Capitol Mall, Suite 1600 Sacramento, CA 95814 mafoster@stoel.com

John A. McKinsey, Esq. Stoel Rives, LLP 500 Capitol Mall, Suite 1600 Sacramento, CA 95814 jamckinsey@stoel.com

INTERVENOR

Jason Pyle 9071 Kapaa Drive Huntington Beach, CA 92646 jasonpyle@me.com

INTERESTED AGENCIES

California ISO e-recipient@caiso.com Tom Luster California Coastal Commission 45 Fremont Street, Suite 2000 San Francisco, CA 94105-2219 <u>tluster@coastal.ca.gov</u>

Brian Ketterer California State Parks Huntington State Beach 21601 Pacific Coast Highway Huntington Beach, CA 92646 <u>bketterer@parks.ca.gov</u>

Jane James Scott Hess City of Huntington Beach Planning & Bldg. Department 2000 Main Street, 3rd floor Huntington Beach, CA 92648 jjames@surfcity-hb.org shess@surfcity-hb.org

Cathy Fikes Johanna Stephenson City of Huntington Beach City Council 2000 Main Street, 4rd floor Huntington Beach, CA 92648 <u>cfikes@surfcity-hb.org</u> johanna.stephenson@surfcity-hb.org

Gary Stewart Santa Ana Regional Water Quality Board 3737 Main Street, Suite 500 Riverside, CA 92501-3339 gstewart@waterboards.ca.gov

ENERGY COMMISSION -DECISIONMAKERS

ANDREW MCALLISTER Commissioner and Presiding Member andrew.mcallister@energy.ca.gov

Docket No. 12-AFC-02 (Revised 10/08/12

KAREN DOUGLAS Commissioner and Associate Member karen.douglas@energy.ca.gov

Raoul Renaud Hearing Adviser raoul.renaud@energy.ca.gov

Eileen Allen Commissioners' Technical Advisor for Facility Siting eileen.allen@energy.ca.gov

David Hungerford Advisor to Commissioner McAllister david.hungerford@energy.ca.gov

*Pat Saxton Advisor to Commissioner McAllister <u>patrick.saxton@energy.ca.gov</u>

Galen Lemei Jennifer Nelson Advisors to Commissioner Douglas galen.lemei@energy.ca.gov jennifer.nelson@energy.ca.gov

ENERGY COMMISSION - STAFF

Felicia Miller Project Manager felicia.miller@energy.ca.gov

Kevin W. Bell Staff Counsel Kevin.W.Bell@energy.ca.gov

ENERGY COMMISSION – PUBLIC ADVISER Jennifer Jennings Public Adviser's Office publicadviser@energy.ca.gov

DECLARATION OF SERVICE

I, Judith M. Warmuth, declare that on December 11, 2012, I served and filed a copy of the attached Applicant's Supplemental Data Response to Data Request #68 (Visual) dated December 11, 2012. This document is accompanied by the most recent Proof of Service list, located on the web page for this project at: http://www.energy.ca.gov/sitingcases/huntington_beach_energy/index.html.

The document has been sent to the other parties in this proceeding (as shown on the Proof of Service list) and to the Commission's Docket Unit or Chief Counsel, as appropriate, in the following manner:

(Check all that Apply)

For service to all other parties:

- Served electronically to all e-mail addresses on the Proof of Service list;
- X Served by delivering on this date, either personally, or for mailing with the U.S. Postal Service with firstclass postage thereon fully prepaid, to the name and address of the person served, for mailing that same day in the ordinary course of business; that the envelope was sealed and placed for collection and mailing on that date to those addresses marked *"hard copy required" or where no e-mail address is provided.

AND

For filing with the Docket Unit at the Energy Commission:

- X by personally delivering one electronic copy and one hard copy to the address below to the Docket Unit; OR
- by depositing an original and 12 paper copies in the mail with the U.S. Postal Service with first class postage thereon fully prepaid, as follows:

CALIFORNIA ENERGY COMMISSION - DOCKET UNIT Attn: Docket No. 12-AFC-02

1516 Ninth Street, MS-4 Sacramento, CA 95814-5512 docket@energy.ca.gov

OR, if filing a Petition for Reconsideration of Decision or Order pursuant to Title 20, § 1720:

Served by delivering on this date one electronic copy by e-mail, and an original paper copy to the Chief Counsel at the following address, either personally, or for mailing with the U.S. Postal Service with first class postage thereon fully prepaid:

> California Energy Commission Michael J. Levy, Chief Counsel 1516 Ninth Street MS-14 Sacramento, CA 95814 michael.levy@energy.ca.gov

I declare under penalty of perjury under the laws of the State of California that the foregoing is true and correct, that I am employed in the county where this mailing occurred, and that I am over the age of 18 years and not a party to the proceeding.

M. Met

JUDITH M. WARMUT