From:	Felicia Miller
To:	Docket Optical System
Date:	4/5/2010 1:35 PM
Subject:	Fwd: A2PP - PG&E Gas Pipeline Revised Figure
Attachments:	GGS_Habitat_NGLine_032910.pdf; GGS_Habitat_NGLine_032910.pdf; GGS_Habitat_N
	GLine_032910.pdf

>>> "Susan Strachan" <strachan@dcn.org> 3/30/2010 5:24 PM >>>

Hi All –

Attached is the revised figure of the PG&E gas pipeline which shows where the pipeline reinforcement will end. It is outside of GGS habitat. Please let me know if you have any questions. Thanks.

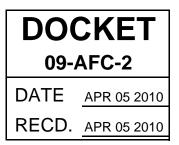
Susan Strachan Strachan Consulting strachan@dcn.org 530-220-7038 c 530-757-7038 o

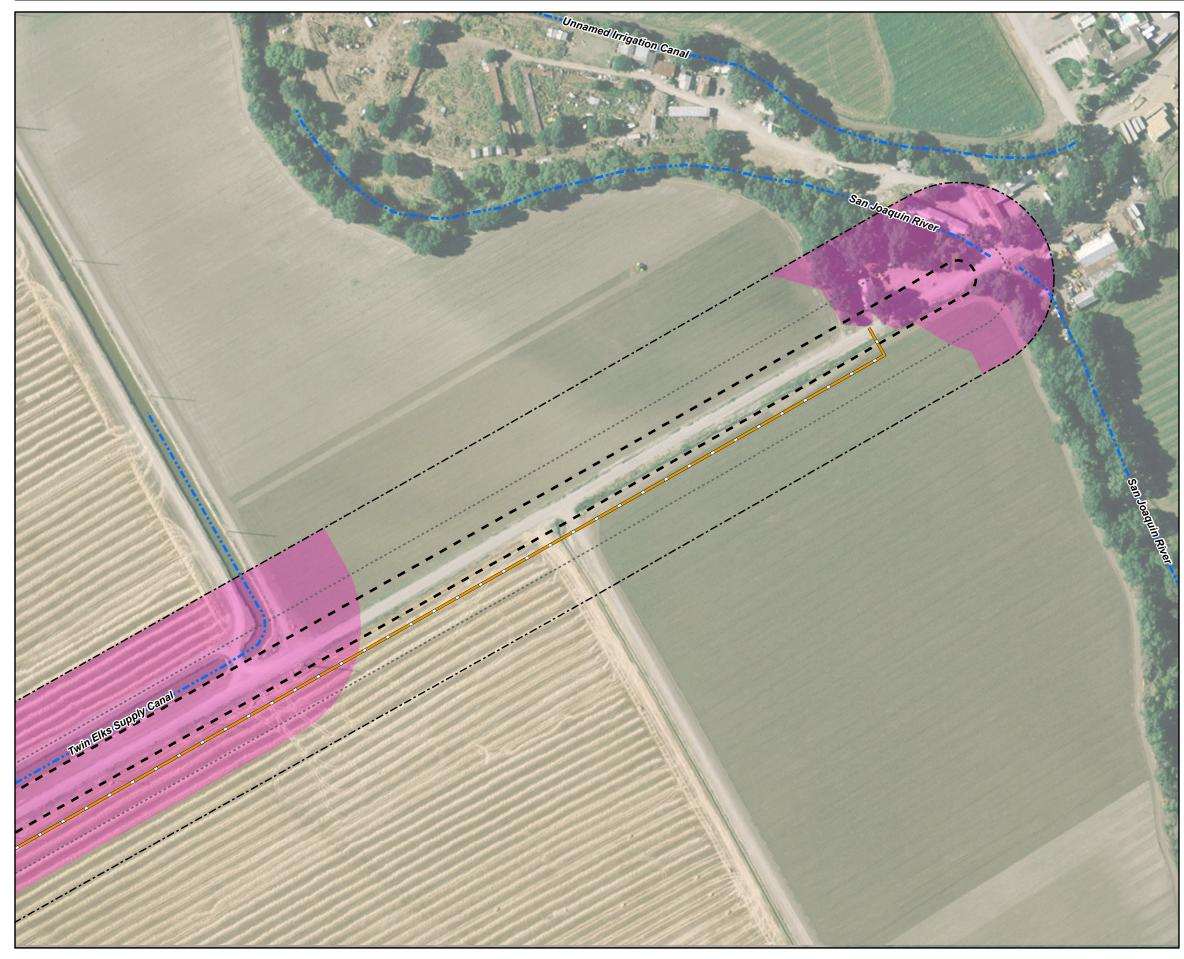
From:<u>Bridget.Canty@CH2M.com [mailto:Bridget.Canty@CH2M.com]</u> Sent: Tuesday, March 30, 2010 4:52 PM To: <u>strachan@dcn.org</u> Cc: <u>Sarah.Madams@CH2M.com</u> Subject: FW: A2PP - land boundaries

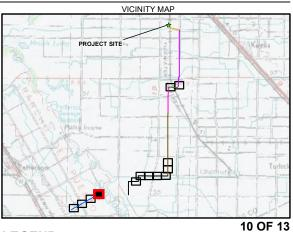
Susan – See the attached Prune Ave section that shows the PG&E line ending outside of the GGS habitat! Please share with Felicia and Dave.

**Bridget Canty** 

Assoc. Project Manager & Ecologist | CH2M HILL | office/mobile: 831.430.6326 | fax: 510-622-9030







## LEGEND

- RED-TAILED HAWK NEST SIGHTING
- UNIDENTIFIED NEST IN TREE
- DETENTION POND
- DRAINAGE PIPE
- POOL/PUDDLES
- ----- PREFFERED ALIGNMENT

GAS PIPELINE PROJECT BOUNDARY 200 FOOT STUDY CORRIDOR 175 FOOT CONSTRUCTION CORRIDOR

ZLAYDOWN AREA

PROJECT SITE

GIANT GARTER SNAKE (GGS) MARGINAL HABITAT

## EXISTING LAND USE

CORRIDOR CONSTRICTED (CC) DAIRY FARM (DF) FARM (FARM) INDUSTRIAL (IND) RESIDENTIAL (RES)

Giant Garter Snake (GGS) Marginal Habitat Area within the 75 Foot Construction Corridor Pages 10 to 12: 9.37 acres

## Notes: 1. Field Biological Surveys, 2009.

This map was compiled from various scale source data and maps and is intended for use as only an approximate representation of actual locations.

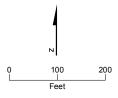


FIGURE 10 GIANT GARTER SNAKE HABITAT WITHIN THE CONSTRUCTION CORRIDOR

ALMOND 2 POWER PLANT CERES, CALIFORNIA

CH2MHILL