DOCKETED	
Docket Number:	23-OPT-01
Project Title:	Fountain Wind Project
TN #:	250712
Document Title:	LU-002_LandUses1mile
Description:	N/A
Filer:	Caitlin Barns
Organization:	Stantec Consulting Services, Inc.
Submitter Role:	Applicant Consultant
Submission Date:	6/22/2023 12:06:30 PM
Docketed Date:	6/22/2023

Fountain Wind Project Response to CEC Data Request LU-002

Follow-up Data Request LU-002:

The information submitted is incomplete. TN 250283 (LU-02_LandUse) and TN 250448 (land_use_fwp_responses) are not adequate responses to the Warren-Alquist Act Siting Regulations Appendix B (g)(3)(A) and Appendix B (g)(3)(A)(i).

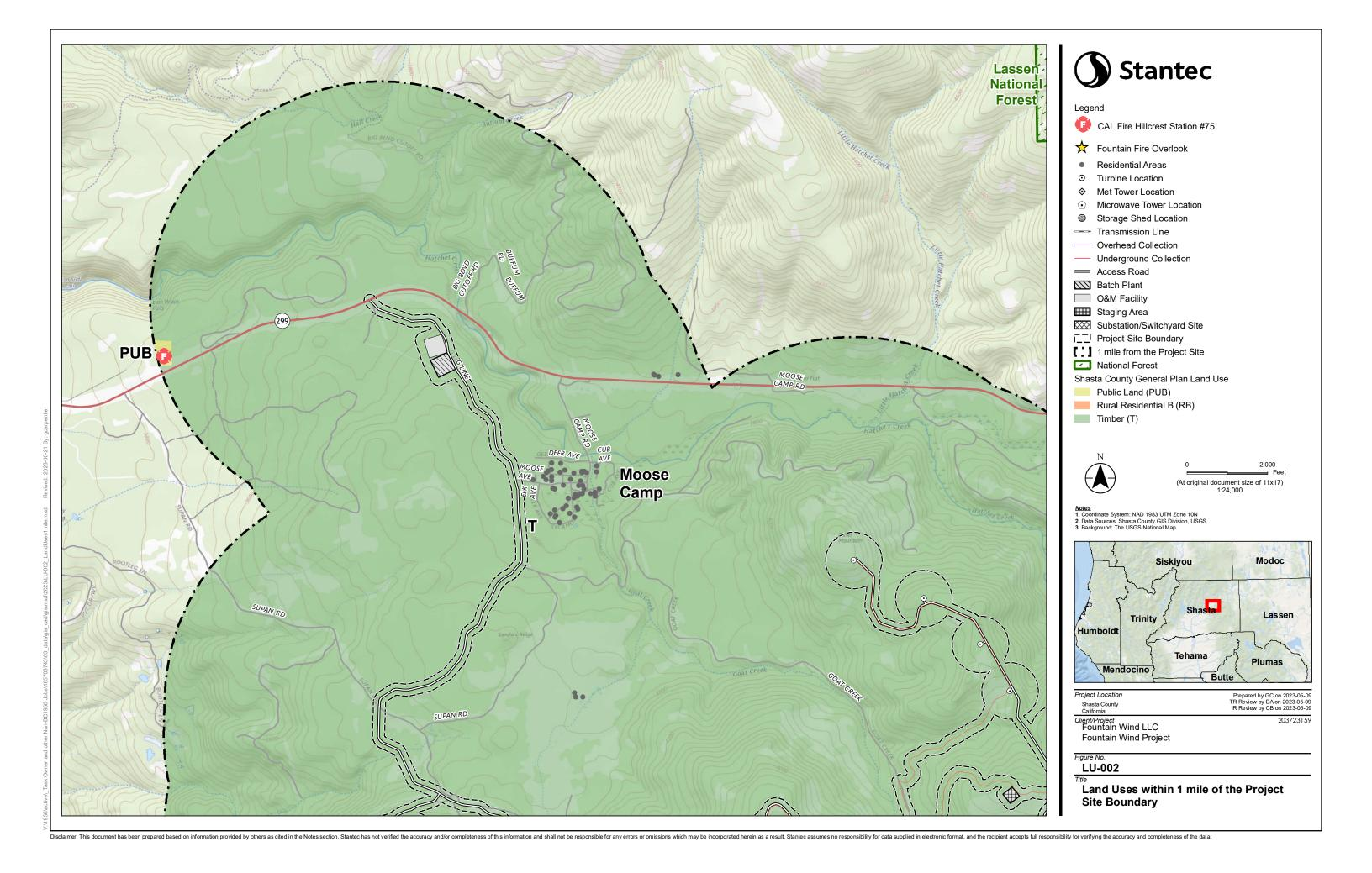
The specific information still needed is:

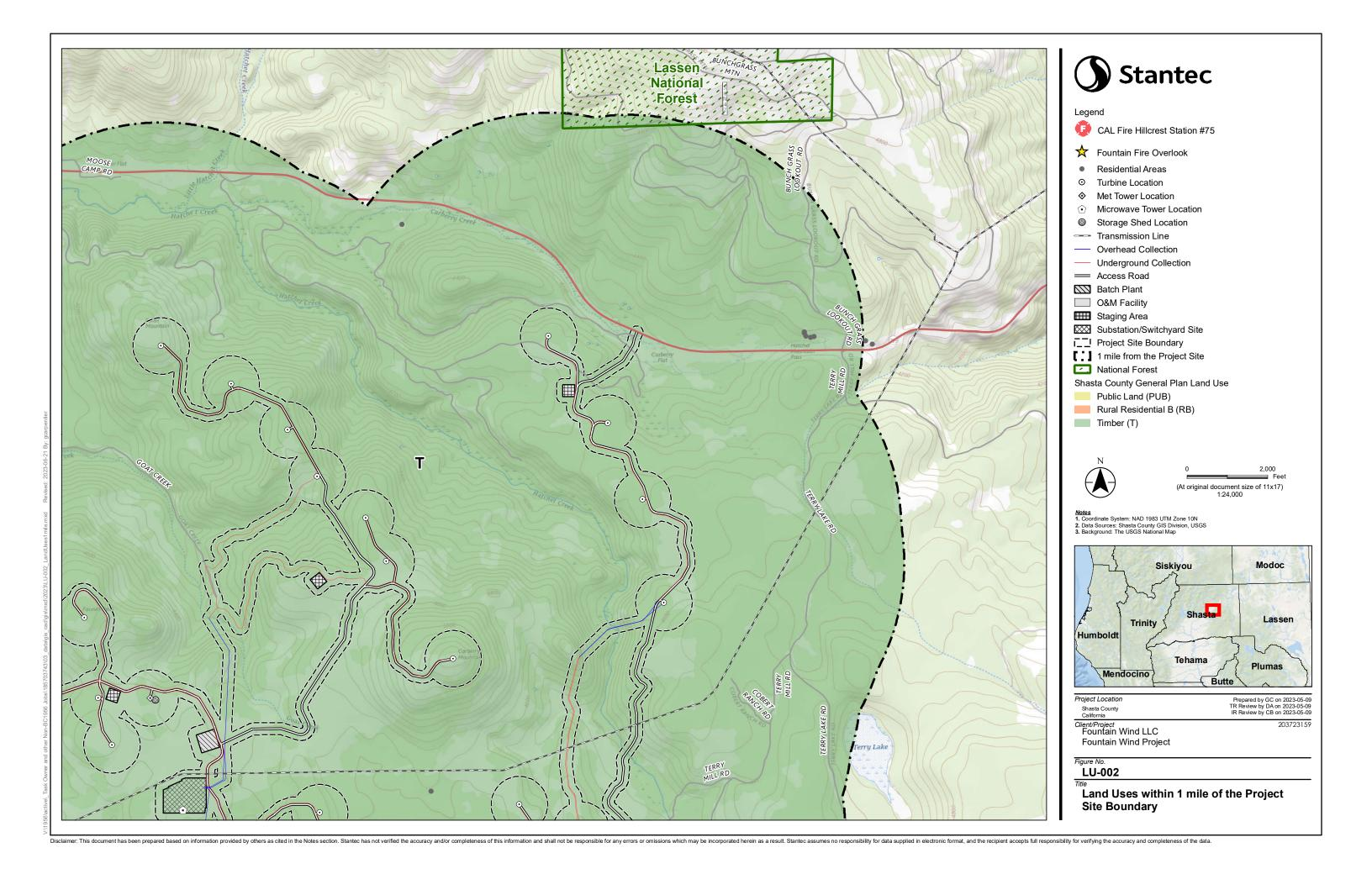
- --The Project Site Boundary (i.e., the boundary that encompasses all project activities).
- --The 1-mile buffer from the specific proposed Project Site Boundary, as required by the Warren-Alquist Act Siting Regulation Appendix B (g)(3)(A). The "buffer" illustrated in TN 250283 is not accurately shown as extending 1-mile from the project boundary. Note that a "project area" is not a specific project site boundary. The Applicant needs to provide the specific boundary upon which the Project would be sited to allow for CEQA impact analysis.
- --The location of zoning designations that are identified in the figure legend for TN 250283 (i.e., Rural Residential is shown in the legend but is missing on the figure).
- --Per the Warren-Alquist Act Siting Regulation Appendix B (g)(3)(A)(i), a discussion of existing physical land uses within the Project Site Boundary and 1-mile buffer area that include "residential, commercial, industrial, recreational, scenic, agricultural, natural resource protection, natural resource extraction, educational, religious, cultural, and historic areas, and any other area of unique land uses." This discussion must include a description of the total numbers and locations of any existing residences; recreation facilities such as parks & trails; schools; commercial/retail sites; industrial uses or other land uses. Note that land use designations (i.e., general plan and zoning) are not the same as existing physical land uses currently occurring on the project site.

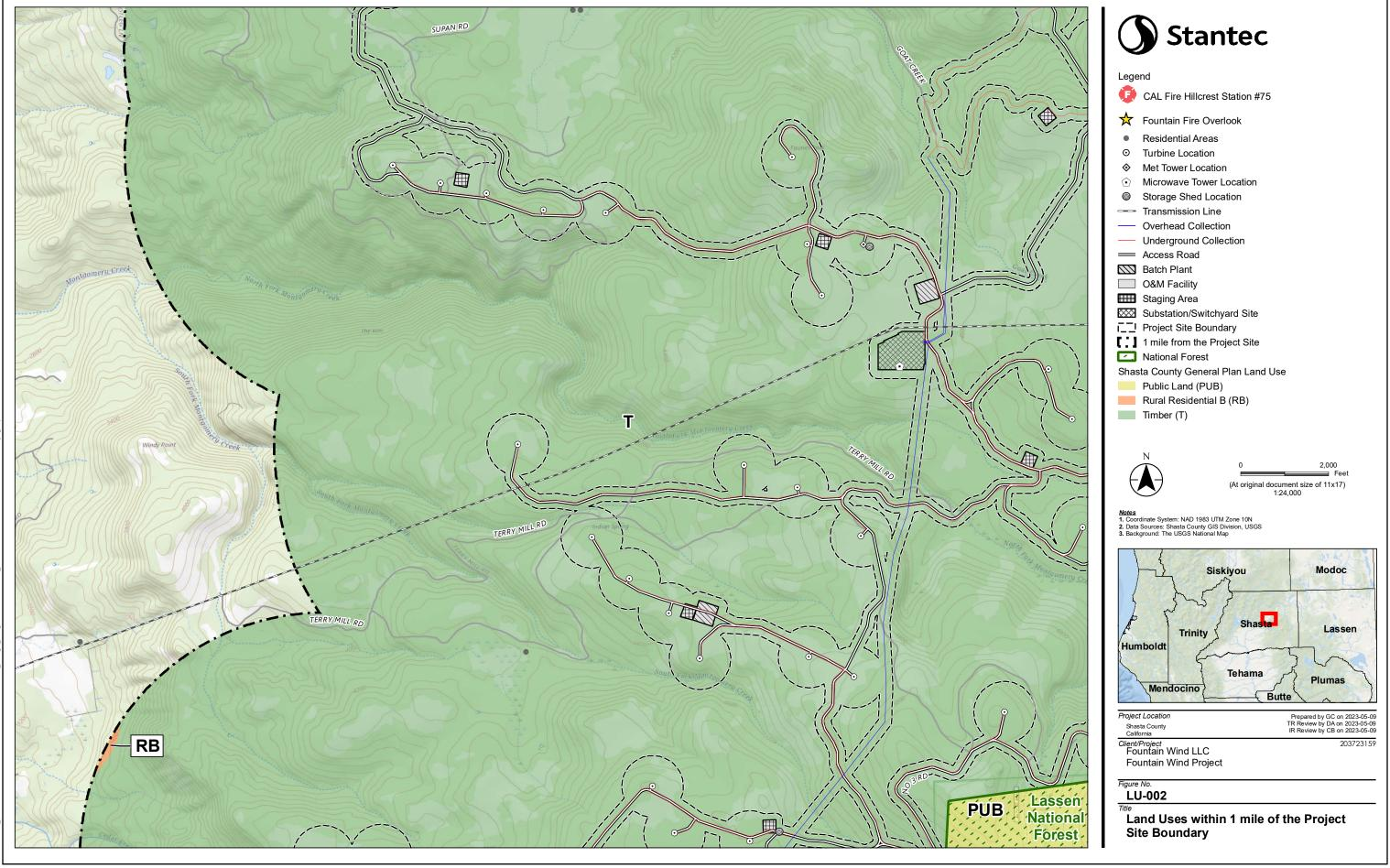
Data Response LU-002:

See revised figure LU-002. The Project Site Boundary includes all project features and all areas in which ground disturbing activities could potentially occur, and the associated construction and maintenance corridors and is depicted on Figure LU-002. Appendix B does not require an applicant to provide the total numbers of existing residences but the Applicant nonetheless estimates that there are approximately 50 rooftops that may be houses in the second home community of Moose Camp, and an additional 15 or so scattered throughout the 1-mile buffer. The remaining physical land uses are included in the table below.

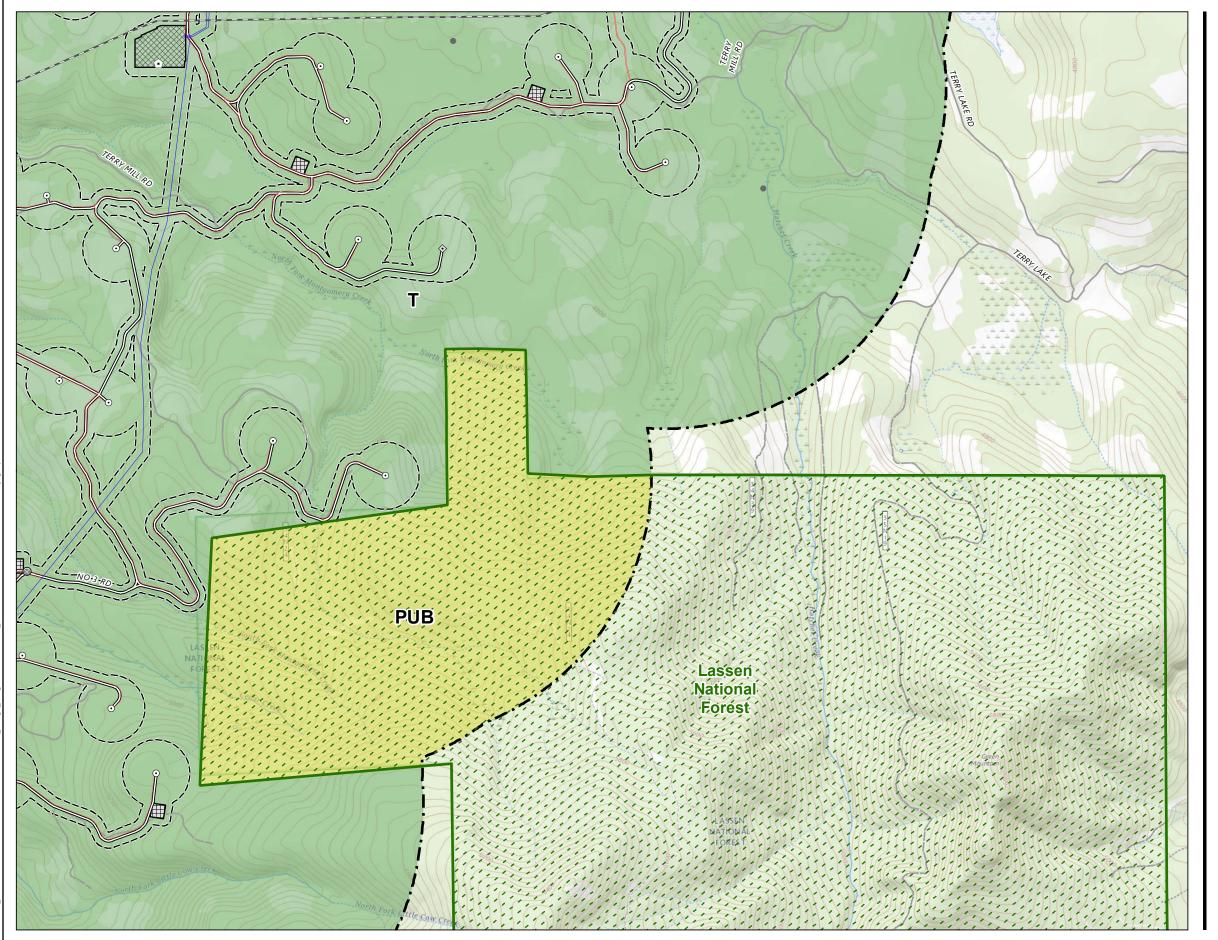
Item	Corresponding Map Location
Residential	Moose Camp (approx 50 residences); other residential
	areas; land zoned rural residential "B"
Commercial	Land zoned for timber
Industrial	none
Recreational	Lassen National Forest
Scenic	Lassen National Forest; Fountain Fire Overlook
Agricultural	none
Natural resource protection	Lassen National Forest; CAL Fire Hillcrest Station #75
Natural resource extraction	Land zoned for timber
Educational	none
Religious	none
Cultural	none
Historic	none
Other unique land use	none







Disclaimer: This document has been prepared based on information provided by others as cited in the Notes section. Stantec has not verified the accuracy and/or completeness of this information and shall not be responsibility for data supplied in electronic format, and the recipient accepts full responsibility for verifying the accuracy and completeness of the data.





CAL Fire Hillcrest Station #75

Fountain Fire Overlook

Residential Areas

Turbine Location

♦ Met Tower Location

Microwave Tower Location

Storage Shed Location

Transmission Line

Overhead Collection

— Underground Collection

— Access Road

Batch Plant

O&M Facility

Staging Area

Substation/Switchyard Site

Project Site Boundary

1 mile from the Project Site

National Forest

Shasta County General Plan Land Use

Public Land (PUB)

Rural Residential B (RB)

Timber (T)



2.000 (At original document size of 11x17) 1:24,000

Notes
1. Coordinate System: NAD 1983 UTM Zone 10N
2. Data Sources: Shasta County GIS Division, USGS
3. Background: The USGS National Map



Project Location Shasta County California

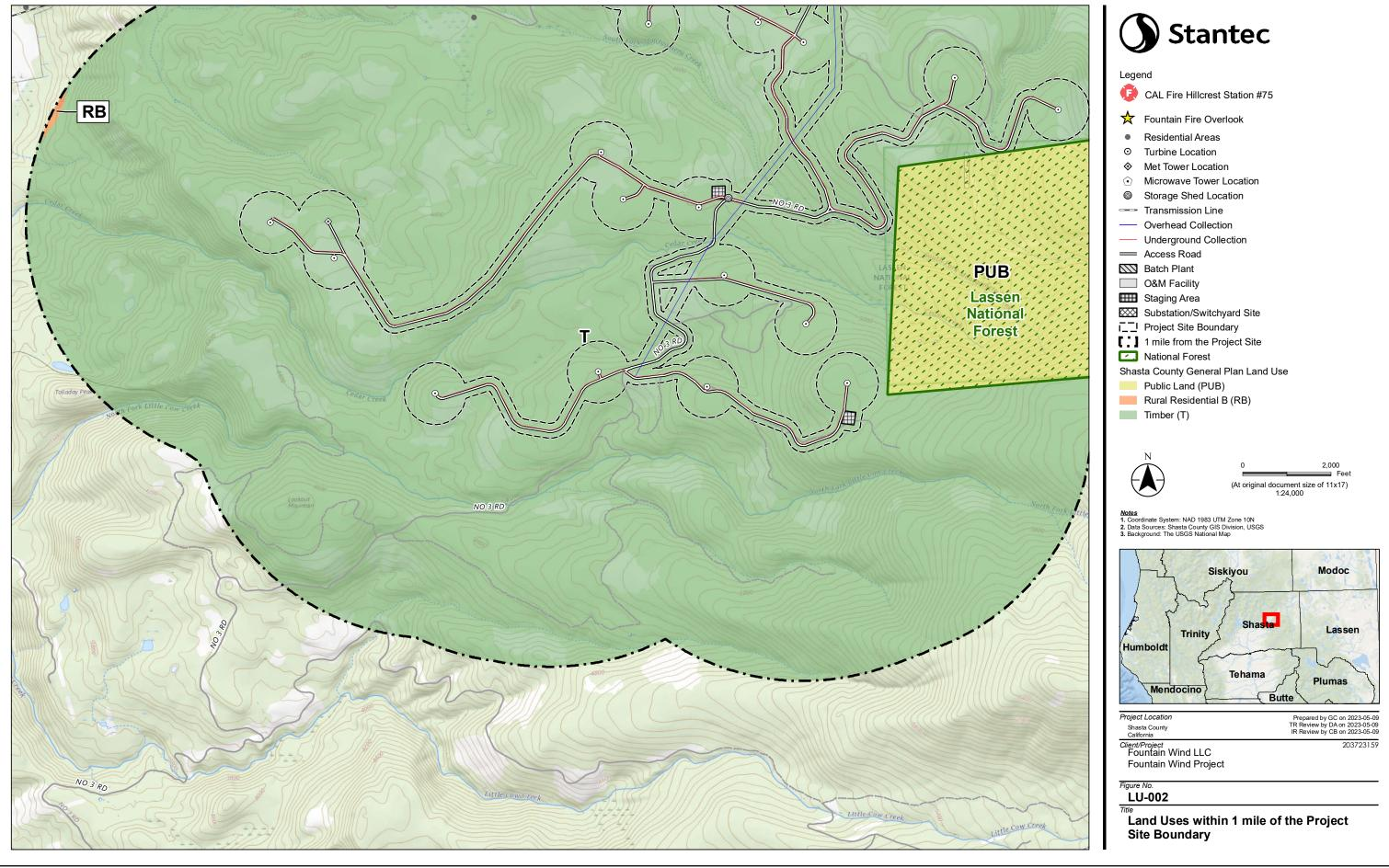
Prepared by GC on 2023-05-09 TR Review by DA on 2023-05-09 IR Review by CB on 2023-05-09

Client/Project Fountain Wind LLC Fountain Wind Project

LU-002

Land Uses within 1 mile of the Project Site Boundary

Disclaimer: This document has been prepared based on information provided by others as cited in the Notes section. Stantec assumes no responsibility for data supplied in electronic format, and the recipient accepts full responsibility for verifying the accuracy and/or completeness of the data.



This document has been prepared based on information provided by others as cited in the Notes section. Stantec has not verifying the accuracy and/or completeness of this information and shall not be responsibility for data supplied in electronic format, and the recipient accepts full responsibility for verifying the accuracy and completeness of the data.