DOCKETED					
Docket Number:	23-AFC-01				
Project Title:	Morton Bay Geothermal Project (MBGP)				
TN #:	250679				
Document Title:	BHER MBGP 23-AFC-01 DA Supplement Set 2 06-20-23				
Description:	BHER MBGP 23-AFC-01 DA Supplement Set 2 AQ, BIO, and NOISE				
Filer:	Sarah Madams				
Organization:	Jacobs				
Submitter Role:	Applicant Consultant				
Submission Date:	6/20/2023 11:53:09 AM				
Docketed Date:	6/20/2023				

Jacobs

Data Adequacy Supplement Set 2


Submitted to California Energy Commission

Prepared by Morton Bay Geothermal LLC

With assistance from

Jacobs

Morton Bay Geothermal Project (23-AFC-01) June 20, 2023



Introduction

This Data Adequacy Supplement Set 2 ("Supplement Set 2") to Morton Bay Geothermal LLC's Application for Certification ("AFC") for the Morton Bay Geothermal Project (23-AFC-01) provides information in response to the California Energy Commission ("CEC" or "Commission") Staff data adequacy (DA) review of the AFC. This Supplement Set 2 provides additional information to support a determination by the Commission that the AFC contains adequate data to begin a power plant site certification proceeding under Title 20 of the California Code of Regulations (CCR) and the Warren-Alquist Energy Resources Conservation and Development Act.

The format for this Supplement Set 2 follows the order of the AFC and provides additional information and responses to CEC Staff's information requests for several disciplines. Only sections for which CEC Staff requested additional information related to data adequacy are addressed in this Supplement. If the response calls for additional appended material, it is included at the end of each subsection. Appended material is identified by the prefix "DA" indicating an item submitted in response to a Staff Data Adequacy comment, a number referring to the applicable AFC chapter, and a sequential identifying number. For example, the Appendix in response to a Transmission System Engineering comment would be Appendix DA3.0-1, because the AFC section describing electrical transmission is Section 3.0. Tables are also numbered in this way. Appended material is paginated separately from the remainder of the document.

Each subsection contains data adequacy comments or information requests, with numbers and summary titles and, in parentheses, the citation from Appendix B (Information Requirements for an Application) of Title 20, California Code of Regulations indicating a particular information requirement for the AFC. Each item follows with the CEC Staff comment on data adequacy for this item, under the heading "Information required to make AFC conform with regulations" followed by Morton Bay Geothermal LLC LLC's response to the information request and the information requested.

Contents

Introduction	
5.1 Air Quality	
6. Air Pollution Control District Application – Appendix B (g) (8) (A)	1
5.2 Biological Resources	2
7. Site Conditions and Species Discussion – Appendix B (g) (13) (1)	2
8. Desert Pupfish Surveys - Appendix B (g) (13) (A)	.20
9. Desert Pupfish Surveys, Survey Forms, and Biologist Qualifications – Appendix B (g) (13) (D)	.20
10. Agency Discussions - Appendix B (g) (13) (D) (i)	.22
11. Wetlands Staff Qualifications and Wetland Impacts - Appendix B (g) (13) (D) (iii)	.23
12. Species Impacts and Sonny Bono Salton Sea National Wildlife Refuge Impacted Species - Appendix B (g) (13) (E) (i)	23
13. Noxious Weed Management – Appendix B (g) (13) (F) (i)	.27
14. Agency Communications – Appendix B (g) (13) (H)	.29
15. Agency Contact and Communications – Appendix B (i) (2)	.29
16. Schedule for Permits - Appendix B (i) (3)	.30
5.7 Noise and Vibration	
Appendices	
Appendix DA 5.2-1 Desert Pupfish Habitat - CONFIDENTIAL Appendix DA 5.2-2 Staff Resumes Appendix DA 5.2-3a Agency Record of Communications Appendix DA 5.2-3b Staff Report on Burrowing Owl Mitigation Appendix DA 5.2-3c Distribution and occupancy of Yuma Ridgway's rails within proposed geothermal development areas in Imperial Valley, California - CONFIDENTIAL	

Tables

Table DA 5.2-1. Special-Status Wildlife with the Potential for Occurrence	6
Table DA 5.2-2. Special-status Wildlife Species with Potential to Occur in the BSA	
Table DA 5.2-3. Biological Survey and Aquatic Resource Delineation Dates and Personnel	
Table DA 5.2-4. Agency Contacts for Biological Resources	
Table DA 5.2-5. Required Permits	

Acronyms and Abbreviations

AAQS Ambient Air Quality Standard

AFC Application for Certification

APLIC Avian Power Line Interaction Committee

ARDR Aquatic Resources Delineation Report

BCC Bird of Conservation Concern

BHER BHE Renewables

BMP Best Management Practice

BSA Biological Study Area

CEC California Energy Commission

CCR California Code of Regulations

CDFW California Department of Fish and Wildlife

CESA California Endangered Species Act

CNDDB California Natural Diversity Database

CPM Compliance Project Manager

DA Data Adequacy

dBA A-weighted decibels

MBGP Morton Bay Geothermal Project

ESA Federal Endangered Species Act

FC Federal Candidate for Listing

FE Federally Endangered

FGC Fish and Game Code

FP Fully Protected

FT Federally Threatened

Gen-tie generation tie

ICAPCD Imperial County Air Pollution Control District

IID Imperial Irrigation District

MBTA Migratory Bird Treaty Act

230510115014_f2d74938 iii

Data Adequacy Supplement Set 2

PM_{2.5} Particulate matter, diameter of 2.5 microns or less

PM₁₀ Particulate matter, diameter of 10 microns or less

SBSSNWR Sonny Bono Salton Sea National Wildlife Refuge

SE State Endangered

SSC Species of Special Concern

ST State Threatened

SWPPP Stormwater Pollution Prevention Plan

USFWS United States Fish and Wildlife Service

WL Watch List

230510115014_f2d74938 iv

5.1 Air Quality

6. Air Pollution Control District Application – Appendix B (g) (8) (A)

The information necessary for the air pollution control district where the project is located to complete a Determination of Compliance.

Information required to make AFC conform with regulations:

Please provide a copy of the letter of completeness from the Imperial County Air Pollution Control District.

Response: The Applicant received an incompleteness letter from the Imperial County Air Pollution Control District (ICAPCD) and provided the requested information on June 12, 2023. Based on discussions with the ICAPCD, the Applicant expects to receive a completeness letter by June 26, 2023. The Applicant will docket copies of the ICAPCD incompleteness letter, the Applicant's response, and the ICAPCD completeness letter when received.

5.2 Biological Resources

7. Site Conditions and Species Discussion – Appendix B (g) (13) (1)

...provide a discussion of the existing site conditions, the expected direct, indirect and cumulative impacts due to the construction, operation and maintenance of the project, the measures proposed to mitigate adverse environmental impacts of the project, the effectiveness of the proposed measures, and any monitoring plans proposed to verify the effectiveness of the mitigation....

Information required to make AFC conform with regulations:

a) Please provide a thorough discussion of what steam flashing is, how high, how often, how long this occurs, and its potential impacts on avian species.

Response: Steam is generated by introducing the geothermal fluid into a series of three process vessels that generate high pressure, standard pressure, and low-pressure steam (see AFC Section 2 Project Description, Figure 2-2). The geothermal brine expands in the process vessels, resulting in the steam being released from the geothermal fluid. The steam is directed from the process vessels to the steam turbine generator to create electrical power. After passing through the steam turbine generator, the steam passes through the condenser where it is cooled/condensed into water for use in the cooling tower. The spent geothermal fluid that exits the process vessels passes through an atmospheric flash tank that reduces the fluid pressure before being processed in the primary/secondary clarifiers (also enclosed) before being re-injected into the geothermal resource. The steam flash process is not expected to impact to avian species.

b) There is no discussion of the Sonny Bono Salton Sea National Wildlife Refuge or the Imperial Wildlife Area, Hazard Tract and the species that occur at these. These areas are adjacent to site and linear routes and contain a variety of wildlife species that are species of special concern. Please provide a discussion of the Sonny Bono Salton Sea National Wildlife Refuge and the Imperial Wildlife Area, Hazard Tract, and possible impacts to these areas from the project and impacts to species from project activities.

Response: Descriptions of Sonny Bono Salton Sea National Wildlife Refuge (SBSSNWR) (which could also apply to Imperial Wildlife Area) seasonal abundance (USFWS 2018) are provided in specific wildlife species descriptions. AFC Section 5.2.1.5.3 Special-Status Wildlife where SBSSNWR seasonal abundance (USFWS 2018) is discussed for those species with high or moderate potential to occur is excerpted below:

Desert pupfish. The desert pupfish is a small fish that lives 1 to 3 years in small, isolated populations within shallow, slow moving waters with sand-silt substrates (CDFW 2023). Habitat within and near the BSA is in Imperial Irrigation District (IID) canals and drains (Sirchia, pers. comm. 2023; Keeney, pers. comm. 2023). Often these shallow areas are a host to fluctuating conditions and can host high salinity, low oxygen, wide temperature swings, and increased pollutants. Desert pupfish have a high tolerance for these varying conditions (USFWS 2010). Based on data from California Department of Fish and Wildlife (CDFW) and United States Fish and Wildlife Service (USFWS), desert pupfish are presumed present. No USFWS designated critical habitat is present in the Biological Study Area (BSA).

Burrowing Owl. Burrowing owls inhabit open areas such as grasslands, pastures, coastal dunes, desert scrub, and the edges of agricultural fields. Burrowing owls use abandoned rodent burrows or build burrows in semi-compacted soil in the slopes of drainage canals next to agricultural fields in the

Imperial Valley (CDFW 2023). Suitable nesting habitat is present along irrigation canals and berms, and foraging habitat is present in adjacent agricultural fields. This species is common year-round at the SBSSNWR (USFWS 2018).

California Brown Pelican. The California brown pelican forages in open water and is a colonial nester, using offshore islands that afford protection from ground-dwelling predators. This species has been documented historically on small rocky islets offshore of Obsidian Butte, Obsidian Butte, east side of Morton Bay, and the Alamo River delta (CDFW 2023; AFC Appendix 5.2B which has been submitted under a request for confidential designation pending CEC staff review). Although suitable nesting or foraging habitat is not present in the BSA, Project components are less than 0.5 mile from a known nesting site at Obsidian Butte and Alamo River delta. In the fall and winter, California brown pelicans are reported as abundant to common at the SBSSNWR (USFWS 2018).

California Gull. California gulls nest along large freshwater or alkaline interior lakes (CDFW 2023). Preferred habitats during nonbreeding season include sandy beaches, mudflats, rocky intertidal areas, and fresh and saline emergent wetlands. Inland habitats include cropland habitats, landfill dumps, and open lawns in cities (CDFW 2022c). Moderately suitable nesting sites and foraging habitat are present in the BSA (AFC Appendix 5.2A). This species is also reported as common to abundant year-round at the SBSSNWR (USFWS 2018). Throughout its winter range in California, California gulls are often among the most abundant species (CDFW 2022c).

Cooper's Hawk. The Cooper's hawk nests in wooded areas in southern California including the Sierra Nevada foothills, New York Mountains, and Owens Valley from 0 to 9,000 feet above mean sea level. Typical nesting sites include dense oak, deciduous riparian, and other forest habitats near water. Moderately suitable nesting sites and foraging habitats are present in the BSA (AFC Appendix 5.2A). Cooper's hawks are reported as uncommon at the SBSSNWR (USFWS 2018).

Least Bittern. This secretive species breeds in marshes, including at the Salton Sink. Least bitterns build nests on platforms of emergent vegetation above water (Shuford and Gardali 2008). Moderately suitable nesting sites and foraging habitat are present in the BSA (AFC Appendix 5.2A). This species is reported as uncommon at the SBSSNWR (USFWS 2018).

Long-billed Curlew. This species breeds in northern California in grasslands and wet meadows adjacent to lakes or marshes. Long-billed curlews winter in coastal California estuaries and agricultural lands in Imperial County (CDFW 2022d). No suitable nesting sites are present in the BSA; however, this species was incidentally observed during biological surveys and the species has potential to forage in agricultural lands in the BSA (AFC Appendix 5.2A). Excluding the summer, long-billed curlew are reported as being common to abundant at the SBSSNWR (USFWS 2018).

White-faced Ibis. The white-faced ibis occurs in freshwater willow marshes with dense thickets of bulrush (*Scirpus* sp. or *Schoenoplectus* sp.) for nesting, interspersed with areas of willow for foraging. Historic records for this species occur at the mouth of the New River at the southeastern end of the Salton Sea (CDFW 2022a). Moderately suitable nesting sites and foraging habitat are present within the BSA (AFC Appendix 5.2A). This species also is reported as common to abundant at the SBSSNWR (USFWS 2018).

Yellow Warbler. The yellow warbler is categorized as a California SSC by the CDFW only for nesting. This species occurs in riparian plant associations near water. This species nests in montane shrubbery in open conifer forests in the Cascades and Sierra Nevada range. Moderately suitable nesting sites are present in the BSA (AFC Appendix 5.2A). Historic records for this species indicate the last known occurrence was in 1952 (CDFW 2023). This species is reported as common to occasional at the SBSSNWR (USFWS 2018).

Yuma Ridgway's Rail. The Yuma Ridgway's rail is a year-round resident of the Salton Sea region (USFWS 2018). These birds are secretive and prefer extensive and undisturbed marshes for foraging and nesting but are adaptable to a variety of ephemeral and disturbed wetland conditions (Garrett and Dunn 1981). The species has been documented historically in freshwater marshes along the Colorado River and along the southern and eastern ends of the Salton Sea. These areas contain stands of cattails (*Typha* sp.) and bulrush dissected by narrow channels of flowing water inhabited by crayfish (*Procambarus* sp.), this species' principal food. Prior to surveys, biologists identified and mapped the perimeter of all patches of suitable marsh and riparian habitat in the BSA. Agriculture lands and irrigation canals and drains are not suitable rail habitat (Sliwa 2022). This species is reported as uncommon at the SBSSNWR (USFWS 2018).

Yuma Hispid Cotton Rat. The Yuma hispid cotton rat occurs along the Colorado River and in grass and agricultural areas near irrigation waters (USFWS 2018). It occurs in wetlands and uplands with dense grass and herbaceous plants where it makes runways through the vegetation and burrows or nests on the surface (CDFW 2023). Moderately suitable nesting and foraging habitat is present in the BSA in canals, drains, moist areas, and agricultural lands. This species is relatively common in moist areas and agriculture at the SBSSNWR (USFWS 2018).

Table DA 5.2-1 Special-Status Wildlife with the Potential for Occurrence provides SBSSNWR seasonal abundance information for each species that are listed in the SBSSNWR *Wildlife List* (USFWS 2018). Several of the species from the database query does not occur (no suitable habitat) in at the SBSSNWR, such as Mojave desert tortoise. Therefore, no SBSSNWR seasonal abundance information is provided in the Potential for Occurrence column for those species.

The potential temporary impacts to the adjacent SBSSNWR and Imperial Wildlife Area are discussed below.

Sonny Bono Salton Sea National Wildlife Refuge and Imperial Wildlife Area – Potential Construction Impacts

Construction could have temporary impacts to special-status wildlife in the adjacent SBSSNWR and the Imperial Wildlife Area. The construction period is temporary and finite. Temporary impacts could occur from collisions with vehicles, collision with power line conductors or towers, electrocutions, air emissions, disturbance from noise, or disturbance from nighttime lighting. With the implementation of worker environmental awareness training, pre-construction surveys, and avoidance and mitigation measures proposed by the Applicant, there will be no significant, unmitigated environmental impacts associated with the construction of MBGP on adjacent properties.

Construction activities may also result in an increase in accidental road kills due to increased vehicle traffic. Direct losses of animals in and adjacent to the Project may occur as a result of disturbance (such as, where flushing of adults off nests or abandonment of nests results in loss of eggs or young birds due to predation or exposure). If an individual special-status wildlife species is present, it would not likely represent a substantial component of the region's population and impacts to individuals would not preclude the ability for the species to be self-sustaining. Implementation of mitigation measures such as speed limits, pre-construction surveys, monitoring, will reduce impacts to less than significant.

Equipment used during construction of the facilities would result in air emissions of particulate matter, nitrogen oxides, carbon monoxide, volatile organic compounds, and sulfur dioxide. These pollutants have the potential to affect biological resources. Detailed information on construction emissions is included in the AFC in Section 5.1, Air Quality. Construction emissions are expected to be below

applicable ambient air quality health and secondary standards and, likewise, would be below significance criteria established for impacts to wildlife.

Project construction at the plant site would not result in significant direct or indirect impacts to wildlife movement corridors because of the already highly fragmented habitat present currently. In addition, the BSA is not within a defined wildlife movement corridor. The fencing around the plant site is not expected to limit or impede foraging activity or general movements of wildlife species.

Table DA 5.2-1. Special-Status Wildlife with the Potential for Occurrence

Morton Bay Geothermal Project

Common Name	Calantific Name	CECA/ECA	CDFW	Other	Habitat Daggiramanta	Detential for Occurrence
Common Name	Scientific Name	CESA/ESA	Status	Status ^b	Habitat Requirements	Potential for Occurrence ^c
Invertebrates						
Monarch butterfly	Danaus plexippus	None/FC	None	None	Migratory invertebrate. Monarchs in the southwest live in canyons or riparian areas. They lay their eggs on milkweed (Asclepias spp.), which caterpillars feed exclusively on. The adults will nectar on many other species besides milkweed.	Not Expected. No milkweed observed during botanical surveys of the BSA.
Fish						
Desert pupfish	Cyprinodon macularius	SE/FE	None	None	Desert ponds, springs, marshes and streams in Southern California.	Not Expected. No suitable habitat for this species in the BSA. This species is known to occur in the vicinity, but the project will not impact any water ways.
Razorback sucker	Xyrauchen texanus	SE/FE	FP	None	Found in the Colorado river bordering California.	Not Expected. No suitable habitat for this species in the BSA.
Amphibians and Reptiles						
Couch's spadefoot	Scaphiopus couchii	None	SSC	None	Temporary desert rain pools that last at least 7 days, within water temps > 15C, and subterranean refuge sites close by.	Not Expected. No suitable habitat for this species in the BSA.
Flat-tailed horned lizard	Phrynosoma mcallii	None	SSC	None	Restricted to desert washes and desert flats in central riverside, eastern San Diego, and Imperial counties.	Not Expected. No suitable habitat for this species in the BSA.
Lowland leopard frog	Lithobates yavapaiensis	None	SSC	None	Were found along the Colorado river and in streams near the Salton Sea.	Not Expected. No suitable habitat for this species in the BSA.
Mojave Desert tortoise	Gopherus agassizii	ST ^d /FT	None	None	Most commonly inhabits desert scrub, desert wash and Joshua tree habitats. The desert tortoise requires friable soil for burrow and nest construction and prefers creosote bush habitat and areas with wildflower blooms.	Not Expected. No suitable habitat for this species in the BSA.
Sonoran Desert toad	Incilius alvarius	None	SSC	None	Breeds in temporary pools and irrigation ditches along the Colorado River and Southern Imperial Valley.	Not Expected. One historical CNDDB occurrence from 1916, possibly extirpated. The Project will not impact any water ways.
Birds						
Black skimmer	Rynchops niger	None	SSC	USFWS - BCC	Nest on gravel, bars, low islets, and sandy beaches. CDFW SSC status for nesting only.	Not Expected. No suitable nesting habitat in BSA. This species is known from Refuge and historical CNDDB occurrence from 1998.
Black-tailed gnatcatcher	Polioptila melanura	None	WL	None	Primarily inhabits wooded desert wash habitats; also occurs in desert scrub habitat, especially in winter.	Not Expected. No suitable habitat in the BSA. Historical CNDDB occurrences from 1968 and before. This species is uncommon to fairly common in the Refuge.
Burrowing owl	Athene cunicularia	None	SSC	USFWS - BCC	Inhabits open, dry annual or perennial grasslands, desert and scrublands characterized by low growing vegetation.	Present: Suitable habitat, sign, and live owls were observed within the BSA during the March 2022 surveys. CNDDB occurrences of this species in the BSA.
California black rail	Laterallus jamaicensis coturniculus	ST/None	FP	USFWS - BCC	Inhabits freshwater marshes, wet meadows, and shallow margins of saltwater marshes bordering larger bays.	Not Expected. Protocol-level rail surveys conducted in 2022 in BSA did not detect any California black rail.
California brown pelican	Pelecanus occidentalis californicus	Delisted/Delisted	FP	None	Colonial nester on coastal islands just outside the surf line. Known to nest on Obsidian Butte and at mouth of Alamo River.	High potential: The BSA has no potential nesting or foraging for this species, but because of proximity to a known nesting colony on Obsidian Butte and Alamo River delta, this species would be expected to fly over the BSA. Forages on open water of Salton Sea. CNDDB records of this species in BSA vicinity. This species was not observed during biological surveys of the BSA.
California gull	Larus californicus	None	WL	USFWS - BCC	Littoral waters, sandy beaches, waters and shorelines of bays, tidal mudflats, marshes, and lakes. CDFW WL status only for nesting.	Present. Species was incidentally observed during surveys within the BSA. Moderately suitable nesting habitat and foraging habitat within the BSA. Historical CNDDB occurrence from 1999 and before. This species is common to abundant in the Refuge year-round.

			CDFW	Other		
Common Name	Scientific Name	CESA/ESA	Statusa	Status ^b	Habitat Requirements	Potential for Occurrence ^c
Cooper's hawk	Accipiter cooperii	None	WL	None	Nest sites mainly in woodland, riparian growths of deciduous trees. CDFW WL for nesting only.	Present. Species was incidentally observed during surveys within the BSA. Moderately suitable nesting habitat and foraging habitat within the BSA. No documented occurrences in CNDDB. This species is reported as uncommon in the Refuge.
Crissal thrasher	Toxostoma crissale	None	SSC	None	Resident of southeastern deserts in desert riparian and desert wash habitats	Not Expected. Historical CNDDB records from 1940-1960s of this species in BSA vicinity. This species is rare to very uncommon in the Refuge. No suitable riparian habitat in the BSA.
Gila woodpecker	Melanerpes uropygialis	SE/None	None	USFWS - BCC	In California, inhabits cottonwoods and other desert riparian trees, shade trees and date palms.	Not Expected. Historical CNDDB occurrences of this species from 1940-1950's. This species uncommon to fairly common in the Refuge. No suitable riparian habitat in the BSA.
Gray-headed junco	Junco hyemalis caniceps	None	WL	None	Summer resident of Clark Mountain (Eastern San Bernardino County) and Grapevine mountains (Inyo county). Nesting only.	Not Expected. Historical CNDDB occurrence from 1957. This species is rare to very uncommon in the Refuge.
Gull-billed tern	Gelochelidon nilotica	None	SSC	USFWS - BCC	Only known breeding colonies at San Diego Bay and the Salton Sea. CDFW SSC status is for nesting only.	Not Expected. No suitable nesting habitat in the BSA. This species is known from the Refuge but only historical CNDDB occurrences from 1998 are present in BSA vicinity.
Le Conte's thrasher	Toxostoma lecontei	None	SSC	USFWS - BCC	Inhabits open desert wash, desert scrub, alkali desert scrub and desert succulent scrub habitat. This species commonly nests in dense, spiny shrub or densely branched cactus in desert wash habitat.	Not Expected. No suitable nesting habitat in BSA. CNDDB occurrence from 2009 in Refuge, but Refuge lists this species as extripated breeding habitat.
Least bittern	Ixobrychus exilis	None	SSC	None	This secretive species breeds in marshes, including at the Salton Sink. Least bitterns build nests on platforms of emergent vegetation above water on cattails and bulrush species.	Present. Species was incidentally observed during rail surveys. Moderately suitable nesting habitat and foraging habitat within the BSA. No documented occurrences in CNDDB. This species is uncommon in the Refuge.
Loggerhead shrike	Lanius ludovicianus	None	SSC	None	Broken woodlands, savannah, pinyon-juniper, Joshua tree, and riparian woodlands, desert oases, scrub, and washes.	Low Potential. No suitable nesting habitat in BSA. CNDDB occurrence from 2007. The Refuge lists this species as occasional.
Long-billed Curlew	Numenius americanus	None	WL	None	Inhibits Great Basin grassland, meadow and seeps. Favors gravelly soils and gently rolling terrain, and agriculture. Breeds in upland shortgrass prairies and wet meadows. Winters in Imperial County. CDFW WL for nesting only.	Present. Species was incidentally observed during surveys; however, no suitable nesting habitat is present within the BSA. This species has potential to forage in the BSA. No documented occurrences in CNDDB. Excluding the summer, common to abundant at the Refuge.
Merlin	Falco columbarius	None	WL	None	Seacoast, tidal estuaries, open woodlands, savannahs, edges of grasslands and deserts, farms, and ranches. Clumps of trees or windbreaks are required for roosting in open country.	Not Expected. No potentially suitable nesting habitat in BSA. CNDDB occurrences in desert scrub east of the BSA. Rare to very uncommonly present in Refuge.
Mountain plover	Charadrius montanus	None	SSC	USFWS - BCC	Inhabits Great Basin grassland and scrub, Mojavean desert scrub, and Sonoran Desert scrub. Breeding sites located on cliffs. Forages far afield, even to marshlands and ocean shores. This species is known to overwinter and forage in agricultural lands in Imperial Valley.	Low Potential. No suitable breeding habitat in the BSA, but this species is known to forage and overwinter in agricultural lands. Numerous CNDDB occurrences in BSA vicinity. This species is uncommon to fairly common in the Refuge. This species was not observed during biological surveys of the BSA.
Short-eared owl	Asio flammeus	None	SSC	USFWS - BCC	Found in swamp lands, both fresh and salt lowland meadows, irrigated alfalfa fields. CDFW SSC status for nesting only.	Low Potential. No suitable nesting habitat in the BSA. Historical CNDDB occurrence of this species from 1956. This species is rare to occasionally observed in the Refuge.
Southwestern willow flycatcher	Empidonax traillii extimus	SE/FE	None	None	Inhabits riparian woodlands in southern California.	Not Expected. No suitable habitat in BSA. One CNDDB occurrence in vicinity from 2007, and not reported from occurring in the Refuge.
Western Snowy Plover	Charadrius alexandrinus nivosus	None/FT	SSC	None	Inhabits Great Basin standing waters, sandy shore, and wetland habitats. Needs sandy, gravelly, or friable soils for nesting.	Not Expected. No suitable nesting habitat in BSA. One historical CNDDB occurrence of this species from 1999. This species is uncommon to fairly common in the Refuge.
White-faced Ibis	Plegadis chihi	None	WL	None	Forages in fresh emergent wetland, wet meadows, and flooded/irrigated pastures and croplands. Nests in dense fresh emergent wetland. CDFW WL for nesting only.	Present. Species was incidentally observed during surveys. Moderately suitable nesting habitat and foraging habitat within the BSA. Historical CNDDB occurrence from 1980. This species is common to abundant in the Refuge.
Yellow warbler	Setophaga petechia	None	SSC	USFWS - BCC	Riparian plant associations in close proximity to water. Also nests in montane shrubbery in open conifer forests in cascades and Sierra Nevada. CDFW SSC status for nesting only.	Moderate Potential. Suitable riparian nesting habitat in the BSA. Historical CNDDB occurrences of this species from the 1952. This species is common to occasionally known in the Refuge. This species was not observed during biological surveys of the BSA.
Yellow-breasted chat	Icteria virens	None	SSC	None	Summer resident inhabits riparian thickets of willow and salt cedar near watercourses. CDFW SSC status for nesting only.	Not Expected. No suitable riparian habitat in the BSA. Historical CNDDB occurrences of this species from the 1960s. This species is rare to very uncommon in the Refuge.
Yuma Ridgway's rail	Rallus obsoletus yumanensis	ST/FE	FP	None	Nests in freshwater marshes along the Colorado river and along the south and east ends of the Salton Sea.	Present. Protocol-level surveys confirmed presence of this species within the BSA.

			CDFW	Other		
Common Name	Scientific Name	CESA/ESA	Status ^a	Status ^b	Habitat Requirements	Potential for Occurrence ^c
Mammals						
American badger	Taxidea taxus	None	SSC	Fur bearing mammal	Most abundant in drier open stages of most shrub, forest, and herbaceous habitats, with friable soils in uncultivated land.	Low Potential. Historical CNDDB occurrences of this species from 1937. This species is known to occur on the Refuge. The BSA provides low quality suitable habitat. This species was not observed during biological surveys of the BSA.
Big free-tailed bat	Nyctinomops macrotis	None	SSC	None	Roosts in cliffs, rock crevices and some documentation of in buildings, caves, and tree cavities. This species prefers rocky and arid habitats including desert shrub, woodlands, evergreen forests, and riparian.	Low Potential. No CNDDB records of this species in vicinity, but this species is known to occur on the Refuge. No suitable roosting habitat other than low quality buildings. This species may forage on agricultural lands in BSA and vicinity. This species was not observed during biological surveys of the BSA.
Desert bighorn sheep	Ovis canadensis nelsoni	None	FP	None	Widely distributed from the White Mountains in Mono County to the Chocolate Mountains in Imperial County.	Not Expected. Historical CNDDB occurrence from 1986 near Chocolate Mountains. No suitable habitat in the BSA.
Desert kit fox	Vulpes macrotis arsipus	None	None	Fur bearing mammal	Inhabits open desert, shrubby, or shrub-grass habitat. This nocturnal species forages at night and typically resides in a den or burrow during the day.	Low Potential. No CNDDB records of this species in vicinity, but this species is known to occur on the Refuge. This species was not observed during biological surveys of the BSA.
California leaf-nosed bat	Macrotis californicus	None	SSC	None	Roost in caves, mines and buildings. Utilizes desert riparian habitat.	Low Potential. No CNDDB records of this species in vicinity, but this species is known to occur on the Refuge. No suitable roosting habitat other than low quality buildings. This species may forage on agricultural lands in BSA and vicinity. This species was not observed during biological surveys of the BSA.
Mexican long-tongued bat	Choeronycteris maxicana	None	SSC	None	Roosts in caves, mines, rock crevices, and abandoned buildings. Known to use thorn scrub, Palo Verde-saguaro desert, semi-desert grassland, oak woodland, tropical deciduous forests, and riparian vegetation.	Low Potential. No CNDDB records of this species in vicinity, but this species is known to occur on the Refuge. No suitable roosting habitat other than low quality buildings. This species may forage on agricultural lands in BSA and vicinity. This species was not observed during biological surveys of the BSA.
Pallid bat	Antrozous pallidus	None	SSC	None	Inhabits rocky canyons, open farmland, scattered desert scrub, grassland, shrubland, woodland, and mixed conifer forest.	Low Potential. Historical CNDDB occurrences of this species from 1994. This species is known to occur on the Refuge. No suitable roosting habitat. This species may forage on agricultural lands in BSA and vicinity. This species was not observed during biological surveys of the BSA.
Pocketed free-tailed bat	Nyctinomops femorosaccus	None	SSC	None	Variety of arid areas in southern California; pine juniper woodlands, desert scrub, palm oasis, desert wash, desert riparian, etc.	Low Potential. Historical CNDDB occurrences of this species from 1994. This species is known to occur on the Refuge. No suitable roosting habitat. This species may forage on agricultural lands in BSA and vicinity. This species was not observed during biological surveys of the BSA.
Spotted bat	Euderma maculatum	None	SSC	None	Roosts in prominent rock features. Desert desert-scrub, pinyon-juniper woodland, ponderosa pine, mixed conifer forest, canyon bottoms, rims of cliffs, riparian areas, fields, and open pasture.	Low Potential. No CNDDB records of this species in vicinity, but this species is known to occur on the Refuge. No suitable roosting habitat other than low quality buildings. This species may forage on agricultural lands in BSA and vicinity. This species was not observed during biological surveys of the BSA.
Western mastiff bat	Eumops perotis californicus	None	SSC	None	Many open, semi-arid to arid habitats, including conifer and deciduous woodlands, coastal scrub, grasslands, chaparral, etc. Roosts in crevices in cliff faces, high buildings, trees, and tunnels.	Low Potential. Historical CNDDB occurrences of this species from 1994. No suitable roosting habitat. This species may forage on agricultural lands in BSA and vicinity. This species was not observed during biological surveys of the BSA.

Data Adequacy Supplement Set 2

Common Name	Scientific Name	CESA/ESA	CDFW Status ^a	Other Status ^b	Habitat Requirements	Potential for Occurrence ^c
Western yellow bat	Lasiurus xanthinus	None	SSC	None	Found in valley foothill riparian, desert riparian, desert wash and palm oasis habitats.	Low Potential. Historical CNDDB occurrences of this species from 1994. This species is known to occur on the Refuge. No suitable roosting habitat. This species may forage on agricultural lands in BSA and vicinity. This species was not observed during biological surveys of the BSA.
Yuma hispid cotton rat	Sigmodon hispidus eremicus	None	SSC	None	Along the Colorado river and in grass and agricultural areas near irrigation waters. Refuge literature indicates this species is relatively common in agricultural fields and moist habitats.	Moderate Potential. Moderate quality suitable habitat is present in the marsh, riparian, and agricultural lands in BSA. CNDDB occurrence of this species from 2008 in 1 mile buffer. This species is common in the Refuge. This species was not observed during biological surveys of the BSA.

Notes

Caspian tern were included in CNDDB query but were not included in this analysis because their only special-status listing is International Union for Conservation of Nature least concern.

^aCDFW Status

^b Other Status

CESA = California Endangered Species Act

CDFW = California Department of Fish and Wildlife

CNDDB = California Natural Diversity Database

ESA = Federal Endangered Species Act

FC = Federal Candidate for listing

FE = Federally Endangered

FT = Federally Threatened FP = Fully Protected

SE = State Endangered

ST = State Threatened

SSC = Species of Special Concern

USFWS BCC = United State Fish and Wildlife Service Bird of Conservation Concern

c Potential for Occurrence definitions are provided in the body text (Section 5.2.1.5)

d Desert tortoise are listed as CESA threatened. As of October 19, 2020, California Fish and Game Commission listed this species as candidate species for consideration as CESA endangered (2020).

Noise from construction could temporarily discourage wildlife from foraging and nesting immediately adjacent to the Project area. Many bird species rely on vocalization during the breeding season to attract a mate within their territory. Noise levels from certain construction activities could reduce the reproductive success of nesting birds. The construction period is relatively short, and wildlife usually become habituated to ongoing general construction noise. As a result of these design features, the temporary nature of these activities, and the adherence to noise reducing mitigation measures, the noise levels at the Project fence line are not expected to have any significant impact on nearby wildlife resources.

Bright night lighting could disturb wildlife using areas adjacent to the MBGP (such as, nesting birds, foraging mammals, and flying insects). Night lighting is also suspected to attract migratory birds to areas and, if the lights are on tall structures, collisions could occur. Additionally, certain lighting may attract insects which in turn may attract birds, such as the short-eared owl, as well as bats to forage. The MBGP lighting will meet the requirements for security, safety, and will be shielded and pointed downward and away from the habitat outside of the Project area to minimize impacts to nesting birds and other nearby wildlife, and to reduce the potential for avian and bat attraction and collision. With implementation of lighting mitigation measures, the impacts to special-status wildlife will be less than significant.

The MBGP will result in construction of above ground structures, including power plant, substation, and the gen-tie line (with approximately 23 poles), that could potentially result in bird and bat collisions. Birds and bats would be expected to forage in adjacent lands, and the Project area is in the Pacific flyway used by migrating birds. The installation of gen-tie lines and poles will be constructed according to the most recent avian-friendly guidelines (APLIC 2006), ensuring that conductor wires are appropriately spaced to minimize the potential of avian electrocution. In addition, markers will be placed and maintained on the highest-bird-use portions of the proposed gen-tie lines to increase visibility and monitored for effectiveness. Bird and bat collisions would be reduced to less than significant levels by implementation of measures provided in Section 5.2.3.

Sonny Bono Salton Sea National Wildlife Refuge and Imperial Wildlife Area – Potential Operational Impacts

Operation of the MBGP has potential to have direct and indirect impacts to special-status wildlife in the adjacent SBSSNWR and the Imperial Wildlife Area. Direct impacts could result in mortality of wildlife by crushing or vehicle collisions, collision with structures, or electrocution during operation and maintenance activities as wildlife species travel to and from the protected areas. Implementation of the impact avoidance, minimization, and mitigation measures will reduce the Project's impacts on listed and special status wildlife species and those species using the adjacent properties to a level of insignificance.

For protected wildlife species, indirect impacts are possible from the noise associated with the operations of the proposed Project. In general, nearly all equipment will be specified to have near-field maximum noise levels that do not exceed 90 A-weighted decibels (dBA) at three feet from the activity (or 85 dBA at three feet where available as a vendor standard) to limit the noise exposure of plant personnel to acceptable levels. It is expected that during normal steady-state operations the 80 dBA threshold will not be exceeded beyond plant boundaries. Therefore, no significant noise impacts to special-status bird species would occur as a result of the operation of the Project.

c) There is no discussion of desert pupfish, mountain plover, American badger, desert kit fox, or several bat species which are known to occur in and around the project site and linears. Many of these species are stated as having low potential to occur.

Response: Although low potential to occur, these species, excluding desert pupfish, are addressed in the AFC Environmental Analysis Section 5.2.2 and proposed Mitigation Measure 5.2.3.1.8 *Preconstruction Surveys to Avoid Harassment or Harm.* Desert pupfish are discussed below:

Desert pupfish: Desert pupfish are restricted to IID managed drains, canals, and other channels. The MBGP will have no impact on IID canals and drains other than crossing with above ground pipes and gen-tie line. Based on data from CDFW and USFWS, desert pupfish are presumed present¹ in the Project vicinity (Appendix DA 5.2-1 submitted under confidential designation). Terrestrial drilling, construction, and permanent and temporary conversion of agricultural lands are not expected to result in take or any direct or indirect impacts of desert pupfish.

Table DA 5.2-2, below, provides a summary of special-status wildlife species with a potential to occur within the BSA. This subsection also includes a discussion of those species with moderate or high potential to occur or confirmed presence in the BSA.

Table DA 5.2-2. Special-status Wildlife Species with Potential to Occur in the BSA

Class	Common Name	Scientific Name	Regulatory Status ^a	Potential for Occurrence
Fish	Desert pupfish	Cyprinodon macularis	SE, FE	Presumed present (the Project has no impacts to canals or drains)
Bird	Burrowing owl	Athene cunicularia	SSC, BCC	Present
Bird	California brown pelican	Pelecanus occidentalis californicus	FP	High Potential. The BSA has no potential nesting or foraging habitat for this species, but because of proximity to a historical nesting colony on Obsidian Butte, this species would be expected to fly over the BSA.
Bird	California gull	Larus californicus	WLb, BCC	Present. Species was incidentally observed during surveys. Moderately suitable nesting habitat and foraging habitat within the BSA.
Bird	Cooper's hawk	Accipiter cooperii	WLb	Present. Species was incidentally observed during surveys. Moderately suitable nesting habitat and foraging habitat within the BSA.
Bird	Least bittern	lxobrychus exilis	SSCb	Present. Species was observed during protocol-level rail surveys. Suitable nesting habitat present in the BSA.
Bird	Loggerhead shrike	Lanius ludovicianus	SSC, BCC	Low Potential
Bird	Long-billed Curlew	Numenius americanus	WLb	Present. Species was incidentally observed during surveys; however, no suitable nesting

¹ Jacobs, CDFW, and USFWS met on June 7, 2023 where agencies confirmed that desert pupfish surveys are not required because presence of desert pupfish is presumed. Attendee list: King, Morgan, Salamy, Jerry, Rasmussen, David, Xayachack, Lindsey, Rodriguez, Magdalena, Banks, Rose, Daniels, Warner (Brett), Land, Charley, Kowalski, Kent, Sirchia, Felicia, Menjivar, Stephanie, Davydova-Flores, Maria

	Common	6 1 2 1 9 1 1	Regulatory	
Class	Name	Scientific Name	Status ^a	Potential for Occurrence
				habitat is present within the BSA. This species has potential to forage in the BSA.
Bird	Mountain plover	Charadrius montanus	SSC, BCC	Low Potential
Bird	Short-eared owl	Asio flammeus	SSC, BCC	Low Potential
Bird	White-faced Ibis	Plegadis chihi	WLb	Present. Species was incidentally observed during surveys. Moderately suitable nesting habitat and foraging habitat within the BSA
Bird	Yellow warbler	Setophaga petechia	SSC, BCC	Moderate Potential (nesting)
Bird	Yuma Ridgway's rail	Rallus obsoletus yumanensis	ST, FE, FP	Present. Protocol-level surveys confirmed presence of this species within the BSA.
Mammal	American badger	Taxidea taxus	SSC, fur bearing mammal	Low Potential
Mammal	Big free-tailed bat	Nyctinomops macrotis	SSC	Low Potential (foraging only)
Mammal	Desert kit fox	Vulpes macrotis arsipus	Fur bearing mammal	Low Potential
Mammal	California leaf- nosed boat	Macrotis californicus	SSC	Low Potential (foraging only)
Mammal	Mexican long- tongued bat	Choeronycteris maxicana	SSC	Low Potential (foraging only)
Mammal	Pallid bat	Antrozous pallidus	SSC	Low Potential (foraging only)
Mammal	Pocketed free- tailed bat	Nyctinomops femorosaccus	SSC	Low Potential (foraging only)
Mammal	Spotted bat	Euderma maculatum	SSC	Low Potential (foraging only)
Mammal	Western mastiff bat	Eumops perotis californicus	SSC	Low Potential (foraging only)
Mammal	Western yellow bat	Lasiurus xanthinus	SSC	Low Potential (foraging only)
Mammal	Yuma hispid cotton rat	Sigmodon hispidus eremicus	SSC	Moderate Potential

^a Regulatory Status

BCC – USFWS Bird of Conservation Concern

FE – Federally Endangered

FP – CDFW Fully Protected Species

SE – State Endangered

SSC – CDFW Species of Special Concern

ST – State Threatened

WL - CDFW Watch List Species

Desert pupfish. The desert pupfish is a small fish that lives 1 to 3 years in small, isolated populations within shallow, slow moving waters with sand-silt substrates (CDFW 2023). Habitat within and near the BSA is in IID canals and drains (Sirchia, pers. comm. 2023; Keeney, pers. comm. 2023). Often these shallow areas are a host to fluctuating conditions and can host high salinity, low oxygen, wide temperature swings, and increased pollutants. Desert pupfish have a high tolerance for these varying conditions (USFWS 2010). Based on data from CDFW and USFWS, desert pupfish are presumed present (Appendix DA 7.0d-2 submitted under confidential designation). The project will have no impact IID canals or drains. Terrestrial drilling, construction, and permanent and temporary conversion of agricultural lands are not expected to result in take or any direct or indirect impacts of desert pupfish.

Construction Impacts - Desert pupfish are restricted to IID managed drains, canals, and other channels. The ENGP will have no impact on IID canals and drains other than crossing with above ground pipes and gen-tie line. Potential construction impacts to desert pupfish include dust, soil from installation of features falling into canals or drains, and vibration from feature installation. The applicant will use auger cast piles instead of impact or vibratory pile driving to eliminate the potential for hydroacoustic impacts to desert pupfish. Pipelines and gen-tie lines that cross occupied desert pupfish aquatic features will be placed as far back from the edge to the extent feasible. Best Management Practices (BMPs), such as straw wattles, watering to reduce dust, and other Stormwater Pollution Prevention Plan (SWPPP) management will be in place to reduce any construction related material entering the aquatic feature. Concrete wash outs will be placed at the power plant site away from any aquatic features. Impacts to desert pupfish would be reduced to less than significant levels by implementation of preventative measures provided in Section 5.2.3.

Operations Impacts - Operations of the facility is not expected to have any impacts to IID canals or drains or any desert pupfish occupied aquatic features.

The Project feature's locations were specified to avoid impacts to aquatic resources, specifically, irrigation supply and drain canals, the Alamo River, and the Salton Sea. The irrigation and drain canals represent a major part of the IID's operational infrastructure and impacts to these features could affect their ability to service their customers. To this end, the Applicant has included design measures to avoid impacts to these aquatic resources. These measures include the following:

- Prepare and implement a construction SWPPP identifying BMPs to avoid stormwater and erosion control impacts
- Prepare and implement a fugitive dust control plan (consistent with ICAPCD requirements and the CEC's construction air quality construction mitigation measures)
- Access the construction, laydown/parking, borrow pit, and construction camp sites using existing crossings over supply and irrigation canals.
- When constructing pipelines over irrigation/drain canals or the Alamo River, construction
 equipment and work areas will be staged well away from the aquatic resources. The pipelines will
 be placed on support structures on either side of the canals with a crane to protect the canals.

Generation tie (gen-tie) towers will be located well away from IID canals, or the Alamo River and conductors will be positioned to avoid aquatic resource impacts.

Mountain plover, American badger, desert kit fox: Although these species have low potential to occur in the MBGP, the proposed mitigation measures found in AFC section 5.2.3.1.8 *Preconstruction*

^b California gull, Cooper's hawk, least bittern, long-billed curlew, and white-faced ibis are CDFW WL or SSC for nesting colonies.

Surveys to Avoid Harassment or Harm include pre-construction surveys for American badger, desert kit fox, Yuma hispid cotton rat, and birds protected by the Migratory Bird Treaty Act, which includes mountain plover. An excerpt from AFC Section 5.2.3.1.8 is provided below:

5.2.3.1.8 *Preconstruction Surveys to Avoid Harassment or Harm.* The Project Owner will provide a preconstruction survey proposal in the [Biological Resource Mitigation and Monitoring Plan] BRMIMP. The Compliance Project Manager (CPM), in consultation with the CDFW, SBSSNWR, the USFWS and any other appropriate agencies, will determine the acceptability of the preconstruction survey protocols, the survey areas, and the Designated Biologist's prescriptions for potential impacts.

Prior to mobilization, the Project Owner will conduct preconstruction surveys for burrowing owls at a level that establishes the occurrence and abundance of the species. Preconstruction surveys also will include burrowing mammal species, such as American badger, desert kit fox, and Yuma hispid cotton rat, and active nests of migratory birds during the nesting season (generally February 1 through August 31).

The Designated Biologist will make recommendations to the Project Owner to avoid or minimize impacts to the special-status species based on completed preconstruction surveys.

Mountain plovers: Mountain plovers do not breed in California and are known to winter in Imperial County agricultural lands. Preferred wintering sites where this species can forage for insects in cracks are "fallow, grazed, or burned sites with mean vegetative heights of < [2.3 inches] 6 [centimeters] cm and <65% cover" (Shuford and Gardali 2008). No mountain plover breeding habitat is present in the MBGP. Suitable winter foraging habitat is present in agricultural lands that are burned, grazed, or fallow and in some of the disturbed land cover areas. Impacts to wildlife foraging habitat was discussed in AFC Section 5.2.2 Environmental Analysis and mitigated for in Section 5.2.3.1.12 (both excerpted below):

Section 5.2.2.2.6 Development of the site is expected to represent a minimal loss of special-status wildlife species foraging habitat. Most Project impacts to foraging habitat will be temporary and the areas will revert to previous use post construction. Special-status bird and bat species could use similar foraging habitats in the Project vicinity as alternatives during construction and these habitats are not a limiting factor for these species. With implementation of mitigation measures, such as compensation for loss of burrowing owl foraging habitat, the impacts to biological resources will be less than significant.

Section 5.2.3.1.12 Provide Habitat Compensation for Permanent Disturbance to Burrowing Owl Habitat: Foraging habitat that is permanently destroyed will be replaced at a ratio suitable for the protection of burrowing owls and managed for the protection of burrowing owls. Based on these ratios, the Project owner must protect and manage land for burrowing owls. The mitigation amount can be reduced if mitigation land for the same burrowing owls also is being provided under other mitigation measures. (Note: Final burrowing owl mitigation needs can only be determined following Phase III (nesting) surveys and subsequent discussions with the resource agencies and CEC.)

Special-status bat species: Potential impacts to bats is primarily through the temporary loss of foraging habitat in agricultural land. Low quality suitable roosting habitat is present. The proposed geothermal buildings may provide low quality roosting in the future. No surveys were necessary because the primary impact to bats is foraging habitat. See AFC Section 5.2.2.2.6 Environmental Analysis discussion of bats below:

Section 5.2.2.2.6 Special-status Bat Species Several special-status bat species have potential to forage in the BSA in agricultural lands, riparian areas, and marshes. Potential for presence of maternity roosts or hibernacula in structures in or near the BSA is low; no abandoned buildings were observed during surveys in the BSA. Scattered palm trees with dead fronds still attached that form a skirt are present in the BSA at a very low density and have a moderate potential to be used as roosts by some species, while other sparsely distributed trees could provide transient roosts during migration for other tree-roosting bats. Temporary impacts to bats would include noise, lighting, and removal of agricultural lands for temporary construction use. Direct impacts would include collision with structures or electrocution. Through implementation of mitigation measures, including worker environmental awareness training, lighting that is shielded and pointed downward away from habitat outside of the Project area, noise-reducing mitigation measures, and construction of the gen-tie line with appropriate spacing of conductor wires to minimize potential electrocution and markers placed on the grounding wire to increase visibility, impacts to special-status bats will be less than significant.

c) Table 5.2-3 lists several species that may occur in the biological survey area (BSA), but several are not discussed further. Please provide a discussion of impacts (direct, indirect, cumulative) from the project to these and other species known to occur in the area.

Response: AFC Table 5.2-3 lists 23 wildlife species with potential to occur. Of the 23 species, 15 species, excluding the 8 special-status bat species, were specifically called out for discussion in AFC Section 5.2.2.2.6 Environmental Analysis excerpt below:

AFC Section 5.2.2.2.6 Wildlife Species

Temporary and permanent impacts to special-status wildlife could occur from removal of vegetation (resulting in loss of nesting/breeding and foraging habitat), trenching, entombment of animals in dens or burrows, collisions with vehicles, collision with power line conductors or towers, electrocutions, or disturbance from noise. With the implementation of awareness training, preconstruction surveys, and avoidance, mitigation, and compensation measures proposed by the Applicant, there will be no significant, unmitigated environmental impacts associated with the construction of the MBGP.

Construction activities also may result in an increase in accidental road kills from increased vehicle traffic or clearing and removal of vegetation. Other potential causes of wildlife mortality or injury include entrapment in excavations or other supplies and equipment or poisoning by ingestion or exposure to stored or spilled chemicals. Liquids used by equipment and vehicles (such as hydraulic fluid, antifreeze, oil, or fuel) that are spilled, even in small quantities, may be ingested by wildlife resulting in illness or death. Predators and scavengers then may consume the contaminated wildlife and become poisoned. Direct losses of animals in and adjacent to the Project may occur as a result of disturbance (such as, where flushing of adults off nests or abandonment of nests results in loss of eggs or young birds from predation or exposure). If an individual special-status wildlife species is present, it would not likely represent a substantial component of the region's population and impacts to individuals would not preclude the ability for the species to be self-sustaining. Implementation of mitigation measures such as speed limits, preconstruction surveys, a hazardous materials plan to clean up spills, and monitoring, impacts would be less than significant.

Development of the site is expected to represent a minimal loss of special-status wildlife species foraging habitat. Most Project impacts to foraging habitat will be temporary and the areas will revert to previous use post construction. Special-status bird and bat species could use similar foraging habitats in the Project vicinity as alternatives during construction and these habitats are

not a limiting factor for these species. With implementation of mitigation measures, such as compensation for loss of burrowing owl foraging habitat, the impacts to biological resources will be less than significant.

Equipment used during construction of the facilities would result in air emissions of particulate matter, nitrogen oxides, carbon monoxide, volatile organic compounds, and sulfur dioxide. These pollutants have the potential to affect biological resources. Detailed information on construction emissions is included in Section 5.1, Air Quality. Construction emissions are expected to be less than applicable ambient air quality health and secondary standards and, likewise, would be less than significance criteria established for impacts to wildlife.

Project construction at the plant site would not result in significant direct or indirect impacts to wildlife movement corridors because of the already highly fragmented habitat present currently. In addition, the BSA is not within a defined wildlife movement corridor. The fencing around the plant site is not expected to limit or impede foraging activity or general movements of wildlife species.

Noise from construction could temporarily discourage wildlife from foraging and nesting immediately adjacent to the Project area. Many bird species rely on vocalization during the breeding season to attract a mate within their territory. Noise levels from certain construction activities could reduce the reproductive success of nesting birds. The Yuma Ridgeway's rail is expected to be the most noise sensitive species and is specifically addressed in the following sections. The construction period is relatively short, and wildlife usually becomes habituated to ongoing general construction noise. Given the restriction of some activities outside of the breeding season, the temporary nature of these activities, and the adherence to noise-reducing mitigation measures stated in the Yuma Ridgway's rail plan, the noise levels at the Project fence line are not expected to have any significant impact on nearby wildlife resources.

Bright night lighting could disturb wildlife using areas adjacent to the MBGP (such as nesting birds, foraging mammals, and flying insects). Night lighting also is suspected to attract migratory birds to areas and, if the lights are on tall structures, collisions could occur. Additionally, certain lighting may attract insects, which in turn may attract birds, such as the short-eared owl, as well as bats to forage. The MBGP lighting will meet the requirements for security and safety and will be shielded and pointed downward and away from the habitat outside of the Project area to minimize impacts to nesting birds and other nearby wildlife, and to reduce the potential for avian and bat attraction and collision. With implementation of lighting mitigation measures, the impacts to special-status wildlife will be less than significant.

Construction at the MBGP will include aboveground structures, including the power plant, switching station, and the gen-tie line (with approximately 34 poles), that could potentially result in bird and bat collisions. Birds and bats would be expected to forage in adjacent agricultural lands, and the Project area is in the Pacific Flyway used by migrating birds. The installation of gentie lines and poles will be constructed according to the most recent avian-friendly guidelines (APLIC 2006), ensuring that conductor wires are appropriately spaced to minimize the potential of avian electrocution. In addition, markers will be placed and maintained on the highest-bird-use portions of the proposed gen-tie lines to increase visibility and monitored for effectiveness. Bird and bat collisions would be reduced to less-than-significant levels by implementation of measures provided in Section 5.2.3.

Burrowing Owl The construction of the plant is expected to have direct and indirect temporary impacts to burrowing owls. Resident burrowing owls are widespread in irrigation canals and berms

associated with the agricultural lands around the Salton Sea. Biologists incidentally documented occupied burrowing owl burrows within the BSA (Appendix 5.2B, submitted under a request for confidential designation). Burrowing owls have adapted to agricultural landscapes, attaining the greatest densities ever recorded for the species in the Imperial Valley (Rosenberg et al. 2007). Direct impacts to burrowing owls would be expected by collapsing occupied burrows within permanent impact areas. However, many burrows exist in the BSA vicinity and mitigation measures would be in place to enhance or create additional burrows for displaced burrowing owl pairs and individuals. Burrowing owls potentially inhabiting burrows would be impacted by the noise, dust, and other disturbances associated with the construction of the facility. Indirect disturbance of adjacent burrowing owl populations from construction is not considered permanent because temporarily displaced owls would be expected to return upon completion of Project construction. With the implementation of worker environmental awareness training, preconstruction surveys, burrow enhancement or creation, biological monitoring, and habitat and foraging compensation, impacts to burrowing owls will be less than significant.

Yuma Ridgway's Rail The Invasive Southwest Riparian Woodland and Shrubland and North American Arid West Emergent Marsh within the BSA provides potentially suitable nesting and foraging habitat for the Yuma Ridgway's rail. The gen-tie line, production wells, and associated pipelines would have permanent direct impacts to documented occupied habitat (Appendix 5.2B). Buffers of occupied Yuma Ridgway's rail locations also were documented in the area of the gen-tie line, production wells, injection wells, and plant site. Temporary impacts would be noise from heavy equipment and pile driving, as well as human disturbance. Construction activities will consist of site grading, construction of injection and production wells, brine pond, and the gen-tie line. Construction will occur over a 29-month period, only a portion of which will involve construction of production and injection wells in closest proximity to rail habitat.

It has been noted that, for the Yuma Ridgway's rail, "threshold for noise disturbance that results in behavioral disturbance or abandonment of the area is unknown and some areas with significant noise sources maintain healthy rail populations" (USFWS 2009). Based on Huntington Beach Energy Project testimony by bird hearing expert Robert Dooling, Ph.D., USFWS's commonly used 60 dBA is an overly conservative noise threshold for birds. The A-weighting scale was developed based on human hearing. Audiograms show that birds are as much as 15 to 20 decibels less sensitive to low frequency noises, such as that from construction equipment (CEC 2014). For the purposes of this analysis, 80 dBA was used as the Yuma Ridgway's rail noise threshold. Typical construction activities are predicted to generate average noise levels between 84 and 87 dBA at 50 feet from the edge of the construction activity; noise levels would attenuate to below 80 dBA at a distance between 100 and 200 feet from the source (Section 5.7, Noise). The loudest construction activity would be pile driving at 104 dBA at 50 feet (Section 5.7, Noise). One pile driving location is in the northwest corner of the plant site and is located approximately 700 feet from a documented rail location, and the sound level may exceed 80 dBA at this location.

With implementation of mitigation measures, potential direct impacts to Yuma Ridgway's rail during construction would be reduced to less-than-significant levels. The applicant will prepare and implement a Yuma Ridgway's rail survey, management, and monitoring plan. This plan will define pre-construction surveys and exclusion buffers for Yuma Ridgway's rail to be conducted where Project features are within or immediately adjacent to suitable habitat. Vegetation removal in suitable habitat will occur outside of the breeding season, defined as February 16 through August 31. If Project features are within occupied habitat, seasonal restrictions will be implemented during breeding season in exclusion buffers. Monitoring will occur where necessary.

Sound levels during startup and typical operation and maintenance activities may vary. The highest sound levels are associated with temporary steam venting through a rock muffler during upset or startup/ shutdown conditions. These were observed to vary between approximately 68 dBA at 300 feet to 71 dBA at 4,000 feet (Section 5.7, Noise). As these events are infrequent, temporary, and finite, they are not expected to pose a significant impact.

Nesting Migratory and Resident Birds Almost all birds are protected under the Migratory Bird Treaty Act (MBTA) and California Fish and Game Code (FGC) Section 3503. Additionally, bird species designated as SSC also are protected under Title 14, CCR (Sections 670.2 and 670.5). Raptors are protected under various federal and state codes, including the MBTA, and FGC Sections 3503, 3503.5, and 3513. The California brown pelican is Fully Protected (FP) and has been documented at Obsidian Butte and the east side of Morton Bay near Project facilities. Although the BSA has no nesting or foraging habitat for the pelican, the proximity of high-use areas to the BSA gives it high potential to fly over the area.

Five special-status bird species have moderate potential to nest and forage within the BSA:

- 1. California gull
- 2. Cooper's hawk
- 3. Least bittern
- 4. White-faced ibis
- 5. Yellow warbler

Four special-status bird species have low potential to nest or forage within the BSA:

- 1. Loggerhead shrike
- 2. Long-billed curlew
- 3. Mountain plover
- 4. Short-eared owl

Although nesting birds were not observed during the BSA surveys, any potential impacts to individuals or nests of these species resulting from the proposed Project require mitigation to reduce those impacts to less-than-significant levels. Potential impacts from construction on nesting birds could primarily occur from temporary construction noise and clearing and grubbing of the site. The Project will result in the permanent and temporary loss of potential foraging habitat for some migratory and resident birds. However, this loss is expected to be a less-than-significant impact because of the amount of similar habitat in the vicinity. Preconstruction surveys will occur before all ground-disturbing activities commence, and these activities will occur outside of the nesting season (generally February 1 through August 31), where feasible. The potential impacts of the aforementioned actions and the potential for loss of bird species from collisions with structures and vehicles would be significant in the absence of mitigation. However, mitigation measures designed to minimize these potential impacts to less than-significant levels are detailed in Section 5.2.3.

Burrowing Mammals This section provides a summary of potential impacts to burrowing mammals, specifically, American badger, desert kit fox, and Yuma hispid cotton rat.

American badger and desert kit fox have low potential to occur in the BSA, but they are documented in the SBSSNWR (USFWS 2018). Both species have potential to burrow in berms and around agricultural fields.

Yuma hispid cotton rat is known to burrow in dense vegetation in irrigation canals and drains and in dense riparian or marsh vegetation types, and to forage in agricultural lands. One California

Natural Diversity Database (CNDDB) occurrence of this species was documented, but this species is reported as "common" in the SBSSNWR (USFWS 2018). Yuma hispid cotton rat has moderate potential to occur in canals and drains and on agricultural lands within the BSA. The Invasive Southwest Riparian Woodland and Shrubland or North American Arid West Emergent Marsh within the BSA also provide suitable habitat.

Direct impacts to these species would include being crushed in burrows during clearing and grading. Indirect impacts to these species would include disturbance associated with lighting, noise, and dust during construction. Biologists would look for burrowing mammal species during preconstruction surveys. If a population of the Yuma hispid cotton rat is present, it would not likely represent a substantial component of the region's population and impacts to individuals would not preclude the ability for the species to be self-sustaining. With the implementation of mitigation measures, including worker training, preconstruction surveys, and biological monitoring, impacts to the American badger, desert kit fox, and Yuma hispid cotton rat will be less than significant.

Special-status Bat Species Eight special-status bat species have low potential to forage in the BSA in agricultural lands, riparian areas, and marshes:

- Big free-tailed bat
- California leaf-nosed bat
- Mexican long-tongued bat
- Pallid bat
- Pocketed free-tailed bat
- Spotted bat
- Western mastiff bat
- Western yellow bat

The roosting potential is low in scattered trees or structures in or near the BSA. Temporary impacts to bats would include noise, lighting, and removal of agricultural lands for temporary construction use. Direct impacts would include collision with structures or electrocution. Through implementation of mitigation measures such as worker environmental awareness training, lighting and noise abatement, and gen-tie line design, impacts to special-status bats will be less than significant.

Other special-status species: The list of 44 potentially occurring special-status wildlife species analyzed was built by querying the CNDDB and the U.S. Fish and Wildlife Service (USFWS) Information for Planning and Consultation, as well as other publicly available studies, information, and resources, for special-status biological resources in a 12 U.S. Geological Survey-quadrangle (AFC Appendix 5.2A, Table A-2). A 12-quadrangle area is approximately the equivalent of a 15-mile buffer from BSA (the BSA spans two quadrangles, and all adjacent quadrangles were included). Of the 44 species analyzed, 21 are not expected to occur in the BSA because of lack of suitable habitat or they were not observed during protocol-level surveys. The 21 species that are not expected to occur were not discussed further.

d) Please conduct surveys for desert pupfish and discuss direct, indirect, and cumulative impacts to the species from project activities and mitigation measures to mitigate adverse impacts, effectiveness of the measures, and any monitoring plans that may be needed.

Response: Based on data from CDFW and USFWS, desert pupfish are presumed present in the Project vicinity and no surveys are necessary² (Appendix DA 5.2-1 submitted under a request for confidential designation). Desert pupfish are restricted to IID managed drains, canals, and other channels. The MBGP will have no impact on IID canals and drains other than crossing with above ground pipes and gen-tie line.

Please see response above to DA 7 Site Conditions and Species Discussion - Appendix (g)(13)(1) for a discussion on proposed avoidance and minimization measures.

8. Desert Pupfish Surveys - Appendix B (g) (13) (A)

A regional overview and discussion of terrestrial and aquatic biological resources, with particular attention to sensitive biological resources within 10 miles of the project. Include a map at a scale of 1:100,000 (or other suitable scale) showing sensitive biological resource location(s) in relation to the project site and related facilities and any boundaries of a local Habitat Conservation Plan or similar open space land use plan or designation. Sensitive biological resources include...

Information required to make AFC conform with regulations:

This listed species (desert pupfish) occurs within the project area and linears and must be evaluated for impacts. If surveys are not performed for this species, please explain why and describe agency coordination involved in making that decision. Please see above Appendix (g)(13)(1) for additional data adequacy needs.

Response: Based on data from CDFW and USFWS, desert pupfish are presumed present in the Project vicinity and no surveys are necessary² (Appendix DA 5.2-1 submitted under confidential designation). Desert pupfish are restricted to IID managed drains, canals, and other channels. The MBGP will have no impact on IID canals and drains other than crossing with above ground pipes and gen-tie line.

Please see response above to DA 7 Site Conditions and Species Discussion – Appendix (g)(13)(1) for a discussion on proposed avoidance and minimization measures.

9. Desert Pupfish Surveys, Survey Forms, and Biologist Qualifications – Appendix B (g) (13) (D)

A description and results of all field studies and seasonal surveys used to provide biological baseline information about the project site and associated facilities. Include copies of the California Natural Diversity Database records and field survey forms completed by the applicant's biologist(s). Identify the date(s) the surveys were completed, methods used to complete the surveys, and the name(s) and qualifications of the biologists conducting the surveys...

Information required to make AFC conform with regulations:

a) Please conduct surveys for desert pupfish and provide a description and results of pupfish surveys conducted using appropriate field survey protocols during the appropriate season. Contact appropriate agencies to determine the current protocol to use for this species.

230510115014 f2d74938 20

-

² Jacobs, CDFW, and USFWS met on June 7, 2023 where agencies confirmed that desert pupfish surveys are not required because presence of desert pupfish is presumed. Attendee list: King, Morgan, Salamy, Jerry, Rasmussen, David, Xayachack, Lindsey, Rodriguez, Magdalena, Banks, Rose, Daniels, Warner (Brett), Land, Charley, Kowalski, Kent, Sirchia, Felicia, Menjivar, Stephanie, Davydova-Flores, Maria

Response: Based on data from CDFW and USFWS, desert pupfish are presumed present in the Project vicinity and no surveys are necessary.

b) Please provide copies of CNDDB survey forms and the qualifications of the biologists who conducted surveys. Please provide discussions with agencies regarding the use of appropriate field survey protocols.

Response: The resumes of the six primary biologists who conducted the MBGP biological surveys are provided in Appendix DA 5.2-2. Protocol-level plant surveys were conducted by Morgan King and Rachel Newton. Reconnaissance-level wildlife surveys were conducted by Morgan King, Robert Hernandez, and Rebecca John. Marsh bird surveys were conducted by Katherine Sliwa and Courtney Conway. No desert pupfish surveys were conducted for MBGP.

Table DA 5.2-3 provides the dates and personnel when surveys were conducted.

Table DA 5.2-3. Biological Survey and Aquatic Resource Delineation Dates and Personnel

Dates	Biologists	Survey Description ^a
February 28 through March 3, 2022	Rachel Newton and Rebecca John	Aquatic resource delineation and reconnaissance-level wildlife survey
March 4, 2022	Rachel Newton and Morgan King	Protocol-level botanical surveys
March 5 through 12, 2022	Rachel Newton and Morgan King	Protocol-level botanical surveys, reconnaissance-level wildlife surveys
March 13, 2022	Rachel Newton and Morgan King	Aquatic resource delineation and reconnaissance-level wildlife survey
March 15, 2022	Rachel Newton and Eric Weis	Aquatic resource delineation and reconnaissance-level wildlife survey
March 19, 2022	Morgan King and Hannah Worthington	Protocol-level botanical surveys
May 6 through 31, 2022	Kathryn M. Sliwa and Courtney J. Conway	Protocol-level Yuma Ridgway's rail and California black rail surveys
November 4, 2022	Robert Hernandez	Reconnaissance-level biological survey

^a Biologists botanists, and subconsultants were hired by the Applicant to conduct surveys for three separate BHER projects during the same field efforts: Black Rock Geothermal Project, Elmore North Geothermal Project, and MBGP. These dates and descriptions were for all projects and surveys to account for overlapping project features and buffers. Auxiliary features will be used by all three facilities and included in duplicate in all permit applications.

CNDDB records (under confidential designation) were submitted digitally on May 24, 2023, for the special-status species observed during biological surveys of MBGP and associated buffers.

The agencies were not consulted prior to 2022 surveys as biologists followed agency approved protocols or guidelines where available:

- Botany Protocols for Surveying and Evaluating Impacts to Special Status Native Plant
 Populations and Sensitive Natural Communities (CDFW 2018) and Guidelines for conducting and
 reporting botanical inventories for federally listed, proposed and candidate plants (USFWS 1996)
- Burrowing Owl Staff Report on Burrowing Owl Mitigation (CDFG 2012)

- Biologists are currently conducting breeding season burrowing owl surveys (in coordination with CDFW) to satisfy the impact analysis step
 - June 5-9, 2023: first breeding season survey (within peak breeding season).
 - July 5-15, 2023: second breeding season survey will be conducted (also within peak breeding season and in accordance with CDFW guidelines that one survey should take place between June 15 and July 15).
 - Approximately August 4, 2023: preliminary report will be prepared summarizing the results of the first two survey sessions.
 - Prior to August 31, 2023: third survey.
 - Between September 1, 2023, and January 31, 2024: fourth non-breeding season survey.
 - Approximately December 31, 2023: submission of final survey report.
- Marsh Birds including Yuma Ridgway's rail Standardized North American Marsh Bird Monitoring Protocol (Conway 2011).

10. Agency Discussions - Appendix B (g) (13) (D) (i)

Current biological resources surveys conducted using appropriate field survey protocols during the appropriate season(s). State and federal agencies with jurisdiction shall be consulted for field survey protocol guidance prior to surveys if a protocol exists;

Information required to make AFC conform with regulations:

a) Please provide discussions with agencies regarding the use of appropriate field survey protocols.

If no discussions occurred, please contact state and federal agencies to determine which survey protocols are appropriate for the species in the area where a protocol exists.

Response: Agency communications to date are provided in Appendix DA 5.2-3a.

Burrowing owl: The California Department of Fish and Wildlife (formerly Game) 2012 Staff Report on Burrowing Owl Mitigation defines three survey steps (Appendix DA 5.2-3b). The 2022 wildlife reconnaissance level surveys satisfied the first two steps of the protocol, habitat assessment and determining occupancy. The third step, impact analysis, will be satisfied by conducting breeding season burrowing owl surveys. Breeding season burrowing owl surveys in the BSA plus 100-meter buffer in accordance with the Staff Report on Burrowing Owl Mitigation (CDFG 2012; Appendix DA 5.2-3b) guidelines are being conducted in coordination with input from CDFW(Appendix DA 5.2-3a). As discussed in DA 9(b), three breeding season surveys and one follow-up non-breeding season survey will be conducted. Surveys will be scheduled with a three-week lapse. Two surveys will be conducted within the peak breeding season, defined as from April 15 through July 15 (CDFG 2012). Breeding season is defined as from February 1 through August 31 and nonbreeding season September 1 through January 31. Results from breeding season surveys will be used to quantify mitigation and impacts to burrowing owls.

b) The appropriate survey protocol for the Yuma Ridgway's rail (Yuma Ridgway's Rail Survey Protocol for Project Evaluation, August 2017) was not used for surveys.

Response: Appendix DA 5.2-3c provides the marsh bird technical survey report, *Distribution and occupancy of Yuma Ridgway's rails within proposed geothermal development areas in Imperial Valley,*

California, (Sliwa and Conway 2022). These sites are in an area that has historically used the Standardized North American Marsh Monitoring Protocol (Conway 2011) and, hence, those survey methods were used for efficiency and compatibility rather than the Yuma Ridgway's Rail Survey Protocol (USFWS 2017). Per the USFWS 2017 protocol:

"To help survey efficiency, if a site has historically used the National Marsh Bird Protocol but is planned for a potential project, the format of the National Marsh Bird Protocol can still be done".

11. Wetlands Staff Qualifications and Wetland Impacts - Appendix B (g) (13) (D) (iii)

If the project or any related facilities could impact a jurisdictional or non-jurisdictional wetland, provide completed Army Corps of Engineers wetland delineation forms or determination of wetland status pursuant to Coastal Act requirements, name(s) and qualifications of biologist(s) completing the delineation, the results of the delineation and a table showing wetland acreage amounts to be impacted.

Information required to make AFC conform with regulations:

- a) Please provide the qualifications of the biologists who performed the delineation.
 - **Response:** The resume of the lead wetland biologist, Rachel Newton, is provided in Appendix DA 5.2-2.
- b) Please provide a table showing wetland impact (permanent and temporary) acreage amounts.

Response: Approximately 11.17 acres of Permanent Wetland Impacts and 13.18 acres of Temporary Wetland Impacts are anticipated. An Aquatic Resources Delineation Report is currently underway and will be provided in early July 2023. The ARDR will provide more specifics on this acreage breakdown.

12. Species Impacts and Sonny Bono Salton Sea National Wildlife Refuge Impacted Species - Appendix B (g) (13) (E) (i)

...all impacts (direct, indirect, and cumulative) to biological resources from project site preparation, construction activities, plant operation, maintenance, and closure. Discussion shall also address sensitive species habitat impacts from cooling tower drift and air emissions;

Information required to make AFC conform with regulations:

a) Pupfish are known to occur in canals and drainages in the area of the project. Impacts cannot be determined for desert pupfish since surveys were not conducted. There is no information in the AFC that specifies where this species occurs in relationship to the project in order to conclude that the project would have no impacts (direct and indirect) to this species. Please conduct surveys for desert pupfish and contact appropriate agencies to determine the most current survey protocols to use. Please include copies of all email correspondence and record of conversations.

Response: Based on data from CDFW and USFWS, desert pupfish are presumed present in the Project vicinity and no surveys are necessary³ (Appendix DA 5.2-1 submitted under a request for confidential

230510115014 f2d74938 23

.

³ Jacobs, CDFW, and USFWS met on June 7, 2023 where agencies confirmed that desert pupfish surveys are not required because presence of desert pupfish is presumed. Attendee list: King, Morgan, Salamy, Jerry, Rasmussen, David, Xayachack, Lindsey, Rodriguez, Magdalena, Banks, Rose, Daniels, Warner (Brett), Land, Charley, Kowalski, Kent, Sirchia, Felicia, Menjivar, Stephanie, Davydova-Flores, Maria

designation). Desert pupfish are restricted to IID managed drains, canals, and other channels. The MBGP will have no impact on IID canals and drains other than crossing with above ground pipes and gen-tie line.

Please see response above to DA 7 Site Conditions and Species Discussion - Appendix (g)(13)(1) for a discussion on proposed avoidance and minimization measures.

Agency communications to date are provided in Appendix DA 5.2-3a.

b) There is no discussion of the Sonny Bono Salton Sea National Wildlife Refuge or the Imperial Wildlife Area, Hazard Tract and the species that occur at these. They are adjacent to the project site and linear routes and contain a variety of wildlife species that are species of special concern.

Please provide a discussion of the Sonny Bono Salton Sea National Wildlife Refuge and the Imperial Wildlife Area, Hazard Tract, and possible impacts to these areas from the project and impacts to species from project activities.

The potential temporary impacts to the adjacent SBSSNWR and Imperial Wildlife Area are discussed below.

Sonny Bono Salton Sea National Wildlife Refuge and Imperial Wildlife Area – Potential Construction Impacts

Construction could have temporary impacts to special-status wildlife in the adjacent SBSSNWR and the Imperial Wildlife Area. The construction period is temporary and finite. Temporary impacts could occur from collisions with vehicles, collision with power line conductors or towers, electrocutions, air emissions, disturbance from noise, or disturbance from nighttime lighting. With the implementation of worker environmental awareness training, pre-construction surveys, and avoidance and mitigation measures proposed by the Applicant, there will be no significant, unmitigated environmental impacts associated with the construction of MBGP on adjacent properties.

Construction activities may also result in an increase in accidental road kills due to increased vehicle traffic. Direct losses of animals in and adjacent to the Project may occur as a result of disturbance (such as, where flushing of adults off nests or abandonment of nests results in loss of eggs or young birds due to predation or exposure). If an individual special-status wildlife species is present, it would not likely represent a substantial component of the region's population and impacts to individuals would not preclude the ability for the species to be self-sustaining. Implementation of mitigation measures such as speed limits, pre-construction surveys, monitoring, will reduce impacts to less than significant.

Equipment used during construction of the facilities would result in air emissions of particulate matter, nitrogen oxides, carbon monoxide, volatile organic compounds, and sulfur dioxide. These pollutants have the potential to affect biological resources. Detailed information on construction emissions is included in AFC Section 5.1, Air Quality. Construction emissions are expected to be below applicable ambient air quality health and secondary standards and, likewise, would be below significance criteria established for impacts to wildlife.

Project construction at the plant site would not result in significant direct or indirect impacts to wildlife movement corridors because of the already highly fragmented habitat present currently. In addition, the BSA is not within defined wildlife movement corridor. The fencing around the plant site is not expected to limit or impede foraging activity or general movements of wildlife species.

Noise from construction could temporarily discourage wildlife from foraging and nesting immediately adjacent to the Project area. Many bird species rely on vocalization during the breeding season to attract a mate within their territory. Noise levels from certain construction activities could reduce the reproductive success of nesting birds. The construction period is relatively short, and wildlife usually become habituated to ongoing general construction noise. As a result of these design features, the temporary nature of these activities, and the adherence to noise reducing mitigation measures, the noise levels at the Project fence line are not expected to have any significant impact on nearby wildlife resources.

Bright night lighting could disturb wildlife using areas adjacent to the MBGP (such as, nesting birds, foraging mammals, and flying insects). Night lighting is also suspected to attract migratory birds to areas and, if the lights are on tall structures, collisions could occur. Additionally, certain lighting may attract insects which in turn may attract birds, such as the short-eared owl, as well as bats to forage. The MBGP lighting will meet the requirements for security, safety, and will be shielded and pointed downward and away from the habitat outside of the Project area to minimize impacts to nesting birds and other nearby wildlife, and to reduce the potential for avian and bat attraction and collision. With implementation of lighting mitigation measures, the impacts to special-status wildlife will be less than significant.

The MBGP will result in construction of above ground structures, including power plant, substation, and the gen-tie line (with approximately 23 poles), that could potentially result in bird and bat collisions. Birds and bats would be expected to forage in adjacent lands, and the Project area is in the Pacific flyway used by migrating birds. The installation of gen-tie lines and poles will be constructed according to the most recent avian-friendly guidelines (APLIC 2006), ensuring that conductor wires are appropriately spaced to minimize the potential of avian electrocution. In addition, markers will be placed and maintained on the highest-bird-use portions of the proposed gen-tie lines to increase visibility and monitored for effectiveness. Bird and bat collisions would be reduced to less than significant levels by implementation of measures provided in AFC Section 5.2.3.

Sonny Bono Salton Sea National Wildlife Refuge and Imperial Wildlife Area – Potential Operational Impacts

Operation of the MBGP has potential to have direct and indirect impacts to special-status wildlife in the adjacent SBSSNWR and the Imperial Wildlife Area. Direct impacts could result in mortality of wildlife by crushing or vehicle collisions, collision with structures, or electrocution during operation and maintenance activities as wildlife species travel to and from the protected areas. Implementation of the impact avoidance, minimization, and mitigation measures will reduce the Project's potential impacts on listed and special status wildlife species and those species using the adjacent properties to a level of insignificance.

For protected wildlife species, indirect impacts are possible from the noise associated with the operations of the proposed Project. In general, nearly all equipment will be specified to have near-field maximum noise levels that do not exceed 90 dBA at three feet from the activity (or 85 dBA at three feet where available as a vendor standard) to limit the noise exposure of plant personnel to acceptable levels. It is expected that during normal steady-state operations the 80 dBA threshold will not be exceeded beyond plant boundaries. Therefore, no significant noise impacts to special-status bird species would occur as a result of the operation of the Project.

Air Quality: The air quality impacts were assessed from construction and operation of the MBGP in Section 5.1 of the AFC.

Construction Air Emissions

Construction impacts will not cause or contribute to the violation of an ambient air quality standard (AAQS), with the exception of particulate matter with an aerodynamic diameter of 10 microns or less (PM $_{10}$). These standards were promulgated to protect public health and the environment. Therefore, impacts consisting of background and modeling impacts that are less than the AAQS are expected to have a less than significant impact on the environment. In the case of PM $_{10}$, the Project area's background PM $_{10}$ concentrations already exceed the California AAQS and the MBGP construction contributes approximately 14.7% of the AAQS for this finite and temporary activity (see AFC Table 5.1-33). To reduce the PM $_{10}$ impacts to less than significant levels, the Applicant will implement the following mitigation measures.

- All disturbed areas, including bulk material storage which is not being actively utilized, shall be
 effectively stabilized and visible emissions shall be limited to no greater than 20 percent opacity
 for dust emissions by using water, chemical stabilizers, dust suppressants, tarps or other suitable
 material such as vegetative ground cover.
- All onsite and offsite unpaved roads will be effectively stabilized, and visible emissions shall be limited to no greater than 20 percent opacity for dust emissions by paving, chemical stabilizers, dust suppressants and/or watering, except as otherwise provided for by Rule 801.
- All unpaved traffic areas 1 acre or more with 75 or more average vehicle trips per day will be effectively stabilized and visible emissions shall be limited to no greater than 20 percent opacity for dust emissions by paving, chemical stabilizers, dust suppressants and/or watering.
- The transport of bulk materials shall be completely covered unless six inches of freeboard space from the top of the container is maintained with no spillage and loss of bulk material. In addition, the cargo compartment of all haul trucks is to be cleaned and/or washed at delivery site after removal of bulk material.
- All track-out or carry-out will be cleaned at the end of each workday or immediately when mud or dirt extends a cumulative distance of 50 linear feet or more onto a paved road within an urban area
- Movement of bulk material shall be stabilized prior to handling or at points of transfer with application of sufficient water, chemical stabilizers or by sheltering or enclosing the operation and transfer line.
- The construction of any new unpaved road is prohibited within any area with a population of 500 or more unless the road meets the definition of a temporary unpaved road. Any temporary unpaved road shall be effectively stabilized, and visible emissions shall be limited to no greater than 20 percent opacity for dust emissions by paving, chemical stabilizers, dust suppressants and/or watering.
- Use alternative fueled or catalyst equipped diesel construction equipment, including all off-road and portable diesel-powered equipment to the extent feasible.
- Minimize idling time either by shutting equipment off when not in use or reducing the time of idling to 5 minutes as a maximum.
- Limit, to the extent feasible, the hours of operation of heavy-duty equipment and/or the amount of equipment in use.
- Replace fossil fueled equipment with electrically driven equivalents (provided they are not run via a portable generator set).

In addition, the air quality construction impacts were determined for secondary formation of particulate matter with an aerodynamic diameter of 2.5 microns or less (PM_{2.5}) and ozone to be less than significant (see AFC Table 5.1-31).

Operational Air Emissions

Operational impacts will not cause or contribute to the violation of an AAQS, with the exception of particulate matter with an aerodynamic diameter of 10 microns or less (PM₁₀). These standards were promulgated to protect public health and the environment. Therefore, impacts consisting of background and modeling impacts that are less than the AAQS are expected to have a less than significant impact on the environment. In the case of PM₁₀, the Project area's background PM₁₀ concentrations already exceed the California AAQS and the MBGP contributes approximately 9.5% of the AAQS (see AFC Table 5.1-30). In addition, the air quality operational impacts were determined for secondary formation of particulate matter with an aerodynamic diameter of 2.5 microns or less (PM_{2.5}) and ozone (see Table 5.1-28), a fumigation analysis (see AFC Section 5.1.10.1.2), and a nitrogen deposition analysis (see AFC Section 5.1.10.1.3). These analyses demonstrate that the Project would have a less than significant impact on the environment and on sensitive species and habitats.

Due to the warm climate in the Project area, with daily average winter temperatures ranging between 65- and 75-degrees Fahrenheit, it is unlikely that a significant amount of cooling tower drift would extend off the Project site before evaporation occurs. Considering the Project area is surrounded by irrigated agricultural land and nearby Salton Sea, the additional moisture from the cooling towers is expected to be negligible compared to moisture sources in the region and would not likely alter the local humidity level appreciably, resulting in no significant changes to sensitive habitats.

13. Noxious Weed Management – Appendix B (g) (13) (F) (i)

All measures proposed to avoid and/or reduce adverse impacts to biological resources;

Information required to make AFC conform with regulations:

Noxious weed management is not covered in the mitigation measures. There are 3 species (Russian thistle, giant reed, salt cedar) that occur in the project BSA. Please provide mitigation for noxious weeds which should include measures to avoid introduction and propagation of noxious weeds to areas of disturbance.

Response: The discussion below presents the weed mitigation measure.

Construction Mitigation Management to Avoid Harassment or Harm

The Project Owner will manage the construction site and related facilities in a manner to avoid or minimize impacts to local biological resources.

Typical measures are:

- Install a temporary fence and provide wildlife escape ramps for construction areas that contain steep
 walled holes or trenches if outside of an approved, permanent exclusionary fence. The temporary
 fence will be constructed of materials that are approved by USFWS and CDFW. The ramps will be
 located at intervals not greater than 1,000 feet and will be sloped less than 45 degrees. All animals
 discovered in trenches will be allowed to escape voluntarily (by escape ramps or temporary
 structures), without harassment, before construction activities resume, or be removed from the trench
 or hole by a qualified biologist and allowed to escape unimpeded.
- 2. Make certain all food-related trash is disposed of in closed containers and removed at least once a week.
- 3. Prohibit feeding of wildlife by staff or contractors.
- 4. Prohibit non-security related firearms or weapons from being brought to the site.

- 5. Prohibit pets from being brought to the site.
- 6. Minimize use of rodenticides and herbicides in the BSA.
- 7. Advise all employees, contractors, and visitors of the need to adhere to speed limits and to avoid any animals, including Burrowing Owls, which may be encountered on or crossing the roads to and from the BSA. The maximum speed on unpaved roads or on paved roads within 300 feet of occupied special-status species habitat will be restricted to 15 miles per hour or lower during construction.
- 8. Inspect all construction pipes, culverts, or similar structures with a diameter of four inches or greater for special-status species (such as burrowing owls) prior to movement or burial of pipe. Cap all pipes with a diameter of four inches or greater if they are to be left in trenches overnight or in storage areas outside of the construction laydown area.
- 9. Report all inadvertent deaths of special-status species to the appropriate Project representative. Injured animals will be reported to USFWS and CDFW and the Project Owner will follow instructions that are provided by USFWS and CDFW. All incidences of wildlife injury or mortality resulting from Project related vehicle traffic on roads used to access the Project will be reported in the MCR.
- 10. Confine construction activities to the plant, well pad, or pipeline side of any existing or constructed barriers (such as roads or levees), where feasible, to reduce the potential disruption associated with human presence within potentially occupied special-status species habitat.
- 11. Avoid Spread of Noxious Weeds. The Project owner shall implement the BMPs during construction and operation to prevent the spread and propagation of noxious weeds (as defined by the U.S. Department of Agriculture):
 - a. Limit the size of any vegetation and/or ground disturbance to the absolute minimum and limit ingress and egress to defined routes;
 - b. Reestablish vegetation or allow areas to revert back to previous agricultural production quickly on temporarily disturbed areas;
 - c. Prevent spread of non-native plants via vehicular sources by implementing Trackclean™ or other methods of vehicle cleaning for vehicles coming and going from construction sites. Earth-moving equipment and construction vehicles shall be cleaned within an approved area or commercial facility prior to transport to the construction site;
 - d. Use only weed-free straw, hay bales, and seed for erosion control and sediment barrier installations;
 - e. Invasive non-native species shall not be used in landscaping plans and erosion control; and
 - f. Monitor invasive weed species in the temporary disturbance areas (not reverted back to agricultural production) through implementation of a 3-year post-construction weed removal program. Every 3 years for a period of 9 years following construction, the Project owner will evaluate the need for control of exotic species in areas disturbed by construction of the power plant and its associated facilities. This requirement excludes the Invasive Southwest Riparian Woodland and Shrubland temporary impact area because this vegetation type is made up of two invasive weed species, giant reed and salt cedar and this vegetation type provides suitable wildlife habitat.

14. Agency Communications – Appendix B (g) (13) (H)

Submit copies of any preliminary correspondence between the project applicant and state and federal resource agencies regarding whether federal or state permits from other agencies such as the U.S. Fish and Wildlife Service, the National Marine Fisheries Service, the U.S. Army Corps of Engineers, the California Department of Fish and Game, and the Regional Water Quality Control Board will be required for the proposed project.

Information required to make AFC conform with regulations:

Please provide correspondence from state and federal resource agencies regarding whether federal or state permits will be required. If agencies were not contacted, please explain why.

Please contact all necessary agencies to discuss relevant permits needed for this project and provide a copy of emails and/or record of conversations.

Response: Appendix DA 5.2-3a provides the CDFW and USFWS record of communications to date.

15. Agency Contact and Communications – Appendix B (i) (2)

The name, title, phone number, address (required), and email address (if known), of an official who was contacted within each agency, and provide the name of the official who will serve as a contact person for Commission staff.

Information required to make AFC conform with regulations:

Please contact all the appropriate agencies and then provide an updated contact list. Staff has made inquiries and discovered the initial contacts for CDFW and USFWS. The CDFW contacts are Tonya Marshall, Magdalena Rodriguez, and Alisa Ellsworth. USFWS contacts are Vincent James and Felicia Sirchia. These may not be the individuals who actually review the project but may instead oversee staff who do.

Please explain/discuss which agencies were contacted and if not, why they were not contacted.

Response: All individuals listed within Table DA 5.2-4 were contacted and verified as the preliminary agency point of contact for the MBGP.

Table DA 5.2-4. Agency Contacts for Biological Resources

Issue	Agency	Contact Information
State-listed species	CDFW, Inland Deserts Region	Magdalena Rodriguez 3602 Inland Empire Blvd, Suite C-220 Ontario, CA 91764 (909) 484-0167
State-listed species	CDFW Salton Sea Program	Charles (Charley) Land 78078 Country Club Drive Suite 109 Bermuda Dunes, CA 92203 (760) 218-0063
Federally-listed species	USFWS	Vincent James/District Supervisor 777 E. Tahquitz Canyon Way, Suite 208 Palm Springs, CA 92262 (760) 322-2070

Issue	Agency	Contact Information
Section 404	U.S. Army Corps of Engineers (USACE)	Kyle Dahl 5900 La Place Ct Carlsbad, CA 92008 (760) 602-4834
Section 7 Consultation	USACE	Kyle Dahl 5900 La Place Ct Carlsbad, CA 92008 (760) 602-4834
Waters of the State	RWQCB – Colorado River Basin	Zakary Owens, P.G 73-720 Fred Waring Drive, Suite 100 Palm Desert, CA 92260 (530) 859-5515

16. Schedule for Permits - Appendix B (i) (3)

A schedule indicating when permits outside the authority of the commission will be obtained and the steps the applicant has taken or plans to take to obtain such permits.

Information required to make AFC conform with regulations:

Please provide a schedule of when permits outside the authority of the commission will be obtained and the steps the applicant has taken or plans to take to obtain such permits.

Response: The required permits tables has been updated and is provided as Table DA 5.2-5.

Table DA 5.2-5. Required Permits

Permit	Agency	Schedule	Status	Permit Application Submittal Date	Anticipated Issuance Date
Biological Opinion	USFWS	Prior to construction. The Service will provide biological opinion 135 calendar days after receipt of a complete initiation package.	Preparing application	July 1, 2023	June 1, 2024
CWA 404 Permit	USACE	Prior to construction	Preliminary	November 1, 2023	June 1, 2024
CWA 401 Certification	Colorado River Basin RWQCB	Prior to construction	Preliminary	November 1, 2023	June 1, 2024
Lake and Streambed Alteration Agreement	CDFW	Prior to construction	Preliminary	November 1, 2023	June 1, 2024

230510115014_f2d74938 31

5.7 Noise and Vibration

23. Operational Noise at Site Boundary - Appendix B (g) (4) (D)

An estimate of the project noise levels, during both construction and operation, at residences, hospitals, libraries, schools, places of worship or other facilities where quiet is an important attribute of the environment, within the area impacted by the proposed project.

Information required to make AFC conform with regulations:

Only cooling tower noise level was provided (Section 5.7.3.3.3 p. 5.7-9 to 5.7-10); however, the aggregate noise level from all operational equipment was not provided. Please provide the project's total operational noise level at one of the project site boundaries.

Response: MBGP's predicted noise impacts, including all steady-state operating equipment, at the nearest human receptor site is predicted to be 62 dBA.

230510115014_f2d74938 32

Appendix DA 5.2-1 Desert Pupfish Habitat - CONFIDENTIAL

Appendix DA 5.2-2 Staff Resumes



EDUCATION/QUALIFICATIONS

B.S., Wildlife, Fish and Conservation Biology, University of California, Davis, CA, 2005

MEMBERSHIPS AND AFFILIATIONS

Desert Tortoise Council, 2013 through present

SPECIAL TRAININGS

40-Hour Basic Wetland Delineation, 2018

Site Safety Coordinator, Hazardous Waste, 2018

Site Safety Coordinator – Construction, 2011

Desert Tortoise Handling Workshop, Desert Tortoise Council 2010

40-Hour Hazardous Waste Emergency Response and Operations (HAZWOPER), 2006

OTHER

- Length of service in the profession:17 years
- Year joined Jacobs: 2006
- Office location: Henderson, NV

Morgan King

BIOLOGIST

Morgan serves as the technical lead on renewable energy projects and transmission line projects in California and the desert southwest. Client services include California Environmental Quality Act and National Environmental Policy Act compliance during pre-construction siting and licensing, construction, and operation of the facilities on private and federal lands.

Morgan is a U.S. Fish and Wildlife Service Authorized Biologist for clearance and handling of Mojave desert tortoise (*Gopherus agassizii*), a federally and California state threatened species. She has over 10,000 hours supervising and conducting monitoring and surveys for desert tortoise. She also has extensive survey, monitoring, and compliance experience with burrowing owl (*Athene cunicularia*), common raven (*Corvus corax*), desert kit fox (*Vulpes macrotis*), and birds protected by the Migratory Bird Treaty Act.

Morgan has led special-status plant and wildlife pre-construction surveys on thousands of acres in desert southwest. This includes project setup, execution in field, data management, and prompt reporting results to client and agencies. She has managed over 100 field staff on several projects.

Morgan is a qualified botanist for federally endangered Coachella Valley milk-vetch (*Astragalus lentiginosus* var. *coachellae*) and federally and California state endangered Bakersfield cactus (*Opuntia basilaris* var. *treleasei*). She has extensive botanical resource experience for special-status plants and noxious weeds. She has successfully implemented arid west revegetation efforts on short term disturbance.

Morgan is a biological and natural resource technical lead and project manager. She has writing experience with Biological Assessments, Biological Evaluations, Environmental Assessments, Application for Certification, and technical survey reports for habitat assessment and special-status plants and wildlife. Morgan has written compliance mitigation and monitoring plans for evaporation pond and avian mortality study. She also is technical lead for monthly and annual compliance reports submitted to California Energy Commission, Bureau of Land Management, U.S. Fish and Wildlife Service, and California Department of Fish and Wildlife Service

Areas of Expertise

- U.S. Fish and Wildlife Service Authorized Biologist for Mojave Desert Tortoise
- Endangered Species Act compliance
- Endangered species surveys and monitoring
- Protocol-level surveys for plants and wildlife in desert southwest
- Arid West Preliminary U.S. Army Corps of Engineers wetland and Ordinary High Water Mark determinations
- Habitat and Biological Resource Assessment
- Technical writing and research



Relevant Project Experience.

Ivanpah Solar Electric Generating System, Nipton, San Bernardino County, California

Client: BrightSource Energy (siting, licensing, and construction); NRG Energy (operations)

Title: Lead Biologist and Project Manager

Start/End Dates: 2007 - Current

Scope/Description: Ivanpah Solar Electric Generating System (ISEGS) is a 3,600 acre solar electrical generating facility (concentrated solar power) with a combined net capacity of 377 megawatts (MW) located on Bureau of Land Management (BLM) land in San Bernardino County, California. The lead agency is California Energy Commission (CEC). Jacobs, formerly CH2M, has had over \$25 million dollars' worth of contracts on the \$2.2 billion-dollar project.

Responsibilities: Morgan has provided environmental compliance support at ISEGS for 15 years during siting, licensing, construction, and operations for two clients. BrightSource Energy was client during permitting from 2007 through 2010 and construction 2010 through 2013. NRG Energy took over operations of site in 2013 and is the current client.

Siting and Licensing (BrightSource Energy: 2007 through 2010): National Environmental Policy Act (NEPA) and California Environmental Quality Act CEQA permitting for ISEGS required both Environmental Impact Statement (BLM) and Application for Certification (CEC). Between 2007 and 2010, Morgan was the lead field biologist for pre-construction surveys of 3,600acre site including linear project components such as transmission lines and access roads. In 2007, she conducted protocol-level floristic surveys of area. Due to inadequate levels of rainfall in 2007, surveys had to be repeated in 2008. Surveys were conducted in accordance with the U.S. Fish and Wildlife Services (USFWS) 1996 botanical inventories guidelines, California Department of Fish and Wildlife (CDFW) 2000 guidelines, as well as California Native Plant Societies (CNPS) 2001 survey guidelines. In addition to floristic surveys, Morgan conducted California Desert Native Plant Act (CDNPA) inventory of cacti and yucca and habitat assessment of the one mile buffer of the project site. Field lead tasks included developing project instructions, overseeing 40 botanists, managing GPS/GIS data, analyzing results and preparing reports supporting AFC and EIS. During AFC preparation, she was supported Data Responses regarding botanical, wildlife, invasive weed, barrel cactus, storm water runoff and waters of the U.S. inquiries. The Final EIS was published in July 2010 and the Commission Decision was finalized in September 2010.

<u>Construction (BrightSource Energy: 2010 through 2013):</u> During construction, Morgan was Jacobs (formerly CH2M) on-site representative providing BrightSource with environmental compliance support. Morgan assisted implementation of Biological Resource Mitigation Implementation and Monitoring Plan (BRMIMP), which included standalone permits such as

the USFWS's issued Biological Opinion for Mojave desert tortoise and other species specific avoidance and monitoring plans. She was also involved with environmental compliance with mitigation requirements, such as habitat acquisition, unauthorized route closure, and desert tortoise exclusion fence permitting and installation. Morgan prepared biological sections of eight Environmental Assessments (EA) required during construction.

Mojave Desert Tortoise: Over the course of ISEGS construction, the project encountered approximately 300 Mojave desert tortoise requiring over 150 full-time biological monitors. In April 2011, the project met the Mojave desert tortoise take limit which resulted in the reinitiation of the October 2010 Biological Opinion. The revised Biological Opinion was issued in June 2011. During this time, Morgan was approved by USFWS and BLM as Mojave desert tortoise Authorized Biologist to handle and conduct clearance surveys. She acquired approximately 5,000 hours of construction monitoring, presence/absence and clearance survey experience and observed at least 100 tortoises in wild. She assisted with radio-tracking, transmitter and iButton application.

Morgan conducted fieldwork, prepared documents, consulted with agencies, and implemented several desert tortoise mitigation requirements: habitat acquisition, closure 50-unauthorized BLM routes, and 50-miles of desert tortoise exclusion fence. This required preparing EAs, California Department of Transportation Natural Environmental Study minimal impact (NESmi), and Biological Assessment for formal Section 7 consultation.

Special-status Plants and Noxious Weeds: Morgan implemented and managed project specific botanical compliance plans. This included tasks such as establishing and maintaining environmentally sensitive areas for rare plants in solar field and mitigation areas, nursery maintenance, annual survivorship monitoring, weed surveys, seed collection, and rare plant and noxious weed surveys. In addition, she supported mitigation habitat acquisition and permitting.

Revegetation: Morgan managed and implemented the site-specific Closure, Revegetation and Rehabilitation Plan. She has successfully implemented 50 acres of arid west revegetation. She conducts native seed collection and revegetation compliance monitoring. Revegetation monitoring requires quantitative vegetation assessments using belt transects and relevé plots. Data collection includes perennial plant cover, richness, density, diversity, and survivorship to assess success criteria. During construction she prepared Monthly Compliance Reports and Annual Compliance Reports.

Safety: During construction, Morgan was Jacobs onsite safety representative overseeing health and safety requirements for 180 subconsultant biologists.

<u>Operations (NRG Energy: 2013 through present):</u> During operations phase of ISEGS, Morgan was approved as Qualified Botanist and took over management of all botanical related compliance tasks, special-status plants, weeds, and revegetation. She currently conducts annual compliance monitoring and prepares Annual Compliance Reports. 2021 will be her 15th year supporting ISEGS and she provides our client with valuable project history and records. In 2021 she took over project management of this program.



Added Value (Challenges overcome): The project had significantly more tortoises than the 2010 USFWS Biological Opinion anticipated (300 versus 30), which resulted in a 2/3 construction halt. In less than 2.5 months, Jacobs reinitated formal consultation and had another Biological Opinion in place to continue construction. The number of tortoises required need of unanticipated husbandry program. Many gravid female tortoises were required to lay and hatch eggs in captivity which resulted in 150 hatchlings. These tortoises needed to be reared in captivity until adequate release size.

The CH2M subconsultants and lead Designated Biologists were terminated in 2012 upon discovery of falsifying data, illegally handling tortoise, and transporting tortoise across state-lines against agency direction. We were able to get agency approval and replacement Designated Biologists in place overnight.

During pre-construction surveys, botanists identified over 100 small and cryptic special-status cactus, desert pincushion (*Coryphantha chlorantha*). During desert tortoise clearance surveys (conducted at much narrower transect width and up to 7-times over an area), an additional 600 desert pincushion were located. This required use of adaptive management to salvage additional cactus according to common succulent regulations not laborious and costly special-status plant salvage requirements. A new long-term transplant nursery was established to house the additional cacti.

Three Confidential Geothermal Projects, Imperial County, California

Client: Confidential Client

Title: Lead Biologist

Start/End Dates: 2022 - Current

Scope/Description: A confidential client plans to develop three new geothermal power plants in Imperial County, California. The proposed sites are located adjacent to the Salton Sea. Client hired Jacobs to prepare California Energy Commission Application for Certification (AFC) for construction and operation for each of the three geothermal units, totaling 350 megawatts in compliance with CEQA. Additional biological permits for client include Incidental take permit and biological assessment/biological opinion.

Responsibilities: Morgan is the subject matter expert for biology. She preformed protocol-level botanical surveys on project features and performmed reconnasissance level wildlfie biological surveys. She mapped 17,000 acres of vegetation and land cover types to accommodate changes in project area and alternative alignments of transmission line and auxillary features. She is the lead author of the AFC biological resources section and associated biological techincal reports. Species of concern include western burrowing owl and Yuma Ridgway's rail (*Rallus obsoletus*).

Reid Gardner Generating Station, Moapa, Clark County, Nevada

Client: NV Energy

Title: Lead Biologist



Start/End Dates: 2022

Scope/Description: NV Energy hired Jacobs to support the conceptual site model for the Reid Gardner Generating Station. In support of the ecological risk assessment, Jacobs conducted a reconnaissance-level biological resources survey of source area groups and areas of potential exposure pathways for contaminants of concern from source area groups to receptors.

Responsibilities: Morgan conducted reconnaissance-level biological survey of the 907-acre site focusing on land-cover and vegetation mapping and assessment of potentially suitable wildlife habitat. Surveys included all species identified during Nevada Natural Heritage Program query and potentially BLM-sensitive occurring species. Results were included in the conceptual site model.

Red Rock Canyon National Conservation Area Trail and Road Intersections Improvements Project, Clark County, Nevada

Client: Federal Highway Administration, Central Federal Lands Highway Division

Title: Botanist

Start/End Dates: 2020 through 2022

Scope/Description: The proposed 6-mile multi-use trail would connect trails in the City of Summerlin with the Red Rock Canyon National Conservation Area (RRCNCA). In 2020, biological surveys included two potential alignments for review during the Environmental Assessment and Biological Assessment submitted to BLM. The Biological Opinion and Environmental Assessment were issued in 2021 and geotechnical analysis was performed shortly thereafter.

Responsibilities: Morgan supported pre-construction permitting surveys and conducted biological monitoring for the geotechncial analysis. In 2020, Morgan conducted special-status plant surveys of the two-proposed alignments (417 acres). The only rare plant observed was yellow twotone beardtongue (*Penstemon bicolor* ssp. *bicolor*). Surveys included inventory of cacti and yucca and noxious weeds within the disturbance area. Mojave desert tortoise surveys occurred concurrently with rare plant surveys. Morgan recorded three off-transect observations of live individual tortoise to support wildlife surveys.

In 2021, Morgan was approved as BLM's Field Contact Representative (FCR) and lead biological monitor for geotechnical analysis. She was approved by USFWS as Authorized Biologist for desert tortoise and was issued a Special Purpose Permit for desert tortoise and Gila monster (*Heloderma suspectum*) by the Nevada Department of Wildlife.

Confidential Project, Steptoe Slough Ely, White Pine County, Nevada

Client: Confidential **Title:** Lead Biologist

Start/End Dates: 2021 through present

Scope/Description: Confidential Steptoe Slough site is 6,6,70 acre site in

5



Great Basin Desert of White Pine County, Nevada. This is a former mill site for mineral (copper) extraction and processing, including a tailings storage facility.

Responsibilities: Morgan is Jacobs lead biologist conducting *Checklist for Ecological Assessment* to support Environmental Protection Agency's (EPA) ecological risk assessment/investigation process. This checklist compiles information on the physical and biological aspects of the site including, environmental setting, land use, potential contaminants, receptors and exposure pathways, special-status species, vegetation classification, and invasive species. Species of concern were relict dace (*Relictus solitarius*), greater sage-grouse (*Centrocercus urophasianus*), and several invertebrates endemic to the fresh water springs in Steptoe Valley.

R-42 Potable Water Storage Tank, Henderson, Clark County, Nevada

Client: City of Henderson

Title: Lead Biologist **Start/End Dates:** 2021

Scope/Description: The City of Henderson selected Jacobs to design proposed new potable water storage tank designated as R-42 and a connection to the Las Vegas Valley Water District facilities in the west Henderson area. This project is located on Bureau of Land Management (BLM) property in Clark County. Biological support will be provided to City of Henderson to inform necessary permitting.

Responsibilities: Morgan conducted protocol-level plant and wildlife surveys on approximately 20 acres of BLM. Fieldwork included Mojave desert tortoise presence-absence, burrowing owl, and special-status plants surveys. Surveys included all species identified during Nevada Natural Heritage Program query and potentially BLM-sensitive occurring species.

Confidential Solar Project, Mojave, Kern County, California

Client: Confidential

Title: Lead Biologist

Start/End Dates: 2020 - Current

Scope/Description: Confidential client proposes to construct an approximately 2,200-acre, 1,000 megawatts (MW) (pending), photovoltaic (PV) solar and energy storage facility in Kern County, California. Jacobs was contracted to provide CEQA siting and licensing support.

Responsibilities: Morgan is the lead biologist for Solar Project. She conducts fieldwork and leads CEQA biological compliance. In fall 2020, CDFW accepted western Joshua tree (*Yucca brevifolia*) as candidate for listing under California Endangered Species Act. Morgan led reconnaissance-level Joshua tree survey to inform mitigation requirements for client. She also led protocol-level Mojave desert tortoise surveys and assessed habitat for Swainson's hawk (*Buteo swainsoni*; State Threatened [ST]), Mojave ground squirrel (*Spermophilus mohavensis*, ST) and other special-status species. Survey results will inform preparation of Incidental Take Permit (ITP) and Environmental Impact Report (EIR).

Sagebrush Solar Storage Project, Willow Springs, Kern County, California

Client: Sagebrush Solar, LLC (Terra-Gen Power)

Title: Lead Biologist

Start/End Dates: 2020 - 2021

Scope/Description: Sagebrush Solar, LLC a subsidiary of Terra-Gen Power proposes to construct an 800-acre, 200 megawatts (MW), photovoltaic (PV) solar and energy storage facility in Kern County, California. Jacobs was contracted to provide CEQA siting and licensing support.

Responsibilities: Morgan is the lead biologist for Sagebrush Solar Storage Project. She conducts fieldwork and leads CEQA biological compliance. In fall 2020, CDFW accepted western Joshua tree (*Yucca brevifolia*) as candidate for listing under California Endangered Species Act. Morgan led CDFW protocol-level Joshua tree surveys to inform mitigation requirements for client. She also led protocol-level Mojave desert tortoise surveys and assessed habitat for Swainson's hawk (*Buteo swainsoni*; State Threatened [ST]) and other special-status species. Survey results were intended to inform preparation of Incidental Take Permit (ITP) and Environmental Impact Report (EIR).

Due to Swainson's hawk nests in vicinity, the client is no longer pursuing development of Sagebrush Solar Project.

Sanborn 2.0 Solar Project, Mojave, Kern County, California

Client: Sanborn Solar, LLC (Terra-Gen Power)

Title: Lead Biologist

Start/End Dates: 2020 - 2022

Scope/Description: Sanborn Expansion Solar, LLC a subsidiary of Terra-Gen Power proposes to construct a 1,200-acre, 220 megawatts (MW), photovoltaic (PV) solar and energy storage facility in Kern County, California. Jacobs was contracted to provide CEQA siting and licensing support.

Responsibilities: Morgan is the lead biologist for Sanborn Expansion Solar Project. She conducts fieldwork and leads CEQA biological compliance. In fall 2020, CDFW accepted western Joshua tree (*Yucca brevifolia*) as candidate for listing under California Endangered Species Act. Morgan led reconnaissance-level Joshua tree survey to inform mitigation requirements for client. She also led protocol-level botanical surveys and Mojave desert tortoise surveys and assessed habitat for Swainson's hawk (*Buteo swainsoni*; State Threatened [ST]), Mojave ground squirrel (*Spermophilus mohavensis*, ST) and other special-status species. Survey results will inform preparation of Incidental Take Permit (ITP) and Environmental Impact Report (EIR) Addendum to existing Sanborn Solar Project.

U.S. Navy, Naval Air Weapons Station China Lake, Ridgecrest, Kern and San Bernardino Counties, California

Client: U.S. Navy

Title: Lead Biologist

Start/End Dates: 2018 - Current

Scope/Description: NAWS China Lake is a 1.1-million-acre installation located in Western Mojave Desert. This installation provides facilities that develop and test weapons systems.

Responsibilities: Morgan is Jacobs lead biologist supporting various programs at NAWS China Lake. She has strong working relationship with base natural resources specialists and was approved by U.S. Fish and Wildlife (USFWS) as Mojave desert tortoise Authorized Biologist under 2019 Biological Opinion. She provides natural resources support of Environmental Protection Agency (EPA) investigation of early stage and late stage landfill sites (600 acres), completing numerous *Checklist for Ecological Assessment*. In addition, she provides oversight of natural resource compliance of Military Construction (MILCON) Earthquake Recovery Project (25 sites throughout installation). Compliance tasks includes protocol-level desert tortoise presence absence and clearance surveys, protocol-level burrowing owl surveys, Mohave ground squirrel (*Xerospermophilus mohavensis*; State Threatened [ST]) habitat assessment, and other wildlife and plant surveys.

U.S. Army National Training Center Fort Irwin, San Bernardino County, California

Client: U.S. Army

Title: Lead Biologist

Start/End Dates: 2017 - Current

Scope/Description: National Training Center Fort Irwin (Fort Irwin) is the U.S. Army's premier Combat Training Center, located in California's Mojave Desert (742,000 acres).

Responsibilities: Morgan is Jacobs lead National Environmental Policy Act (NEPA) biologist supporting various projects at Fort Irwin. She has strong working relationship with base natural resources specialists and environmental compliance staff.

Project: Dense Urban Terrain: Morgan was natural resource compliance and field lead for 1,400-acre survey focused on eight species of concern: desert tortoise, Mohave ground squirrel [ST]), burrowing owl, Lane Mountain milkvetch (Astragalus jaegerianus; FE), Barstow woolly sunflower (Eriophyllum mohavense), Clokey's cryptantha (Cryptantha clokeyi), desert cymopterus (Cymopterus deserticola), and Mojave monkeyflower (Diplacus [=Mimulus] mohavensis). The report was submitted to USFWS and used to inform the Environmental Assessment.

Project: Multi-Purpose Range Complex: Morgan was the natural resource lead for survey of the 2,899-acre complex.

Morgan was natural resource compliance and field lead for 2,899-acre survey focused on eight species of concern: desert tortoise, Mohave ground squirrel (ST), burrowing owl, Lane Mountain milkvetch (FE), Barstow woolly sunflower, Clokey's cryptantha, desert cymopterus, and Mojave

monkeyflower. The report was submitted to USFWS and used to inform the Environmental Assessment.

Southwest Gas (in partnership with Ameresco) located on U.S. Army National Training Center Fort Irwin, San Bernardino County, California

Client: Ameresco

Title: Natural Resource Project Lead

Start/End Dates: 2019 – 2020

Scope/Description: Southwest Gas, in partnership with Ameresco, identified a set of beneficial energy security and energy conservation measures to be implemented by the U.S. Army. A 6-inch (15-centimeter)-diameter steel pipeline would be installed to transport natural gas from an existing Kern River natural gas transmission line at the southeastern boundary of Fort Irwin into the cantonment area, where it would be metered by Southwest Gas. The pipeline alignment is 22 miles. The gas line would be entirely contained within Department of Defense land, with the exception of approximately 75 feet of pipeline that would extend across an existing BLM designated utility corridor from the Kern River transmission line to the boundary of Fort Irwin. Morgan was the lead biologist for natural resource surveys of 315-acres along the proposed pipeline.

Responsibilities: Morgan was field lead for California Environmental Quality Act (CEQA) plant and wildlife surveys. Biologists conducted protocol level desert tortoise (ST, FT) surveys, protocol level floristic surveys, and camera trapping for Mohave ground squirrel (ST). Other species included in surveys but not limited to included burrowing owl and desert kit fox. Morgan also ensured compliance with Desert Renewable Energy Conservation Plan (DRECP) requirements. The report was submitted to U.S. Army, BLM and USFWS and used to inform the Environmental Assessment.

Northern Corridor, St. George, Washington County, Utah.

Client: Utah Department of Transportation and Washington County

Title: Botanist

Start/End Dates: 2020

Scope/Description: The Northern Corridor is proposed roadway in St. George, Washington County, Utah through BLM's Red Cliffs National Conservation Area (Red Cliffs Desert Reserve). Biological surveys of three alternatives supported preparation of Environmental Impact Statement (EIS).

Responsibilities: Morgan, BLM approved botanist, used BLM's Assessment, Inventory, and Monitoring (AIM) protocols to conduct vegetation inventory at long-term monitoring plots (46 total). Sampling methods included floristic identification to species, richness, point-line intercept, height classifications, and soils. Data was collected in BLM specific program, Database for Inventory, Monitoring and Assessment (DIMA). Survey results were used to inform EIS.



Concurrently with AIM surveys, Jacobs biologists also conducted protocollevel Mojave desert tortoise surveys. Morgan provided incidental offtransect observations of tortoise and sign to support surveys.

Verde Connect, Cottonwood to Camp Verde, Yavapai County, Arizona

Client: Yavapai County and Federal Highway Administration

Role: Botanist

Start/End Dates: 2020

Scope/Description: Verde Connect is proposed roadway in Verde Valley from SR-260 to Cornville Road, between Cottonwood and Camp Verde, Yavapai County, Arizona. Biological surveys were used to inform Biological Assessment and Biological Evaluation.

Virgin River Bridge #1 Reconstruction, Beaver Dam to Littlefield, Mohave County, Arizona

Client: Arizona Department of Transportation and Federal Highways Administration

Title: Botanist

Start/End Dates: 2020

Scope/Description: Arizona Department of Transportation (ADOT) plants to rehabilitate Virgin River Bridge #1 to better accommodate truck volume and traffic on Interstate 15. Wetland fieldwork is to support update to 404 Permit and Mitigation Plan.

Responsibilities: Morgan conducted wetland and upland vegetation mapping to account for flooding changes that occurred after jurisdictional delineation was submitted. This data informed jurisdictional delineation revision, 404 permit, and riparian mitigation monitoring plan.

Added Value: Jacobs was able to reduce ADOT's liable wetland impact costs by providing current vegetation conditions.

Freeport Four Corners Uranium Federal Lands Project, Utah and Colorado

Client: Freeport Minerals Corporation

Title: Project Biologist

Start/End Dates: 2019 - Current

Scope/Description: The Freeport Four Corners Uranium Federal Lands Project supports the Historic Mine Opening Safety Program throughout the Four Corners area on the Colorado Plateau. Tasks include researching historic mining claims, investigating habitat at historic mining locations, reporting to client and BLM/U.S. Forest Service (USFS), and permitting the mine closures. Annual budget approximately \$3.5 million.

Responsibilities: During the initial historic mine field investigation, Morgan conducted biological resource and waters surveys. She assessed potentially suitable habitat and recorded incidental observations of species listed by Endangered Species Act, BLM-Sensitive species, USFS Sensitive species, and other special-status species as necessary. Prior to mine closure

construction, she supported protocol-level rare plant surveys.

Added Value: Field surveys were conducted in extremely remote locations and in challenging terrain. Field team has an exemplary safety record. At end of 2019 (5 years), there were no recordable incidents, 75,000 safe hours worked, and nearly 300,000 safe miles driven.

Four Corners Uranium Project - Tribal Lands, New Mexico and Arizona

Client: Cyprus Amax Minerals Company (Freeport McMoran Inc.)

Title: Lead Biologist

Start/End Dates: 2018 - Current

Scope/Description: The Four Corners Uranium Project - Tribal Lands is a Site Remediation Initial Investigation project at 94 abandoned uranium mines (approximately 600 acres) on Navajo Nation in Arizona and New Mexico. Navajo Nation and Cyprus Amax Minerals Company entered into a Consent Decree. The initial phase of the project is to submit Remedial Site Evaluations to U.S. Environmental Protection Agency (EPA) and Navajo Nation EPA to direct further remediation actions. The annual budget is approximately \$4 million.

Responsibilities: Morgan is lead biologist for Four Corners Uranium Project Tribal Lands. Prior to Remedial Site Evaluations, she performs habitat assessments for biological resources such as, species listed by Navajo Endangered Species List, species listed by federal Endangered Species Act, birds protected by Migratory Bird Treaty Act and other biological resources as necessary. Morgan ensures compliance with Navajo Nation Department of Fish and Wildlife Service and holds active Biological Investigation Permit valid throughout Navajo Nation. Morgan conducts fieldwork and monitoring for plant and wildlife species, such as Mexican Spotted Owl (Strix occidentalis lucida; FT), Mesa Verde cactus (Sclerocactus mesaeverde; FT), and golden eagle (Aquila chrysaetos). This includes formal consultation with Navajo Nation Department of Fish and Wildlife.

Ruby Pipeline, Wyoming, Utah, Nevada and Oregon

Client: Kinder Morgan

Title: Lead Field Biologist

Start/End Dates: April 2012 and August 2018

Scope/Description: Ruby Pipeline is a 42-inch diameter natural gas pipeline owned and operated by Kinder Morgan. The 680-mile pipeline spans four states; Wyoming, Utah, Nevada, and Oregon.

Responsibilities: Morgan was the field team lead botanist for restoration vegetation monitoring along Nevada sections of the pipeline right-of-way during two seasons.

Siskiyou Telephone Happy Camp to Somes Bar Fiber Connectivity Project, Siskiyou County, California

Client: Siskiyou Telephone Company

Title: Biologist

Start/End Dates: 2019

Scope/Description: Siskiyou Telephone Company received authorization to construct the 17-mile fiber optic broadband facility cable along State Highway 96 in Siskiyou County, California by the California Public Utilities Commission (CPUC). The California Department of Fish and Wildlife (CDFW) issued a Streambed Alteration Agreement (SAA) requiring biological monitoring support during construction.

Responsibilities: Morgan, CPUC approved biological monitor, conducted surveys, monitoring, and reporting to comply with SAA and approved Mitigation and Monitoring Plan. Biological compliance included providing worker environmental training, delineating environmentally sensitive areas, nesting bird surveys, monitoring and avoidance, and weekly and monthly reporting. Biologists also ensured compliance with U.S. Forest Service Klamath National Forest biological requirements with oversight from Happy Camp Oak-Knoll Ranger District. Active oprey (*Pandion haliaetus*) and bald eagle (*Haliaeetus leucocephalus*) nests were avoided and monitored. Biological monitors implemented avoidance measures to Northern Spotted Owl (*Strix occidentalis caurina*) Core areas in Klamath National Forest.

Aquatic Resources Delineation on State Highway 75, Ketchum, Blaine County, Idaho

Client: Idaho Department of Transportation

Title: Biologist

Start/End Dates: 2019

Scope/Description: Idaho Transportation Department is proposing to repair deficient pavement and replace culverts on a 7-mile segment of State Highway 75 from Ketchum north to the North Fork Campground in Blaine County, Idaho. Fieldwork was conducted to support Aquatic Delineation Report for submittal to U.S. Army Corps of Engineers, Walla Walla District.

Responsibilities: Morgan conducted fieldwork under a lead Wetland Scientist to identify aquatic resources and conduct jurisdictional delineation of survey area.

Sevenmile Creek Wetland Mitigation, Fishlake National Forest, Sevier County, Utah

Client: Federal Highway Administration, Central Federal Lands Highway Division (CFLHD)

Title: Botanist

Start/End Dates: 2018-2019

Scope/Description: The CFLHD established a mitigation site along Sevenmile Creek to compensate for impacts to wetlands and waters from reconstruction of Utah Forest Highway 39. Sevier County on the Fishlake National Forest. Mitigation monitoring satisfies requirements in the Section 404 permit.

Responsibilities: Morgan conducted vegetation and hydrological mitigation monitoring for two seasons at Sevenmile Creek Wetland Mitigation area. Monitoring including transects and Daubenmire plots to assess percent cover for woody and herbaceous vegetation. In addition, protocol requires inventory of woody vegetation survival, presence of noxious weeds, and hydrological monitoring.

Needles 3MT Railroad Improvement, Needles to Goffs, San Bernardino County, California

Client: Burlington Northern Santa Fe Railroad Company (BNSF)

Title: Biologist

Start/End Dates: 2018

Scope/Description: The Needles 3MT project was to improve approximately 30 miles of existing BNSF railway.

Responsibilities: Morgan conducted protocol-level desert tortoise presence absence surveys using linear project protocol over approximately 30 miles of existing railway.

Equipment Concentration Site on Marine Corps Logistics Base Barstow, Yermo Annex, San Bernardino County, California

Client: U.S. Army Reserve

Title: Biologist

Start/End Dates: 2018

Scope/Description: The Marine Corps Logistcs Base in Barstow is a supply and maintenance installation occupying 2,400 acres in San Bernardino County, California. The U.S. Army Reserve proposed to construct and operate an Equipment Concentration Site.

Responsibilities: Morgan conducted protocol-level desert tortoise presence absence survey on 46-acre site. Her biological report was used to inform a Biological Evaluation and Environmental Assessment.

U.S. Air Force, Nellis Air Force Base, Las Vegas, Nevada

Client: U.S. Air Force

Title: Natural Resource Project Manager

Start/End Dates: 2017

Scope/Description: Fence to Fence contract implemented between 2016 and 2020 for Nellis Air Force Base (AFB).

Responsibilities: Morgan is the natural resources project manager for the Fence to Fence contract implemented between 2016 and 2020 for Nellis AFB. This includes revisions to the Integrated Natural Resource Management Plan (INRMP), and tasks applying to federally threatened desert tortoise, special-status plants and weeds as the Natural Resource Manager directs.

Doble 33-kilovolt Distribution Line Rebuild Project, San Bernardino County, California

Client: Southern California Edison

Title: NEPA Biological Resources Lead

Start/End Dates: 2016 - 2017

Scope/Description: Doble 33-kilovolt (kV) Distribution Line Rebuild is a replacement of a 15-mile transmission line that spans from Lucerne Valley to Holcomb Valley in San Bernardino County, CA. Currently in permitting phase.

Responsibilities: Morgan is the lead NEPA biologist for this project. Work includes coordination with lead agency, U.S. Forest Service, in preparation of EA and Biological Assessment/Biological Evaluation. A portion of this project goes through BLM land which is under Desert Renewable Energy Conservation Plan (DRECP) requirements. Morgan prepared DRECP checklist and ensured project compliance with DRECP regulations.

Morgan was also involved with both the desert tortoise and botanical surveys in support of these documents. This project occurs on two sensitive natural communities, Carbonate Soils and Pebble Plains which provide habitat for several federally listed plant species: Cushenbury oxytheca (*Acanthoscyphus parishhii var. goodmaniana*; Federally Endangered [FE]), Cushenbury milkvetch (*Astragalus albens*; FE), Ash-grey paintbrush (Castilleja cinerea; federally threatened [FT]), Bear Valley sandwort (*Eremogone ursina*; FT), Parish's daisy (Erigeron parishii; FT), Southern mountain wild buckwheat (*Eriogonum kennedyi var. austromontanum*; FT), Cushenbury buckwheat (*Eriogonum ovalifolium var. vineum*; FE), California taraxacum (*Taraxacum californicum*; FE), and San Bernardino bluegrass (*Poa atropurpurea*; FE). Other listed or sensitive wildlife species that occur in project vicinity include Mojave desert tortoise (FT and ST), Golden Eagle (*Aquilla chrysaetos*), California spotted owl (*Strix occidentalis occidentalis*), and Nelson's bighorn sheep (*Ovis canadensis nelsoni*).

Environmental Compliance for Union Pacific Railroad, various locations in western U.S.

Client: Union Pacific Railroad

Title: Project Manager and Biologist

Start/End Dates: 2014 - Current

Scope/Description: Union Pacific Railroad (UPRR) operates over 32,000 route miles over 23 western states. Jacobs has a Master Services Agreement to provide environmental compliance support, as necessary.

Responsibilities: Since 2014, Morgan has provided UPRR program with environmental compliance support in California and Wyoming.

<u>BLM Reclamation Plan (Wyoming)</u>: Morgan is the Project Management to prepare Reclamation Plans for BLMs Rawlins Field Office under BLM and UPRR Right-of-Way grants.

<u>Mud Pot (Yuma Substation, Niland, Imperial County, California):</u> In 2018, a moving geothermal anomaly, "mud pot," threatened to impact UPRR's eastwest mainline railway for Port of Los Angelos. Morgan was called in to support State of California Emergency status. Jacobs provided

environmental compliance and other permitting support during this emergency response. Compliance support included assessing permitting constraints (404, 401, 402) and biological and aquatic resources. In record time, Jacobs secured U.S. Army Corps of Engineers 404 permit, Imperial Irrigation District encroachment permit, Regional Water Quality Control Board 401 and surface water discharge permits and Imperial County boring and well permits. Morgan was integral in setting up real-time photo logs that could be exported to client daily. UPRR commended Morgan in her emergency response role. UPRR requested that Morgan manage all agency communication and escorts at field site.

Between 2018 and 2020, the mud pot slowly migrated through and past UPRRs mainline railway. The mud pot has also impacted Kinder Morgan pipeline and Caltrans emergency services highway.

Special-status Species Compliance (Yuma Substation, Palm Springs, Riverside County, California): UPRR follows avoidance and minimization guidance in the Coachella Valley Multiple Species Habitat Conservation Plan (CVMSHCP). Morgan conducts surveys to avoid impacts to Coachella Valley milkvetch (Astragalus lentiginosus var. coachellae; FE), Coachella Valley fringe-toed lizard (Uma inornata; FT, SE), and Mojave desert tortoise.

<u>Desert tortoise and Migratory Bird Treaty Act Compliance (Riverside and San Bernardino counties, California):</u> Morgan provides UPRR with as-needed biological monitoring and training support in southern California. In desert tortoise habitat, she provides required Worker Environmental Awareness Program. She provides monitoring support when maintenance or emergency work is conducted in desert tortoise habitat. She performs nest surveys for species protected by Migratory Bird Treaty Act.

U.S. Air Force, Edwards Air Force Base, Rosamond, Kern County, California

Client: U.S. Air Force

Title: Biologist

Start/End Dates: January 2016-September 2017

Scope/Description: Edwards Air Force Base is 250,000 acre installation home to the Air Force Test Center, Test Pilot School, and National Aeronautics and Space Administration's (NASA) Armstrong Flight Research Center.

Responsibilities: Morgan supported the natural resources staff as USFWS Authorized Biologist for Mojave desert tortoise. She provided fieldwork in support of various ground disturbing activities.

Mojave Solar Project, Hinkley, San Bernardino County, California

Client: Abengoa Solar

Title: Designated Biologist

Start/End Dates: 2013 - 2015

Scope/Description: The 1,800-acre Mojave Solar Project is a solar-thermal electric generating facility (solar trough) with a combined gross electrical output of 280 MW. Annual budget \$1.5 million.

Responsibilities: Morgan served as the CEC's lead Designated Biologist which required that she was also permitted as a USFWS Authorized Biologist for desert tortoise. The Designated Biologist acts as the liaison between the CEQA and NEPA agencies and client for compliance with biological resource permits. This required daily interactions with client and agencies. The lead CEQA agency was the CEC followed by the CDFW and the lead NEPA agency was Department of Energy. This included overseeing biological compliance for several species; Mojave Desert tortoise (FT, ST), Mojave ground squirrel (ST), federally and state protected western burrowing owl, and several state protected special-status plants. She also managed and ensured project compliance with other biological resource requirements including invasive weed plan, common raven plan, evaporation pond plan, avian mortality study, and the Biological Resource plan, Biological resource Mitigation Implementation and Monitoring Plan (BRMIMP). She acted as the technical lead for Evaporation Pond Monitoring and Adaptive Management Plan and Bird Monitoring Study (as part of the USFWS Bird and Bat Conservation Strategy) looking at impacts to species protected under the Migratory Bird Treaty Act. She also maintained the USFWS MBTA special-purpose utility permit (SPUT) for collecting and managing carcasses and partial remains of birds protected by the MBTA.

During these tasks, she also oversaw a team of 30 biological monitors which requires training on all applicable biological resource compliance plans. Morgan was Jacobs (formerly CH2M's) onsite health and safety program representative.

Added Value (Challenging overcome): Our client, Abengoa, was a Spanish based company that staffed with Spain individuals. Spain does not have rigorous environmental regulations. Jacobs was hired to provide third-party oversight to their environmental compliance permits. The role of Designated Biologist was defined to report directly to agencies. It was extremely challenging to work with a company that has cultural biases against following environmental regulations. Abengoa has contracted several different consultants because their resistance to following required environmental permits. Out of 5 known consultants to support this client, Jacobs lasted the longest at 3-years. When Jacobs was replaced, Abengoa had to hire 5 individuals to replace Morgan alone.

Our client point-of-contact was fired in 2014 for sexual harassment claims against several Jacobs employees and subconsultants.

Topock Compressor Station, Needles, San Bernardino County, California

Client: Pacific Gas & Electric

Title: Lead Botanist

Start/End Dates: January 2011-December 2012

Scope/Description: Topock Compressor Station is a Pacific Gas & Electric (PG&E) operated natural gas compressor station.

Responsibilities: Morgan performed summer/fall floristic surveys with a focus on potential for special-status plants, indigenous plants, and mature vegetation.

Pit River 3, 4, 5, Burney and Big Bend, Shasta County, California

Client: Pacific Gas & Electric

Title: Co-Botany Lead

Start/End Dates: January 2010-December 2010

Scope/Description: Pit 3, 4, 5 is a hydroelectric system including four dams, four reservoirs, three powerhouses, and other associated features. Combined normal operated capacity is 325 MW.

Responsibilities: Morgan conducted 2010 botanical resource monitoring for compliance with Federal Energy Regulatory Commission's (FERC) requirements. Pit 3, 4, 5 is located on both private and Shasta Trinity National Forest lands. She was a co-leader in the botanical surveys of Pit River along Dams 3, 4, 5 which included Lake Britton. Surveys covered approximately 4,000 acres over 37 miles between elevations 1,400 and 2,800 feet. She assisted in preparing the Botanical Resource report (including special-status species and invasive weeds) and the Vegetation Management Strategies for Invasive Weeds report.

Alta Infill, Alta Phase 2, and Sun Creek, Kern County, California

Client: Terra-Gen Power

Title: Lead Botanist

Start/End Dates: January 2010-December 2010

Scope/Description: Terra-Gen operates eleven wind power facilities for a 1,248 MW capacity on approximately 3,000 acres.

Responsibilities: Morgan performed spring and summer botanical surveys on the Alta Infill, Alta Phase 2, and Sun Creek project areas between Mojave and Tehachapi. These surveys used the California Native Plant Society (CNPS) and USFWS's 1996 protocols for conducting floristic inventories. During the Infill surveys, she was the field leader and managed crews of 40 field staff. She was also responsible for botanical resource survey report for Alta Infill. She also conducted protocol level botanical surveys for federally and state endangered Bakersfield cactus (Opuntia basilaris var. treleasei), and is a qualified botanist. Reports included vegetation mapping, invasive weed analysis, Joshua tree mapping and occurrences of special-status plants.

Devers-Palo Verde No. 2 Transmission Line, Riverside County, California

Client: Southern California Edison

Title: Biological Field Lead

Start/End Dates: January 2010 - December 2010

Scope/Description: Southern California Edison (SCE) constructed and operates the 500 kV Devers to Palo Verde No. 2 (DPV2) transmission line. The transmission line is 150 miles long and crosses, BLM and private land.

Responsibilities: Morgan analyzed locations for permanent and temporary construction locations as pertains to state or federally listed plants and wildlife, sensitive vegetation communities, and waters of the U.S. She



compiled and prepared technical report of the Devers-Colorado section of DPV2 line including reconnaissance level plant, wildlife, California Desert Native Plant Act (CDNPA), weed, vegetation mapping, and habitat assessments for pre-identified target species. She was also approved by USFWS as a qualified botanist for federally endangered Coachella Valley milk-vetch (Astragalus lentiginosus var. coachellae). She also assisted in preparing the project's Coachella Valley Milk-vetch Mitigation and Monitoring Plan, which included protection and salvage quidelines.

Black Rock Energy, Imperial County, California

Client: CE Obsidian Energy LLC

Title: Biologist

Start/End Dates: 2009-2010

Scope/Description: Black Rock Energy is a geothermal generating facility with a 159 MW net generating capacity located on 80 acres.

Responsibilities: Morgan preformed floristic-level survey focusing on special-status species occurrences, burrowing owl surveys, and one mile buffer reconnaissance-level survey for CEQA compliance. This task also included updating vegetation mapping performed in 2009 due to land use changes. She also prepared sections of the AFC for submittal to the CEC and compliance with CEQA.

Trilobite Solar Electric Generating Project, Amboy, San Bernardino County, California

Client: Pacific Gas & Electric **Title:** Biological Field Lead

Start/End Dates: January 2009-December 2009

Scope/Description: Pacific Gas & Electric (PG&E) began permitting phase of 5,300-acre Trilobite solar electric generating project on BLM lands. The project was never constructed after permitted phase.

Responsibilities: Morgan was the crew leader for 40 staff conducting floristic surveys in accordance with the USFWS's 1996 botanical inventories guidelines, CDFW's 2000 guidelines, as well as CNPS's 2001 survey guidelines. These surveys were used for CEQA required AFC preparation for submittal to the CEC. These surveys included rare plants, invasive weed, identify cactus for salvage, and a habitat assessment of the one-mile buffer of the project site. She was also responsible for training staff to use and managing data collected on Trimble Global Positioning System (GPS).

Broadwell Solar Energy, Barstow, San Bernardino County, California

Client: BrightSource Energy

Title: Lead Biologist

Start/End Dates: January 2009 - December 2009

Scope/Description: The Broadwell solar electric generating project was proposed on 8,600 acres. The project was never constructed after permitted phase.



Responsibilities: Morgan organized the field effort for this project through developing project instructions, GPS/Global Information System (GIS) protocol, and field schedules.

Solar Facilities, Clark County, Nevada

Client: Renewable Energy Systems

Title: Lead Biologist

Start/End Dates: January 2009 - December 2009

Scope/Description: Renewable Energy Systems (RES) performed initial scoping of three potential solar facilities in Clark County, 300 acres. None were ever permitted or constructed.

Responsibilities: Morgan was involved with the biological constraint analysis of three potential solar facilities in the Ivanpah Valley and the Amargosa Valley, Nevada.

Cadiz Solar Electric Generating Projects and Imperial Valley Solar Electric Generating Project, Imperial County, California

Client: Iberderola/PPM **Title:** Lead Biologist

Start/End Dates: January 2009 - December 2009

Scope/Description: The proposed Cadiz and Imperial solar electric generating projects were combined 13,300 acres.

Responsibilities: Morgan organized the field effort for three rare plant surveys, two in the Cadiz Valley and one in Imperial Valley. This included organizing crews through developing project instructions, GPS/GIS protocol, and field schedules. Due to early special status plant blooming periods, PPM decided to survey in 2010 instead of 2009 and did not hire Jacobs formerly CH2M to conduct these surveys.

Travis Air Force Base Tree Inventory, Fairfield, California

Client: U.S. Air Force

Title: Lead Botanist

Start/End Dates: January 2009 - December 2009

Scope/Description: Jacobs formerly CH2M provides natural resource support to Travis AFB staff as necessary

Responsibilities: Morgan conducted initial tree surveys for the Resource Management Plan. This data was used to scope the effort needed to conduct a tree inventory of the base. She also prepared a photographic guide to all the ~350 species present on the base.

Mormon Mesa Solar Energy Generating System, Overton, Clark County, Nevada

Client: BrightSource Energy

Title: Lead Botanist



Start/End Dates: January 2008 - December 2008

Scope/Description: BrightSource proposed to build the 800 MW Mormon Mesa solar electric generating facility (concentrated solar power) on 10,000 acres. The project never went to construction after permitting phase.

Responsibilities: Morgan conducted protocol level floristic surveys in accordance with USFWS's 1996 botanical inventory guidelines. She was also responsible for managing 40 field staff through developing project instructions, GPS/GIS protocol, schedules, managing crews in the field, analyzing data, and preparing the Rare Plant Report. The requirements for surveying BLM land in Nevada involved mapping barrel cactus for salvage, invasive weed inventory, habitat assessment of the one-mile buffer of the site and the rare plant survey. Morgan was also involved with transmission line and road surveys that access the site.

Potential Solar Facilities, California and Nevada

Client: Solar Millennium

Title: Lead Biologist

Start/End Dates: January 2008 - December 2008

Scope/Description: Solar Millennium was analyzing constraints for six potential solar power facility locations in desert southwest. One went through permitting phase, but has not been constructed.

Responsibilities: Morgan performed six reconnaissance-level surveys on potential solar facility locations to analyze the potential for constraints from special status plants, special status wildlife and waters of the U.S. During each survey, Morgan worked with botanical and wildlife specialists to analyze the potential species or issues that could affect permitting or construction. Each location had different constraints ranging from a desert dry lake, large drainages (30 feet deep), BLM sensitive communities, migration corridors, restrictions on water rights, etc.

Potential Solar Facilities, Arizona, New Mexico, Nevada

Client: Iberderola Energy/PPM

Title: Lead Biologist

Start/End Dates: January 2008 - December 2008

Scope/Description: Iberderola/PPM was analyzing constraints for seven potential solar power facility locations in desert southwest.

Responsibilities: Morgan performed seven reconnaissance-level surveys for PPM to analyze biological constraints for potential solar facility locations. Biological constraints included special status plants, special status wildlife, and waters of the U.S. During each survey, she worked with a botanical and wildlife specialist to analyze the potential species or issues that could affect permitting or construction. Each location had different constraints ranging from 100-year flood plain, desert wildlife management area, BLM sensitive species, migration corridors, cactus salvage, etc.

Potential Solar Facilities, Nevada



Client: Ausra Solar **Title:** Lead Biologist

Start/End Dates: January 2008 - December 2008

Scope/Description: Ausra Solar was analyzing constraints for two potential solar power facility locations in Nevada.

Responsibilities: Morgan performed two reconnaissance-level surveys to analyze the potential for constraints from special status plants, special status wildlife and waters of the U.S. on development of solar facilities and respective transmission lines. Morgan worked with botanical and wildlife specialists to analyze the potential species or issues that could affect permitting or construction.

Santa Susan Field Laboratory, Simi Hills, California

Client: U.S. Department of Energy, Boeing, National Aeronautics and Space Administration

Title: Hazardous Waste Survey Lead

Start/End Dates: January 2008 - December 2009

Scope/Description: According to the CEQA, Department of Toxic Substances Control, Jacobs formerly CH2M was hired for the environmental investigation and cleanup of chemical contamination at the Santa Susana Field Laboratory.

Responsibilities: Morgan was involved with a hazardous waste survey over the 2,850 acre mountainous sandstone terrain. This involved walking transects spaced 50 feet apart and documenting potentially contaminated waste with a Trimble GPS.

Geothermal Incorporated Landfill, Middletown, California

Client: Pacific Gas & Electric (PG&E)

Title: Biologist

Start/End Dates: January 2006 - December 2008

Scope/Description: Provide an overview of the project, including project type, completion status, size and cost

Responsibilities: Morgan was involved with the five year vegetation monitoring of mitigation wetlands including fieldwork and preparing Wetland Vegetation Monitoring Reports. Fieldwork included percent coverage of vegetation in wetland and upland plots. According to Army Corps of Engineers permit, she also performed and documented an Informal Wetland Delineation.

California Department of Transportation State Routes, North and South Bay Area, California

Client: California Department of Transportation (Caltrans)

Title: Biologist

Start/End Dates: January 2006 - December 2007; January 2009



Scope/Description: Caltrans State Routes (SR) biological and water support in North and South Bay Area

Responsibilities: Morgan was involved with botanical, wetland and waters of the U.S. fieldwork and document preparation as pertains to Caltrans projects in the North and South Bay area. Project specific tasks included;

- Jameson Canyon SR 12/29 Interchange Participated in several projects on the Jameson Canyon 12/29 Interchange including fieldwork, data analysis and preparation of the Natural Environmental Study, Biological Assessment, Rare Plant Report, Tree survey, and Wetland Delineation. The tree survey verified and corrected data collected by Caltrans on over 2000 trees along eight miles of SR 12/29. This included an inventory and mapped location of the tree locations within the Right of Way using a Trimble GPS.
- Caldecott Tunnel Hwy 24 Assisted in preparation of the Natural Environmental Study and Tree survey.
- Sonoma Hwy 116 Involvement with the fieldwork and preparation of habitat assessment, Habitat Quality Evaluation, Biological Assessment, and Rare Plant Report.
- **Hemet SR 79** Contributed to the Rare Plant Report, habitat assessment, and Wetland Delineation Report.
- **Sonoma Hwy 12** Participated in Rare Plant Report and Wetland Delineation verification.
- **Stagegulch SR 121** Preformed the Wetland Delineation verification and the 401 and 404 permit applications.
- **Duhig SR 121** Involved in the Wetland Delineation, 401 and 404 permit applications.
- SR 121 Reconnaissance-level habitat assessment for Biological Assessment. Morgan surveyed two bridge expansion projects along SR 121 in preparation for the Biological Assessment for Section 7 consultation. This effort involved a constraints analysis for special status plants and wildlife.

Lompoc Wind Energy Project, Santa Barbara County, California

Client: Acciona Wind Energy USA LLC

Title: Lead Botanist **Start/End Dates:** 2006

Scope/Description: Lompoc Wind Energy is a proposed 120 MW output wind farm.

Responsibilities: Morgan preformed a species specific rare plant survey along proposed transmission line and wind turbine locations for the federally and state endangered Gaviota Tarplant (*Deinandra increscens* ssp. *villosa*). She also verified habitat suitability for other special status plant species that could not be identified due to the timing of survey.

Publications

King, M., and M. Walsh. 2008. Environmental Bibliography of Muscongus Bay. Quebec Labrador Foundation, Atlantic Center for the Environment.



Ipswich, MA. Accessed at: http://www.qlf.org/publication_files/MBP_Bibliogaphy_%2008.pdf



Rachel E. Newton

BOTANIST AND WETLAND SCIENTIST

Rachel Newton is a botanist and wetland scientist with Jacobs Engineering, Inc., in Boise, Idaho. She has over 15 years of experience in botanical studies, including rare plant and noxious and invasive weed surveys; vegetation monitoring design and implementation; habitat mapping; environmental assessment documentation; and wetland delineation. She has worked in upland and wetland plant communities across the West, including the Rocky Mountains, the Great Basin, the Central California Coast, and the Mojave Desert. She has

delineated wetlands and other waters of the US using the following USACE regional supplements: Alaska; Arid West; Great Plains; Midwest; and Western Mountains, Valleys, and Coasts. Rachel has assisted the U.S. Forest Service and the Bureau of Land Management with special status plant management by conducting pre- and post-treatment monitoring and formulating recommendations based on results. Rachel's comprehensive background in landscape and vegetation ecology and monitoring protocols ensures efficient, targeted data collection, accurate results, and thorough analysis.

Key Skills | Areas of Expertise

- Evaluates project-related impacts to federally and state-listed sensitive species and other biological resources in support of Endangered Species Act consultation
- Delineates aquatic resources in support of Clean Water Act consultation
- Surveys and monitors sensitive and invasive plant species throughout the Intermountain West, Desert Southwest, Pacific Northwest, and Great Plains
- Develops planting and monitoring plans for restoration efforts
- Analyzes monitoring data to inform adaptive management recommendations

Education | Qualifications

• M.S., Botany, University of Wyoming, 2008

Relevant Project Experience

Red Rock Canyon Trail and Intersections Improvements Project; Red Rock Canyon National Conservation Area, Las Vegas, Nevada; March 2020 to 2021

Client: Federal Highway Administration – Central Federal Lands Highway Division (FHWA – CFLHD) **Role:** Botanist and Wetland Scientist

Responsibilities: Delineated desert washes waters of the U.S. within the 615.18-acre study area in accordance with the Corps of Engineers Wetlands Delineation Manual (Environmental Laboratory 1987), the ordinary high water mark (OHWM) Regulatory Guidance Letter No. 05-05 (USACE 2005), the Regional Supplement to the Corps of Engineers Wetland Delineation Manual: Arid West Region Version 2.0 (USACE, 2008), A Field Guide to the Identification of the Ordinary High Water Mark (OHWM) in the Arid West Region of the Western United States (Lichvar and McColley, 2008), and the Updated Datasheet for the Identification of the Ordinary High Water Mark (OHWM) in the Arid West Region of the Western United States (Curtis and Lichvar, 2010). Prepared aquatic resources delineation report (ARDR) following the Minimum Standards for Acceptance of Aquatic Resources Delineation Reports and Updated Map and Drawing Standards for the South Pacific Division Regulatory Program, prepared by the U.S. Army Corps of Engineers (USACE)-Sacramento District (2016). Performed cactus and yucca species inventory and noxious weed

1

survey within potential impact area boundary. Surveyed for Bureau of Land Management (BLM) – sensitive species yellow two-tone beardtongue (Penstemon bicolor ssp. bicolor) and Blue Diamond cholla (Cylindropuntia multigeniculata) within area of potential effect (APE).

Wild Rivers Back Country Byway Entrance Road and Loop Road Projects; Taos County, New Mexico; May 2020 to 2023

Client: Federal Highway Administration – Central Federal Lands Highway Division (FHWA – CFLHD)

Role: Wetland Scientist

Responsibilities: Delineated potential wetlands and other waters of the U.S. within the 178.42-acre study area in accordance with the Corps of Engineers Wetlands Delineation Manual (Environmental Laboratory 1987), the ordinary high water mark (OHWM) Regulatory Guidance Letter No. 05-05 (USACE 2005), the Regional Supplement to the Corps of Engineers Wetland Delineation Manual: Western Mountains, Valleys, and Coast Region Version 2.0 (USACE 2010), A Guide to Ordinary High Water Mark (OHWM) Delineation for Non-Perennial Streams in the Western Mountains, Valleys, and Coast Region of the United States (Mersel and Lichvar 2014), the Regional Supplement to the Corps of Engineers Wetland Delineation Manual: Arid West Region Version 2.0 (USACE, 2008), A Field Guide to the Identification of the Ordinary High Water Mark (OHWM) in the Arid West Region of the Western United States (Lichvar and McColley 2008), and the Updated Datasheet for the Identification of the Ordinary High Water Mark (OHWM) in the Arid West Region of the Western United States (Curtis and Lichvar 2010). Prepared aquatic resources delineation report (ARDR) following the Minimum Standards for Acceptance of Aquatic Resources Delineation Reports and Updated Map and Drawing Standards for the South Pacific Division Regulatory Program, prepared by the U.S. Army Corps of Engineers (USACE)—Sacramento District (2016).

Muir Woods Road and Bridge Replacement; Marin County, California; April 2020 to 2023

Client: Federal Highway Administration – Central Federal Lands Highway Division (FHWA – CFLHD)

Role: Wetland Scientist

Responsibilities: Delineated potential wetlands, other waters of the U.S., and waters of the state within the 16.19-acre study area in accordance with the Corps of Engineers Wetlands Delineation Manual (Environmental Laboratory 1987), the ordinary high water mark (OHWM) Regulatory Guidance Letter No. 05-05 (USACE 2005), the Regional Supplement to the Corps of Engineers Wetland Delineation Manual: Arid West Region Version 2.0 (USACE, 2008), A Field Guide to the Identification of the Ordinary High Water Mark (OHWM) in the Arid West Region of the Western United States (Lichvar and McColley, 2008), the Updated Datasheet for the Identification of the Ordinary High Water Mark (OHWM) in the Arid West Region of the Western United States (Curtis and Lichvar, 2010), and State Wetland Definition and Procedures for Discharges of Dredged or Fill Material to Waters of the State (State Water Resources Control Board, 2019). Prepared aquatic resources delineation report (ARDR) following the Minimum Standards for Acceptance of Aquatic Resources Delineation Reports and Updated Map and Drawing Standards for the South Pacific Division Regulatory Program, prepared by the U.S. Army Corps of Engineers (USACE)—Sacramento District (2016).

Pierce Point Road Project; Point Reyes National Seashore, Marin County, California; December 2019 to ongoing

Client: Federal Highway Administration – Central Federal Lands Highway Division (FHWA – CFLHD)

Role: Wetland Scientist

Responsibilities: Delineated potential wetlands, other waters of the U.S., and waters of the state within the 113.13-acre study area in accordance with the Corps of Engineers Wetlands Delineation Manual (Environmental Laboratory 1987), the ordinary high water mark (OHWM) Regulatory Guidance Letter No.

05-05 (USACE 2005), the Regional Supplement to the Corps of Engineers Wetland Delineation Manual: Arid West Region Version 2.0 (USACE, 2008), A Field Guide to the Identification of the Ordinary High Water Mark (OHWM) in the Arid West Region of the Western United States (Lichvar and McColley, 2008), the Updated Datasheet for the Identification of the Ordinary High Water Mark (OHWM) in the Arid West Region of the Western United States (Curtis and Lichvar, 2010), and State Wetland Definition and Procedures for Discharges of Dredged or Fill Material to Waters of the State (State Water Resources Control Board, 2019). Prepared aquatic resources delineation report (ARDR) following the Minimum Standards for Acceptance of Aquatic Resources Delineation Reports and Updated Map and Drawing Standards for the South Pacific Division Regulatory Program, prepared by the U.S. Army Corps of Engineers (USACE)—Sacramento District (2016).

Pastoria Solar Project; Kern County, California; May 2019 to September 2019

Client: Pastoria Solar Energy Company, LLC

Role: Botanist

Responsibilities: Performed literature and desktop reviews to determine likelihood of ESA-listed and California Endangered Species Act (CESA)-listed plant species, California Department of Fish and Wildlife (CDFW) sensitive plant species, and California Rare Plant Rank (CRPR) Rank 1 or 2 species to occur on 650-acre study site. Led protocol-level surveys in accordance with California Native Plant Society Botanical Survey Guidelines (CNPS 2001) and Protocols for Surveying and Evaluating Impacts to Special Status Native Populations and Sensitive Natural Communities (CDFW 2018). Described the potential for encountering botanical resources and potential impacts to them during construction and operation of the proposed Pastoria Solar Project in botanical resources survey report.

Fort Irwin Multi-Purpose Range Complex Desert Tortoise and Rare Plant Survey, Fort Irwin, California; 2017

Client: Department of Defense, California

Role: Botanist

Responsibilities: Conducted floristic inventory of proposed range complex. Surveyed for desert tortoise (Gopherus agassizii), Mohave ground squirrel (Xerospermophilus mohavensis), burrowing owl (Athene cunicularia), Lane Mountain milkvetch (Astragalus jaegerianus), Barstow woolly sunflower (Eriophyllum mohavense), Clokey's cryptantha (Cryptantha clokeyi), desert cymopterus (Cymopterus deserticola), and Mojave monkeyflower (Diplacus [=Mimulus] mohavensis).

Doble 33kV Line Replacement Draft Environmental Impact Statement; California; 2017

Client: Southern California Edison

Role: Botanist

Responsibilities: Provided QA/QC support for special status plant species occurrence probability table. Surveyed for federally and state-listed status carbonate soil endemic species Cushenbury oxytheca (Acanthoscyphus parishii var. goodmaniana), Cushenbury milk-vetch (Astragalus albens), purplenerve springparsley (Cymopterus multinervatus), Parish's daisy (Erigeron parishii), Cushenbury buckwheat (Eriogonum ovalifolium var. vineum), San Bernardino mountains bladderpod (Physaria kingii ssp. bernardina), and Latimer's woodland gilia (Saltugilia latimeri) in support of draft environmental impact statement. Surveyed for cactus and yucca species within proposed construction footprint.

Yellow Twotone Beardtongue (Penstemon bicolor ssp. bicolor) Survey at Red Rocks Canyon Natural Conservation Area; Nevada; 2015

Client: Bureau of Land Management

Resume

Role: Botanist

Responsibilities: Conducted roadside surveys for yellow twotone beardtongue (Penstemon bicolor ssp. bicolor) in areas affected by proposed road improvements and expansion.

Technical Lead, Field Team Lead, Report Coauthor; Ruby Pipeline Post-Restoration Monitoring; Nevada, Utah, and Wyoming; 2012 to Ongoing

Client: Kinder Morgan INC

Role: Botanist

Responsibilities: Negotiating protocol changes and developing recommendations with client and federal land agencies. Monitoring revegetation plots and surveying for noxious weeds along right-of-way and access roads. Analyzing current year's results and synthesizing with previous year's results from more than 450 monitoring sites for preparation of spring, fall, and annual reports for client, agencies (BLM, USFS, and USFWS), and Federal Energy Regulatory Commission (FERC).

Sevier Playa Project; Utah; 2013, 2015

Client: Peak Minerals

Role: Botanist

Responsibilities: Surveyed for giant four-wing saltbush (Atriplex canescens var. gigantea), Neese narrowleaf penstemon (Penstemon angustifolius var. dulcis), and sand-loving buckwheat (Eriogonum nummulare var. ammophilum) in project area. Performed desktop analysis of vegetation and rare plants within project area. Ground-truthed Southwest Regional Gap (SWReGAP) analysis of vegetation community.

Saylor Creek and Juniper Butte Range Monitoring; 2012 to 2013

Client: Mountain Home Air Force Base **Role:** Botanist; Task Lead, Project Manager

Responsibilities: Conducted field inventories of slickspots and Federally Threatened slickspot peppergrass (Lepidium papilliferum), and monitored surrounding habitat at Juniper Butte Range. Developed and implemented long-term vegetation monitoring plan to assess efficacy of post-fire rehabilitation efforts at Saylor Creek Range, and recommending further actions to the client based on the results. Monitored long-term plots at Juniper Butte Range to evaluate range condition.

Washington Pipeline Expansion; 2012 to 2013

Client: Williams Northwest Pipeline GP

Role: Botanist

Responsibilities: Provided desktop analysis of vegetation and rare plants potentially impacted by proposed pipeline expansion. Prepared vegetation impact and mitigation sections of Resource Report 3 for FERC filing. Prepared discussion of potentially affected federally listed plant species, conservation measures, and potential mitigation for Biological Assessment.

Kyle Canyon Highway Expansion; Federal Highway Administration, Nevada; 2012

Client: Bureau of Land Management, and United States Forest Service

Role: Botanist

Responsibilities: Conducted roadside surveys for rare plants, noxious weeds, and cactus and yucca species in area affected by proposed highway expansion. Developed restoration plan for affected area.

Resume

Robert Hernandez

BIOLOGIST

Mr. Hernandez is a project biologist in Jacob's Southern California office. He has more than 23 years of experience conducting a variety of wildlife surveys and wetland delineation throughout California, Nevada, Arizona, and Utah. He has experience with identifying Northern and Southern California flora and fauna. He has conducted focused surveys for desert tortoise, least Bell's vireo, western snowy plover, burrowing owl, northern spotted owl, northern goshawk, Del Norte salamander, and terrestrial mollusks. He is experienced in remote sensing such as photogrammetry, topographic map interpretation, radio telemetry, photographic bait stations, sooted track-plates, geographic information systems (GIS), and use of global positioning systems (GPS) with sub-meter accuracy. Mr. Hernandez is also well versed in environmental regulations and policies and in the preparation of state and federal permit application process for the U.S. Army Corps of Engineers, Regional Water Quality Control Board, and California Department of Fish and Wildlife. Mr. Hernandez has several years of experience serving as an environmental compliance monitor on large scale construction projects.

Key Skills | Areas of Expertise

• Field team lead, ornithology, jurisdictional waters delineation.

Education | Qualifications

• B.S., Wildlife Management; Minor in Natural Resources, Humboldt State

University, 2000

Years of Experience

23+ years

Year Joined Jacobs

2001

Specialized Computer Skills

ArcGis 9.1

Arview 3.2

• Pathfinder 3.10

Training

- Utah Prairie Dog Survey Protocol Training Utah Division of Wildlife/BLM, 2009
- Advanced Jurisdictional Wetland Hydrology Wetland Training Institute, 2006
- Advanced Hydric Soils Wetland Training Institute, 2005
- Bat Ecology and Field Techniques The Wildlife Society, 2005
- Surveying, Monitoring, and Handling Techniques Workshop The Desert Tortoise Council, 2004
- Southwestern Willow Flycatcher Workshop Friends of the Kern River Preserve 2004
- Wetland Delineation Training Wetland Training Institute, 2004
- Marbled Murrelet Survey Workshop Mad River Biologist, 1998, 1999, 2000
- Western Snowy Plover Survey Workshop Mad River Biologist, 1999

Languages

• Fluency in Spanish

Relevant Project Experience

West of Devers Upgrade Project, Riverside and San Bernardino Counties, California, April 2018 – Current

Client: Southern California Edison / Barnard Construction

Role: Field Contact Representative (FCR), Biological Construction Monitor, Environmental Compliance Lead.

Responsibilities: As the FCR for Segments 1, 2, 3, and 4 of the West of Devers Upgrade Project, Mr. Hernandez was tasked with scheduling biological construction monitors for compliance with the biological mitigation measures, applicant proposed measures, and other federal, state, and local permit conditions. He facilitated compliance through communication and coordination with client, construction, and environmental resource personnel. Mr. Hernandez tracked construction progress and reported compliance issues via daily reporting and in accordance with the client communication plan. He also helped to refine the general monitoring approach for all segments of the project and trained additional monitors as the project progressed. In addition, other tasks included identifying new active nests and updating nest status, establishing an environmentally sensitive area and buffers, providing Worker Environmental Awareness Program (WEAP) training, conducting pre-construction surveys and riparian bird surveys.

Scope/Description: The project includes new and upgraded transmission line infrastructure along 47.5 miles of existing transmission line corridor extending south from the San Bernardino Substation in San Bernardino County, east of Vista Substation in Riverside County, and west of Devers Substation in San Bernardino County.

Avian Pre-Construction Surveys, North of Magunden Project, California; March 2017 – April 2018

Client: Kern and Tulare Counties

Role: Lead Biological Construction Monitor

Responsibilities: As the Lead Biological Construction Monitor for Segments 1 and 2 of the North of Magunden Project, Mr. Hernandez was tasked with scheduling biological construction monitors for compliance with the biological mitigation measures, applicant proposed measures, and other federal, state, and local permit conditions. He facilitated compliance through communication and coordination with client, construction, and environmental resource personnel. Mr. Hernandez tracked construction progress and reported compliance issues via daily reporting and in accordance with the client communication plan. He also helped to refine the general monitoring approach for all segments of the project, and trained additional monitors as the project progressed. In addition, other tasks included identifying new active nests and updating nest status, establishing an environmentally sensitive area and buffers.

Scope/Description: The project includes new and upgraded transmission line infrastructure along 65 miles of existing transmission line corridor extending south from the Rector Substation in southern Tulare County to Magunden Substation in Southern Kern County.

Biological Construction Monitoring Remedial Investigation, Installation Restoration Program Site 6, South Ravine, San Pedro, California; August 2017 – October 2017

Client: Department of the Navy Defense Fuel Support Point San Pedro

Role: Lead Field Biologist

Responsibilities: As the Lead Field Biologist, Mr. Hernandez was tasked to identify and protect host plants and construction monitoring for the endangered Palos Verdes Blue Butterfly and suitable habitat for the Coastal California Gnatcatcher occurring at the project site. Other tasks included biological construction monitoring of vegetation mowing, monitoring investigation activities such as trenching and drilling, and supporting sampling activities.

Scope/Description: The project involved remedial investigation at Installation Restoration Program Site 6, South Ravine at Defense Fuel Support Point for the Department of the Navy for the presence of semivolatile organic compounds and metals in soil at concentrations above applicable screening criteria.

Biological Pre-Construction Surveys, Antelope to Magunden Project, Kern and Los Angeles Counties, California; August 2017

Client: Southern California Edison

Role: Lead Field Biologist

Responsibilities: As the Lead Field Biologist for Segment 3, Mr. Hernandez was tasked with leading a general biological pre-construction survey of proposed work areas and buffers which included identifying new bird nests, updating nest status on existing nests, and establishing an environmentally sensitive area for jurisdictional surface waters and sensitive vegetation communities.

Scope/Description: The project includes new and upgraded transmission line infrastructure along 59 miles of existing transmission line corridor extending south from the Magunden Substation in southern Kern County to Antelope Substation in northern Los Angeles County.

Jurisdictional Waters Delineations, Chiquita Canyon Landfill, Valencia, California; July 2002 – Current

Client: Republic Services Inc.

Role: Biologist

Responsibilities: Conducted jurisdictional waters and wetland delineation of the 592-acre Chiquita Canyon Landfill. Other responsibilities include habitat mapping, vegetation sampling, literature review, and report writing.

Scope: The project would extend the waste footprint of the landfill, better utilize the landfill's remaining and potential disposal capacity, and allow for the disposal of all non-hazardous wastes acceptable at a Class III solid waste disposal landfill.

Tehachapi Renewable Transmission Line Project (TRTP), Los Angeles, San Bernardino, and Kern Counties, California; July 2010 to November 2016

Client: Southern California Edison

Role: Environmental Compliance Monitor

Responsibilities: As the Environmental Compliance Monitor for Segments 6, 7, 8, and 11 of TRTP, Mr. Hernandez monitored construction activities for compliance with the general environmental mitigation measures, applicant proposed measures, and other federal, State, and Local permit conditions. He facilitated compliance through communication and coordination with client, construction, regulatory, and environmental resource personnel. Among other matters within his purview, Mr. Hernandez worked closely with construction staff to improve the stormwater pollution prevention plan best management practices implemented during what was a significant rainy season, and provided oversight of project stormwater pollution prevention plan logs. Mr.

Hernandez tracked construction progress and reported compliance issues via daily reporting and in accordance with the client communication plan. He also helped to refine the general monitoring approach for all segments of the project, and trained additional monitors as the project progressed.

In addition to environmental compliance monitoring, Mr. Hernandez also conducted 4 days of protocol-level desert tortoise surveys and burrowing owl surveys on Segment 6B.

Scope: TRTP includes new and upgraded transmission line infrastructure along 173 miles of new and existing transmission line corridor extending south from the Tehachapi Wind Resource Area in southern Kern County,

Resume

through the Angeles National Forest, to substations in Los Angeles and San Bernardino Counties. In addition to upgrading the existing transmission infrastructure, TRTP serves to increase transmission capacity to accommodate transmission of renewable energy from the Tehachapi Wind Resource Area in support of the California Renewable Portfolio Standards.

U.S. Environmental Protection Agency HALACO Superfund Site, Oxnard, California; May 2010 and 2011

Client: U.S. Environmental Protection Agency

Role: Principal Biologist

Responsibilities: Responsibilities included pre-activity nesting bird survey, rare plant survey, tidewater goby sampling; and monitoring of soil/sediment sampling activities within occupied western snowy plover habitat. Other activities included GPS/GIS mapping, and report writing.

Scope: The project included characterization of large quantity of solid and liquid wastes, which consisted of residual metals, salts added during the smelting process, and other materials Halaco produced during its 40 years of operation.

Terra Genn ALTA Wind, Mohave, California; October 2009 – December 2010

Client: Terra Genn **Role:** Principal Biologist

Responsibilities: Responsibilities included construction monitoring, jurisdictional waters delineation, Section 1600 permitting, construction monitoring, habitat assessment and mapping, GPS/GIS mapping, and report writing.

Scope: The project involved the construction and operation of a wind energy generation facility on approximately 9,300 acres in the Mohave Desert.

PG&E, Trilobite, California; April 2009 – May 2009

Client: Pacific Gas and Electric Company **Role:** Field Biologist/Site Safety Coordinator

Responsibilities: Conducted protocol-level desert tortoise surveys, bird surveys, special-status wildlife and rare plant species surveys. Responsibilities also included being the project site safety coordinator and GPS mapping. Twenty-six days project-related field experience surveying for desert tortoise.

Scope: Bright Source Energy Inc. had proposed an approximately 5,130 acre 500-megawatt solar power-generation project near Broadwell Lake, but withdrew the proposal in 2009.

Hinkley Project, San Bernardino County, California; August 2002 and October 2003

Client: Pacific Gas and Electric Company

Role: Field Biologist

Responsibilities: Conducted focused protocol-level surveys for desert tortoise and other sensitive and special-status wildlife and plant species. Responsibilities also included report writing. Three days project-related field experience surveying for desert tortoise.

Scope: The project involved addressed chromium in groundwater in the community of Hinckley under the oversight of the California Environmental Protection Agency, Department of Toxic Substances Control (DTSC) through well installation, pipeline installation, and treatment facility installation.

Topock IM3 Project, San Bernardino County, California; November 2003 – Current

Client: Pacific Gas and Electric Company

Role: Field Biologist

Responsibilities: Conducted focused protocol level surveys for desert tortoise and other sensitive and special-status wildlife species. Responsibilities also included southwestern willow flycatcher clearance surveys, jurisdictional waters and wetland delineation, environmental construction monitoring, biological sensitivity training, and report writing. Fifty days project related field experience surveying and construction monitoring for desert tortoise.

Scope: The project involved addressed chromium in groundwater at the Topock Compressor Station under the oversight of the California Environmental Protection Agency, Department of Toxic Substances Control (DTSC) through well installation, pipeline installation, treatment facility installation, Colorado River sampling, and road maintenance.

Santa Susana Field Laboratory, Santa Susana, California; February 2008-February 2009

Client: Boeing/NASA **Role:** Field Lead Biologist

Responsibilities: Conducted field surveys and environmental sampling at Field Laboratory using GPS units with sub-meter accuracy. Responsibilities also included, reconnaissance level biological surveys and quality assurance/quality control of lab samples.

Scope: The project involved characterization of contamination in groundwater and soil at the 2,600 acre Santa Susana Field Lab under the oversight of the California Environmental Protection Agency, Department of Toxic Substances Control (DTSC) through soil sampling, vapor probe sampling, groundwater sampling, and facility demolition.

Utah Forest Highway 29 Northern Goshawk Survey, Beaver, Utah; July 2004, 2005, 2006, 2008, 2010, and 2012

Client: Federal Highways Administration

Role: Principal Biologist

Responsibilities: Conducted protocol level surveys for northern goshawk along Highway 29 for road improvements. Other responsibilities include habitat mapping, wetland delineation, and report writing.

Scope: The project involved highway improvements along Beaver to Junction Forest Highway (FH) 29/Utah Department of Transportation (UDOT) State Route 153 (SR 153),

Bright Source Energy, Morman Mesa, Nevada; April 2008

Client: Bright Source Energy

Role: Field Biologist

Responsibilities: Conducted biological surveys for special-status plants. Responsibilities also included habitat mapping, GPS/GIS mapping.

Scope: Bright Source Energy Inc. had proposed an approximately 2,400 acre 400-megawatt solar power-generation project in Clark County Nevada, but withdrew the proposal.

Bright Source Energy Biological Surveys, Ivanpah Valley, California; December 2006, May 2007, May 2008

Client: Bright Source Energy

Role: Field Biologist

Responsibilities: Conducted biological surveys for sensitive and special- status wildlife species, including desert tortoise, burrowing owl and rare plants. Responsibilities also included jurisdictional waters delineation, habitat mapping, GPS/GIS mapping and report writing. Ten days project- related field experience surveying for desert tortoise.

Scope: Bright Source Energy Inc. proposed an approximately 2,400 acre 400-megawatt solar power-generation project in Clark County Nevada, but withdrew the proposal.

United Engineering Group, Jurisdictional Waters Delineations, Mohave Desert; November 2005 – August 2007

Client: United Engineering Group Inc.

Role: Principal Biologist

Responsibilities: Conducted jurisdictional waters and wetland delineation of four large sites within the Mojave Desert for future development. Other responsibilities include GIS/GPS mapping, literature review, report writing and client coordination.

Scope: United Engineering Group and McRae Properties proposed a master-plan featuring a mix of residential densities. The purpose of the survey was to determine the limits of any waters of the U.S., including wetlands, that may fall under the jurisdiction of the United States Army Corp of Engineers (USACE) under Section 404 of the CleanWater Act and California Department of Fish and Game (CDFG) under Section 1600 et seq. of the California Fish and Game Code.

Sun Valley Energy Center Project, Romoland, California; April 2006 – January 2007

Client: Valle del Sol Energy, LLC

Role: Field Biologist

Responsibilities: Conducted focused protocol level burrowing owl surveys of the proposed power plant project study area. Responsibilities also include authoring reports and GPS/GIS mapping.

Scope: Valle del Sol Energy, LLC (VSE), a wholly-owned subsidiary of Edison Mission Energy, proposed to construct, own, and operate an electrical generating plant near the unincorporated community of Romoland, Riverside County, California. The Sun Valley Energy Project (SVEP) is a natural gas-fired, simple-cycle electrical generating facility rated at a nominal net generating capacity of 500 megawatts (MW) on 20-acres.

Whittier Narrows Operable Unit Remedial Action, Los Angeles County, California; July 2001 – April 2006

Client: U.S. Environmental Protection Agency

Role: Principal Biologist

Responsibilities: Conducted preconstruction surveys and construction monitoring for least Bell's vireo, California gnatcatcher and other sensitive species in South El Monte for a groundwater remediation project for Environmental Protection Agency. Mr. Hernandez's other tasks include environmental oversight of construction activities in environmentally sensitive habitats, and environmental mitigation monitoring of construction practices, and preparation of revegetation and exotic plant species eradication plans.

Scope: The U.S. Environmental Protection Agency (EPA) implemented a groundwater cleanup remedial action in the Whittier Narrows Operable Unit (OU) of the San Gabriel Superfund Site. The remedial action constructed a groundwater treatment plant and associated pipelines on land located within and adjacent to

Whittier Narrows Nature Center and Wildlife Refuge (WNNC), located in South El Monte, County of Los Angles, California.

California City Prison Project, California City, California; July 2006

Client: Correction Corporation of America

Role: Field Biologist

Responsibilities: Conducted protocol level surveys for sensitive and special-status wildlife species, including desert tortoise, Mojave ground squirrel, and burrowing owl. Responsibilities also included habitat mapping, GPS/GIS mapping and report writing. Two days project-related field experience surveying for desert tortoise.

Scope: Corrections Corporation of America proposed to design, construct, and operate a 550-bed stand-alone secure prison facility on approximately 35 acres of a 320-acre site in the City of California City in response to California Department of Corrections and Rehabilitation Male Bed Expansion Request for Proposal (RFP) in the City of California City, Kern County, California, directly south of the existing California City Correctional Facility.

State Route 79, Riverside County, California; February 2005 – June 2006

Client: Riverside County Transportation Commission

Role: Field Biologist

Responsibilities: Conducted jurisdictional waters and wetland delineation and rare plant surveys of the approximately 15,000-acre project study area. Other responsibilities include, use of GPS technology to map sensitive resources such as wetlands, vernal pools, rare plant populations, and sensitive wildlife observations.

Scope: The Riverside County Transportation Commission (RCTC), in cooperation with the California Department of Transportation (Caltrans or Department) District 8, the Federal Highway Administration (FHWA), the County of Riverside, the City of San Jacinto, and the City of Hemet, initiated a study for the improvement of State Route (SR) 79 (Project) in the vicinity of the Cities of Hemet and San Jacinto within the County of Riverside, California. The improvement proposed to occur between Newport Road and Gilman Springs Road, a distance of approximately 30 kilometers (km) (19 miles [mi]).

U.S. Air Force Plant 42 Biological Surveys, Palmdale, California; May 2006

Client: U.S. Air Force **Role:** Field Biologist

Responsibilities: Conducted focused protocol level surveys for desert tortoise and other sensitive and special-status wildlife species including Mojave ground squirrel, and burrowing owl. Responsibilities also included habitat mapping, GPS/GIS mapping and report writing. Three-day project related field experience surveying for desert tortoise.

Scope: Based on the former skeet area operations at Plant 42, soil may be impacted by metals from the gun shot and polynuclear aromatic hydrocarbons (PAHs) from the skeet targets, also called clay pigeons. Various constituents may be present in soil at the areas of empty cans, because the former contents of these containers are not known. The primary objective of the field investigation is to assess whether shallow soil in and around the skeet area and empty cans at Area of Concern (AOC) 3 has been impacted. Soil samples were collected and data used to evaluate potential health risks while ensuring compliance with the Federal Endangered Species Act (FESA) and other applicable regulations.

On-Call Biological Support, San Diego County; February 2005 – February 2006.

Client: County of San Diego Department of Public Works

Role: Principal Biologist

Responsibilities: Conducted preconstruction surveys for sensitive and special-status wildlife species on an on-call basis. Responsibilities also included jurisdictional waters and wetland delineation, habitat mapping, GPS/GIS mapping and report writing.

Scope: On-call support included the preparation of a wetland delineation and biological technical report for the preparation of a Mitigated Negative Declaration (MND), 401, 404, and 1602 permit applications.

State Route 39 Bighorn Sheep Study, Los Angeles County, California; April – December 2005

Client: California Department of Transportation

Role: Principal Field Biologist

Responsibilities: Conducted field surveys for bighorn sheep along closed portion of State Route 39 during preconstruction phase. Responsibilities also include data management and reporting.

Scope: The California Department of Transportation (Caltrans) proposed improvements for State Route (SR) 39 that include reopening the highway to the public and constructing cross drains with larger pipe capacity, down drains and rock slope protection for the major slide located along the highway. The portion of SR 39 between Crystal Lake and the Angeles Crest Highway (SR 2) has been restricted to vehicular traffic by the public for over 20 years. It was necessary that a wildlife corridor study be conducted along this segment of roadway because this segment of SR 39 is used by Nelson bighorn sheep (Ovis canadensis nelsoni).

Fairmont Wind Project, Fairmont, California; June 2002 – May 2005

Client: Pacificorp Power Marketing Energy

Role: Field Biologist

Responsibilities: Conducted field surveys of a proposed wind farm project study area for biological resources, including surveys for avian species, burrowing owl, and vegetation characterization. Responsibilities also include mapping, database management, literature review, report writing.

Scope: Pacificorp Power Marketing Energy, Inc. proposed to develop a wind energy facility located in the vicinity of Fairmont, California. The proposed project would include installing approximately 63 wind turbines, underground cables, transmission line corridors, and turbine access roads.

Camp Pendleton Delineations, Oceanside, California; October 2004 – February 2005

Client: U.S. Marine Corps **Role:** Field biologist

Responsibilities: Conducted jurisdictional waters and wetland delineation of Red-Beach and Las Flores Creek. Other responsibilities include, use of GPS technology to map sensitive resources such as wetlands, vernal pools, and sensitive wildlife observations.

Scope: Provide an overview of the project, including project type, completion status, size and cost

Clinton Keith Road Project, Murrieta, California; November 2002 – March 2006

Client: Riverside County Transportation Department

Role: Field Biologist

Responsibilities: Conducted focused protocol level burrowing owl surveys, California gnatcatcher clearance surveys, jurisdictional waters delineation, habitat mapping, and environmental construction monitoring of the proposed road expansion project study area.

Scope: The Riverside County Transportation Department, in cooperation with the City of Murrieta, proposed construction of a six-lane urban arterial in the City of Murrieta and unincorporated Riverside County. The proposed Clinton Keith Road Extension Project needed to provide an east-west urban arterial between Antelope Road, near Interstate (I)-215, and State Route (SR) 79.

Lockheed Martin Plant 10 Biological Surveys, Palmdale, California; May 2004

Client: Lockheed Martin **Role:** Field Biologist

Responsibilities: Conducted biological surveys for sensitive and special- status wildlife species, including desert tortoise, Mojave ground squirrel, and burrowing owl. Responsibilities also included habitat mapping, GPS/GIS mapping and report writing. Three days project-related field experience surveying for desert tortoise.

Scope: The objective of the biological resources survey of Plant 10 was to identify and document endangered, threatened, and special-status plant and wildlife species and sensitive habitats. The goal was to ensure compliance with the Federal Endangered Species Act (ESA), Lockheed Martin Aero company requirements, and other applicable regulations. As required by the ESA, federal agencies and their contractors must ensure that their activities do not jeopardize the continued existence of endangered or threatened flora and fauna.

Burbank Trunk Line, Encino, California; August – December 2001

Client: Los Angeles Department of Water and Power

Role: Field Biologist

Responsibilities: Conducted preconstruction surveys for sensitive and special-status wildlife species on a proposed pipeline replacement route in Los Angeles County for the Los Angeles Department of Water and Power. Responsibilities included breeding bird surveys, seine-netting for sensitive fish, night eye-shine surveys for special-status amphibians, and environmental monitoring during construction phase.

Scope: The Burbank Boulevard Trunk line Project was conducted to replace the existing Ventura Trunk Line with a new trunk line under Burbank Boulevard and other area streets. The replacement trunk line consisted of a 54-inch-diameter pipeline to connect the Encino Reservoir service area with the Stone Canyon Reservoir Inlet Line.

West Mojave Plan, Bureau of Land Management, Imperial Sand Dunes; July – August 2001

Client: Bureau of Land Management

Role: Field Biologist

Responsibilities: Conducted GIS analyses on potential route closure designation as they pertain to environmentally sensitive habitats.

Scope: Analyses for potential route closure designation as they pertain to environmentally sensitive habitats at the Imperial Sand Dunes for the U.S. Department of the Interior's Bureau of Land Management (BLM).

Experience Prior to Jacobs

Bureau of Land Management, Arcata Field Office, Arcata, California; 1998 – 2000

Client: Bureau of Land Management

Role: Field Biologist

Responsibilities: Responsibilities included conducting protocol level surveys for threatened and endangered species such as marbled murrelet, northern spotted owl, western snowy plover, northern goshawk,

Resume

Swainson's hawk, Pacific fisher/Humboldt marten, Del Norte salamander, and terrestrial mollusks in addition to general biological and botanical surveys.

Scope: Regulatory agency internship, providing support for special status species protocol level surveys, development of EIR/EIS, Biological Opinions, and Permits.

California Department of Fish and Game, Eureka, California; 1997

Client: California Department of Fish and Game

Role: Field Biologist

Responsibilities: Responsibilities included conducting nest searches for osprey, heron and egret and monitoring to determining nesting success.

Scope: Regulatory agency internship, providing support for special status species protocol level surveys and general wildlife surveys.



Rebecca John

BIOLOGIST

Personal Details

Length of service in the profession: 12+ years

Year joined Jacobs: July 2018

Jacobs office location: Colorado Springs, Colorado

Summary Biography

Rebecca is a versatile biologist with over 12 years of experience with environmental/biological consulting, biological surveys, and habitat assessments. Rebecca has experience teaching field classes, organizing outreach programs, and conducting research at accredited Universities. At Jacobs, Rebecca has served as a Biological/Environmental Monitor and Field Lead for transmission line, railroad, mining, pipeline, solar, and transportation projects. Rebecca is familiar with and understands project mitigation/compliance for wildlife species including but not limited to: desert tortoise, Coachella Valley fringe-toed lizard, Coachella Valley milk-vetch, Flat-tailed horned lizard, California red-legged frog, Western pond turtle, California tiger salamander, Arroyo Toad, Bats, and Nesting Birds (Migratory Bird Treaty Act). Rebecca has conducted research on herpetofauna, bats, botany, small mammals, passerines and raptors, fish, and large mammals. She has experience analyzing data, publishing peer reviewed articles, and presenting research at national and regional conferences.

Rebecca is highly independent and has travelled regularly for work. She understands the complexities of field work and the need to be flexible. Rebecca learns quickly, is organized, and reliable. She has a strong work ethic and aims to provide quality products and good working relationships.

Key Skills and Areas of Expertise

- Provide Endangered Species Act Section 7 and Section 10 compliance consultations and perform mitigation actions as necessary.
- Oversee daily project activities and manage logistic to ensure the activities and staffing levels are in accordance with biological opinions.
- Work directly with the contractor to find appropriate solutions to project problems and the strategies to implement the solutions.
- Participate in desert tortoise clearances and surveys as USFWS Authorized Desert Tortoise Biologist.
- Perform biological surveys for threatened, endangered and sensitive species (federal and state-listed species of concern), including botanical surveys, nesting birds, and protected cactus species.
- Provide Migratory Bird Treaty Act compliance consultations and perform mitigation actions as necessary.
- Provide compliance management and designated biologist activities in accordance with the Incidental Take Permit and Mitigation Measures.

Education and Qualifications

- Master of Science, Wildlife Sciences, Auburn University, 2017
- Bachelor of Arts, Environmental Science and Biology, University of California, Santa Cruz, 2010

Registrations and Certifications

- Wilderness First Responder, NOLS, 2022, Expires Sept 2024
- Wetland Identification and Delineations, Richard Chinn Environmental, 2022
- MSHA 24 hour New Surface Miner Training, A&M Safety and Environment, 2022, Expires June 2023
- HAZWOPER, Compliance Solutions, 2021, Expires July 2023
- Qualified Preparer of Storm Water Pollution Prevention Plans and Qualified Compliance Inspector of



- Stormwater, Stormwater One, 2014, Expired 2018
- California ATV Institute Certification Program, ATV Safety Institute, 2011
- ESRI Geoprocessing Certificate: ArcGIS, University of California, Santa Cruz, 2010

Additional Trainings

- Amphibian and Reptile Workshop Baja California, Fauna Del Noroeste, 2023
- Safety Liaison (Construction and HAZWOPER), Jacobs, 2021
- California Environmental Quality Act, UCLA, 2020
- Reptiles and Amphibians of the Sierra Nevada Workshop, Sierra Nevada Field Campus, 2019
- Arroyo Toad Workshop, The Wildlife Society, 2019
- Bat Rehabilitation, Long Beach Animal Hospital, 2018
- Venomous Snake Handling Workshop, Jacobs, 2018
- Water Bacteriological Sampling Workshop, Alabama Water Watch, 2017
- Alabama Bee Identification Workshop, Auburn University, 2016
- Modelling Patterns and Dynamics of Species Occurrence Workshop, South Dakota State University,
 2015
- Hunting Awareness and Conservation Education, Conservation Leaders for Tomorrow, 2015
- Field Survey Techniques Workshop, Bat Conservation and Management, 2014
- Rare Pond Species Survey Workshop, Leguna de Santa Rosa Foundation, 2014
- Bird Banding of Passerines and Near Passerines Workshops: Beginning and Advanced courses, Star Ranch Bird Observatory, 2014
- Flat-tailed Horned Lizard Workshop, Southwest Partners in Amphibian and Reptile Conservation, 2013
- Desert Flora, University of California, Riverside extension program, 2012
- Desert Tortoise Council Surveying, Monitoring, and Handling Techniques Workshop, Desert Tortoise Council, 2011

Selected Project Experience

Various Projects, Boardman, Arlington, and Grass Valley, OR (March 2023 to June 2023)

Client: Confidential

Role on project: Avian Biologist/WGS Biologist/Field Team Lead/Safety Liaison

Responsibilities: Rebecca leads field team efforts and conducts protocol preconstruction surveys for an Oregon State Endangered species (Washington Ground Squirrels, WGS; Federal candidate) and raptors in addition to habitat assessments of the work areas.

Scope: Several projects solar projects and a wind project are constructing new facilities and transmission lines in northeast Oregon.

Second Creek Interceptor Project, Commerce City, CO (Jan 2023 to April 2023)

Client: HDR/Garvey Construction

Role on project: Avian Biologist

Responsibilities: Rebecca monitors crews for biological and environmental compliance based on project mitigation measures (understands and communicates biological protocols with client as needed), conducts biological avian monitoring, and completes daily monitoring reports.

Scope: Garvey is constructing a Metro Wastewater Reclamation District project, constructing a new 17.5 mile long sanitation sewer from Denver to Commerce City, CO.

PFAS Site Inspection, Fallbrook, CA (December 2022)

Client: Naval Facilities Engineering Systems Command

Role on project: Small Mammal and Avian Qualified Biologist

Responsibilities: Rebecca attended tailboards, conducted avian and small mammal preconstruction surveys



for Federally endangered and threatened species in habitat, monitored crews for biological and environmental compliance based on project mitigation measures (understood and communicated biological protocols with client), provided required environmental training to all personnel on site, conducted avian and small mammal monitoring for Federally endangered and threatened species during construction, and completed daily monitoring reports.

Scope: The U.S. Navy contracted MR Drilling and Jacobs to inspect site locations for harmful Per- and Polyflouroalkyl substances on the Naval Weapons Station Seal Beach Fallbrook Detachment in Fallbrook, CA.

Newmont Cripple Creek & Victor (CC&V) Gold Mine Stormwater Review, Cripple Creek, CO (June to October 2022)

Client: Newmont Corporation

Role on project: Ecological Assessor

Responsibilities: On site visit to collect data on root depth, plant composition, and restoration progress of about 106 acres of CC&V restoration sites. Wrote ecological assessment for sites. Rebecca is MSHA surface mining trained.

Scope: Jacobs was tasked with determining most likely erosion causes on CC&V restoration sites and recommending best management practices to eliminate further erosion risk.

Third Main Track, Needles, CA (January 2022 to present)

Client: Burlington Northern Santa Fe (BNSF)

Role on project: Biological Surveyor/Authorized Desert Tortoise Biologist

Responsibilities: Rebecca attends tailboards, provides clarification of protocols and mitigation measures, conducts biological USFWS protocol preconstruction surveys, conducts clearance sweeps of yards and work areas, monitors crews for biological and environmental compliance based on project mitigation measures, and completes daily monitoring reports. Rebecca also excavates possible desert tortoise burrows, relocates desert tortoises as needed, and constructs artificial burrows for relocations.

Scope: BNSF contracted HDR and Granite Construction to construct a third rail track along approximately 29 miles of existing BNSF rail corridor from west of Needles to Goff, CA. Part of the construction requires 91 structures built, including 52 new bridges, 36 culvert extensions, and three arch structure extensions.

Four Corners Uranium Project, Grand Junction, CO (July 2021 to present)

Client: Freeport McMoran

Role on project: Biologist/Group Lead/Safety Liaison/Wilderness First Responder

Responsibilities: Conducting mining claims investigation, gamma mapping and soil sampling, claim verification, biological surveys (habitat assessments, NEPA nesting bird and bat surveys, waterbody gamma mapping), cultural survey oversight, physical hazard closure oversite, and annual closure monitoring. Rebecca has HAZWOPER, Wilderness First Responder, MSHA, Safety Liaison (Construction and HAZWOPER) training. She also trains annually for safe UTV operating and trailer hauling. Rebecca has also assisted with reviewing SOPs for claims research, field investigation, data collection and management, field verification activities, and report writing. Rebecca was also tasked as Group Lead and Field Team Lead (of multiple groups) for field efforts.

Scope: Freeport McMoran is tasked with assessing public hazard (physical and radiological) from historical uranium mining claims. The project supports the Historic Mine Opening Safety Program throughout the Four Corners area on the Colorado Plateau. The Jacobs team research historic mining claims and maps them in ArcGIS, investigates habitat and locations of historic mines in the field, reports to client and BLM, pursues permitting the closure of mines and works with BLM to determine required pre-construction surveys and implemented survey efforts. Jacobs serves as a liaison between client and BLM, and large-scale planning with an annual budget that averaged \$3.5 million through 2019.



Enterprise Solar and Sanborn 2.0 Solar Projects, Mojave, CA (April 2021 to April 2022)

Client: Confidential

Role on project: Biologist

Responsibilities: Rebecca and team were tasked with conducting Desert Tortoise and rare plant preconstruction surveys. Desert tortoise data was collected and recorded via standard USFWS protocol. Rebecca wrote the wildlife report for April 2021 surveys.

Scope: Confidential client proposes to construct two photovoltaic (PV) solar and energy storage facility in Kern County, California totally approximately 9,000 acres. Jacobs was contracted to provide CEQA siting and licensing support.

Eldorado-Lugo-Mohave Upgrade Project, Hesperia, CA (October 2020 to April 2022)

Client: Barnard Construction (Southern California Edison)

Role on project: Field Contact Representative/Biological and Environmental monitor/Authorized desert tortoise biologist

Responsibilities: Rebecca managed monitors for biological, cultural, and environmental compliance throughout the project as well as third party monitored additional environmental contractors. Rebecca attended tailboards, coordinated between clients and biological monitors, coordinated between clients and agency personnel, provided clarification of protocols and mitigation measures, scheduled resource appropriate monitors (biologists, environmentalists, palaeontologists, tribal monitors, cultural monitors), conducted USFWS protocol preconstruction surveys for desert tortoise and other sensitive species, clearance sweeps of yards and work areas, monitored crews for compliance based on project mitigation measures, created and updated biological resources in FRED database and AGOL maps, completed and edited daily monitoring reports in FRED.

Scope: Barnard Construction was tasked by SCE to replace OPGW line on existing 500 kV transmission lines about 180 miles from Lugo Substation (Hesperia, CA) to Mohave Substation (Laughlin, NV). Scope was completed on time within budget.

West of Devers Upgrade Project, Redlands, CA (July 2018 to July 2022)

Client: Barnard Construction (Southern California Edison)

Role on project: Field Contact Representative/Biological and Environmental monitor

Responsibilities: Rebecca managed monitors for biological, cultural, and environmental compliance throughout the project. Rebecca attended tailboards, coordinated between clients and biological monitors, coordinated between clients and agency personnel, provided clarification of protocols and mitigation measures, scheduled resource appropriate monitors (biologists, environmentalists, palaeontologists, tribal monitors, cultural monitors), conducted USFWS protocol preconstruction surveys for desert tortoise and other sensitive species, clearance sweeps of yards and work areas, monitored crews for compliance based on project mitigation measures, created and updating biological resources in FRED database and AGOL maps, completed and edited daily monitoring reports in FRED.

Scope: Barnard Construction was tasked by SCE to remove existing four 12 kV and 66 kV transmission lines and build two new 250 kV transmission lines about 45 miles from Devers Substation (Palm Springs, CA) to San Bernardino Substation (San Bernardino, CA) and Vista Substation (Grand Terrace, CA). Scope completed ahead of time within budget.

Upper Corridor Project, St. George, UT (March 2020)

Client: Utah Department of Transportation

Role on project: Biological Surveyor

Responsibilities: Rebecca was a biologist conducting vegetation community surveys and Desert Tortoise presence/absence preconstruction surveys in the Red Cliffs National Conservation Area. Data was collected and recorded via standard USFWS protocol.



Scope: Project proposes a four-mile highway through the Red Hills Conservation Area in St. George, Utah.

Fort Irwin Dense Urban Training, Fort Irwin, CA (November 2019)

Client: Fort Irwin US Army Garrison

Role on project: Desert Tortoise biologist

Responsibilities: Rebecca was a biologist conducting Desert Tortoise preconstruction surveys at Fort Irwin.

Data was collected and recorded via standard USFWS protocol.

Scope: Fort Irwin plans to expand military training facilities area.

Devers-Colorado River Substation No. 1 500-kilovolt Transmission Line Rating Remediation Project, Palm Springs, CA (September 2018 to February 2019)

Client: Southern California Edison

Role on project: Construction Lead Monitor/Biological and Environmental monitor

Responsibilities: Rebecca managed biologists and cultural monitors, attended tailboards, facilitated coordination between clients and biological monitors, provided clarification of protocols and mitigation measures, scheduled resource appropriate monitors (biologists, environmentalists, tribal, and cultural monitors), conducted USFWS protocol preconstruction surveys for desert tortoise, Coachella Valley Fringetoed lizards and other sensitive species, conducted clearance sweeps of yards and work areas, monitored crews for compliance based on project mitigation measures, created and updated biological resources in FRED data base, completed and edited daily monitoring reports in FRED.

Scope: The SCE project completed construction to reconductor approximately 111 miles of existing 550-Kv electrical transmission line and replace the hardware on 374 existing structures within timeframe and budget.

El Cajon Pass OPGW Upgrade project, Cajon, CA (March 2019 to April 2019)

Client: Southern California Edison

Role on project: Construction Lead Monitor/Biological and Environmental monitor

Responsibilities: Rebecca attended tailboards, provided coordination between clients and construction, clarification of protocols and mitigation measures, conducted biological USFWS protocol preconstruction surveys for Arroyo Toad, conducted clearance sweeps of helicopter landing zones and work areas, monitored crews for compliance based on project mitigation measures, and completed daily monitoring reports.

Scope: SCE required OPGW upgrade between 2 miles of existing 500 kV transmission line over Hwy 15 and BNSF railroad in the El Cajon Pass.

*Mountain View Acres and Amethyst Basin Projects, Victorville, CA (October 2013 to May 2014)

Client: San Bernardino County Flood Control District

Role on project: Biological and Environmental monitor

Responsibilities: Rebecca attended tailboards, provided clarification of protocols and mitigation measures, monitored for desert tortoise, conducted clearance sweeps of work areas, monitored crews for compliance based on project mitigation measures, and completed daily monitoring reports.

Scope: San Bernardino County Flood Control District updated several storm drains from residential into surrounding environment.

*Cochran Solar Project, Cochran, CA (May 2014)

Client: Kings County

Role on project: Biological surveyor

Responsibilities: Rebecca conducted biological assessments for western pond turtle habitat, completed daily reports, and updated biological resources. Rebecca conducted USFWS protocol surveys for western pond



turtles and burrowing owl.

*Devers to Palo Verde-2, Palm Springs, CA (November 2011 to June 2013)

Client: Southern California Edison

Role on project: Field Contact Representative/Biological and Environmental monitor

Responsibilities: Rebecca managed biological and environmental monitors, attended tailboards, provided coordination between clients and biological monitors, clarification of protocols and mitigation measures, conducted USFWS protocol preconstruction surveys for desert tortoise, Coachella Valley Fringe-toed lizards and other sensitive species, conducted clearance sweeps of yards and work areas, monitored crews for compliance based on project mitigation measures, created and updated biological resources in FRED data base, and completed daily monitoring reports in FRED.

Scope: The DPV2 Project funded by SCE included a new 230-mile 500 kV line from the Harquahala Substation (in Arizona, near the Palo Verde nuclear power plant) to SCE's Devers Substation (in North Palm Springs, California). The 500 kV portion follows the existing SCE 500 kV transmission line, Devers–Palo Verde No. 1 (DPV1).

*Line 3000 pipeline repair, Needles, CA (April 2011 to October 2011)

Client: PG&E

Role on project: Biological monitor

Responsibilities: Rebecca attended tailboards, provided clarification of protocols and mitigation measures, conducted USFWS protocol preconstruction surveys for desert tortoise and other sensitive species, conducted clearance sweeps of yards and work areas, monitored crews for compliance based on project mitigation measures, GPS tracking of work, completed daily monitoring reports. UTV use and training required. Rebecca was tasked with relocating desert tortoise as required for the project with supervision of authorized biologists.

COURTNEY J. CONWAY

Department of Fish & Wildlife Sciences 875 Perimeter Drive, University of Idaho, Moscow, ID 83844 cconway@uidaho.edu; 208-885-6176

EDUCATION

B.S., Wildlife Biology, Colorado State University, Ft. Collins, CO, 1985 M.S., Zoology and Physiology, University of Wyoming, Laramie, WY, 1990 Ph.D., Organismal Biology & Ecology, University of Montana, Missoula, MT, 1998

CURRENT EMPLOYMENT

- **Director**, U.S. Geological Survey's Idaho Cooperative Fish & Wildlife Research Unit, University of Idaho, Moscow, ID (Jul. 2011-present).
- **Professor**, Department of Fish & Wildlife Sciences, University of Idaho, Moscow, ID (Jul. 2011-present).

PEER-REVIEWED PUBLICATIONS († postdocs, *graduate students & ** undergrads whom I mentored)

- Lundblad*, C. G., and C. J. Conway. 2023. Investing in a nest egg: Intraspecific variation in the timing of egg-laying across a latitudinal gradient. *Oecologia*, in press.
- Allison*, A. Z. T., A.E. Morris*, and C. J. Conway. 2023. Why hibernate? Tests of four hypotheses to explain intraspecific variation in hibernation phenology. *Functional Ecology*, in press.
- Stevens†, B. S., S. B. Roberts, C. J. Conway, and D. K. Englestead. 2023. Effects of large-scale disturbance on animal space use: Functional responses by greater sage-grouse after megafire. *Ecology and Evolution* 13:ece3.9933.
- Stevens†, B. S., C. J. Conway, J. M. Knetter, S. B. Roberts, and P. Donnelly. 2023. Multi-scale effects of land cover, weather, and fire on Columbian sharp-tailed grouse. *Journal of Wildlife Management* 87(2):e22349.
- Lachman*, D. A., C. J. Conway, K. T. Vierling, T. Matthews, and D. Evans Mack. 2022. Drones and bathymetry show the importance of optimal water depth for nest placement within breeding colonies of Western and Clark's Grebes. *Wetlands* 42:1-10.
- Goldberg*, A. R., D. E. Biggins, S. Ramakrishnan, J. W. Bowser, C. J. Conway, D. A. Eads, and J. Wimsatt. 2022. Deltamethrin reduces survival of non-target small mammals. *Wildlife Research* 49:698-708.
- Stevens†, B. S., C. J. Conway, K. Luke, A. Weldon, C. Hand, A. Schwarzer, F. Smith, C. Watson, and B. D. Watts. 2022. Large-scale distribution models for optimal prediction of Eastern black rail habitat within tidal ecosystems. *Global Ecology and Conservation* 38:e02222.
- Allison*, A. Z. T., and C. J. Conway. 2022. Daily foraging activity of an imperiled ground squirrel: effects of hibernation, thermal environment, body condition, and conspecific density. *Behavioral Ecology and Sociobiology* 76:28. IP-126309.
- LaRoche, D. D., C. J. Conway, and C. Kirkpatrick. 2022. Small-scale variation in trap placement affects arthropod capture rates on sticky traps in riparian woodlands. *Southwestern Naturalist* 66:275-279.

- Macías-Duarte*, A., and C. J. Conway. 2021. Geographic variation in dispersal of western burrowing owl (*Athene cunicularia hypugaea*) populations. *Behavioral Ecology* 32:1339-1351.
- Barbosa†, S., K. R. Andrews, A. R. Goldberg*, D. Singh-Gour, P. A. Hohenlohe, C. J. Conway, and L. P. Waits. 2021. The role of neutral and adaptive genomic variation in population diversification and speciation in two ground squirrel species of conservation concern. *Molecular Ecology* 30:4673–4694.
- Harrity*, E. J., L. E. Michael, and C. J. Conway. 2021. Sexual dimorphism in morphology and plumage of endangered Yuma Ridgway's Rails: a model for documenting sex of captured rails. *Journal of Fish and Wildlife Management* 12:464-474.
- Stevens†, B. S., and C. J. Conway. 2021. Mapping habitat quality and threats for eastern black rails. *Waterbirds* 44:245-256.
- Goldberg*, A. R., C. J. Conway, and D. E. Biggins. 2021. Effects of experimental flea removal and plague vaccine treatments on survival of northern Idaho ground squirrels and two coexisting sciurids. *Global Ecology and Conservation* 26:e01489.
- Lundblad*, C.G., and C. J. Conway. 2021. Intraspecific variation in incubation behaviours along a latitudinal gradient is driven by nest microclimate and selection on neonate quality. *Functional Ecology* 35:1028-1040.
- Lundblad*, C.G., and C. J. Conway. 2021. Ashmole's hypothesis and the latitudinal gradient in clutch size. *Biological Reviews* 96:1349-1366.
- Dillon*, K. G., & C. J. Conway. 2021. Habitat heterogeneity, temperature, and primary productivity drive elevational gradients in avian species diversity. *Ecology and Evolution* 11:5985-5997.
- Goldberg*, A. R., and C. J. Conway. 2021. Hibernation behavior of a federally-threatened ground squirrel: climate change and habitat selection implications. *Journal of Mammalogy* 102:574-587.
- Lundblad*, C.G., and C. J. Conway. 2021. Nest microclimate and limits to egg viability explain avian life-history variation across latitudinal gradients. *Ecology* 102:e03338.
- Lundblad*, C.G., C. J. Conway, K. Cruz-McDonnell, D. Doublet, M. J. Desmond, C J. Navis, and K. Ongman. 2021. Long-term population fluctuations of a burrowing owl population on Kirtland Air Force Base, New Mexico. *Journal of Raptor Research* 55:241-254.
- Riley*, I. P., C. J. Conway, B. S. Stevens†, and S. Roberts. 2021. Survival of greater sage-grouse broods: survey method affects disturbance and age-specific detection probability. *Journal of Field Ornithology* 92:88-102.
- Riley*, I. P., C. J. Conway, B. S. Stevens†, and S. Roberts. 2021. Aural and visual detection of greater sage-grouse leks: Implications for population trend estimates. *Journal of Wildlife Management* 85:508-519.
- Helmstetter**, N. A., C. J. Conway, B. S. Stevens†, and A. R. Goldberg*. 2021. Balancing transferability and complexity of species distribution models for rare species conservation. *Diversity and Distributions* 27:95-108.
- Connelly, J. W., and C. J. Conway. 2021. Managing wildlife at landscape scales. Pages 143-157 in Wildlife Management and Landscapes: Principles and Applications (W.F. Porter, C.J. Parent, R.A. Stewart, and D.M. Williams, eds.). Johns Hopkins University Press in affiliation with The Wildlife Society, Baltimore, MD, USA.

- Garton, E. O., J. L. Aycrigg, C. J. Conway, and J. S. Horne. 2020. Research and experimental design. Pages 1-39 in The Wildlife Techniques Manual, Volume 1: Research, 8th Edition (N. J. Silvy, ed.). Johns Hopkins University Press, Baltimore, MD.
- Eddleman, W. R., and C. J. Conway. 2020. Ridgway's Rail (*Rallus obsoletus*), version 1.0. The Birds of the World. (P.G. Rodewald, ed.). Cornell Lab of Ornithology, Ithaca, NY, USA.
- Conway, C. J., C. P. Nadeau**, and M. A. Conway. 2020. Broadcasting regional call dialects has little influence on the effectiveness of call-broadcast surveys for marsh birds. *Wetlands* 40:2055-2059.
- Dornak†, L. L., J. L. Aycrigg, J. Sauer, and C. J. Conway. 2020. Assessing the efficacy of protected and multiple-use lands for bird conservation in the U.S. *PLOS One* 5:e0239184.
- Macías-Duarte*, A., C. J. Conway, and M. Culver. 2020. Agriculture creates subtle genetic structure among migratory and non-migratory populations of Burrowing Owls throughout North America. *Ecology and Evolution* 2020;10:10697–10708.
- Goldberg*, A. R., C. J. Conway, D. Evans Mack, and G. Burak. 2020. Winter versus summer habitat selection in a threatened ground squirrel. *Journal of Wildlife Management* 84:1548–1559.
- Lachman*, D. A., C. J. Conway, K. T. Vierling, and T. Matthews. 2020. Drones provide a better method to find nests and estimate nest survival for colonial waterbirds: a demonstration with western grebes. *Wetlands Ecology and Management* 28:837–845.
- Harrity*, E. J., and C. J. Conway. 2020. Satellite transmitters reveal previously unknown migratory behavior and wintering locations of Yuma Ridgway's Rails. *Journal of Field Ornithology* 91:300-312.
- Riley*, I. P., and C. J. Conway. 2020. Methods for estimating vital rates of greater sage-grouse broods: A review. *Wildlife Biology* 2020:wlb.00700.
- Harrity*, E.J., B.S. Stevens†, and C.J. Conway. 2020. Keeping up with the times: mapping range-wide habitat suitability for endangered species in a changing environment. *Biological Conservation* 250:108734.
- Goldberg*, A. R., C. J. Conway, D. Tank, K. R. Andrews, D. S. Gour, and L. Waits. 2020. Diet of a rare herbivore based on DNA metabarcoding of feces: selection, seasonality, and survival. *Ecology and Evolution* 2020;10:7627–7643.
- Stevens†, B. S., and C. J. Conway. 2020. Mapping habitat suitability at range-wide scales: spatially-explicit distribution models to inform conservation and research for marsh birds. *Conservation Science and Practice* 2:e178.
- Lundblad*, C.G., and C. J. Conway. 2020. Testing four hypotheses to explain partial migration: balancing reproductive benefits with limits to fasting endurance. *Behavioral Ecology and Sociobiology* 74(2):26.
- Goldberg*, A. R., C. J. Conway, and D. E. Biggins. 2020. Flea sharing among sympatric rodent hosts: implications for potential plague effects on a threatened sciurid. *Ecosphere* 11(2):e03033.
- Lundblad*, C.G., and C. J. Conway. 2020. Variation in selective regimes drives intraspecific variation in life history traits and migratory behavior along an elevation gradient. *Journal of Animal Ecology* 89:397-411.
- Harrity*, E. J., and C. J. Conway. 2020. Noose carpets: a novel method to capture rails. *Wildlife Society Bulletin* 44:15-22.

- Stevens†, B. S., and C. J. Conway. 2020. Predictive multi-scale occupancy models at range-wide extents: effects of habitat and human disturbance on distributions of wetland birds. *Diversity and Distributions* 26:34-48.
- Stevens†, B. S., and C. J. Conway. 2019. Identifying important military installations for continental-scale conservation of marsh bird breeding habitat. *Journal of Environmental Management* 252:e109664.
- Stevens†, B. S., and C. J. Conway. 2019. Predicting species distributions: unifying model selection and scale optimization for multi-scale occupancy models. *Ecosphere* 10(5): e02748.
- Harrity*, E. J., and C. J. Conway. 2019. Novel ectoparasite infestation on Yuma Ridgway's Rails (*Rallus obsoletus yumanensis*). *Wilson Journal of Ornithology* 131:139-146.
- Macías-Duarte*, A., C. J. Conway, G.L. Holroyd, H. E. Valdez-Gómez, and M. Culver. 2019. Genetic variation among island and continental populations of Burrowing Owl (*Athene cunicularia*) subspecies in North America. *Journal of Raptor Research* 53:127-133.
- Conway, C.J. 2018. Burrowing Owls: happy urbanite or disgruntled tenant? Chapter 12 in Urban Raptors: Ecology and Conservation of Birds of Prey in Cities (C. Boal and C. Dykstra, eds.). Island Press, Washington, D.C.
- Eddleman, W. R. and C. J. Conway. 2018. Ridgway's Rail (*Rallus obsoletus*), version 2.1. In The Birds of North America (P. G. Rodewald, Editor). Cornell Lab of Ornithology, Ithaca, NY, USA.
- Hohbein**, R., and C. J. Conway. 2018. Pitfall traps: a review of methods for estimating arthropod abundance. *Wildlife Society Bulletin* 42:597-606.
- Burak, G.S., A.R. Goldberg*, J.M. Galloway, D. Evans Mack, and C.J. Conway. 2018. Collaborating to save a tiny threatened species: what does the northern Idaho ground squirrel need to survive? *The Wildlife Professional* 12(5):39-42.
- Goldberg*, A.R., C. J. Conway, D. E. Biggins, G. Burak, and D. Evans Mack. 2018. Yersinia pestis, fleas, sylvatic plague, and persistence of a federally threatened ground squirrel. *The Vector* 12: 2-7.
- Conway, C. J. 2018. Spatial and temporal patterns in population trends and burrow usage of Burrowing Owls in North America. *Journal of Raptor Research* 52:129-142.
- Dillon*, K. G., and C. J. Conway. 2018. Nest predation risk explains variation in avian clutch size. *Behavioral Ecology* 29:301–311.
- Glisson, W. J., C. J. Conway, C. P. Nadeau**, and K. L. Borgmann*. 2017. Habitat models to predict wetland bird occupancy influenced by scale, anthropogenic disturbance, and imperfect detection. *Ecosphere* 8:1-18.
- McCullough**, J. M., and C. J. Conway. 2017. Breeding behavior of northern saw-whet owls in Oregon. *Northwest Science* 91:222-227.
- Borgmann*, K. L., and C. J. Conway. 2015. Wildlife Habitat Restoration. Pages 157-167 in Wildlife Habitat Conservation: Concepts, Challenges, and Solutions. (M. L. Morrison and H. A. Mathewson, eds.). John Hopkins University Press, Baltimore, Maryland.
- Nadeau**, C. P., C. J. Conway, and N. Rathbun. 2015. Depth of burrowing owl nest boxes affects thermal suitability and occupancy. *Journal of Field Ornithology* 86:288-297.
- Borgmann*, K. L., and C. J. Conway. 2015. Does foliage density near a bird's nest reduce the risk of nest predation? New insights from a comparative analysis. *Wilson Journal of Ornithology* 127:646-660.

- Glisson, W. J., C. J. Conway, C. P. Nadeau**, K. L. Borgmann*, and T. A. Laxson. 2015. Rangewide Wetland Associations of the King Rail: A Multi-scale Approach. *Wetlands* 35:577-587.
- Nadeau**, C. P., and C. J. Conway. 2015. Optimizing water depth for wetland-dependent wildlife could increase wetland restoration success, water efficiency, and water security. *Restoration Ecology* 23:292-300.
- Dillon*, K. G., and C. J. Conway. 2015. Elevational gradient in clutch size of red-faced warblers. *Journal of Field Ornithology* 86:163–172.
- Macías-Duarte*, A., and C. J. Conway. 2015. Distributional Changes in the Western Burrowing Owl (*Athene cunicularia hypugaea*) in North America from 1967 to 2008. *Journal of Raptor Research* 49:75-83.
- Macías-Duarte*, A., and C. J. Conway. 2015. Spatial patterns in hydrogen isotope ratios in feathers of burrowing owls from western North America. *The Auk: Ornithological Advances* 132:25-36. DOI: 10.1642/AUK-13-061.1
- **Nadeau, C. P., C. J. Conway, L. Piest, and B. Burger. 2013. Multi-species call-broadcast improved detection of endangered Yuma clapper rail compared to single-species call-broadcast. *Wetlands* 33:699-706.
- *Borgmann, K. L., C. J. Conway, and M. L. Morrison. 2013. Breeding phenology of birds: mechanisms underlying seasonal declines in the risk of nest predation. *PLoS ONE* 8(6): e65909.
- Steidl, R. J., C. J. Conway, and A. Litt. 2013. Power to detect trends in abundance of secretive marsh birds: effects of species traits and sampling effort. *Journal of Wildlife Management* 77:445-453.
- Rush, S.A., K. F. Gaines, W. R. Eddleman, and C. J. Conway. 2012. Clapper Rail (*Rallus longirostris*). In: The Birds of North America Online (ed. A. Poole). Cornell Lab of Ornithology, Ithaca, NY. http://bna.birds.cornell.edu/bna/species/340.
- Gyug, L.W., R. C. Dobbs, T. E. Martin, and C. J. Conway. 2012. Williamson's Sapsucker (*Sphyrapicus thyroideus*), The Birds of North America Online (A. Poole, Ed.). Ithaca: Cornell Lab of Ornithology; Birds of North America Online:http://bna.birds.cornell.edu/bna/species/285.
- Conway, M., C. J. Conway, and **C. P. Nadeau. 2012. Intraspecific variation in reproductive traits of burrowing owls. *Journal of Ethology* 30:395-402.
- **Nadeau, C. P., and C. J. Conway. 2012. A field evaluation of distance estimation error during wetland-dependent bird surveys. *Wildlife Research* 39:311-320.
- *Steckler, S. E., and C. J. Conway. 2012. Frequent vocalizing is negatively associated with brood parasitism in a host of the Brown-headed Cowbird. *Condor* 114: 219-226.
- *Decker, K., C. J. Conway, J. J. Fontaine. 2012. Nest predation, food, and female age explain seasonal declines in clutch size. *Evolutionary Ecology* 26:683-699.
- Conway, C. J. 2011. Standardized North American Marsh Bird Monitoring Protocols. *Waterbirds* 34:319-346.
- *Smith, M. D., and C. J. Conway. 2011. Collection of mammal manure and other debris by nesting burrowing owls. *Journal of Raptor Research* 45:220-228.
- Conway, C. J., and J. P. Gibbs. 2011. Summary of intrinsic and extrinsic factors affecting detection probability of marsh birds. *Wetlands* 31:403-411.
- Holroyd, G., C. J. Conway, and H. Trefry. 2011. Breeding dispersal of a Burrowing Owl from Arizona to Saskatchewan. *Wilson Journal of Ornithology* 123:378-381.
- *Boyle, W. A., C. J. Conway, and J. L. Bronstein. 2011. Why do some, but not all, tropical birds

- migrate? A comparative study of diet breadth and fruit preference. *Evolutionary Ecology* 25:219-236.
- Conway, C. J., **C. P. Nadeau, and L. Piest. 2010. Fire helps restore natural disturbance regime to benefit rare and endangered marsh birds endemic to Colorado River. *Ecological Applications* 20:2024-2035.
- Kirkpatrick, C., and C. J. Conway. 2010. Nest predators of ground-nesting birds in montane forests of the Santa Catalina Mountains, Arizona. *Wilson Journal of Ornithology* 122:614-617.
- **Bartok, N., and C. J. Conway. 2010. Factors affecting the presence of nesting burrowing owls in an agricultural landscape. *Journal of Raptor Research* 44:286-293.
- * Macías-Duarte, A., C. J. Conway, A. Munguia-Vega, and M. Culver. 2010. Novel microsatellite loci for the Burrowing Owl, Athene cunicularia. *Conservation Genetics Resources* 2:67-69.
- **Robinson, G., C. J. Conway, C. Kirkpatrick, and D. D. LaRoche. 2010. Response to Nestling Throat Ligatures by Three Songbirds. *Wilson Journal of Ornithology* 122:806-809.
- Conway, C. J., and **C. P. Nadeau. 2010. The effects of conspecific and heterospecific call-broadcast on detection probability of marsh birds in North America. *Wetlands* 30:358-368.
- Kirkpatrick, C., and C. J. Conway. 2010. Importance of montane riparian forest and influence of wildfire on nest-site selection of ground-nesting birds. *J. of Wildlife Management* 74:729-738.
- Reitsma, L., M. Goodnow, M.T. Hallworth, and C. J. Conway. 2010. Canada Warbler (*Cardellina canadensis*), The Birds of North America Online (A. Poole, Ed.). Ithaca: Cornell Lab of Ornithology; Birds of North America Online: http://bna.birds.cornell.edu/bna/species/421.
- *Garcia, V., and C. J. Conway. 2009. Use of video probe does not affect burrowing owl reproductive parameters or return rates. *Journal of Wildlife Management* 73:154-157.
- *Decker, K. L., and C. J. Conway. 2009. Effects of an unseasonable snowstorm on Red-faced Warbler nesting success. *The Condor* 111:392-395.
- *Ogonowski, M. S., and C. J. Conway. 2009. Migratory decisions in birds: extent of genetic versus environmental control. *Oecologia* 161:199-207.
- *Garcia, V., and C. J. Conway. 2009. What constitutes a nesting attempt? Variation in criteria causes bias and hinders comparisons across studies. *The Auk* 126:31-40.
- Kirkpatrick, C., C. J. Conway, and **M. H. Ali. 2009. Sanitation of entire broods of dead nestlings may bias cause-specific nest failure rates. *Ibis* 151:207-211.
- *Lantz, S. J., and C. J. Conway. 2009. Factors affecting daily nest survival of burrowing owls within black-tailed prairie dog colonies. *Journal of Wildlife Management* 73:232-241. (selected by the editor as the feature article for the issue's cover).
- Ballard, A. S., P. S. Balfour, and C. J. Conway. 2008. *Rana catasbeiana* (American bullfrog) predation. *Herpetological Review* 39:462.
- Hutto, R. L., C. J. Conway, V. A. Saab, and J. R. Walters. 2008. What constitutes a natural fire regime? Insight from the ecology and distribution of coniferous forest birds in North America. *Fire Ecology* 4:115-132.
- **Nadeau, C. P., C. J. Conway, B. S. Smith, and T. E. Lewis. 2008. Maximizing detection probability of wetland-dependent birds during point-count surveys in northwestern Florida. *Wilson Journal of Ornithology* 120:513-518.
- Conway, C. J., *V. Garcia, *M. D. Smith, and *K. Hughes. 2008. Factors affecting detection of burrowing owl nests during standardized surveys. *Journal of Wildlife Management* 72:688-696.

- *Lantz, S. J., C. J. Conway, and S. H. Anderson. 2007. Multi-scale habitat selection by burrowing owls in black-tailed prairie dog colonies. *Journal of Wildlife Management* 71:2664-2672.
- Kirkpatrick, C., C. J. Conway, and D. LaRoche. 2007. Range expansion of the Buff-breasted Flycatcher (*Empidonax fulvifrons*) into the Rincon Mountains, Arizona. *Southwestern Naturalist* 52:149-152.
- Conway, C. J., and C. Kirkpatrick. 2007. Forest fire suppression as a cause of population decline in Buff-breasted Flycatchers. *Journal of Wildlife Management* 71:445-457.
- Kirkpatrick, C., C. J. Conway, *K. M. Hughes, and J. deVos. 2007. Probability of detecting band-tailed pigeons during call-broadcast versus auditory surveys. *Journal of Wildlife Management* 71:231-237.
- Conway, C. J., and C. Sulzman. 2007. Status and habitat use of the California black rail in the southwestern U.S.A. *Wetlands* 27:987-998.
- *Boyle, W. A., and C. J. Conway. 2007. Why migrate? A test of the evolutionary precursor hypothesis. *American Naturalist* 169:344-359.
- *Smith, M. D., and C. J. Conway. 2007. Use of mammal manure by nesting burrowing owls: A test of four functional hypotheses. *Animal Behaviour* 73:65-73.
- Conway, C. J., and K. L. Pardieck. 2006. Population trajectory of burrowing owls in eastern Washington. *Northwest Science* 80:292-297.
- Conway, C. J., and S. Droege. 2006. A Unified Strategy for Monitoring Changes in Abundance of Birds Associated with North American Tidal Marshes. *Studies in Avian Biology* 32:382-397.
- Kirkpatrick, C., and C. J. Conway. 2006. Woodrat (*Neotoma*) depredation of a yellow-eyed junco (*Junco phaeonotus*) nest in southeastern Arizona. *Southwestern Naturalist* 51:412-414.
- Kirkpatrick, C., C. J. Conway, and P. B. Jones. 2006. Distribution and relative abundance of forest birds in relation to burn severity in southeastern Arizona. *Journal of Wildlife Management* 70:1005-1012.
- Conway, C. J., *V. Garcia, *M. D. Smith, L. A. Ellis, and J. Whitney. 2006. Comparative demography of burrowing owls within agricultural and urban landscapes in southeastern Washington. *Journal of Field Ornithology* 77:280-290.
- *Smith, M. D., C. J. Conway, L. A. Ellis. 2005. Burrowing owl nesting productivity: a comparison between artificial and natural burrows on and off golf courses. *Wildlife Society Bulletin* 33:454-462.
- Conway, C. J., and *V. Garcia. 2005. Effects of radiotransmitters on natal recruitment of burrowing owls. *Journal of Wildlife Management* 69:404-408.
- *Smith, M. D., and C. J. Conway. 2005. Use of artificial burrows on golf courses for burrowing owl conservation. *Turf and Environmental Research Online* 4(9):1-6.
- Conway, C. J., and S. T. A. Timmermans. 2005. Progress toward developing field protocols for a North American marsh bird monitoring program. Pages 997-1005 *in* C.J. Ralph and T.D. Rich, editors. Bird Conservation Implementation and Integration in the Americas: Volume 2. U.S. Forest Service General Technical Report #PSW-GTR-191. Albany, CA.
- Conway, C. J., and J. P. Gibbs. 2005. Effectiveness of call-broadcast surveys for monitoring marsh birds. *The Auk* 122:26-35.
- Conway, C. J., C. Sulzman, and B. A. Raulston. 2004. Factors affecting detection probability of California Black Rails. *Journal of Wildlife Management* 68:360-370.

- Conway, C. J., and J. Simon. 2003. Comparison of detection probability associated with Burrowing Owl survey methods. *Journal of Wildlife Management* 67:501-511.
- Erwin, R. M., C. J. Conway, and S. W. Hadden. 2002. Species occurrence of marsh birds at Cape Cod National Seashore, Massachusetts. *Northeastern Naturalist* 9:1-12.
- Conway, C. J., and T. E. Martin. 2000. Evolution of avian incubation behavior: influence of food, temperature, and nest predation. *Evolution* 54:670-685.
- Conway, C. J., and T. E. Martin. 2000. Effects of ambient temperature on avian incubation behavior. *Behavioral Ecology* 11:178-188.
- Conway, C. J., and W. R. Eddleman. 2000. Yuma Clapper Rail. Pages 277-284 *in* Endangered Animals: A Reference Guide to Conflicting Issues (R.P. Reading and B.J. Miller, eds.). Greenwood Press, Westport, CT.
- Conway, C. J., and T. E. Martin. 2000. The Value of Monitoring Demographic Parameters and Associated Habitat: The BBIRD Program. Pages 200-205 *in* Strategies for bird conservation: The Partners-in-Flight Planning Process (R. Bonney, D.N. Pashley, R.J. Cooper, and L. Niles, eds.). U.S. Department of Agriculture, Forest Service, RMRS-P16.
- Conway, C. J. 1999. Canada Warbler (*Wilsonia canadensis*). The Birds of North America, Vol. 421. (A. Poole, F. Gill, eds). The Academy of Natural Sciences, Washington, DC
- Eddleman, W. R., and C. J. Conway. 1998. Clapper Rail (*Rallus longirostris*). The Birds of North America, Vol. 340. (A. Poole & F. Gill, ed.). Academy of Natural Sciences, Washington, DC.
- Dobbs, R. C., T. E. Martin, and C. J. Conway. 1997. Williamson's Sapsucker (*Sphyrapicus thyroideus*). The Birds of North America, Vol. 285. (A. Poole and F. Gill, eds.). The Academy of Natural Sciences, Washington, DC.
- Conway, C. J., G. V. N. Powell, and J. D. Nichols. 1995. Overwinter survival of Neotropical migratory birds in early-successional and mature tropical forests. *Conservation Biology* 9:855-864.
- Conway, C. J., S. H. Anderson, D. E. Runde, and D. Abbate. 1995. Effects of experimental harvest of fledglings on Prairie Falcons. *Journal of Wildlife Management* 59:311-316.
- Conway, C. J. 1995. Virginia Rail (*Rallus limicola*). The Birds of North America, Vol. 173. (A. Poole and F. Gill, eds.). The Academy of Natural Sciences, Washington, DC.
- Conway, C. J., and W. R. Eddleman. 1994. Virginia Rail. Pages 193-206 *In* Management of Migratory Shore and Upland Game Birds in North America (T.C. Tacha and C.E. Braun, eds.). International Association of Fish & Wildlife Agencies, Washington, DC.
- Eddleman, W. R., and C. J. Conway. 1994. Clapper Rail. Pages 167-179 *In* Management of Migratory Shore and Upland Game Birds in North America (T.C. Tacha and C.E. Braun, eds.). International Association of Fish & Wildlife Agencies, Washington, DC.
- Conway, C. J., W. R. Eddleman, and K. L. Simpson. 1994. Evaluation of lipid indices of the Wood Thrush. *The Condor* 96:783-790.
- Conway, C. J., W. R. Eddleman, and K. L. Simpson. 1994. Seasonal changes in fatty acid composition of Wood Thrush. *The Condor* 96:791-794.
- Conway, C. J., W. R. Eddleman, and S. H. Anderson. 1994. Nesting Success and Survival of Virginia Rails and Soras. *Wilson Bulletin* 106:466-473.

- Miller, B., R. Reading, C. J. Conway, J. A. Jackson, M. Hutchins, N. Snyder, S. Forrest, J. Frazier, and S. Derrickson. 1994. A Model for Improving Endangered Species Recovery Programs. *Environmental Management* 18:637-645.
- Conway, C. J., W. R. Eddleman, S. H. Anderson, L. R. Hanebury. 1993. Seasonal Changes in Yuma Clapper Rail Vocalization Rate and Habitat Use. *Journal of Wildlife Management* 57:282-290.
- Conway, C. J., and T. E. Martin. 1993. Habitat Suitability for Williamson's Sapsuckers in Mixed-Conifer Forests. *Journal of Wildlife Management* 57:322-328.
- Miller, B., D. Biggins, L. Hanebury, C. Conway, and C. Wemmer. 1992. Rehabilitation of a species: The Black-footed Ferret (*Mustela nigripes*). Pages 183-192 *In* Wildlife Rehabilitation, Vol. 9 (D. R. Ludwig, ed.). Burgess Printing, Edina, MN.

Completed Theses/Dissertations by Past Graduate Students

- Lundblad, C.G. 2020. Life-history Evolution, Abiotic Constraints, and Climate Adaptability of Burrowing Owls (*Athene cunicularia*) Breeding Along a Latitudinal Gradient. Ph.D. Dissertation, Department of Fish & Wildlife Sciences, University of Idaho, Moscow, ID.
- Lachman, D.A. 2020. Behavioral and environmental factors affecting nest-site selection and nest survival in a colonial-nesting waterbird. M.S. Thesis, Department of Fish & Wildlife Sciences, University of Idaho, Moscow, ID.
- Riley, I.P. 2019. M.S. Student, Wildlife Sciences, University of Idaho, Sampling methods for lek and brood counts of greater sage-grouse: accounting for imperfect detection. M.S. Thesis, Department of Fish & Wildlife Sciences, University of Idaho, Moscow, ID..
- Harrity, E.J. 2019, Remotely sensed metrics help map range-wide habitat suitability and identify habitat restoration priorities for an endangered marsh bird. M.S. Thesis, Department of Fish & Wildlife Sciences, University of Idaho, Moscow, ID.
- Goldberg, A.R. 2018. Diet, disease, and hibernation behavior of northern Idaho ground squirrels. Ph.D. Dissertation, Department of Fish & Wildlife Sciences, University of Idaho, Moscow, ID.
- Swearingen, Z. J. 2015. Effectiveness of Management Actions Intended to Benefit Wildlife Populations on the Craig Mountain Wildlife Management Area. M.S. Thesis, Department of Fish & Wildlife Sciences, University of Idaho, Moscow, ID.
- Lundblad, C. G. 2014. Altitudinal migration in birds: tests of four mechanistic hypotheses in Yellow-eyed Juncos (*Junco phaeonotus*). M.S. Thesis, School of Natural Resources and the Environment, University of Arizona, Tucson, AZ.
- Garcia, M. G. 2014. Why is the Burrowing Owl breeding range contracting? M.S. Thesis, School of Natural Resources and the Environment, University of Arizona, Tucson, AZ.
- Dillon, K. 2013. Ecological causes of elevational gradients in avian clutch size. M.S. Thesis, School of Natural Resources and the Environment, University of Arizona, Tucson, AZ.
- Macías-Duarte, A. 2011. Change in Migratory Behavior as a Possible Explanation of Burrowing Owl Population Declines in Northern Latitudes. Ph.D. Dissertation, School of Natural Resources and the Environment, University of Arizona, Tucson, AZ.
- Borgmann, K. L. 2010. Mechanisms underlying intra-seasonal variation in the risk of avian nest predation: implications for breeding phenology. Ph.D. Dissertation, School of Natural Resources and the Environment, University of Arizona, Tucson, AZ

- Decker, K. D. 2009. Seasonal decline in avian clutch size: a test of six alternative hypotheses. M.S. Thesis, School of Natural Resources, University of Arizona, Tucson, AZ.
- Steckler, S. E. 2009. Effects of vocal behavior on brood parasitism of Arizona Bell's Vireo (*Vireo bellii arizonae*). M.S. Thesis, School of Natural Resources, University of Arizona, Tucson, AZ.
- Ogonowski, M. S. 2007. Factors influencing migratory decisions of western Burrowing Owls. M.S. Thesis, School of Natural Resources, University of Arizona, Tucson, AZ.
- Hughes, K. M. 2007. Habitat selection of band-tailed pigeons. M.S. Thesis, School of Natural Resources, University of Arizona, Tucson, AZ.
- Boyle, W. A. 2006. Why do birds migrate? The role of food, habitat, predation, and competition. Ph.D. Dissertation, Department of Ecology and Evolutionary Biology, University of Arizona, Tucson, AZ.
- Garcia, V. 2005. Effects of food and ectoparasites on age of natal dispersal in burrowing owls. M.S. Thesis, School of Natural Resources, University of Arizona, Tucson, AZ.
- Lantz, S. J. 2005. Nesting ecology and habitat selection of western burrowing owls (*Athene cunicularia hypugaea*) in the Thunder Basin National Grassland, northeastern Wyoming, M.S. Thesis, Dept of Zoology & Physiology, University of Wyoming, Laramie WY.
- Smith, M. D. 2004. Function of manure-scattering behavior of burrowing owls (*Athene cunicularia*). M.S. Thesis, School of Natural Resources, Univ. of Arizona, Tucson, AZ.

PROFESSIONAL AFFILIATIONS & SERVICE

The Wildlife Society

- past President, Southwest Section
- Associate Editor Journal of Wildlife Management
- elected Fellow 2019

American Ornithological Society

- Chair of scientific committee for national conference for 3 years
- elected Fellow in 2015
- elected to Executive Council in 2020

Wilson Ornithological Society Association of Field Ornithologists Sigma Xi

Kathryn M. Sliwa

609.489.2284 | kathryn.sliwa@gmail.com

EDUCATION

Texas A&M University-Kingsville, Kingsville, Texas

Master of Science, May 2021

Department of Rangeland and Wildlife Sciences

Major: Range and Wildlife Management

Advisor: Randy W. DeYoung

Committee: David G. Hewitt, Jeremy A. Baumgardt, J. Alfonso Ortega-S., and John A.

Goolsby

Thesis: Nilgai Movement Ecology: Implications for Management of Cattle Fever Ticks

in South Texas

Delaware Valley University, Doylestown, Pennsylvania

Bachelor of Science, May 2015, Cum Laude

Department of Animal Biotechnology and Conservation

Major: Conservation and Wildlife Management **Minors**: Animal Science and Environmental Science

PROFESSIONAL EXPERIENCE

Research Scientist March 2022–Present

Idaho Cooperative Fish & Wildlife Research Unit, University of Idaho, Moscow, ID

- Trap, band, and attach GPS transmitters to Yuma Ridgway's rails (16) and Light-footed Ridgway's rails (14 wild-caught; 28 captive-bred)
- Collect biological samples (blood, feather, fecal) and morphometric measurements of rails
- Conducted secretive marsh bird surveys for a long-term monitoring project along the Lower Colorado River
- Conducted surveys for the endangered Yuma Ridgway's rail for a clearance survey
- Write up annual reports
- Analyze data using Program R and ArcGIS
- Supervise technicians in the field

Research Associate June 2021–March 2022

Caesar Kleberg Wildlife Research Institute, Kingsville, TX

- Conduct research on nilgai antelope (large, free-ranging, exotic ungulate)
- Prepare manuscripts for publication in peer-reviewed journals
- Analyze movement data from GPS-collared nilgai, habitat data, and photos from wildlife trail cameras
- Maintain large databases and distribute data as needed to project supervisors
- Aid in preparation of technical reports for USDA-ARS

- Supervise 3 undergraduate workers and assist workers with side research projects to present at scientific meetings
- Regularly use Access, Excel, ArcGIS, and R programs to analyze data
- Perform genetic analysis on collected tissue (nilgai) and blood samples (pygmy owls)
- Extract DNA from biological samples using a DNeasy blood and tissue kit
- Perform PCR using a thermal cycler
- Use a DNA sequencer to analyze microsatellite markers
- Analyze sequencer output using GeneMapper and Geneious programs
- Assist with data analysis and laboratory work as needed for other ongoing projects

Graduate Research Assistant

August 2018–May 2021

Caesar Kleberg Wildlife Research Institute, Kingsville, TX

- Wrote and published Master's thesis using Journal of Wildlife Management guidelines
- Conducted capture of nilgai antelope using the helicopter net-gun technique: safely restrained nilgai, collected ear notches, ticks, and morphometric data, and attached ear tags and satellite GPS-collars (85 unique individuals, 142 total individuals captured)
- Organized and supervised technicians and volunteers during nilgai captures
- Managed, maintained, and analyzed large databases including ~8 million trail camera photos and GPS location data from collared nilgai
- Analyzed data using Program R, ESRI ArcGIS, SAS, and Microsoft Office
- Conducted analyses and created maps in ArcGIS
- Supervised 2 undergraduate workers and assisted workers with side research projects to present at scientific meetings
- Aided with preparation of technical reports and monthly project updates for USDA-ARS
- Prepared a popular article for a general audience based on my research
- Presented research at scientific, stakeholder, and landowner meetings
- Conducted research on private land and maintained good rapport with landowners
- Used aerial photos, remote sensing techniques, and landscape ecology to determine vegetation type, nilgai habitat selection, and resource availability
- Maintained supplemental feeders to determine if nilgai could be treated for ticks through feed (regular lifting of 50 lb bags of feed)
- Extracted DNA from tissue samples to characterize the major histocompatibility complex alleles for nilgai to determine immune response to ticks
- Aided in the collection of samples of culled white-tailed deer (300) and nilgai (250) as part of a population reduction; duties included euthanasia using a bolt gun, tooth extraction and tooth wear and replacement for aging, tick collection, fetus measurements, and blood collection
- Occasional statewide travel to conduct field research and present at conferences
- Assisted peers with the capture and data collection of ~800 white-tailed deer
- Assisted other graduate students with research including: turkey captures, genetic analysis, helicopter surveys, and vegetation sampling

April–July 2018

Oregon State University, Riley, OR

- Collected density of sagebrush-obligate songbird species and nest success data by conducting nest transect surveys and point counts
- Monitored songbird nests, maintained wildlife trail cameras, and performed vegetation surveys at fledged nest sites
- Applied utilization treatments to marked plants and collected visual obscurity and vertical vegetation density measurements
- Gathered vegetation biomass samples within plot frames to monitor grazing to determine cattle utilization of the study pastures
- Monitored vegetation using line-point intercept, belt transect, density frames and visual obscurity methods

Carnivore/Deer Wildlife Technician

August 2017-March 2018

Michigan Predator-Prey Project, Mississippi State University, Baraga, MI

- White-tailed deer: checked survival of collared fawns biweekly using telemetry; set-up and maintained clover traps to catch deer; assisted in deer capture: used chemical immobilization, collected biological samples (blood/hair/teeth) and morphometric data, used an ultrasound to check for pregnancy, attached ear tags and a GPS-collar, and inserted a VIT (vaginal implant transmitter) in pregnant does (61); captured 120 unique fawns and yearlings that were tagged and released; investigated deer mortality sites (performed necropsies as needed) and collected deer heads for CWD surveillance
- <u>Bobcat</u>: conducted bobcat hair snare surveys at 52 sites: constructed corrals, baited sites, monitored trail cameras, and collected 570 hair samples from deployed snares; set-up and maintained bobcat traps
- <u>Black bear</u>: used GPS-collar locations and handheld telemetry to locate black bear den sites; assisted in black bear den checks: collected biological samples and morphometric data, monitored vitals, replaced worn collars, and conducted a bioelectrical impedance analysis (BIA)
- Wolf: assisted in wolf capture: collected blood samples and morphometric data, monitored vitals, and attached ear tags and a GPS-collar
- Handled and worked safely around antibiotics and immobilizing/reversal drugs
- Participated in other population surveys including coyote howl surveys, aerial beaver surveys, and indexed thousands of deer photos from baited and non-baited camera sites
- Packaged and properly stored biological samples (blood/hair/teeth)
- Worked cooperatively and safely in small teams while handling potentially dangerous wildlife in extreme conditions
- Collected data as part of a long-term (12-year) predator-prey study
- Worked primarily outside in all conditions including rain, snow, and below freezing temperatures using 4x4 ATV's, UTV's, snowmobiles, trucks, and trailers

Pheasant Research Technician II

January–July 2017

NE Cooperative Fish & Wildlife Research Unit, University of Nebraska-Lincoln, Culbertson, NE

 Assembled basic information on ring-necked pheasant populations including habitat use, seasonal movement, home range, breeding ecology, sex, age structure, and population abundance

- Used truck-mounted telemetry to triangulate (in under 5 minutes) the daily location of approximately 100 pheasants during morning foraging, loafing, nighttime foraging, and roosting
- Located and collected mortality collars and found nests using handheld telemetry
- Captured, banded, collared (VHF), and measured 30 pheasants
- Trained new technicians to use telemetry equipment, input data, and other tasks
- Conducted vegetation surveys at roost site locations to research habitat characteristics of use sites, nonuse sites, and randomly generated points
- Visited pheasant nests, measured and floated eggs to determine incubation progress, and monitored successful broods
- Collected and entered data accurately and efficiently
- Wing-banded and released 200 pen-raised hatchlings
- Conducted field work on private/public land while maintaining positive relationships with landowners
- Aided PhD student with capture and banding of bobwhite quail
- Occasional overnight travel to other field sites

Hunter Survey Technician I

October–December 2016

NE Cooperative Fish & Wildlife Research Unit, University of Nebraska-Lincoln, Culbertson, NE

- Collected 65 GPS-tracks of hunters during pheasant season using Garmin GPS watches at 6 public access sites
- Surveyed hunters in the field using SNAP Mobile Software
- Programed and maintained approximately 40 trail cameras on public and private land, using power tools and a ladder
- Interacted and worked respectfully with private landowners and hunters
- Worked independently and safely in a rural area on public access land around firearms and dogs
- Familiar with rangeland ecology and management and hunting practices

Biological Science Technician (GS-04)

March–July 2016

Padre Island National Seashore: Division of Sea Turtle Science and Recovery, National Park Service, Corpus Christi, TX

- Patrolled 70 miles of beach in a Utility Transport Vehicle (UTV) looking for Kemp's ridley sea turtle (critically endangered species) tracks, false crawls, nesting females, and stranded or dead turtles
- Applied PIT and metal tags, collected biopsy samples and measurements from actively nesting turtles
- Excavated new nests and transported eggs to the corral/lab for incubation
- Supervised volunteers on patrol, in the field, and during public hatchling releases
- Assisted in attaching a satellite transmitter and accelerometer on a nesting turtle

Conservation/Education Intern

August–December 2015

Bald Head Island Conservancy, Bald Head Island, NC

• Led a variety of environmental education programs based around topics such as marine ecosystems, endangered species, and natural resource conservation

- Conducted conservation monitoring programs such as invasive vegetation removal, dune transect measurements, water quality monitoring, wildlife population studies, and wildlife necropsies as needed
- Excavated loggerhead sea turtle (endangered species) nests, accurately recorded nest data, and handled and released hatchlings back into the ocean
- Responded to wildlife calls from the wildlife hotline: captured injured or displaced wildlife species and coordinated with off-island rehabilitator as needed
- Conducted 4 shorebird surveys and monitored for red knot and piping plover (threatened species) nesting

WORKSHOPS, CERTIFICATIONS AND TRAININGS

IACUC General Regulation Training (expires January 2023)

• Collaborative Institutional Training Initiative (CITI Program)

Motorboat Operator Certification Course (March 2022)

• Department of Interior

Analysis of Resource Selection by Animals Workshop (December 17–19, 2018)

• Ryan Long, PhD, Assistant Professor of Wildlife Sciences, University of Idaho Chemical Immobilization Course (December 10, 2018)

• Clay Hilton, DMV, Wildlife Veterinarian, Caesar Kleberg Wildlife Research Institute **Hunter-Trapper Education Course** (October 2013)

• Conducted by the Pennsylvania Game Commission

AWARDS AND SCHOLARSHIPS

Philip M. Plant Graduate Scholarship, \$1200 (2021)

Houston Safari Club Foundation, Dan L. Duncan Scholarship, \$3000 (2020)

South Texas Quail Coalition Scholarship, \$3500 (2019-2021)

2nd Place, Don Pendleton Memorial Graduate Poster Competition, TSSRM (2019)

Cum Laude, DVU Class of 2015 (2015)

Founder's Day Award Top Six, Delaware Valley University (2015)

RA Above and Beyond Award, DVU's Residence Life Department (2015)

RA Rookie of the Year, DVU's Residence Life Department (2013)

Dean's List, DVU School of Life and Physical Sciences (2011-2015)

PUBLICATIONS

In Print

Sliwa, K. M. 2021. Nilgai movement ecology: implications for management of cattle fever ticks in South Texas. Thesis, Texas A&M University-Kingsville, Kingsville, USA.

In Review

- **Sliwa, K. M.**, J. A. Baumgardt, R. W. DeYoung, J. A. Ortega-S., D. G. Hewitt, J. A. Goolsby, and K. H. Lohmeyer. Movement ecology of exotic nilgai antelope: a threat to the remergence of cattle fever ticks in the southern U.S. *Ecosphere*.
- Baumgardt, J. A., A. M. Foley, **K. M. Sliwa**, R. W. DeYoung, J. A. Ortega-S., D. G. Hewitt, J. A. Goolsby, and K. H. Lohmeyer. Effects of helicopter net gunning on the survival and spatial behavior of nilgai. *Wildlife Research*.

In Preparation

- **Sliwa, K. M.**, J. A. Baumgardt, R. W. DeYoung, J. A. Ortega-S., D. G. Hewitt, J. A. Goolsby, and K. H. Lohmeyer. Multiscale habitat selection of nilgai antelope in South Texas. (Target journal: PLoS ONE)
- **Sliwa, K. M.**, D. Navarro, J. A. Baumgardt, R. W. DeYoung, M. Ohnishi, J. A. Ortega-S., D. G. Hewitt, J. A. Goolsby, and K. H. Lohmeyer. Immune system variation in nilgai antelope. (Target journal: Ecology and Evolution)
- **Sliwa, K. M.**, J. A. Baumgardt, R. W. DeYoung, J. A. Ortega-S., D. G. Hewitt, J. A. Goolsby, and K. H. Lohmeyer. Sociospatial organization of nilgai antelope in South Texas. (Target journal: Journal of Mammalogy)
- **Sliwa, K. M.**, J. A. Baumgardt, R. W. DeYoung, J. A. Ortega-S., D. G. Hewitt, J. A. Goolsby, and K. H. Lohmeyer. Fence crossing behavior of nilgai antelope in South Texas. (Target journal: Journal of Wildlife Diseases)
- Baumgardt, J. A., **K. M. Sliwa**, R. W. DeYoung, J. A. Ortega-S., D. G. Hewitt, J. A. Goolsby, and K. H. Lohmeyer. Conditioning free-ranging nilgai antelope to feeders as a potential mode of treatment to eradicate cattle fever ticks. (Target journal: Journal of Wildlife Diseases)

POPULAR ARTICLES

Sliwa, K. M., R. W. DeYoung, J. A. Baumgardt, J. A. Ortega-S., D. G. Hewitt, J. A. Goolsby, and A. A. Pérez de León. Movement patterns and behavior of nilgai antelope: Implications for management of cattle fever ticks in South Texas. Caesar Kleberg Tracks. Spring 2021. (https://www.ckwri.tamuk.edu/publications/newsletter/caesar-kleberg-tracks-spring-2021)

Appendix DA 5.2-3a Agency Record of Communications



USFWS Communication Regarding BHE Renewables

Date: May 22, 2023 Jacobs

Project name: Black Rock, Elmore North, and Morton Bay 2485 Natomas Park Drive

Prepared by: Morgan King/Biologist, Jacobs Suite 600

Location: Banning, California Sacramento, CA 95833-2937

Participants: Vincent James/Division Supervisor USFWS United States

Document no: 1 T +1.916.920.0300

Duration: 8:35 – 8:46 AM F +1.916.920.8463
Copies to: Jerry Salamy/Jacobs, Sarah Madams/Jacobs

Action Notes Vincent James/USFWS has agreed to be point of contact for BHE NA Renewables geothermal sites. He has three staff, who will also be supporting and assigned to each project as necessary. Felicia Sirchia is the desert pupfish specialist in the USFWS Palm NA Springs office. Unfortunately, Felicia is out on leave and expected to return after May 30th. Vincent will coordinate with Felicia to provide most recent desert NA pupfish survey data to us. Morgan King will be the biologist assigned to BHE Renewables three NA geothermal facilities Vincent – without being a desert pupfish specialist and without NA knowing the recent location data, he did believe that terrestrial effects to desert pupfish from noise and vibration should be addressed in a Biological Assessment (Morton Bay) or Habitat Conservation Plan (Black Rock and Elmore North). He indicated that likely we could get by with a low-effect HCP Vincent – indicated surveys may be necessary but would depend on Requirements for protocol surveys location data from Felicia undetermined at this time Vincent requested that when an U.S. Army Corps of Engineers point of BHE Renewables – provide USFWS with contact for Biological Assessment was identified please provide to USACOE point of contact when USFWS so they can coordinate directly. identified NA Vincent will respond directly to Morgan with data and information from Felicia



CDFW Communication Regarding Burrowing Owls BHE Renewables

Date: June 1, 2023 Jacobs

Project name: Black Rock, Elmore North, and Morton Bay 2485 Natomas Park Drive Prepared by: Morgan King/Biologist, Jacobs

Location: Banning, California Sacramento, CA 95833-2937

Suite 600

F +1.916.920.8463

Participants: Magdalena Rodriguez/CDFW, Rose Banks/CDFW, Jerry **United States**

Salamy/Jacobs, Christy Payne/Jacobs, Lindsey T+1.916.920.0300 Xayachack/Jacobs

Document no: 1

Duration: Conference call 9:30-10:30 AM

Copies to: Jerry Salamy/Jacobs, Sarah Madams/Jacobs

Action Notes Morgan provided a summary of 2022 wildlife reconnaissance-level NA surveys specifically the burrowing owl methods and results Jerry provided an overview of CEQA CEC process, specifically Data NA Adequacy and Data Response. Preliminary Staff Assessment (CEC) is scheduled to be issued February 2024. Christy discussed burrowing owl breeding season survey methods for NA 2023 and 2024. Requested feedback from CDFW regarding any methods or specifics for survey to make it acceptable. Magdalena provided survey recommendations, such as driving slowly Jacobs will use CDFW's recommended along all access roads to be able to see full extent of canals/drains. methods during breeding season survey Active agriculture is not suitable burrowing location except some features, such as concrete structures or pipes, may be suitable and surveyors should investigate. Jacobs requested CDFW concurrence that the burrowing owl presence NA determined during 2022 surveys would satisfy CEC Data Adequacy. Magdalena requested a written summary of 2022 survey Jacobs will prepare a technical methods/results as well as methods for proposed 2023 and 2024 memorandum for CDFW summarizing breeding season surveys. the 2022 surveys and proposed 2023/2024 methods for concurrence



T+1.916.920.0300

CDFW, USFWS, Jacobs Communication Regarding Desert Pupfish and Yuma Ridgway's Rail BHE Renewables

Date: June 7, 2023 Jacobs

Project name: Black Rock, Elmore North, and Morton Bay 2485 Natomas Park Drive

Prepared by: Morgan King/Biologist, Jacobs Suite 600

Participants: Magdalena Rodriguez/CDFW, Rose Banks/CDFW, Jerry Salamy/Jacobs, Dave Rasmussen/Jacobs, Lindsey United States

Xayachack/Jacobs, Maria Davydova-Flores/CDFW,
Charley Land/CDFW, Brett Daniels/CDFW, Stephanie

Menjivar/USFWS, Kent Kowalski/USFWS, Felicia F +1.916.920.8463 Sirchia/USFWS

Document no: 1

Duration: Conference call 1:00-2:00 PM

Notes	Action
Morgan provided a summary of three proposed geothermal projects	NA
Jerry provided an overview of CEQA CEC process and summary of call with CEC on June 6, 2023, indicating they had already met with agencies and concurred that we could presume desert pupfish presence	NA
Jacobs asked agencies to confirm that desert pupfish can be presumed present and no surveys are necessary	Both CDFW and USFWS confirmed that desert pupfish are present and no surveys are necessary
Jacobs confirmed that project features within drains (Elmore North well pad to far west) would be moved to avoid impact to drains	NA
Agencies requested that desert pupfish impact analysis include more than permanent effects to drains/canals, such as: • Quantify the loss of irrigation water runoff into if agricultural lands are converted to other use • Well pads • Changes in hydrology	Jacobs will analyze all potential impacts. Jacobs will contact IID for data.
Agencies requested a copy of the rail survey report	Jacobs will send the final rail report to group
Agencies questioned whether suitable YRRA habitat is present NW of Black Rock	Agencies will contact Refuge biologist to request recent survey data and provide it to Jacobs
Agencies indicated that recent data on YRRA show they disperse at night and collide with fences and transmission lines. Requested undergrounding transmission lines and potentially night time lighting	Jacobs will analyze feasibility of YRRA avoidance and minimization measures

From: Keeney, Sharon@Wildlife

To: Davydova-Flores, Maria@Wildlife; King, Morgan; Land, Charles@Wildlife; "Felicia_Sirchia@fws.gov"

Cc: Marshall, Tonya@Wildlife; Daniels, Warner(Brett)@Wildlife

Subject: [EXTERNAL] RE: Salton Sea - Desert pupfish data?

Date: Monday, June 5, 2023 3:48:27 PM

Attachments: <u>image005.png</u>

image007.png image008.png image009.png

Hi all,

A survey conducted last week yielded over 400 desert pupfish, mostly juveniles, in the main connector channel (south side, between the two drains) shown below. This area is obviously extremely important for desert pupfish.

Sharon Keeney
Environmental Scientist/Fishery Biologist
California Department of Fish and Wildlife
78078 Country Club Drive, Suite 109
Bermuda Dunes, CA 92203
(760) 485-1836 (cell)
Sharon.Keeney@wildlife.ca.gov

Please Help Endangered Species at Tax Time https://www.wildlife.ca.gov/Tax-Donation

From: Davydova-Flores, Maria@Wildlife <Maria.Davydova-Flores@Wildlife.ca.gov>

Sent: Monday, June 5, 2023 3:20 PM

To: King, Morgan < Morgan. King 10@ jacobs.com>; Keeney, Sharon@ Wildlife

<Sharon.Keeney@wildlife.ca.gov>; Land, Charles@Wildlife <Charles.Land@wildlife.ca.gov>

Cc: Marshall, Tonya@Wildlife <Tonya.Marshall@Wildlife.ca.gov>

Subject: Re: Salton Sea - Desert pupfish data?

Hello Morgan,

I realized that in my last email I did not point out an important desert pupfish occurrence: Red Hill Bay Drains, last confirmed 2023. I believe these are inactive remnant drains and I cannot find any official GIS lines for them, but here they are highlighted in orange by hand:



We can also discuss this at our meeting. Friday would work best for us, but I am also available to attend either of the other proposed times and coordinate with the team internally if Charley and/or Sharon are unable to join.

Maria Davydova-Flores Senior Environmental Scientist, Specialist California Department of Fish and Wildlife Inlands Deserts Region, R6 Salton Sea Program (760) 220-7243

From: King, Morgan < Morgan.King10@jacobs.com >

Sent: Thursday, June 1, 2023 6:11 AM

To: Keeney, Sharon@Wildlife <<u>Sharon.Keeney@wildlife.ca.gov</u>>; Davydova-Flores, Maria@Wildlife <<u>Maria.Davydova-Flores@Wildlife.ca.gov</u>>; Land, Charles@Wildlife <<u>Charles.Land@wildlife.ca.gov</u>>

Cc: Marshall, Tonya@Wildlife < <u>Tonya.Marshall@Wildlife.ca.gov</u>>

Subject: RE: Salton Sea - Desert pupfish data?

WARNING: This message is from an external source. Verify the sender and exercise caution when clicking links or opening attachments.

Hello Sharon,

Thank you for this information. Knowing the territory out there, I agree it would be challenging to survey.

Thanks again, Morgan

Morgan King | Jacobs | Biologist | M: +1.916.335.9141

From: Keeney, Sharon@Wildlife < Sharon.Keeney@wildlife.ca.gov>

Sent: Wednesday, May 31, 2023 5:25 PM

To: Davydova-Flores, Maria@Wildlife < <u>Maria.Davydova-Flores@Wildlife.ca.gov</u>>; King, Morgan

< Morgan.King10@jacobs.com >; Land, Charles@Wildlife < Charles.Land@wildlife.ca.gov >

Cc: Marshall, Tonya@Wildlife < Tonya.Marshall@Wildlife.ca.gov>

Subject: [EXTERNAL] RE: Salton Sea - Desert pupfish data?

Hello all,

This is to add that it hasn't been possible to survey some drains/shoreline pools because of accessibility issues. Even those drains/pools that I am able to survey, it can be difficult or impossible to survey the entire habitat if accessibility is poor due to abundance of cattails, tamarisk and/or other vegetation. Additionally, I haven't been able to survey some sites because of private property restrictions.

Sharon Keeney
Environmental Scientist/Fishery Biologist
California Department of Fish and Wildlife
78078 Country Club Drive, Suite 109
Bermuda Dunes, CA 92203
(760) 485-1836 (cell)
Sharon.Keeney@wildlife.ca.gov

Please Help Endangered Species at Tax Time https://www.wildlife.ca.gov/Tax-Donation

From: Davydova-Flores, Maria@Wildlife < Maria.Davydova-Flores@Wildlife.ca.gov>

Sent: Tuesday, May 30, 2023 2:26 PM

To: King, Morgan < Morgan.King10@jacobs.com >; Land, Charles@Wildlife < Charles.Land@wildlife.ca.gov >

Cc: Marshall, Tonya@Wildlife < Tonya.Marshall@Wildlife.ca.gov>; Keeney, Sharon@Wildlife

<<u>Sharon.Keeney@wildlife.ca.gov</u>>

Subject: Re: Salton Sea - Desert pupfish data?

Thank you for providing those maps earlier, and for the update regarding finding the 2020 kmz. Coincidentally, I also dug up that map last Friday afternoon and was working on comparing our latest survey data against that map before responding to you. Based on updates from our pupfish biologist Sharon Keeney, we just have one update for areas within 500 ft of the project polygons: Morton Bay had a positive DP occurrence as recently as 2022. Otherwise, the data in that 2020 kmz is the same as what we have for the area in question. Please be advised that since there has not been a systematic DP survey of all drains and other water bodies, and there are some drains that have not been surveyed at all, absence of a positive occurrence datum, or of a recent positive occurrence, does not suggest negative occurrence for any water body; even a negative occurrence datum does not prove absence. Sharon's schedule is very busy at the moment with surveys, so a meeting with her may be difficult schedule for a while. However, I am available to consult with her and the rest of our team, so please reach out to me if you have any additional questions.

Maria Davydova-Flores Senior Environmental Scientist (Specialist) California Department of Fish and Wildlife Inlands Deserts Region, R6 Salton Sea Program (760) 220-7243

From: King, Morgan < Morgan.King10@jacobs.com>

Sent: Tuesday, May 30, 2023 10:25 AM

To: Land, Charles@Wildlife < Charles.Land@wildlife.ca.gov>

Cc: Marshall, Tonya@Wildlife <<u>Tonya.Marshall@Wildlife.ca.gov</u>>; Keeney, Sharon@Wildlife <<u>Sharon.Keeney@wildlife.ca.gov</u>>; Davydova-Flores, Maria@Wildlife <<u>Maria.Davydova-Flores@Wildlife.ca.gov</u>>

Subject: Salton Sea - Desert pupfish data?

WARNING: This message is from an external source. Verify the sender and exercise caution when clicking links or opening attachments.

Good morning,

Please let me know if there is anything else you need to provide the desert pupfish location data. I appreciate your time and consideration!

FYI - On Friday last week, Felicia Sirchia/USFWS provided a *.kmz of the 2020 desert pupfish occupied IID canals/drains. She was glad I was coordinating with your office since you have the most current survey data.

Thank you, Morgan

morgan.king10@jacobs.com

From: Land, Charles@Wildlife < Charles.Land@wildlife.ca.gov>

Sent: Thursday, May 25, 2023 11:13 AM

To: King, Morgan < Morgan.King10@jacobs.com>

 $\label{eq:cc:Marshall, Tonya@Wildlife < $$ Marshall@Wildlife.ca.gov$; Keeney, Sharon@Wildlife < $$ Sharon.Keeney@wildlife.ca.gov$; Davydova-Flores, Maria@Wildlife < $$ Maria.Davydova-$$ Mari$

Flores@Wildlife.ca.gov>

Subject: [EXTERNAL] RE: Sonny Bono Wildlife Refuge

Hi Morgan,

Maria Davydova-Flores, SES Specialist (Regulatory) will help with the maps. She is a cc on this e-mail.

Thanks!

Charley Land

Senior Environmental Scientist, Supervisor Salton Sea Program California Department of Fish and Wildlife Region 6 78078 Country Club Drive Suite 109 Bermuda Dunes, CA 92203 (760) 218-0063 Cell

Every Californian should conserve water. Find out how at:



SaveOurWater.com · Drought.CA.gov

From: King, Morgan < Morgan.King10@jacobs.com>

Sent: Thursday, May 25, 2023 7:18 AM

To: Land, Charles@Wildlife < Charles.Land@wildlife.ca.gov>

Cc: Marshall, Tonya@Wildlife < Tonya. Marshall@Wildlife.ca.gov >; Keeney, Sharon@Wildlife

<Sharon.Keeney@wildlife.ca.gov>

Subject: RE: Sonny Bono Wildlife Refuge

WARNING: This message is from an external source. Verify the sender and exercise caution when clicking links or opening attachments.

Good morning Charley,

As requested, here are figures of the three BHE Renewables projects:

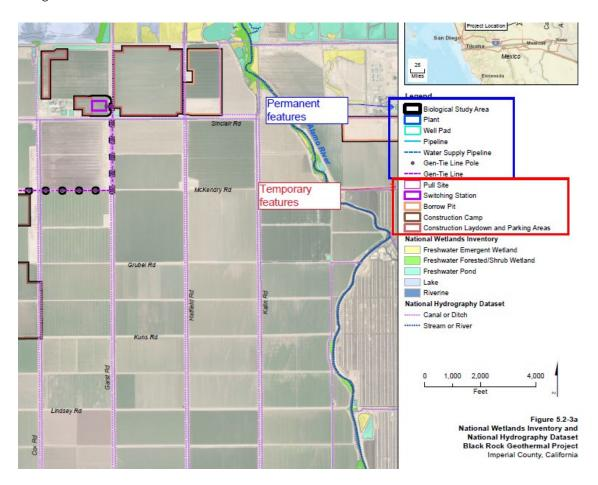
- 1) Black Rock (south),
- 2) Elmore North (middle), and
- 3) Morton Bay (north)

This background might be helpful? All three projects are being permitted separately (through California Energy Commission). They all share "auxiliary features" like laydown yards, parking lots, borrow pits, etc.

These auxiliary features are triple permitted between the three sites. I took a screenshot of the first Black Rock Figure (see below). I circled the permanent features (in blue) and temporary features (in red). But – to make it more confusing – we show that the project areas overlap the IID canals/drains, but the project **will not impact** any IID canals or drains.

Please let me know if you have any other questions. I'm happy to help,

Thank you, Morgan



Morgan King | Jacobs | Biologist | M: +1.916.335.9141

From: Land, Charles@Wildlife < Charles.Land@wildlife.ca.gov>

Sent: Monday, May 22, 2023 3:43 PM

To: King, Morgan < Morgan.King10@jacobs.com>

Cc: Marshall, Tonya@Wildlife < Tonya.Marshall@Wildlife.ca.gov >; Keeney, Sharon@Wildlife

<<u>Sharon.Keeney@wildlife.ca.gov</u>>

Subject: [EXTERNAL] RE: Sonny Bono Wildlife Refuge

Hi Morgan,

These are helpful but we can't see from this information provided so far is what is being "covered/obscured/overlain" by the project overlays. In other words, the aerial imagery under the project outlines. If you can make the overlays transparent but retain the outlines and labelling, that we be most

helpful.

Thanks!

Charley Land
Senior Environmental Scientist, Supervisor
Salton Sea Program
California Department of Fish and Wildlife Region 6
78078 Country Club Drive Suite 109
Bermuda Dunes, CA 92203
(760) 218-0063 Cell

Every Californian should conserve water. Find out how at:



 $\underline{SaveOurWater.com} \cdot \underline{Drought.CA.gov}$

From: King, Morgan < Morgan.King10@jacobs.com>

Sent: Monday, May 22, 2023 3:28 PM

To: Land, Charles@Wildlife < Charles.Land@wildlife.ca.gov>

Cc: Marshall, Tonya@Wildlife <<u>Tonya.Marshall@Wildlife.ca.gov</u>>; Keeney, Sharon@Wildlife

<<u>Sharon.Keeney@wildlife.ca.gov</u>>

Subject: RE: Sonny Bono Wildlife Refuge

WARNING: This message is from an external source. Verify the sender and exercise caution when clicking links or opening attachments.

Hello Charley,

The three projects will not impact Imperial Irrigation District's (IID) canals/drains due to the construction or operation. Impacts during construction are not expected to result in vibrational or noise impacts that will impact any IID canals and offsite project features have been located to avoid IID's canals (either supply or drainage canals). Any project feature that crosses an IID canal (pipelines or overhead electrical lines) will occur on an existing roadway that crosses the canal or be constructed to avoid aquatic habitats by locating poles outside of riparian corridors. The implementation of Best Management Practices will eliminate the potential of impacting IID canals during construction. The operation of the power plants will not impact aquatic habitats.

I am attaching three Figures that show canal/drain in proximity to three projects. Although the three projects are being permitted separately, they all share auxiliary features: borrow pit, construction camp, construction laydown and parking areas. You'll see those areas are duplicated in each figure.

On short notice, I cannot provide the APN numbers. Would the shapefiles of the IID canals/drains be useful?

Thank you, Morgan

Morgan King | Jacobs | Biologist | M: +1.916.335.9141

From: Land, Charles@Wildlife < Charles.Land@wildlife.ca.gov>

Sent: Monday, May 22, 2023 3:02 PM

To: King, Morgan < Morgan.King10@jacobs.com>

Cc: Marshall, Tonya@Wildlife < Tonya. Marshall@Wildlife.ca.gov >; Keeney, Sharon@Wildlife

<Sharon.Keeney@wildlife.ca.gov>

Subject: [EXTERNAL] RE: Sonny Bono Wildlife Refuge

Importance: High

Hi Morgan,

I discussed this with our desert pupfish biologist, Sharon Keeney, and before we schedule anything and/or start looking in our records, we need to have more detailed maps. The kmz file you provided is most helpful however, with the project "overlays" on top of the aerial imagery it is hard to identify the specific areas and drains potentially impacted. Please provide, in addition to the kmz file, maps with the drains and roads labelled, the parcel numbers (APNs) of the parcels impacted, and a map with outlines only displayed of the affected areas but with the affected areas labelled. Then we would be able to see the relevant drains and areas that may be impacted. After we get the maps, we will be happy to schedule a call. If you have any questions, please let me know.

Thanks!

Charley Land
Senior Environmental Scientist, Supervisor
Salton Sea Program
California Department of Fish and Wildlife Region 6
78078 Country Club Drive Suite 109
Bermuda Dunes, CA 92203
(760) 218-0063 Cell

Every Californian should conserve water. Find out how at:



SaveOurWater.com · Drought.CA.gov

From: King, Morgan < Morgan.King10@jacobs.com>

Sent: Monday, May 22, 2023 8:48 AM

To: Land, Charles@Wildlife < Charles.Land@wildlife.ca.gov

Cc: Marshall, Tonya@Wildlife < Tonya.Marshall@Wildlife.ca.gov >; Keeney, Sharon@Wildlife

<<u>Sharon.Keeney@wildlife.ca.gov</u>>

Subject: RE: Sonny Bono Wildlife Refuge

WARNING: This message is from an external source. Verify the sender and exercise caution when clicking links or opening attachments.

I understand – it's a busy time of year. Is there any data you could provide about recent surveys? The latest

CNDDB record for our location is 2012 (followed by 2009, 1991 and 1986). I just spoke with Vincent James as well.

Thank you, Morgan

Morgan King | Jacobs | Biologist | M: +1.916.335.9141

From: Land, Charles@Wildlife < Charles.Land@wildlife.ca.gov>

Sent: Monday, May 22, 2023 8:33 AM

To: King, Morgan < Morgan.King10@jacobs.com>

Cc: Marshall, Tonya@Wildlife < Tonya.Marshall@Wildlife.ca.gov >; Keeney, Sharon@Wildlife

<<u>Sharon.Keeney@wildlife.ca.gov</u>>

Subject: [EXTERNAL] RE: Sonny Bono Wildlife Refuge

Hi Morgan,

I'm sorry but that is a little short notice. I will want to have our desert pupfish biologist available for the discussion and she has been on leave. I will touch base with her and e-mail you tomorrow with some available time/dates. I apologize for any inconvenience.

Thanks!

Charley Land
Senior Environmental Scientist, Supervisor
Salton Sea Program
California Department of Fish and Wildlife Region 6
78078 Country Club Drive Suite 109
Bermuda Dunes, CA 92203
(760) 218-0063 Cell

Every Californian should conserve water. Find out how at:



SaveOurWater.com · Drought.CA.gov

From: King, Morgan < Morgan.King10@jacobs.com>

Sent: Monday, May 22, 2023 8:21 AM

To: Land, Charles@Wildlife < Charles.Land@wildlife.ca.gov >

Subject: RE: Sonny Bono Wildlife Refuge

WARNING: This message is from an external source. Verify the sender and exercise caution when clicking links or opening attachments.

Good morning Charley,

I am sorry for the urgent request - are you available today or tomorrow for a discussion about desert

pupfish? I am consulting biologist for BHE Renewables. I attached the proposed geothermal locations in *.kmz for your reference.

My cell phone is (916)335-9141 or I would be happy to set up a call.

Thank you for your consideration, Morgan

Morgan King | <u>Jacobs</u> | Biologist | Federal & Environmental Solutions | M: +1.916.335.9141 | <u>morgan.king10@jacobs.com</u>

From: Land, Charles@Wildlife < Charles.Land@wildlife.ca.gov>

Sent: Monday, May 22, 2023 8:10 AM

To: Shore, Jonathan <<u>jonathan_shore@fws.gov</u>>; Salamy, Jerry <<u>Jerry.Salamy@jacobs.com</u>> **Cc:** Jon Trujillo@calenergy.com) <<u>Jon.Trujillo@calenergy.com</u>>; Madams, Sarah

<<u>Sarah.Madams@iacobs.com</u>>; Xayachack, Lindsey <<u>Lindsey.Xayachack@iacobs.com</u>>; King, Morgan

< Morgan. King 10@jacobs.com >

Subject: RE: [EXTERNAL] Sonny Bono Wildlife Refuge

Thanks Jonathan!

Charley Land
Senior Environmental Scientist, Supervisor
Salton Sea Program
California Department of Fish and Wildlife Region 6
78078 Country Club Drive Suite 109
Bermuda Dunes, CA 92203
(760) 218-0063 Cell

Every Californian should conserve water. Find out how at:



SaveOurWater.com · Drought.CA.gov

From: Shore, Jonathan < jonathan_shore@fws.gov>

Sent: Friday, May 19, 2023 5:55 PM

To: Salamy, Jerry < Jerry. Salamy@jacobs.com >; Land, Charles@Wildlife < Charles.Land@wildlife.ca.gov >

Cc: Jon Trujillo (jon.trujillo@calenergy.com) < Jon.Trujillo@calenergy.com >; Madams, Sarah

<<u>Sarah.Madams@jacobs.com</u>>; Xayachack, Lindsey <<u>Lindsey.Xayachack@jacobs.com</u>>; King, Morgan

< Morgan. King 10@jacobs.com >

Subject: RE: [EXTERNAL] Sonny Bono Wildlife Refuge

WARNING: This message is from an external source. Verify the sender and exercise caution when clicking links or opening attachments.

Hello Jerry,

You will want to contact Charles (Charley) Land, he is the Salton Sea Program Supervisor for the California Department of Fish and Wildlife. The State has the lead over Desert pupfish matters, and Charley will be able to help you. I have included him on this email.

Kind Regards,

Jonathan Shore, Project Leader Sonny Bono Salton Sea National Wildlife Refuge Coachella Valley National Wildlife Refuge U.S. Fish and Wildlife Service Department of the Interior, Region 8 906 W. Sinclair Road, Calipatria, CA 92233 Ph# (760) 348-5278, x225

Cell: (760) 336-1812

National Wildlife Refuges



From: Salamy, Jerry < <u>Jerry.Salamy@jacobs.com</u>>

Sent: Friday, May 19, 2023 10:38 AM

To: Shore, Jonathan <<u>jonathan shore@fws.gov</u>>

Cc: Jon Trujillo (jon.trujillo@calenergy.com) < Jon.Trujillo@calenergy.com>; Madams, Sarah

<<u>Sarah.Madams@jacobs.com</u>>; Xayachack, Lindsey <<u>Lindsey.Xayachack@jacobs.com</u>>; King, Morgan

< Morgan. King 10@jacobs.com >

Subject: [EXTERNAL] Sonny Bono Wildlife Refuge

This email has been received from outside of DOI - Use caution before clicking on links, opening attachments, or responding.

Hi Mr. Shore,

I am under contract with BHE Renewables, working on three geothermal power plants (Black Rock, Elmore North, and Morton Bay) near the refuge (see the image below). We have submitted Applications for Certification (a California Environmental Quality Act-equivalent process) to the California Energy Commission for these project and they have requested survey data for Desert pupfish. Does the refuge have or perform surveys for Desert pupfish surveys or have survey data that we can share with the California Energy Commission?



Thanks,

Jerry Salamy | Jacobs | Project Manager
M:+916.769.8919 | jerry.salamy@jacobs.com
2485 Natomas Park Drive, Suite 600 | Sacramento, CA 95833 | USA
Upcoming PTO - May 9th and June 12th to June 20th

NOTICE - This communication may contain confidential and privileged information that is for the sole use of the intended recipient. Any viewing, copying or distribution of, or reliance on this message by unintended recipients is strictly prohibited. If you have received this message in error, please notify us immediately by replying to the message and deleting it from your computer.

NOTICE - This communication may contain confidential and privileged information that is for the sole use of the intended recipient. Any viewing, copying or distribution of, or reliance on this message by unintended recipients is strictly prohibited. If you have received this message in error, please notify us immediately by replying to the message and deleting it from your computer.

NOTICE - This communication may contain confidential and privileged information that is for the sole use of the intended recipient. Any viewing, copying or distribution of, or reliance on this message by unintended recipients is strictly prohibited. If you have received this message in error, please notify us immediately by replying to the message and deleting it from your computer.

NOTICE - This communication may contain confidential and privileged information that is for the sole use of the intended recipient. Any viewing, copying or distribution of, or reliance on this message by unintended recipients is strictly prohibited. If you have received this message in error, please notify us immediately by replying to the message and deleting it from your computer.

NOTICE - This communication may contain confidential and privileged information that is for the sole use of the intended recipient. Any viewing, copying or distribution of, or reliance on this message by unintended recipients is strictly prohibited. If you have received this message in error, please notify us immediately by replying to the message and deleting it from your computer.

Any viewing, copying or distribution of, or reliance on this message by unintended recipients is strictly prohibited. If you have received this message in error, please notify us immediately by replying to the message and deleting it from your computer.

NOTICE - This communication may contain confidential and privileged information that is for the sole use of the intended recipient. Any viewing, copying or distribution of, or reliance on this message by unintended recipients is strictly prohibited. If you have received this message in error, please notify us immediately by replying to the message and deleting it from your computer.

From: Sirchia, Felicia
To: King, Morgan

Cc: Menjivar, Stephanie R; Kowalski, Kent M; James, Vincent P

Subject: Re: [EXTERNAL] RE: Geothermal facilities & desert pupfish

Date:Friday, May 26, 2023 3:16:58 PMAttachments:SS Pupfish Drains 20200806.kmz

Hi Morgan, attached is a KMZ file that indicates the IID drains that have had occurrences of desert pupfish based on past surveys.

It is good to hear you are coordinating with Sharon since she will be able to provide information on current surveys.

Let me know if you have additional questions.

Felicia M. Sirchia

Fish and Wildlife Biologist

Colorado Desert Division

U.S. Fish and Wildlife Service

Palm Springs Fish and Wildlife Office

777 East Tahquitz Canyon Way, Suite 208

Palm Springs, CA 92262 Office: 760-322-2070 x405

From: King, Morgan < Morgan.King10@jacobs.com>

Sent: Thursday, May 25, 2023 10:51 AM

To: Sirchia, Felicia <Felicia_Sirchia@fws.gov>; James, Vincent P <vincent_james@fws.gov>

Cc: Menjivar, Stephanie R <stephanie_menjivar@fws.gov>; Kowalski, Kent M

<kent kowalski@fws.gov>

Subject: RE: [EXTERNAL] RE: Geothermal facilities & desert pupfish

Hello Felicia,

Here you go!

Just so you know, I'm also coordinating with CDFW Sharon Keeney for any information they may have available.

Thank you so much, Morgan

Morgan King | <u>Jacobs</u> | Biologist | Federal & Environmental Solutions | M: +1.916.335.9141 | <u>morgan.king10@jacobs.com</u>

From: Sirchia, Felicia <Felicia_Sirchia@fws.gov>

Sent: Thursday, May 25, 2023 10:25 AM

To: King, Morgan < Morgan.King10@jacobs.com>; James, Vincent P < vincent_james@fws.gov>

Cc: Menjivar, Stephanie R <stephanie_menjivar@fws.gov>; Kowalski, Kent M

<kent kowalski@fws.gov>

Subject: Re: [EXTERNAL] RE: Geothermal facilities & desert pupfish

Hi Morgan, can you send me the kmz file? Once I receive it, I can provide information on desert pupfish distribution in the IID drains. Thanks!

Felicia M. Sirchia

Fish and Wildlife Biologist Colorado Desert Division

U.S. Fish and Wildlife Service

Palm Springs Fish and Wildlife Office

777 East Tahquitz Canyon Way, Suite 208

Palm Springs, CA 92262 Office: 760-322-2070 x405

From: King, Morgan < Morgan.King10@jacobs.com>

Sent: Monday, May 22, 2023 9:27 AM

To: James, Vincent P < <u>vincent_james@fws.gov</u>>

Cc: Sirchia, Felicia < <u>Felicia Sirchia@fws.gov</u>>; Menjivar, Stephanie R

<stephanie menjivar@fws.gov>; Kowalski, Kent M <kent kowalski@fws.gov>

Subject: [EXTERNAL] RE: Geothermal facilities & desert pupfish

This email has been received from outside of DOI - Use caution before clicking on links, opening attachments, or responding.

Thank you so much, Vincent!

Please hit me up anytime for any information you may need, Morgan

Morgan King | <u>Jacobs</u> | Biologist | Federal & Environmental Solutions | M: +1.916.335.9141 | <u>morgan.king10@jacobs.com</u>

From: James, Vincent P < <u>vincent_james@fws.gov</u>>

Sent: Monday, May 22, 2023 9:19 AM

To: King, Morgan < Morgan.King10@jacobs.com>

Cc: Sirchia, Felicia < Felicia Sirchia@fws.gov>; Menjivar, Stephanie R

<stephanie menjivar@fws.gov>; Kowalski, Kent M <kent kowalski@fws.gov>

Subject: Fw: [EXTERNAL] Geothermal facilities & desert pupfish

Good Morning Morgan,

Thanks for the call this morning. Just to recap, you are requesting that the USFWS provide any occurrence data that we may have for desert pupfish within the locations of each of these projects (see KMZ). In addition, we discuss potential noise and vibration effects to desert pupfish that may occur within the agricultural drains about 100 feet from the proposed project footprints. Also Morgan, I wanted to provide you with a contact list for each individual project listed below and also listed potential regulatory processes for each project.

Black Rock Geothermal (Felicia Sirchia) - Potential HCP

https://www.energv.ca.gov/powerplant/steam-turbine/black-rock-geothermal-project-brgp

Elmore North Geothermal (Kent Kowalski) - Potential HCP

https://www.energy.ca.gov/powerplant/steam-turbine/elmore-north-geothermal-project-engp

Morton Bay Geothermal (Stephanie Menjivar) - S7 BO with USACE - Federal Nexus https://www.energv.ca.gov/powerplant/steam-turbine/morton-bay-geothermal-project-mbgp

Felicia, Stephanie, and/or Kent,

Would you provide the information mentioned above to Morgan to assist with any ESA regulatory permitting processes?

Thanks All,

Vincent James (he/his/him) (why is this important)
Division Supervisor
Colorado Desert Division
U.S. Fish and Wildlife Service
777 East Tahquitz Canyon Way, Suite 208

Palm Springs, CA 92262 Work Cell: 760-333-4138

Office: 760-322-2070 x 415*

*Please note the best way to reach me is via email

From: King, Morgan < Morgan.King10@jacobs.com >

Sent: Monday, May 22, 2023 7:12 AM

To: James, Vincent P < <u>vincent_james@fws.gov</u>>

Subject: [EXTERNAL] Geothermal facilities & desert pupfish

This email has been received from outside of DOI - Use caution before clicking on links, opening attachments, or responding.

Good morning Vincent,

I apologize for such an urgent request – but are you available for a 15 min (max as long as 30 minute) conversation about desert pupfish? Today or tomorrow would be preferable. If you are available, my phone number is (916) 335-9141 or I would be happy to set up a call.

I am a consulting biologist working for BHE Renewables in permitting phase for three geothermal facilities located southeast Salton Sea: Black Rock, Elmore North, Morton Bay. California Energy Commission is lead CEQA agency. I attached a *.kmz of the sites for your reference.

Thank you so much for your time and consideration, Morgan

Morgan King | <u>Jacobs</u> | Biologist | Federal & Environmental Solutions | M: +1.916.335.9141 | morgan.king10@jacobs.com

NOTICE - This communication may contain confidential and privileged information that is for the sole use of the intended recipient. Any viewing, copying or distribution of, or reliance on this message by unintended recipients is strictly prohibited. If you have received this message in error, please notify us immediately by replying to the message and deleting it from your computer.

NOTICE - This communication may contain confidential and privileged information that is for the sole use of the intended recipient. Any viewing, copying or distribution of, or reliance on this message by unintended recipients is strictly prohibited. If you have received this message in error, please notify us immediately by replying to the message and deleting it from your computer.

NOTICE - This communication may contain confidential and privileged information that is for the sole use of the intended recipient. Any viewing, copying or distribution of, or reliance on this message by unintended recipients is strictly prohibited. If you have received this message in error, please notify us immediately by replying to the message and deleting it from your computer.

From: <u>Keeney, Sharon@Wildlife</u>

To: <u>Davydova-Flores, Maria@Wildlife; King, Morgan; Land, Charles@Wildlife</u>

Cc: <u>Marshall, Tonya@Wildlife</u>

Subject: [EXTERNAL] RE: Salton Sea - Desert pupfish data?

Date: Wednesday, May 31, 2023 5:25:35 PM

image002.png image003.png image004.png

Hello all,

Attachments:

This is to add that it hasn't been possible to survey some drains/shoreline pools because of accessibility issues. Even those drains/pools that I am able to survey, it can be difficult or impossible to survey the entire habitat if accessibility is poor due to abundance of cattails, tamarisk and/or other vegetation. Additionally, I haven't been able to survey some sites because of private property restrictions.

Sharon Keeney
Environmental Scientist/Fishery Biologist
California Department of Fish and Wildlife
78078 Country Club Drive, Suite 109
Bermuda Dunes, CA 92203
(760) 485-1836 (cell)
Sharon.Keeney@wildlife.ca.gov

Please Help Endangered Species at Tax Time https://www.wildlife.ca.gov/Tax-Donation

From: Davydova-Flores, Maria@Wildlife <Maria.Davydova-Flores@Wildlife.ca.gov>

Sent: Tuesday, May 30, 2023 2:26 PM

To: King, Morgan < Morgan.King10@jacobs.com>; Land, Charles@Wildlife

<Charles.Land@wildlife.ca.gov>

Cc: Marshall, Tonya@Wildlife <Tonya.Marshall@Wildlife.ca.gov>; Keeney, Sharon@Wildlife

<Sharon.Keeney@wildlife.ca.gov>

Subject: Re: Salton Sea - Desert pupfish data?

Good afternoon, Morgan,

Thank you for providing those maps earlier, and for the update regarding finding the 2020 kmz. Coincidentally, I also dug up that map last Friday afternoon and was working on comparing our latest survey data against that map before responding to you. Based on updates from our pupfish biologist Sharon Keeney, we just have one update for areas within 500 ft of the project polygons: Morton Bay had a positive DP occurrence as recently as 2022. Otherwise, the data in that 2020 kmz is the same as what we have for the area in question. Please be advised that since there has not been a systematic DP survey of all drains and other water bodies, and there are some drains that have not been surveyed at all, absence of a positive occurrence datum, or of a recent positive occurrence, does not suggest negative occurrence for any water body; even a negative occurrence

datum does not prove absence. Sharon's schedule is very busy at the moment with surveys, so a meeting with her may be difficult schedule for a while. However, I am available to consult with her and the rest of our team, so please reach out to me if you have any additional questions.

Maria Davydova-Flores Senior Environmental Scientist (Specialist) California Department of Fish and Wildlife Inlands Deserts Region, R6 Salton Sea Program (760) 220-7243

From: King, Morgan < Morgan.King10@jacobs.com>

Sent: Tuesday, May 30, 2023 10:25 AM

To: Land, Charles@Wildlife < Charles.Land@wildlife.ca.gov>

Cc: Marshall, Tonya@Wildlife <<u>Tonya.Marshall@Wildlife.ca.gov</u>>; Keeney, Sharon@Wildlife <<u>Sharon.Keeney@wildlife.ca.gov</u>>; Davydova-Flores, Maria@Wildlife <<u>Maria.Davydova-</u>Flores@Wildlife.ca.gov>

Subject: Salton Sea - Desert pupfish data?

WARNING: This message is from an external source. Verify the sender and exercise caution when clicking links or opening attachments.

Good morning,

Please let me know if there is anything else you need to provide the desert pupfish location data. I appreciate your time and consideration!

FYI - On Friday last week, Felicia Sirchia/USFWS provided a *.kmz of the 2020 desert pupfish occupied IID canals/drains. She was glad I was coordinating with your office since you have the most current survey data.

Thank you, Morgan

Morgan King | <u>Jacobs</u> | Biologist | Federal & Environmental Solutions | M: +1.916.335.9141 | <u>morgan.king10@jacobs.com</u>

From: Land, Charles@Wildlife < Charles.Land@wildlife.ca.gov>

Sent: Thursday, May 25, 2023 11:13 AM

To: King, Morgan < Morgan.King10@jacobs.com>

Cc: Marshall, Tonya@Wildlife <<u>Tonya.Marshall@Wildlife.ca.gov</u>>; Keeney, Sharon@Wildlife <<u>Sharon.Keeney@wildlife.ca.gov</u>>; Davydova-Flores, Maria@Wildlife <<u>Maria.Davydova-Flores@Wildlife.ca.gov</u>>

Subject: [EXTERNAL] RE: Sonny Bono Wildlife Refuge

Hi Morgan,

Maria Davydova-Flores, SES Specialist (Regulatory) will help with the maps. She is a cc on this e-mail.

Thanks!

Charley Land
Senior Environmental Scientist, Supervisor
Salton Sea Program
California Department of Fish and Wildlife Region 6
78078 Country Club Drive Suite 109
Bermuda Dunes, CA 92203
(760) 218-0063 Cell

Every Californian should conserve water. Find out how at:



SaveOurWater.com · Drought.CA.gov

From: King, Morgan < Morgan.King10@jacobs.com>

Sent: Thursday, May 25, 2023 7:18 AM

To: Land, Charles@Wildlife < Charles.Land@wildlife.ca.gov>

Cc: Marshall, Tonya@Wildlife < Tonya. Marshall@Wildlife.ca.gov >; Keeney, Sharon@Wildlife

<<u>Sharon.Keeney@wildlife.ca.gov</u>>

Subject: RE: Sonny Bono Wildlife Refuge

WARNING: This message is from an external source. Verify the sender and exercise caution when clicking links or opening attachments.

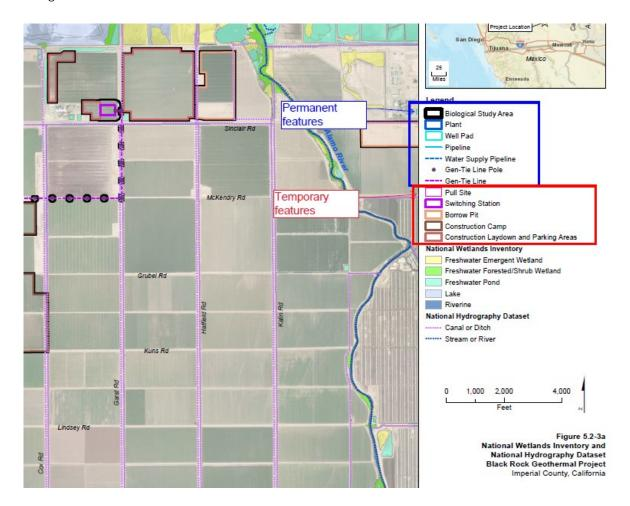
Good morning Charley,

As requested, here are figures of the three BHE Renewables projects:

- 1) Black Rock (south),
- 2) Elmore North (middle), and
- 3) Morton Bay (north)

This background might be helpful? All three projects are being permitted separately (through California Energy Commission). They all share "auxiliary features" like laydown yards, parking lots, borrow pits, etc. These auxiliary features are triple permitted between the three sites. I took a screenshot of the first Black Rock Figure (see below). I circled the permanent features (in blue) and temporary features (in red). But – to make it more confusing – we show that the project areas overlap the IID canals/drains, but the project will not impact any IID canals or drains.

Please let me know if you have any other questions. I'm happy to help,



Morgan King | Jacobs | Biologist | M: +1.916.335.9141

From: Land, Charles@Wildlife < Charles.Land@wildlife.ca.gov>

Sent: Monday, May 22, 2023 3:43 PM

To: King, Morgan < Morgan.King10@jacobs.com>

Cc: Marshall, Tonya@Wildlife < <u>Tonya.Marshall@Wildlife.ca.gov</u>>; Keeney, Sharon@Wildlife

<<u>Sharon.Keeney@wildlife.ca.gov</u>>

Subject: [EXTERNAL] RE: Sonny Bono Wildlife Refuge

Hi Morgan,

These are helpful but we can't see from this information provided so far is what is being "covered/obscured/overlain" by the project overlays. In other words, the aerial imagery under the project outlines. If you can make the overlays transparent but retain the outlines and labelling, that we be most helpful.

Thanks!

Charley Land

Senior Environmental Scientist, Supervisor Salton Sea Program California Department of Fish and Wildlife Region 6 78078 Country Club Drive Suite 109 Bermuda Dunes, CA 92203 (760) 218-0063 Cell

Every Californian should conserve water. Find out how at:



SaveOurWater.com · Drought.CA.gov

From: King, Morgan < Morgan.King10@jacobs.com >

Sent: Monday, May 22, 2023 3:28 PM

To: Land, Charles@Wildlife < Charles.Land@wildlife.ca.gov>

Cc: Marshall, Tonya@Wildlife < Tonya.Marshall@Wildlife.ca.gov >; Keeney, Sharon@Wildlife

<<u>Sharon.Keeney@wildlife.ca.gov</u>>

Subject: RE: Sonny Bono Wildlife Refuge

WARNING: This message is from an external source. Verify the sender and exercise caution when clicking links or opening attachments.

Hello Charley,

The three projects will not impact Imperial Irrigation District's (IID) canals/drains due to the construction or operation. Impacts during construction are not expected to result in vibrational or noise impacts that will impact any IID canals and offsite project features have been located to avoid IID's canals (either supply or drainage canals). Any project feature that crosses an IID canal (pipelines or overhead electrical lines) will occur on an existing roadway that crosses the canal or be constructed to avoid aquatic habitats by locating poles outside of riparian corridors. The implementation of Best Management Practices will eliminate the potential of impacting IID canals during construction. The operation of the power plants will not impact aquatic habitats.

I am attaching three Figures that show canal/drain in proximity to three projects. Although the three projects are being permitted separately, they all share auxiliary features: borrow pit, construction camp, construction laydown and parking areas. You'll see those areas are duplicated in each figure.

On short notice, I cannot provide the APN numbers. Would the shapefiles of the IID canals/drains be useful?

Thank you, Morgan

Morgan King | <u>Jacobs</u> | Biologist | M: +1.916.335.9141

From: Land, Charles@Wildlife < Charles.Land@wildlife.ca.gov>

Sent: Monday, May 22, 2023 3:02 PM

To: King, Morgan < Morgan.King10@jacobs.com>

Cc: Marshall, Tonya@Wildlife < Tonya.Marshall@Wildlife.ca.gov >; Keeney, Sharon@Wildlife

<<u>Sharon.Keeney@wildlife.ca.gov</u>>

Subject: [EXTERNAL] RE: Sonny Bono Wildlife Refuge

Importance: High

Hi Morgan,

I discussed this with our desert pupfish biologist, Sharon Keeney, and before we schedule anything and/or start looking in our records, we need to have more detailed maps. The kmz file you provided is most helpful however, with the project "overlays" on top of the aerial imagery it is hard to identify the specific areas and drains potentially impacted. Please provide, in addition to the kmz file, maps with the drains and roads labelled, the parcel numbers (APNs) of the parcels impacted, and a map with outlines only displayed of the affected areas but with the affected areas labelled. Then we would be able to see the relevant drains and areas that may be impacted. After we get the maps, we will be happy to schedule a call. If you have any questions, please let me know.

Thanks!

Charley Land
Senior Environmental Scientist, Supervisor
Salton Sea Program
California Department of Fish and Wildlife Region 6
78078 Country Club Drive Suite 109
Bermuda Dunes, CA 92203
(760) 218-0063 Cell

Every Californian should conserve water. Find out how at:



SaveOurWater.com · Drought.CA.gov

From: King, Morgan < Morgan.King10@jacobs.com>

Sent: Monday, May 22, 2023 8:48 AM

To: Land, Charles@Wildlife < Charles.Land@wildlife.ca.gov>

Cc: Marshall, Tonya@Wildlife < Tonya.Marshall@Wildlife.ca.gov >; Keeney, Sharon@Wildlife

<Sharon.Keeney@wildlife.ca.gov>

Subject: RE: Sonny Bono Wildlife Refuge

WARNING: This message is from an external source. Verify the sender and exercise caution when clicking links or opening attachments.

I understand – it's a busy time of year. Is there any data you could provide about recent surveys? The

latest CNDDB record for our location is 2012 (followed by 2009, 1991 and 1986). I just spoke with Vincent James as well.

Thank you, Morgan

Morgan King | Jacobs | Biologist | M: +1.916.335.9141

From: Land, Charles@Wildlife < Charles.Land@wildlife.ca.gov>

Sent: Monday, May 22, 2023 8:33 AM

To: King, Morgan < Morgan.King10@jacobs.com>

Cc: Marshall, Tonya@Wildlife < Tonya.Marshall@Wildlife.ca.gov >; Keeney, Sharon@Wildlife

<<u>Sharon.Keeney@wildlife.ca.gov</u>>

Subject: [EXTERNAL] RE: Sonny Bono Wildlife Refuge

Hi Morgan,

I'm sorry but that is a little short notice. I will want to have our desert pupfish biologist available for the discussion and she has been on leave. I will touch base with her and e-mail you tomorrow with some available time/dates. I apologize for any inconvenience.

Thanks!

Charley Land

Senior Environmental Scientist, Supervisor Salton Sea Program California Department of Fish and Wildlife Region 6 78078 Country Club Drive Suite 109 Bermuda Dunes, CA 92203 (760) 218-0063 Cell

Every Californian should conserve water. Find out how at:



SaveOurWater.com · Drought.CA.gov

From: King, Morgan < Morgan.King10@jacobs.com>

Sent: Monday, May 22, 2023 8:21 AM

To: Land, Charles@Wildlife < Charles.Land@wildlife.ca.gov>

Subject: RE: Sonny Bono Wildlife Refuge

WARNING: This message is from an external source. Verify the sender and exercise caution when clicking links or opening attachments.

Good morning Charley,

I am sorry for the urgent request - are you available today or tomorrow for a discussion about desert pupfish? I am consulting biologist for BHE Renewables. I attached the proposed geothermal locations in *.kmz for your reference.

My cell phone is (916)335-9141 or I would be happy to set up a call.

Thank you for your consideration, Morgan

Morgan King | <u>Jacobs</u> | Biologist | Federal & Environmental Solutions | M: +1.916.335.9141 | <u>morgan.king10@jacobs.com</u>

From: Land, Charles@Wildlife < Charles.Land@wildlife.ca.gov>

Sent: Monday, May 22, 2023 8:10 AM

To: Shore, Jonathan <<u>jonathan_shore@fws.gov</u>>; Salamy, Jerry <<u>Jerry.Salamy@jacobs.com</u>> **Cc:** Jon Trujillo (<u>jon.trujillo@calenergy.com</u>) <<u>Jon.Trujillo@calenergy.com</u>>; Madams, Sarah

<<u>Sarah.Madams@jacobs.com</u>>; Xayachack, Lindsey <<u>Lindsey.Xayachack@jacobs.com</u>>; King, Morgan

< Morgan. King 10@jacobs.com >

Subject: RE: [EXTERNAL] Sonny Bono Wildlife Refuge

Thanks Jonathan!

Charley Land
Senior Environmental Scientist, Supervisor
Salton Sea Program
California Department of Fish and Wildlife Region 6
78078 Country Club Drive Suite 109
Bermuda Dunes, CA 92203
(760) 218-0063 Cell

Every Californian should conserve water. Find out how at:



 $\underline{SaveOurWater.com} \cdot \underline{Drought.CA.gov}$

From: Shore, Jonathan < jonathan shore@fws.gov>

Sent: Friday, May 19, 2023 5:55 PM

To: Salamy, Jerry <
Jerry.Salamy@jacobs.com; Land, Charles@Wildlife <
Charles.Land@wildlife.ca.gov

Cc: Jon Trujillo (jon.trujillo@calenergy.com) < Jon.Trujillo@calenergy.com>; Madams, Sarah

<<u>Sarah.Madams@jacobs.com</u>>; Xayachack, Lindsey <<u>Lindsev.Xayachack@jacobs.com</u>>; King, Morgan

< Morgan. King 10@jacobs.com >

Subject: RE: [EXTERNAL] Sonny Bono Wildlife Refuge

WARNING: This message is from an external source. Verify the sender and exercise caution when clicking links or

opening attachments.

Hello Jerry,

You will want to contact Charles (Charley) Land, he is the Salton Sea Program Supervisor for the California Department of Fish and Wildlife. The State has the lead over Desert pupfish matters, and Charley will be able to help you. I have included him on this email.

Kind Regards,

Jonathan Shore, Project Leader
Sonny Bono Salton Sea National Wildlife Refuge
Coachella Valley National Wildlife Refuge
U.S. Fish and Wildlife Service
Department of the Interior, Region 8
906 W. Sinclair Road, Calipatria, CA 92233
Ph# (760) 348-5278, x225

Ph# (760) 348-5278, x225 Cell: (760) 336-1812

National Wildlife Refuges



From: Salamy, Jerry < Jerry.Salamy@jacobs.com>

Sent: Friday, May 19, 2023 10:38 AM

To: Shore, Jonathan < <u>ionathan shore@fws.gov</u>>

Cc: Jon Trujillo (jon.trujillo@calenergy.com) < Jon.Trujillo@calenergy.com>; Madams, Sarah

<<u>Sarah.Madams@jacobs.com</u>>; Xayachack, Lindsey <<u>Lindsey.Xayachack@jacobs.com</u>>; King, Morgan

< Morgan. King 10@jacobs.com >

Subject: [EXTERNAL] Sonny Bono Wildlife Refuge

This email has been received from outside of DOI - Use caution before clicking on links, opening attachments, or responding.

Hi Mr. Shore,

I am under contract with BHE Renewables, working on three geothermal power plants (Black Rock, Elmore North, and Morton Bay) near the refuge (see the image below). We have submitted Applications for Certification (a California Environmental Quality Act-equivalent process) to the California Energy Commission for these project and they have requested survey data for Desert pupfish. Does the refuge

have or perform surveys for Desert pupfish surveys or have survey data that we can share with the California Energy Commission?



Thanks,

Jerry Salamy | Jacobs | Project Manager M:+916.769.8919 | jerry.salamy@jacobs.com 2485 Natomas Park Drive, Suite 600 | Sacramento, CA 95833 | USA Upcoming PTO - May 9th and June 12th to June 20th

NOTICE - This communication may contain confidential and privileged information that is for the sole use of the intended recipient. Any viewing, copying or distribution of, or reliance on this message by unintended recipients is strictly prohibited. If you have received this message in error, please notify us immediately by replying to the message and deleting it from your computer.

NOTICE - This communication may contain confidential and privileged information that is for the sole use of the intended recipient. Any viewing, copying or distribution of, or reliance on this message by unintended recipients is strictly prohibited. If you have received this message in error, please notify us immediately by replying to the message and deleting it from your computer.

NOTICE - This communication may contain confidential and privileged information that is for the sole use of the intended recipient. Any viewing, copying or distribution of, or reliance on this message by unintended recipients is strictly prohibited. If you have received this message in error, please notify us immediately by replying to the message and deleting it from your computer.

NOTICE - This communication may contain confidential and privileged information that is for the sole use of the intended recipient. Any viewing, copying or distribution of, or reliance on this message by unintended recipients is strictly prohibited. If you have received this message in error, please notify us immediately by replying to the message and deleting it from your computer.

NOTICE - This communication may contain confidential and privileged information that is for the sole use of the intended recipient. Any viewing, copying or distribution of, or reliance on this message by unintended recipients is strictly prohibited. If you have received this message in error, please notify us immediately by replying to the message and deleting it from your computer.

NOTICE - This communication may contain confidential and privileged information that is for the sole use of the intended recipient. Any viewing, copying or distribution of, or reliance on this message by unintended recipients is strictly prohibited. If you have received this message in error, please notify us immediately by replying to the message and deleting it from your computer.

From: <u>Banks, Rose@Wildlife</u>

To: <u>King, Morgan</u>; <u>Rodriguez, Magdalena@Wildlife</u>

Subject: [EXTERNAL] RE: BHER - BUOW Technical Memorandum

Date: Friday, June 16, 2023 9:35:34 AM

Hi Morgan,

Thanks for incorporating those revisions. CDFW has no further comments or edits on the proposed plans.

Rose

Rose Banks

California Department of Fish and Wildlife

(760) 218-0022 cell

From: King, Morgan < Morgan. King 10@jacobs.com>

Sent: Friday, June 9, 2023 1:26 PM

To: Rodriguez, Magdalena@Wildlife <Magdalena.Rodriguez@wildlife.ca.gov>; Banks, Rose@Wildlife

<Rose.Banks@wildlife.ca.gov>

Subject: RE: BHER - BUOW Technical Memorandum

WARNING: This message is from an external source. Verify the sender and exercise caution when clicking links or opening attachments.

Hello Magdalena,

I revised the attached technical memorandum based on your comments/questions.

Thank you,

Morgan

Morgan King | <u>Jacobs</u> | Biologist | M: +1.916.335.9141

From: Rodriguez, Magdalena@Wildlife < Magdalena.Rodriguez@wildlife.ca.gov>

Sent: Wednesday, June 7, 2023 4:00 PM

To: King, Morgan < Morgan.King10@jacobs.com >; Banks, Rose@Wildlife

<<u>Rose.Banks@wildlife.ca.gov</u>>

Subject: [EXTERNAL] RE: BHER - BUOW Technical Memorandum

Morgan,

Attached are my comments/questions.

Thank You,

Magdalena

From: King, Morgan < Morgan.King10@jacobs.com >

Sent: Wednesday, June 7, 2023 6:13 AM

To: Rodriguez, Magdalena@Wildlife < <u>Magdalena.Rodriguez@wildlife.ca.gov</u>>; Banks, Rose@Wildlife

<<u>Rose.Banks@wildlife.ca.gov</u>>

Subject: RE: BHER - BUOW Technical Memorandum

WARNING: This message is from an external source. Verify the sender and exercise caution when clicking links or opening attachments.

Thank you Magdalena!

An update to BUOW breeding season survey:

- 1. Biologists are *already* conducting BHER breeding season surveys this week. It's going great and they are documenting lots of young!
- 2. After a three week window we have a second survey scheduled before July 15.
- 3. We have a third survey scheduled before August 31.

Thank you,

Morgan

Morgan King | <u>Jacobs</u> | Biologist | M: +1.916.335.9141

From: Rodriguez, Magdalena@Wildlife < <u>Magdalena.Rodriguez@wildlife.ca.gov</u>>

Sent: Tuesday, June 6, 2023 4:02 PM

To: King, Morgan < Morgan.King10@jacobs.com >; Banks, Rose@Wildlife

< Rose. Banks@wildlife.ca.gov>

Subject: [EXTERNAL] RE: BHER - BUOW Technical Memorandum

Morgan,

Thanks for the reminder. I will get you our comments or edits tomorrow.

Magdalena Rodriguez

From: King, Morgan < Morgan.King10@jacobs.com>

Sent: Tuesday, June 6, 2023 9:59 AM

To: Rodriguez, Magdalena@Wildlife < <u>Magdalena.Rodriguez@wildlife.ca.gov</u>>; Banks, Rose@Wildlife

<<u>Rose.Banks@wildlife.ca.gov</u>>

Subject: BHER - BUOW Technical Memorandum

WARNING: This message is from an external source. Verify the sender and exercise caution when clicking links or opening attachments.

Hello Magdalena,

I apologize for being a bother, but have you had a chance to review the attached burrowing owl information?

Thank you, Morgan

Morgan King | Jacobs | Biologist | M: +1.916.335.9141

From: King, Morgan

Sent: Friday, June 2, 2023 9:49 AM

To: Xayachack, Lindsey <<u>Lindsey.Xayachack@jacobs.com</u>>; Rodriguez, Magdalena@Wildlife <<u>Magdalena.Rodriguez@wildlife.ca.gov</u>>; Banks, Rose@Wildlife <<u>Rose.Banks@wildlife.ca.gov</u>> **Cc:** Salamy, Jerry <<u>ierry.salamy@jacobs.com</u>>; Payne, Christy <<u>Christy.Payne@jacobs.com</u>>

Subject: BHER - BUOW Technical Memorandum

Hello Magdalena,

Per your request, here is a short technical memorandum describing the burrowing owl methods and results of the 2022 surveys and the proposed methodology for 2023-2024 breeding season surveys. This memo includes figures of the three sites as well as resumes of the primary biologists who conducted the surveys.

Thank you for your consideration, Morgan

Morgan King | <u>Jacobs</u> | Biologist | Federal & Environmental Solutions | M: +1.916.335.9141 | <u>morgan.king10@jacobs.com</u>

-----Original Appointment-----

From: Xayachack, Lindsey < <u>Lindsey.Xayachack@jacobs.com</u>>

Sent: Friday, May 26, 2023 10:55 AM

To: Xayachack, Lindsey; Rodriguez, Magdalena@Wildlife; Banks, Rose@Wildlife

Cc: King, Morgan; Salamy, Jerry; Payne, Christy; Santolo, Gary

Subject: BUOW Discussion

When: Thursday, June 1, 2023 9:30 AM-10:00 AM (UTC-08:00) Pacific Time (US & Canada).

Where: Microsoft Teams Meeting

Hi All,

Updated this time to accommodate schedule conflicts – as mentioned below, an agenda will be provided prior to this meeting.

Best,

Lindsey Xayachack | <u>Jacobs</u> | Scientist

M:+ 530.262.9732| lindsey.xayachack@jacobs.com

2525 Airpark Drive | Redding, CA 96001 | USA

Microsoft Teams meeting

Join on your computer, mobile app or room device Click here to join the meeting

Meeting ID: 224 519 942 955

Passcode: xUgivB

Download Teams | Join on the web

Join with a video conferencing device

493366865@t.plcm.vc

Video Conference ID: 111 080 524 8

Alternate VTC instructions

<u>Learn More</u> | <u>Meeting options</u>

From: Xayachack, Lindsey

Sent: Friday, May 26, 2023 10:48 AM

To: Rodriguez, Magdalena@Wildlife < <u>Magdalena.Rodriguez@wildlife.ca.gov</u>>; Banks, Rose@Wildlife < <u>Rose.Banks@wildlife.ca.gov</u>>

Cc: King, Morgan < Morgan.King10@jacobs.com; Salamy, Jerry < jerry.salamy@jacobs.com; Payne,

Christy < christy < christy < christy < christy.Payne@jacobs.com>; Santolo, Gary < gary.santolo@jacobs.com>

Subject: RE: BUOW Discussion

Hi Magdalena,

Thank you for the prompt response!

We'll send out a MS Teams invite for Thursday, June 1st @ 12:00pm-1:00pm, and will provide an agenda prior to the call.

Best,

Lindsey Xayachack | Jacobs | Scientist
M:+ 530.262.9732 | lindsey.xayachack@jacobs.com
2525 Airpark Drive | Redding, CA 96001 | USA

From: Rodriguez, Magdalena@Wildlife < Magdalena.Rodriguez@wildlife.ca.gov >

Sent: Friday, May 26, 2023 10:44 AM

To: Xayachack, Lindsey <<u>Lindsey.Xayachack@jacobs.com</u>>; Banks, Rose@Wildlife <<u>Rose.Banks@wildlife.ca.gov</u>>

Cc: King, Morgan < Morgan.King10@jacobs.com; Salamy, Jerry < Jerry.Salamy@jacobs.com; Payne,

Christy < Christy < Christy < Christy.Payne@jacobs.com>; Santolo, Gary < Gary.Santolo@jacobs.com>

Subject: [EXTERNAL] RE: BUOW Discussion

We are available from 9:30-10:00 or 12-1pm. Can you send an agenda or questions that you would like to discuss?

Thanks,

Magdalena

From: Xayachack, Lindsey < <u>Lindsey.Xayachack@jacobs.com</u>>

Sent: Friday, May 26, 2023 8:25 AM

To: Rodriguez, Magdalena@Wildlife < <u>Magdalena.Rodriguez@wildlife.ca.gov</u>>; Banks, Rose@Wildlife < <u>Rose.Banks@wildlife.ca.gov</u>>

Cc: King, Morgan < Morgan.King10@jacobs.com>; Salamy, Jerry < Jerry.Salamy@jacobs.com>; Payne,

Christy < christy < christy < christy < christy.Payne@jacobs.com>; Santolo, Gary < gary.Santolo@jacobs.com>

Subject: BUOW Discussion

Some people who received this message don't often get email from lindsey.xayachack@jacobs.com. Learn why this is important

WARNING: This message is from an external source. Verify the sender and exercise caution when clicking links or opening attachments.

Hello,

Are both of you able to join a 30-minute call regarding burrowing owls on Thursday, June 1st within the timeframes listed below?

- 9:30am-11:30am
- 12:00am-1:00pm

Lindsey Xayachack | Jacobs | Scientist M:+ 530.262.9732 | lindsey.xayachack@jacobs.com 2525 Airpark Drive | Redding, CA 96001 | USA

NOTICE - This communication may contain confidential and privileged information that is for the sole use of the intended recipient. Any viewing, copying or distribution of, or reliance on this message by unintended recipients is strictly prohibited. If you have received this message in error, please notify us immediately by replying to the message and deleting it from your computer.

NOTICE - This communication may contain confidential and privileged information that is for the sole use of the intended recipient. Any viewing, copying or distribution of, or reliance on this message by unintended recipients is strictly prohibited. If you have received this message in error, please notify us immediately by replying to the message and deleting it from your computer.

NOTICE - This communication may contain confidential and privileged information that is for the sole use of the intended recipient. Any viewing, copying or distribution of, or reliance on this message by unintended recipients is strictly prohibited. If you have received this message in error, please notify us immediately by replying to the message and deleting it from your computer.

NOTICE - This communication may contain confidential and privileged information that is for the sole use of the intended recipient. Any viewing, copying or distribution of, or reliance on this message by unintended recipients is strictly prohibited. If you have received this message in error, please notify us immediately by replying to the message and deleting it from your computer.

Appendix DA 5.2-3b Staff Report on Burrowing Owl Mitigation

Staff Report on Burrowing Owl Mitigation

State of California

Natural Resources Agency

Department of Fish and Game

March 7, 2012¹

¹ This document replaces the Department of Fish and Game 1995 Staff Report On Burrowing Owl Mitigation.

TABLE OF CONTENTS

INTRODUCTION AND PURPOSE	1
DEPARTMENT ROLE AND LEGAL AUTHORITIES	2
GUIDING PRINCIPLES FOR CONSERVATION	3
CONSERVATION GOALS FOR THE BURROWING OWL IN CALIFORNIA	4
ACTIVITIES WITH THE POTENTIAL TO TAKE OR IMPACT BURROWING OWLS	4
PROJECT IMPACT EVALUATIONS	5
MITIGATION METHODS	8
ACKNOWLEDGEMENTS	15
REFERENCES	15
Appendix A. Burrowing Owl Natural History and Threats	20
Appendix B. Definitions	24
Appendix C. Habitat Assessment and Reporting Details	26
Appendix D. Breeding and Non-breeding Season Survey and Reports	28
Appendix E. Draft Example Components for Burrowing Owl Artificial Burrow and Exclusion Plans	31
Appendix F. Mitigation Management Plan and Vegetation Management Goals	33

INTRODUCTION AND PURPOSE

Maintaining California's rich biological diversity is dependent on the conservation of species and their habitats. The California Department of Fish and Game (Department) has designated certain species as "species of special concern" when their population viability and survival is adversely affected by risk factors such as precipitous declines or other vulnerability factors (Shuford and Gardali 2008). Preliminary analyses of regional patterns for breeding populations of burrowing owls (*Athene cunicularia*) have detected declines both locally in their central and southern coastal breeding areas, and statewide where the species has experienced modest breeding range retraction (Gervais et al. 2008). In California, threat factors affecting burrowing owl populations include habitat loss, degradation and modification, and eradication of ground squirrels resulting in a loss of suitable burrows required by burrowing owls for nesting, protection from predators, and shelter (See Appendix A).

The Department recognized the need for a comprehensive conservation and mitigation strategy for burrowing owls, and in 1995 directed staff to prepare a report describing mitigation and survey recommendations. This report, "1995 Staff Report on Burrowing Owl Mitigation," (Staff Report) (CDFG 1995), contained Department-recommended burrowing owl and burrow survey techniques and mitigation measures intended to offset the loss of habitat and slow or reverse further decline of this species. Notwithstanding these measures, over the past 15+ years, burrowing owls have continued to decline in portions of their range (DeSante et al. 2007, Wilkerson and Siegel, 2010). The Department has determined that reversing declining population and range trends for burrowing owls will require implementation of more effective conservation actions, and evaluating the efficacy of the Department's existing recommended avoidance, minimization and mitigation approaches for burrowing owls.

The Department has identified three main actions that together will facilitate a more viable, coordinated, and concerted approach to conservation and mitigation for burrowing owls in California. These include:

- Incorporating burrowing owl comprehensive conservation strategies into landscape-based planning efforts such as Natural Community Conservation Plans (NCCPs) and multi-species Habitat Conservation Plans (HCPs) that specifically address burrowing owls.
- 2. Developing and implementing a statewide conservation strategy (Burkett and Johnson, 2007) and local or regional conservation strategies for burrowing owls, including the development and implementation of a statewide burrowing owl survey and monitoring plan.
- 3. Developing more rigorous burrowing owl survey methods, working to improve the adequacy of impacts assessments; developing clear and effective avoidance and minimization measures; and developing mitigation measures to ensure impacts to the species are effectively addressed at the project, local, and/or regional level (the focus of this document).

This Report sets forth the Department's recommendations for implementing the third approach identified above by revising the 1995 Staff Report, drawing from the most relevant and current knowledge and expertise, and incorporating the best scientific information

available pertaining to the species. It is designed to provide a compilation of the best available science for Department staff, biologists, planners, land managers, California Environmental Quality Act (CEQA) lead agencies, and the public to consider when assessing impacts of projects or other activities on burrowing owls.

This revised Staff Report takes into account the California Burrowing Owl Consortium's Survey Protocol and Mitigation Guidelines (CBOC 1993, 1997) and supersedes the survey, avoidance, minimization and mitigation recommendations in the 1995 Staff Report. Based on experiences gained from implementing the 1995 Staff Report, the Department believes revising that report is warranted. This document also includes general conservation goals and principles for developing mitigation measures for burrowing owls.

DEPARTMENT ROLE AND LEGAL AUTHORITIES

The mission of the Department is to manage California's diverse fish, wildlife and plant resources, and the habitats upon which they depend, for their ecological values and for their use and enjoyment by the public. The Department has jurisdiction over the conservation, protection, and management of fish, wildlife, native plants, and habitats necessary to maintain biologically sustainable populations of those species (Fish and Game Code (FGC) §1802). The Department, as trustee agency pursuant to CEQA (See CEQA Guidelines, §15386), has jurisdiction by law over natural resources, including fish and wildlife, affected by a project, as that term is defined in Section 21065 of the Public Resources Code. The Department exercises this authority by reviewing and commenting on environmental documents and making recommendations to avoid, minimize, and mitigate potential negative impacts to those resources held in trust for the people of California.

Field surveys designed to detect the presence of a particular species, habitat element, or natural community are one of the tools that can assist biologists in determining whether a species or habitat may be significantly impacted by land use changes or disturbance. The Department reviews field survey data as well as site-specific and regional information to evaluate whether a project's impacts may be significant. This document compiles the best available science for conducting habitat assessments and surveys, and includes considerations for developing measures to avoid impacts or mitigate unavoidable impacts.

CEQA

CEQA requires public agencies in California to analyze and disclose potential environmental impacts associated with a project that the agency will carry out, fund, or approve. Any potentially significant impact must be mitigated to the extent feasible. Project-specific CEQA mitigation is important for burrowing owls because most populations exist on privately owned parcels that, when proposed for development or other types of modification, may be subject to the environmental review requirements of CEQA.

Take

Take of individual burrowing owls and their nests is defined by FGC section 86, and prohibited by sections 3503, 3503.5 and 3513. Take is defined in FGC Section 86 as "hunt, pursue, catch, capture or kill, or attempt to hunt, pursue, catch, capture or kill."

Migratory Bird Treaty Act

The Migratory Bird Treaty Act (MBTA) implements various treaties and conventions between the United States and Canada, Japan, Mexico, and Russia for the protection of migratory birds, including the burrowing owl (50 C.F.R. § 10). The MBTA protects migratory bird nests from possession, sale, purchase, barter, transport, import and export, and collection. The other prohibitions of the MBTA - capture, pursue, hunt, and kill - are inapplicable to nests. The regulatory definition of take, as defined in Title 50 C.F.R. part 10.12, means to pursue, hunt, shoot, wound, kill, trap, capture, or collect, or attempt to hunt, shoot, wound, kill, trap, capture, or collect. Only the verb "collect" applies to nests. It is illegal to collect, possess, and by any means transfer possession of any migratory bird nest. The MBTA prohibits the destruction of a nest when it contains birds or eggs, and no possession shall occur during the destruction (see Fish and Wildlife Service, Migratory Bird Permit Memorandum, April 15, 2003). Certain exceptions to this prohibition are included in 50 C.F.R. section 21. Pursuant to Fish & Game Code section 3513, the Department enforces the Migratory Bird Treaty Act consistent with rules and regulations adopted by the Secretary of the Interior under provisions of the Migratory Treaty Act.

Regional Conservation Plans

Regional multiple species conservation plans offer long-term assurances for conservation of covered species at a landscape scale, in exchange for biologically appropriate levels of incidental take and/or habitat loss as defined in the approved plan. California's NCCP Act (FGC §2800 et seq.) governs such plans at the state level, and was designed to conserve species, natural communities, ecosystems, and ecological processes across a jurisdiction or a collection of jurisdictions. Complementary federal HCPs are governed by the Endangered Species Act (7 U.S.C. § 136, 16 U.S.C.§ 1531 et seq.) (ESA). Regional conservation plans (and certain other landscape-level conservation and management plans), may provide conservation for unlisted as well as listed species. Because the geographic scope of NCCPs and HCPs may span many hundreds of thousands of acres, these planning tools have the potential to play a significant role in conservation of burrowing owls, and grasslands and other habitats.

Fish and Game Commission Policies

There are a number of Fish and Game Commission policies (see FGC §2008) that can be applied to burrowing owl conservation. These include policies on: Raptors, Cooperation, Endangered and Threatened Species, Land Use Planning, Management and Utilization of Fish and Wildlife on Federal Lands, Management and Utilization of Fish and Wildlife on Private Lands, and Research.

GUIDING PRINCIPLES FOR CONSERVATION

Unless otherwise provided in a statewide, local, or regional conservation strategy, surveying and evaluating impacts to burrowing owls, as well as developing and implementing avoidance, minimization, and mitigation and conservation measures incorporate the following principles. These principles are a summary of Department staff expert opinion and were used to guide the preparation of this document.

- 1. Use the Precautionary Principle (Noss et al.1997), by which the alternative of increased conservation is deliberately chosen in order to buffer against incomplete knowledge of burrowing owl ecology and uncertainty about the consequences to burrowing owls of potential impacts, including those that are cumulative.
- 2. Employ basic conservation biology tenets and population-level approaches when determining what constitutes appropriate avoidance, minimization, and mitigation for impacts. Include mitigation effectiveness monitoring and reporting, and use an adaptive management loop to modify measures based on results.
- 3. Protect and conserve owls in wild, semi-natural, and agricultural habitats (conserve is defined at FGC §1802).
- 4. Protect and conserve natural nest burrows (or burrow surrogates) previously used by burrowing owls and sufficient foraging habitat and protect auxiliary "satellite" burrows that contribute to burrowing owl survivorship and natural behavior of owls.

CONSERVATION GOALS FOR THE BURROWING OWL IN CALIFORNIA

It is Department staff expert opinion that the following goals guide and contribute to the short and long-term conservation of burrowing owls in California:

- 1. Maintain size and distribution of extant burrowing owl populations (allowing for natural population fluctuations).
- 2. Increase geographic distribution of burrowing owls into formerly occupied historical range where burrowing owl habitat still exists, or where it can be created or enhanced, and where the reason for its local disappearance is no longer of concern.
- 3. Increase size of existing populations where possible and appropriate (for example, considering basic ecological principles such as carrying capacity, predator-prey relationships, and inter-specific relationships with other species at risk).
- 4. Protect and restore self-sustaining ecosystems or natural communities which can support burrowing owls at a landscape scale, and which will require minimal long-term management.
- 5. Minimize or prevent unnatural causes of burrowing owl population declines (e.g., nest burrow destruction, chemical control of rodent hosts and prey).
- Augment/restore natural dynamics of burrowing owl populations including movement and genetic exchange among populations, such that the species does not require future listing and protection under the California Endangered Species Act (CESA) and/or the federal Endangered Species Act (ESA).
- 7. Engage stakeholders, including ranchers; farmers; military; tribes; local, state, and federal agencies; non-governmental organizations; and scientific research and education communities involved in burrowing owl protection and habitat management.

ACTIVITIES WITH THE POTENTIAL TO TAKE OR IMPACT BURROWING OWLS

The following activities are examples of activities that have the potential to take burrowing owls, their nests or eggs, or destroy or degrade burrowing owl habitat: grading, disking, cultivation, earthmoving, burrow blockage, heavy equipment compacting and crushing burrow tunnels, levee maintenance, flooding, burning and mowing (if burrows are impacted), and operating wind turbine collisions (collectively hereafter referred to as "projects" or "activities"

whether carried out pursuant to CEQA or not). In addition, the following activities may have impacts to burrowing owl populations: eradication of host burrowers; changes in vegetation management (i.e. grazing); use of pesticides and rodenticides; destruction, conversion or degradation of nesting, foraging, over-wintering or other habitats; destruction of natural burrows and burrow surrogates; and disturbance which may result in harassment of owls at occupied burrows.

PROJECT IMPACT EVALUATIONS

The following three progressive steps are effective in evaluating whether projects will result in impacts to burrowing owls. The information gained from these steps will inform any subsequent avoidance, minimization and mitigation measures. The steps for project impact evaluations are: 1) habitat assessment, 2) surveys, and 3) impact assessment. Habitat assessments are conducted to evaluate the likelihood that a site supports burrowing owl. Burrowing owl surveys provide information needed to determine the potential effects of proposed projects and activities on burrowing owls, and to avoid take in accordance with FGC sections 86, 3503, and 3503.5. Impact assessments evaluate the extent to which burrowing owls and their habitat may be impacted, directly or indirectly, on and within a reasonable distance of a proposed CEQA project activity or non-CEQA project. These three site evaluation steps are discussed in detail below.

Biologist Qualifications

The current scientific literature indicates that only individuals meeting the following minimum qualifications should perform burrowing owl habitat assessments, surveys, and impact assessments:

- 1. Familiarity with the species and its local ecology;
- 2. Experience conducting habitat assessments and non-breeding and breeding season surveys, or experience with these surveys conducted under the direction of an experienced surveyor;
- 3. Familiarity with the appropriate state and federal statutes related to burrowing owls, scientific research, and conservation;
- 4. Experience with analyzing impacts of development on burrowing owls and their habitat.

Habitat Assessment Data Collection and Reporting

A habitat assessment is the first step in the evaluation process and will assist investigators in determining whether or not occupancy surveys are needed. Refer to Appendix B for a definition of burrowing owl habitat. Compile the detailed information described in Appendix C when conducting project scoping, conducting a habitat assessment site visit and preparing a habitat assessment report.

Surveys

Burrowing owl surveys are the second step of the evaluation process and the best available scientific literature recommends that they be conducted whenever burrowing owl habitat or sign (see Appendix B) is encountered on or adjacent to (within 150 meters) a project site

(Thomsen 1971, Martin 1973). Occupancy of burrowing owl habitat is confirmed at a site when at least one burrowing owl, or its sign at or near a burrow entrance, is observed within the last three years (Rich 1984). Burrowing owls are more detectable during the breeding season with detection probabilities being highest during the nestling stage (Conway et al. 2008). In California, the burrowing owl breeding season extends from 1 February to 31 August (Haug et al. 1993, Thompsen 1971) with some variances by geographic location and climatic conditions. Several researchers suggest three or more survey visits during daylight hours (Haug and Diduik 1993, CBOC 1997, Conway and Simon 2003) and recommend each visit occur at least three weeks apart during the peak of the breeding season, commonly accepted in California as between 15 April and 15 July (CBOC 1997). Conway and Simon (2003) and Conway et al. (2008) recommended conducting surveys during the day when most burrowing owls in a local area are in the laying and incubation period (so as not to miss early breeding attempts), during the nesting period, and in the late nestling period when most owls are spending time above ground.

Non-breeding season (1 September to 31 January) surveys may provide information on burrowing owl occupancy, but do not substitute for breeding season surveys because results are typically inconclusive. Burrowing owls are more difficult to detect during the non-breeding season and their seasonal residency status is difficult to ascertain. Burrowing owls detected during non-breeding season surveys may be year-round residents, young from the previous breeding season, pre-breeding territorial adults, winter residents, dispersing juveniles, migrants, transients or new colonizers. In addition, the numbers of owls and their pattern of distribution may differ during winter and breeding seasons. However, on rare occasions, non-breeding season surveys may be warranted (i.e., if the site is believed to be a wintering site only based on negative breeding season results). Refer to Appendix D for information on breeding season and non-breeding season survey methodologies.

Survey Reports

Adequate information about burrowing owls present in and adjacent to an area that will be disturbed by a project or activity will enable the Department, reviewing agencies and the public to effectively assess potential impacts and will guide the development of avoidance, minimization, and mitigation measures. The survey report includes but is not limited to a description of the proposed project or proposed activity, including the proposed project start and end dates, as well as a description of disturbances or other activities occurring on-site or nearby. Refer to Appendix D for details included in a survey report.

Impact Assessment

The third step in the evaluation process is the impact assessment. When surveys confirm occupied burrowing owl habitat in or adjoining the project area, there are a number of ways to assess a project's potential significant impacts to burrowing owls and their habitat. Richardson and Miller (1997) recommended monitoring raptor behavior prior to developing management recommendations and buffers to determine the extent to which individuals have been sensitized to human disturbance. Monitoring results will also provide detail necessary for developing site-specific measures. Postovit and Postovit (1987) recommended an analytical approach to mitigation planning: define the problem (impact), set goals (to guide mitigation development), evaluate and select mitigation methods, and monitor the results.

Define the problem. The impact assessment evaluates all factors that could affect burrowing owls. Postovit and Postovit (1987) recommend evaluating the following in assessing impacts to raptors and planning mitigation: type and extent of disturbance, duration and timing of disturbance, visibility of disturbance, sensitivity and ability to habituate, and influence of environmental factors. They suggest identifying and addressing all potential direct and indirect impacts to burrowing owls, regardless of whether or not the impacts will occur during the breeding season. Several examples are given for each impact category below; however, examples are not intended to be used exclusively.

Type and extent of the disturbance. The impact assessment describes the nature (source) and extent (scale) of potential project impacts on occupied, satellite and unoccupied burrows including acreage to be lost (temporary or permanent), fragmentation/edge being created, increased distance to other nesting and foraging habitat, and habitat degradation. Discuss any project activities that impact either breeding and/or non-breeding habitat which could affect owl home range size and spatial configuration, negatively affect onsite and offsite burrowing owl presence, increase energetic costs, lower reproductive success, increase vulnerability to predation, and/or decrease the chance of procuring a mate.

Duration and timing of the impact. The impact assessment describes the amount of time the burrowing owl habitat will be unavailable to burrowing owls (temporary or permanent) on the site and the effect of that loss on essential behaviors or life history requirements of burrowing owls, the overlap of project activities with breeding and/or non-breeding seasons (timing of nesting and/or non-breeding activities may vary with latitude and climatic conditions, which should be considered with the timeline of the project or activity), and any variance of the project activities in intensity, scale and proximity relative to burrowing owl occurrences.

Visibility and sensitivity. Some individual burrowing owls or pairs are more sensitive than others to specific stimuli and may habituate to ongoing visual or audible disturbance. Site-specific monitoring may provide clues to the burrowing owl's sensitivities. This type of assessment addresses the sensitivity of burrowing owls within their nesting area to humans on foot, and vehicular traffic. Other variables are whether the site is primarily in a rural versus urban setting, and whether any prior disturbance (e.g., human development or recreation) is known at the site.

Environmental factors. The impact assessment discusses any environmental factors that could be influenced or changed by the proposed activities including nest site availability, predators, prey availability, burrowing mammal presence and abundance, and threats from other extrinsic factors such as human disturbance, urban interface, feral animals, invasive species, disease or pesticides.

Significance of impacts. The impact assessment evaluates the potential loss of nesting burrows, satellite burrows, foraging habitat, dispersal and migration habitat, wintering habitat, and habitat linkages, including habitat supporting prey and host burrowers and other essential habitat attributes. This assessment determines if impacts to the species will result in significant impacts to the species locally, regionally and range-wide per CEQA Guidelines §15382 and Appendix G. The significance of the impact to habitat depends on the extent of habitat disturbed and length of time the habitat is unavailable (for example: minor – several days, medium – several weeks to months, high - breeding season affecting juvenile survival,

or over winter affecting adult survival).

Cumulative effects. The cumulative effects assessment evaluates two consequences: 1) the project's proportional share of reasonably foreseeable impacts on burrowing owls and habitat caused by the project or in combination with other projects and local influences having impacts on burrowing owls and habitat, and 2) the effects on the regional owl population resulting from the project's impacts to burrowing owls and habitat.

Mitigation goals. Establishing goals will assist in planning mitigation and selecting measures that function at a desired level. Goals also provide a standard by which to measure mitigation success. Unless specifically provided for through other FGC Sections or through specific regulations, take, possession or destruction of individual burrowing owls, their nests and eggs is prohibited under FGC sections 3503, 3503.5 and 3513. Therefore, a required goal for all project activities is to avoid take of burrowing owls. Under CEQA, goals would consist of measures that would avoid, minimize and mitigate impacts to a less than significant level. For individual projects, mitigation must be roughly proportional to the level of impacts, including cumulative impacts, in accordance with the provisions of CEQA (CEQA Guidelines, §§ 15126.4(a)(4)(B), 15064, 15065, and 16355). In order for mitigation measures to be effective, they must be specific, enforceable, and feasible actions that will improve environmental conditions. As set forth in more detail in Appendix A, the current scientific literature supports the conclusion that mitigation for permanent habitat loss necessitates replacement with an equivalent or greater habitat area for breeding, foraging, wintering, dispersal, presence of burrows, burrow surrogates, presence of fossorial mammal dens, well drained soils, and abundant and available prey within close proximity to the burrow.

MITIGATION METHODS

The current scientific literature indicates that any site-specific avoidance or mitigation measures developed should incorporate the best practices presented below or other practices confirmed by experts and the Department. The Department is available to assist in the development of site-specific avoidance and mitigation measures.

Avoiding. A primary goal is to design and implement projects to seasonally and spatially avoid negative impacts and disturbances that could result in take of burrowing owls, nests, or eggs. Other avoidance measures may include but not be limited to:

- Avoid disturbing occupied burrows during the nesting period, from 1 February through 31 August.
- Avoid impacting burrows occupied during the non-breeding season by migratory or non-migratory resident burrowing owls.
- Avoid direct destruction of burrows through chaining (dragging a heavy chain over an area to remove shrubs), disking, cultivation, and urban, industrial, or agricultural development.
- Develop and implement a worker awareness program to increase the on-site worker's recognition of and commitment to burrowing owl protection.
- Place visible markers near burrows to ensure that farm equipment and other machinery does not collapse burrows.
- Do not fumigate, use treated bait or other means of poisoning nuisance animals in areas where burrowing owls are known or suspected to occur (e.g., sites observed with nesting

- owls, designated use areas).
- Restrict the use of treated grain to poison mammals to the months of January and February.

Take avoidance (pre-construction) surveys. Take avoidance surveys are intended to detect the presence of burrowing owls on a project site at a fixed period in time and inform necessary take avoidance actions. Take avoidance surveys may detect changes in owl presence such as colonizing owls that have recently moved onto the site, migrating owls, resident burrowing owls changing burrow use, or young of the year that are still present and have not dispersed. Refer to Appendix D for take avoidance survey methodology.

Site surveillance. Burrowing owls may attempt to colonize or re-colonize an area that will be impacted; thus, the current scientific literature indicates a need for ongoing surveillance at the project site during project activities is recommended. The surveillance frequency/effort should be sufficient to detect burrowing owls if they return. Subsequent to their new occupancy or return to the site, take avoidance measures should assure with a high degree of certainty that take of owls will not occur.

Minimizing. If burrowing owls and their habitat can be protected in place on or adjacent to a project site, the use of buffer zones, visual screens or other measures while project activities are occurring can minimize disturbance impacts. Conduct site-specific monitoring to inform development of buffers (see Visibility and sensitivity above). The following general guidelines for implementing buffers should be adjusted to address site-specific conditions using the impact assessment approach described above. The CEQA lead agency and/or project proponent is encouraged to consult with the Department and other burrowing owl experts for assistance in developing site-specific buffer zones and visual screens.

Buffers. Holroyd et al. (2001) identified a need to standardize management and disturbance mitigation guidelines. For instance, guidelines for mitigating impacts by petroleum industries on burrowing owls and other prairie species (Scobie and Faminow, 2000) may be used as a template for future mitigation guidelines (Holroyd et al. 2001). Scobie and Faminow (2000) developed guidelines for activities around occupied burrowing owl nests recommending buffers around low, medium, and high disturbance activities, respectively (see below).

Recommended restricted activity dates and setback distances by level of disturbance for burrowing owls (Scobie and Faminow 2000).

Location	Time of Year	Level of Disturbance						
	Time of Teal	Low	Med	High				
Nesting sites	April 1-Aug 15	200 m*	500 m	500 m				
Nesting sites	Aug 16-Oct 15	200 m	200 m	500 m				
Nesting sites	Oct 16-Mar 31	50 m	100 m	500 m				

^{*} meters (m)

Based on existing vegetation, human development, and land uses in an area, resource managers may decide to allow human development or resource extraction closer to these area/sites than recommended above. However, if it is decided to allow activities closer than

the setback distances recommended, a broad-scale, long-term, scientifically-rigorous monitoring program ensures that burrowing owls are not detrimentally affected by alternative approaches.

Other minimization measures include eliminating actions that reduce burrowing owl forage and burrowing surrogates (e.g. ground squirrel), or introduce/facilitate burrowing owl predators. Actions that could influence these factors include reducing livestock grazing rates and/or changing the timing or duration of grazing or vegetation management that could result in less suitable habitat.

Burrow exclusion and closure. Burrow exclusion is a technique of installing one-way doors in burrow openings during the non-breeding season to temporarily exclude burrowing owls, or permanently exclude burrowing owls and close burrows after verifying burrows are empty by site monitoring and scoping. Exclusion in and of itself is not a take avoidance, minimization or mitigation method. Eviction of burrowing owls is a potentially significant impact under CEQA.

The long-term demographic consequences of these techniques have not been thoroughly evaluated, and the fate of evicted or excluded burrowing owls has not been systematically studied. Because burrowing owls are dependent on burrows at all times of the year for survival and/or reproduction, evicting them from nesting, roosting, and satellite burrows may lead to indirect impacts or take. Temporary or permanent closure of burrows may result in significant loss of burrows and habitat for reproduction and other life history requirements. Depending on the proximity and availability of alternate habitat, loss of access to burrows will likely result in varying levels of increased stress on burrowing owls and could depress reproduction, increase predation, increase energetic costs, and introduce risks posed by having to find and compete for available burrows. Therefore, exclusion and burrow closure are not recommended where they can be avoided. The current scientific literature indicates consideration of all possible avoidance and minimization measures before temporary or permanent exclusion and closure of burrows is implemented, in order to avoid take.

The results of a study by Trulio (1995) in California showed that burrowing owls passively displaced from their burrows were quickly attracted to adjacent artificial burrows at five of six passive relocation sites. The successful sites were all within 75 meters (m) of the destroyed burrow, a distance generally within a pair's territory. This researcher discouraged using passive relocation to artificial burrows as a mitigation measure for lost burrows without protection of adjacent foraging habitat. The study results indicated artificial burrows were used by evicted burrowing owls when they were approximately 50-100 m from the natural burrow (Thomsen 1971, Haug and Oliphant 1990). Locating artificial or natural burrows more than 100 m from the eviction burrow may greatly reduce the chances that new burrows will be used. Ideally, exclusion and burrow closure is employed only where there are adjacent natural burrows and non-impacted, sufficient habitat for burrowing owls to occupy with permanent protection mechanisms in place. Any new burrowing owl colonizing the project site after the CEQA document has been adopted may constitute changed circumstances that should be addressed in a re-circulated CEQA document.

The current scientific literature indicates that burrow exclusion should only be conducted by qualified biologists (meeting the Biologist's Qualifications above) during the non-breeding

season, before breeding behavior is exhibited and after the burrow is confirmed empty by site surveillance and/or scoping. The literature also indicates that when temporary or permanent burrow exclusion and/or burrow closure is implemented, burrowing owls should not be excluded from burrows unless or until:

- A Burrowing Owl Exclusion Plan (see Appendix E) is developed and approved by the applicable local DFG office;
- Permanent loss of occupied burrow(s) and habitat is mitigated in accordance with the Mitigating Impacts sections below. Temporary exclusion is mitigated in accordance with the item #1 under Mitigating Impacts below.
- Site monitoring is conducted prior to, during, and after exclusion of burrowing owls from their burrows sufficient to ensure take is avoided. Conduct daily monitoring for one week to confirm young of the year have fledged if the exclusion will occur immediately after the end of the breeding season.
- Excluded burrowing owls are documented using artificial or natural burrows on an adjoining mitigation site (if able to confirm by band re-sight).

Translocation (Active relocation offsite >100 meters). At this time, there is little published information regarding the efficacy of translocating burrowing owls, and additional research is needed to determine subsequent survival and breeding success (Klute et al. 2003, Holroyd et al. 2001). Study results for translocation in Florida implied that hatching success may be decreased for populations of burrowing owls that undergo translocation (Nixon 2006). At this time, the Department is unable to authorize the capture and relocation of burrowing owls except within the context of scientific research (FGC §1002) or a NCCP conservation strategy.

Mitigating impacts. Habitat loss and degradation from rapid urbanization of farmland in the core areas of the Central and Imperial valleys is the greatest of many threats to burrowing owls in California (Shuford and Gardali, 2008). At a minimum, if burrowing owls have been documented to occupy burrows (see Definitions, Appendix B) at the project site in recent years, the current scientific literature supports the conclusion that the site should be considered occupied and mitigation should be required by the CEQA lead agency to address project-specific significant and cumulative impacts. Other site-specific and regionally significant and cumulative impacts may warrant mitigation. The current scientific literature indicates the following to be best practices. If these best practices cannot be implemented, the lead agency or lead investigator may consult with the Department to develop effective mitigation alternatives. The Department is also available to assist in the identification of suitable mitigation lands.

- 1. Where habitat will be temporarily disturbed, restore the disturbed area to pre-project condition including decompacting soil and revegetating. Permanent habitat protection may be warranted if there is the potential that the temporary impacts may render a nesting site (nesting burrow and satellite burrows) unsustainable or unavailable depending on the time frame, resulting in reduced survival or abandonment. For the latter potential impact, see the permanent impact measures below.
- 2. Mitigate for permanent impacts to nesting, occupied and satellite burrows and/or burrowing owl habitat such that the habitat acreage, number of burrows and burrowing owls impacted are replaced based on the information provided in Appendix A. Note: A

- minimum habitat replacement recommendation is not provided here as it has been shown to serve as a default, replacing any site-specific analysis and discounting the wide variation in natal area, home range, foraging area, and other factors influencing burrowing owls and burrowing owl population persistence in a particular area.
- 3. Mitigate for permanent impacts to nesting, occupied and satellite burrows and burrowing owl habitat with (a) permanent conservation of similar vegetation communities (grassland, scrublands, desert, urban, and agriculture) to provide for burrowing owl nesting, foraging, wintering, and dispersal (i.e., during breeding and non-breeding seasons) comparable to or better than that of the impact area, and (b) sufficiently large acreage, and presence of fossorial mammals. The mitigation lands may require habitat enhancements including enhancement or expansion of burrows for breeding, shelter and dispersal opportunity, and removal or control of population stressors. If the mitigation lands are located adjacent to the impacted burrow site, ensure the nearest neighbor artificial or natural burrow clusters are at least within 210 meters (Fisher et al. 2007).
- 4. Permanently protect mitigation land through a conservation easement deeded to a non-profit conservation organization or public agency with a conservation mission, for the purpose of conserving burrowing owl habitat and prohibiting activities incompatible with burrowing owl use. If the project is located within the service area of a Department-approved burrowing owl conservation bank, the project proponent may purchase available burrowing owl conservation bank credits.
- 5. Develop and implement a mitigation land management plan to address long-term ecological sustainability and maintenance of the site for burrowing owls (see Management Plan and Artificial Burrow sections below, if applicable).
- 6. Fund the maintenance and management of mitigation land through the establishment of a long-term funding mechanism such as an endowment.
- 7. Habitat should not be altered or destroyed, and burrowing owls should not be excluded from burrows, until mitigation lands have been legally secured, are managed for the benefit of burrowing owls according to Department-approved management, monitoring and reporting plans, and the endowment or other long-term funding mechanism is in place or security is provided until these measures are completed.
- 8. Mitigation lands should be on, adjacent or proximate to the impact site where possible and where habitat is sufficient to support burrowing owls present.
- 9. Where there is insufficient habitat on, adjacent to, or near project sites where burrowing owls will be excluded, acquire mitigation lands with burrowing owl habitat away from the project site. The selection of mitigation lands should then focus on consolidating and enlarging conservation areas located outside of urban and planned growth areas, within foraging distance of other conserved lands. If mitigation lands are not available adjacent to other conserved lands, increase the mitigation land acreage requirement to ensure a selected site is of sufficient size. Offsite mitigation may not adequately offset the biological and habitat values impacted on a one to one basis. Consult with the Department when determining offsite mitigation acreages.
- 10. Evaluate and select suitable mitigation lands based on a comparison of the habitat attributes of the impacted and conserved lands, including but not limited to: type and structure of habitat being impacted or conserved; density of burrowing owls in impacted and conserved habitat; and significance of impacted or conserved habitat to the species range-wide. Mitigate for the highest quality burrowing owl habitat impacted first and foremost when identifying mitigation lands, even if a mitigation site is located outside of

- a lead agency's jurisdictional boundary, particularly if the lead agency is a city or special district.
- 11. Select mitigation lands taking into account the potential human and wildlife conflicts or incompatibility, including but not limited to, human foot and vehicle traffic, and predation by cats, loose dogs and urban-adapted wildlife, and incompatible species management (i.e., snowy plover).
- 12. Where a burrowing owl population appears to be highly adapted to heavily altered habitats such as golf courses, airports, athletic fields, and business complexes, permanently protecting the land, augmenting the site with artificial burrows, and enhancing and maintaining those areas may enhance sustainability of the burrowing owl population onsite. Maintenance includes keeping lands grazed or mowed with weedeaters or push mowers, free from trees and shrubs, and preventing excessive human and human-related disturbance (e.g., walking, jogging, off-road activity, dog-walking) and loose and feral pets (chasing and, presumably, preying upon owls) that make the environment uninhabitable for burrowing owls (Wesemann and Rowe 1985, Millsap and Bear 2000, Lincer and Bloom 2007). Items 4, 5 and 6 also still apply to this mitigation approach.
- 13. If there are no other feasible mitigation options available and a lead agency is willing to establish and oversee a Burrowing Owl Mitigation and Conservation Fund that funds on a competitive basis acquisition and permanent habitat conservation, the project proponent may participate in the lead agency's program.

Artificial burrows. Artificial burrows have been used to replace natural burrows either temporarily or long-term and their long-term success is unclear. Artificial burrows may be an effective addition to in-perpetuity habitat mitigation if they are augmenting natural burrows, the burrows are regularly maintained (i.e., no less than annual, with biennial maintenance recommended), and surrounding habitat patches are carefully maintained. There may be some circumstances, for example at airports, where squirrels will not be allowed to persist and create a dynamic burrow system, where artificial burrows may provide some support to an owl population.

Many variables may contribute to the successful use of artificial burrows by burrowing owls, including pre-existence of burrowing owls in the area, availability of food, predators, surrounding vegetation and proximity, number of natural burrows in proximity, type of materials used to build the burrow, size of the burrow and entrance, direction in which the burrow entrance is facing, slope of the entrance, number of burrow entrances per burrow, depth of the burrow, type and height of perches, and annual maintenance needs (Belthoff and King 2002, Smith et al. 2005, Barclay et al. 2011). Refer to Barclay (2008) and (2011) and to Johnson et al. 2010 (unpublished report) for guidance on installing artificial burrows including recommendations for placement, installation and maintenance.

Any long-term reliance on artificial burrows as natural burrow replacements must include semi-annual to annual cleaning and maintenance and/or replacement (Barclay et al. 2011, Smith and Conway 2005, Alexander et al. 2005) as an ongoing management practice. Alexander et al. (2005), in a study of the use of artificial burrows found that all of 20 artificial burrows needed some annual cleaning and maintenance. Burrows were either excavated by predators, blocked by soil or vegetation, or experienced substrate erosion forming a space beneath the tubing that prevented nestlings from re-entering the burrow.

Mitigation lands management plan. Develop a Mitigation Lands Management Plan for projects that require off-site or on-site mitigation habitat protection to ensure compliance with and effectiveness of identified management actions for the mitigation lands. A suggested outline and related vegetation management goals and monitoring success criteria can be found in Appendix E.

Mitigation Monitoring and Reporting

Verify the compliance with required mitigation measures, the accuracy of predictions, and ensure the effectiveness of all mitigation measures for burrowing owls by conducting follow-up monitoring, and implementing midcourse corrections, if necessary, to protect burrowing owls. Refer to CEQA Guidelines Section 15097 and the CEQA Guidelines for additional guidance on mitigation, monitoring and reporting. Monitoring is qualitatively different from site surveillance; monitoring normally has a specific purpose and its outputs and outcomes will usually allow a comparison with some baseline condition of the site before the mitigation (including avoidance and minimization) was undertaken. Ideally, monitoring should be based on the Before-After Control-Impact (BACI) principle (McDonald et al. 2000) that requires knowledge of the pre-mitigation state to provide a reference point for the state and change in state after the project and mitigation have been implemented.

ACKNOWLEDGEMENTS

We thank Jack Barclay, Jeff Lincer, David Plumpton, Jeff Kidd, Carol Roberts and other reviewers for their valuable comments on this report. We also want to acknowledge all the hard work of the Department team, especially T. Bartlett, K. Riesz, S. Wilson, D. Gifford, D. Mayer, J. Gan, L. Connolly, D. Mayer, A. Donlan, L. Bauer, L. Comrack, D. Lancaster, E. Burkett, B. Johnson, D. Johnston, A. Gonzales, S. Morey and K. Hunting.

REFERENCES

- Alexander, A. K., M. R. Sackschewsky, and C. A. Duberstein. 2005. Use of artificial burrows by burrowing owls (athene cunicularia) at the HAMMER Facility on the U.S. Department of Energy Hanford Site. Pacific Northwest National Lab-15414. U.S. Department of Energy, DE-AC05-76RL01830, Richland, Washington, USA.
- BIOS. California Department of Fish and Game. The Biogeographic Information Observation System (http://bios.dfg.ca.gov/)
- Barclay, J. H. 2008. A simple artificial burrow design for burrowing owls. Journal of Raptor Research, 42: 53-57.
- Barclay, J. H. 2012. Albion Environmental, Inc, personal communication.
- Barclay, J. H., K. W. Hunting, J. L. Lincer, J. Linthicum, and T. A. Roberts, editors. 2007. Proceedings of the California Burrowing Owl Symposium, 11-12 November 2003, Sacramento, California, USA. Bird Populations Monographs No. 1. The Institute for Bird Populations and Albion Environmental, Inc., Point Reyes Station, CA.
- Barclay, J. H., N. Korfanta, and M. Kauffman. 2011. Long-term population dynamics of a managed burrowing owl colony. Journal of Wildlife Management 75: 1295–1306.
- Belthoff, J R., R. A. King. 2002. Nest-site characteristics of burrowing owls (athene cunicularia) in the Snake River Birds of Prey National Conservation Area, Idaho, and applications to artificial burrow installation. Western North American Naturalist 62: 112-119.
- Botelho, E. S. 1996. Behavioral ecology and parental care of breeding western burrowing owls (Speotyto cunicularia hupugaea) in southern New Mexico, USA. Dissertation, New Mexico State University, Las Cruces, New Mexico, USA.
- Burkett, E. E., and B. S. Johnson. 2007. Development of a conservation strategy for burrowing owls in California. Pages 165-168 *in* J. H. Barclay, K. W. Hunting, J. L. Lincer, J. Linthicum, and T. A. Roberts, editors. Proceedings of the California Burrowing Owl Symposium, 11-12 November 2003, Sacramento, California, USA. Bird Populations Monographs No. 1. The Institute for Bird Populations and Albion Environmental, Inc., Point Reyes Station, CA.
- CBOC (California Burrowing Owl Consortium). 1997. Burrowing owl survey protocol and mitigation guidelines. Pages 171-177 *in* Lincer, J. L. and K. Steenhof (editors). 1997. The burrowing owl, its biology and management. Raptor Research Report Number 9.
- CDFG (California Department of Fish and Game). 1995. Staff report on burrowing owl mitigation. Unpublished report. Sacramento, California, USA.
- CNDDB. California Department of Fish and Game. The California Natural Diversity Database (CNDDB) (http://www.dfg.ca.gov/biogeodata/cnddb/), Sacramento, California, USA.
- Catlin, D. H. 2004. Factors affecting within-season and between-season breeding dispersal of Burrowing Owls in California. Thesis, Oregon State University, Corvallis, Oregon, USA

- Catlin, D. H., and D. K. Rosenberg. 2006. Nest destruction increases mortality and dispersal of Burrowing Owls in the Imperial Valley, California. Southwest Naturalist 51: 406–409.
- Catlin, D. H., D. K. Rosenberg, and K. L. Haley. 2005. The effects of nesting success and mate fidelity on breeding dispersal in burrowing owls. Canadian Journal of Zoology 83:1574–1580.
- Conway, C. J., and J. Simon. 2003. Comparison of detection probability associated with burrowing owl survey methods. Journal of Wildlife Management 67: 501-511.
- Conway, C. J., V. Garcia, M. D., and K. Hughes. 2008. Factors affecting detection of burrowing owl nests during standardized surveys. Journal of Wildlife Management 72: 688-696.
- Coulombe, H. N. 1971. Behavior and population ecology of the burrowing owl, Speotyto cunicularia, in the Imperial Valley of California. Condor 73: 162–176.
- Dechant, J. A., M. L. Sondreal, D. H. Johnson, L. D. Igl, C. M. Goldade, P. A. Rabie, and B. R. Euliss. 2003. Effects of management practices on grassland birds: burrowing owl. Northern Prairie Wildlife Research Center, Jamestown, North Dakota. Northern Prairie Wildlife Research Center Online. http://www.npwrc.usgs.gov/resource/literatr/grasbird/buow/buow.htm.
- DeSante, D. F., E. D Ruhlen, and R. Scalf. 2007. The distribution and relative abundance of burrowing owls in California during 1991–1993: Evidence for a declining population and thoughts on its conservation. Pages 1-41 *in* J. H. Barclay, K. W. Hunting, J. L. Lincer, J. Linthicum, and T. A. Roberts, editors. Proceedings of the California Burrowing Owl Symposium, 11-12 November 2003 Sacramento, California, USA. Bird Populations Monographs No. 1. The Institute for Bird Populations and Albion Environmental, Inc., Point Reyes Station, CA.
- Desmond, M. J., and J. A. Savidge. 1998. Burrowing Owl conservation in the Great Plains. Proceedings of the Second International Burrowing Owl Symposium, 29-30 September 1999, Ogden, Utah, USA.
- Desmond, M. J., and J. A. Savidge. 1999. Satellite burrow use by burrowing owl chicks and its influence on nest fate. Pages 128-130 *in* P. D. Vickery and J. R. Herkert, editors. Ecology and conservation of grassland birds of the western hemisphere. Studies in Avian Biology 19.
- Emlen, J. T. 1977. Estimating breeding season bird densities from transects counts. Auk 94: 455-468.
- Fisher, J. B., L. A. Trulio, G. S. Biging, and D. Chromczack. 2007. An analysis of spatial clustering and implications for wildlife management: a burrowing owl example. Environmental Management 39: 403-11.
- Gervais, J. A., D. K. Rosenberg, and L. A. Comrack. Burrowing Owl (Athene cunicularia) in Shuford, W.D. and T. Gardali, editors. 2008. California Bird Species of Special Concern: A ranked assessment of species, subspecies, and distinct populations of birds of immediate conservation concern in California. Studies of Western Birds 1. Western Field Ornithologists, Camarillo, California, and California Department of Fish and Game, Sacramento, California, USA.
- Gervais, J. A., D. K. Rosenberg, R. G. Anthony. 2003. Space use and pesticide exposure risk of male burrowing owls in an agricultural landscape. Journal of Wildlife Management 67: 155-164.
- Green, G.A.; Anthony, R.G. 1989. Nesting success and habitat relationships of burrowing owls in the Columbia Basin, Oregon. The Condor 91: 347-354.
- Haug, E. A. 1985. Observations on the breeding ecology of burrowing owls in Saskatchewan.

- Thesis, University of Saskatchewan, Saskatoon, Saskatchewan, Canada.
- Haug, E. A., B. A. Millsap, and M. S. Martell. 1993. Burrowing owl (Speotyto cunicularia), *in* A. Poole and F. Gill, editors, The Birds of North America, The Academy of Natural Sciences, Philadelphia, Pennsylvania, and The American Ornithologists' Union, Washington, D.C., USA.
- Haug, E. A., and L. W. Oliphant. 1990. Movements, activity patterns, and habitat use of burrowing owls in Saskatchewan. Journal of Wildlife Management 54: 27-35.
- Holroyd, G. L., R. Rodriguez-Estrella, and S. R. Sheffield. 2001. Conservation of the burrowing owl in western North America: issues, challenges, and recommendations. Journal of Raptor Research 35: 399-407.
- James, P. C., T. J. Ethier, and M. K. Toutloff. 1997. Parameters of a declining burrowing owl population in Saskatchewan. Pages 34-37. in J. L. Lincer, and K. Steenhof, editors. The burrowing owl, its biology and management: including the proceedings of the first international symposium. 13-14 November 1992, Bellevue, WA, USA. Raptor Research Report Number 9.
- Johnson, D. H., D. C. Gillis, M. A. Gregg, J. L.Rebholz, J. L. Lincer, and J. R. Belthoff. 2010. Users guide to installation of artificial burrows for burrowing owls. Unpublished report. Tree Top Inc., Selah, Washington, USA.
- Klute, D. S., A. W. Ayers, M. T. Green, W. H. Howe, S. L Jones, J. A. Shaffer, S. R. Sheffield, and T. S. Zimmerman. 2003. Status assessment and conservation plan for the western burrowing owl in the United States. U.S. Department of the Interior, Fish and Wildlife Service, Biological Technical Publication FWS/BTP-R6001-2003, Washington, D.C, USA.
- Koenig, W. D., D. Van Vuren, and P. N. Hooge. 1996. Detectability, philopatry, and the distribution of dispersal distances in vertebrates. Trends in Ecology and Evolution 11: 514–517.
- LaFever, D. H., K. E. LaFever, D. H. Catlin, and D. K. Rosenberg. 2008. Diurnal time budget of burrowing owls in a resident population during the non-breeding season. Southwestern Naturalist 53: 29-33.
- Lincer, J. L., and P. W. Bloom. 2007. The status of the burrowing owl (Athene cunicularia) in San Diego County, CA. Pages 90-102 *in* Proceedings of the California Burrowing Owl Symposium, 11-12 November 2003, Sacramento, California, USA. Bird Populations Monographs No. 1. The Institute for Bird Populations and Albion Environmental, Inc., Point Reyes Station, CA.
- Lutz, R. S. and D. L. Plumpton. 1999. Philopatry and nest site reuse by burrowing owls: implications for management. Journal of Raptor Research 33: 149-153.
- MacCracken, J. G., D. W. Uresk, and R. M. Hansen. 1985a. Vegetation and soils of burrowing owl nest sites in Conata Basin, South Dakota. Condor 87: 152-154.
- Manning, J. A., and R. S. A. Kaler. 2011. Effects of survey methods on burrowing owl behaviors. Journal of Wildlife Management 75: 525-30.
- McDonald, T. L., W. P. Erickson, and L. L. McDonald. 2000. Analysis of count data from before-after control-impact studies. Journal of Agricultural, Biological and Environmental Statistics 5: 262-279.
- Millsap, B. A., and C. Bear. 2000. Density and reproduction of burrowing owls along an urban development gradient. Journal of Wildlife Management 64:33-41.
- Nixon, P A. 2006. Effects of translocation on the Florida burrowing owl (Athene cunicularia floridana). Thesis. University of South Florida, Tampa, Florida, USA.
- Noss, R. F., M. A. O'Connell, and D. D. Murphy. 1997. The science of conservation planning:

- habitat conservation under the Endangered Species Act. Island Press, Washington D.C., USA.
- Postovit, H. R., and B. C. Postovit. 1987. Impacts and mitigation techniques. Pages 183-213 in Raptor management techniques manual scientific technical series number 10, National Wildlife Federation, Washington, D. C., USA
- Remsen, J. V., Jr. 1978. Bird species of special concern in California: An annotated list of declining or vulnerable bird species. California Department of Fish and Game, Nongame Wildlife. Investigations, Wildlife Management Branch Administrative Report 78-1, Sacramento, California, USA.
- Rich, T. 1984. Monitoring burrowing owl populations: implications of burrow re-use. Wildlife Society Bulletin 12: 178-189.
- Richardson, C. T. and C. K. Miller. 1997. Recommendations for protecting raptors from human disturbance: a review. Wildlife Society Bulletin 25: 634-38.
- Ronan, N. A. 2002. Habitat selection, reproductive success, and site fidelity of burrowing owls in a grassland ecosystem. Thesis, Oregon State University, Corvallis, Oregon, USA.
- Rosenberg, D., 2009 Oregon State University, Corvallis, personal communication.
- Rosenberg, D. K., J. A. Gervais, D. F. DeSante, and H. Ober. 2009. An updated adaptive management plan for the burrowing owl population at NAS Lemoore. The Oregon Wildlife Institute, Corvallis, OR and The Institute for Bird Populations, Point Reyes Station, CA. OWI Contribution No. 201 and IBP Contribution No. 375.
- Rosenberg, D. K., J. A. Gervais, H. Ober, and D. F. DeSante. 1998. An adaptive management plan for the burrowing owl population at Naval Air Station Lemoore, California, USA. Publication 95, Institute for Bird Populations, P.O. Box 1346, Pt. Reyes Station, CA 94956.
- Rosenberg, D. K., and K. L. Haley. 2004. The ecology of burrowing owls in the agroecosystem of the Imperial Valley, California. Studies in Avian Biology 27:120-135.
- Rosenberg, D. K., L. A. Trulio, D. H. Catlin, D. Chromczack, J. A. Gervais, N. Ronan, and K. A. Haley. 2007. The ecology of the burrowing owl in California, unpublished report to Bureau of Land Management.
- Rosier, J. R., N. A., Ronan, and D. K. Rosenberg. 2006. Post-breeding dispersal of burrowing owls in an extensive California grassland. American Midland Naturalist 155: 162–167.
- Sawyer, J. O., T. Keeler-Wolf, and J. M. Evens. 2009. A manual of California vegetation, Second edition. California Native Plant Society, Sacramento, California, USA.
- Scobie, D., and C. Faminow. 2000. Development of standardized guidelines for petroleum industry activities that affect COSEWIC Prairie and Northern Region vertebrate species at risk. Environment Canada, Prairie and Northern Region, Edmonton, Alberta, Canada.
- Shuford, W. D. and T. Gardali, editors. 2008. California Bird Species of Special Concern: a ranked assessment of species, subspecies, and distinct populations of birds of immediate conservation concern in California. Studies of Western Birds 1. Western Field Ornithologists, Camarillo, California, and California Department of Fish and Game, Sacramento. Gervais, J. A., D. K. Rosenberg, and L. Comrack. 2008. Burrowing Owl (Athene cunicularia).
- Smith, M. D., C. J. Conway, and L. A. Ellis. 2005. Burrowing owl nesting productivity: a comparison between artificial and natural burrows on and off golf courses. Wildlife Society Bulletin 33: 454-462.
- Thelander, C. G., K. S. Smallwood, and L. Rugge. 2003. Bird risk behaviors and fatalities at the Altamont Pass Wind Resource Area, period of performance: March 1998–

- December 2000. U.S. Department of Energy, National Renewable Energy Laboratory, Golden, Colorado, USA.
- Thomsen, L. 1971. Behavior and ecology of burrowing owls on the Oakland Municipal Airport. Condor 73: 177-192.
- Thompson, C. D. 1984. Selected aspects of burrowing owl ecology in central Wyoming. Thesis, University of Wyoming, Laramie, Wyoming, USA.
- Trulio, L. 1995. Passive relocation: A method to preserve burrowing owls on disturbed sites. Journal of Field Ornithology 66: 99–106.
- U.S. Fish and Wildlife Service (USFWS). 2002. Birds of conservation concern 2002. U.S. Department of Interior, Division of Migratory Bird Management, Arlington, Virginia, USA.
- U.S. Fish and Wildlife Service (USFWS). 2008. Birds of Conservation Concern 2008. U.S. Department of Interior, Division of Migratory Bird Management, Arlington, Virginia, USA.
- Wesemann, T. and M. Rowe. 1985. Factors influencing the distribution and abundance of burrowing owls in Cape Coral, Florida. Pages 129-137 in L. W. Adams and D. L. Leedy, editors. Integrating Man and Nature in the Metropolitan Environment. Proceedings National Symposium. on Urban Wildlife, 4-7 November 1986, Chevy Chase, Maryland, USA.
- Wilkerson, R. L. and R. B. Siegel. 2010. Assessing changes in the distribution and abundance of burrowing owls in California, 1993-2007. Bird Populations 10: 1-36.
- Zarn, M. 1974. Burrowing owl. U.S. Department of the Interior, Bureau of Land Management. Technical Note T-N-250, Denver, Colorado, USA.

Appendix A. Burrowing Owl Natural History and Threats

Diet

Burrowing owl diet includes arthropods, small rodents, birds, amphibians, reptiles, and carrion (Haug et al. 1993).

Breeding

In California, the breeding season for the burrowing owl typically occurs between 1 February and 31 August although breeding in December has been documented (Thompson 1971, Gervais et al. 2008); breeding behavior includes nest site selection by the male, pair formation, copulation, egg laying, hatching, fledging, and post-fledging care of young by the parents. The peak of the breeding season occurs between 15 April and 15 July and is the period when most burrowing owls have active nests (eggs or young). The incubation period lasts 29 days (Coulombe 1971) and young fledge after 44 days (Haug et al. 1993). Note that the timing of nesting activities may vary with latitude and climatic conditions. Burrowing owls may change burrows several times during the breeding season, starting when nestlings are about three weeks old (Haug et al. 1993).

Dispersal

The following discussion is an excerpt from Gervais et al (2008):

"The burrowing owl is often considered a sedentary species (e.g., Thomsen 1971). A large proportion of adults show strong fidelity to their nest site from year to year, especially where resident, as in Florida (74% for females, 83% for males; Millsap and Bear 1997). In California, nest-site fidelity rates were 32%—50% in a large grassland and 57% in an agricultural environment (Ronan 2002, Catlin 2004, Catlin et al. 2005). Differences in these rates among sites may reflect differences in nest predation rates (Catlin 2004, Catlin et al. 2005). Despite the high nest fidelity rates, dispersal distances may be considerable for both juveniles (natal dispersal) and adults (postbreeding dispersal), but this also varied with location (Catlin 2004, Rosier et al. 2006). Distances of 53 km to roughly 150 km have been observed in California for adult and natal dispersal, respectively (D. K. Rosenberg and J. A. Gervais, unpublished data), despite the difficulty in detecting movements beyond the immediate study area (Koenig et al. 1996)."

Habitat

The burrowing owl is a small, long-legged, ground-dwelling bird species, well-adapted to open, relatively flat expanses. In California, preferred habitat is generally typified by short, sparse vegetation with few shrubs, level to gentle topography and well-drained soils (Haug et al. 1993). Grassland, shrub steppe, and desert are naturally occurring habitat types used by the species. In addition, burrowing owls may occur in some agricultural areas, ruderal grassy fields, vacant lots and pastures if the vegetation structure is suitable and there are useable burrows and foraging habitat in proximity (Gervais et al 2008). Unique amongst North

American raptors, the burrowing owl requires underground burrows or other cavities for nesting during the breeding season and for roosting and cover, year round. Burrows used by the owls are usually dug by other species termed host burrowers. In California, California ground squirrel (*Spermophilus beecheyi*) and round-tailed ground squirrel (*Citellus tereticaudus*) burrows are frequently used by burrowing owls but they may use dens or holes dug by other fossorial species including badger (*Taxidea taxus*), coyote (*Canis latrans*), and fox (e.g., San Joaquin kit fox, *Vulpes macrotis mutica*; Ronan 2002). In some instances, owls have been known to excavate their own burrows (Thompson 1971, Barclay 2007). Natural rock cavities, debris piles, culverts, and pipes also are used for nesting and roosting (Rosenberg et al. 1998). Burrowing owls have been documented using artificial burrows for nesting and cover (Smith and Belthoff, 2003).

Foraging habitat. Foraging habitat is essential to burrowing owls. The following discussion is an excerpt from Gervais et al. (2008):

"Useful as a rough guide to evaluating project impacts and appropriate mitigation for burrowing owls, adult male burrowing owls home ranges have been documented (calculated by minimum convex polygon) to comprise anywhere from 280 acres in intensively irrigated agroecosystems in Imperial Valley (Rosenberg and Haley 2004) to 450 acres in mixed agricultural lands at Lemoore Naval Air Station, CA (Gervais et al. 2003), to 600 acres in pasture in Saskatchewan, Canada (Haug and Oliphant 1990). But owl home ranges may be much larger, perhaps by an order of magnitude, in non-irrigated grasslands such as at Carrizo Plain, California (Gervais et al. 2008), based on telemetry studies and distribution of nests. Foraging occurs primarily within 600 m of their nests (within approximately 300 acres, based on a circle with a 600 m radius) during the breeding season."

Importance of burrows and adjacent habitat. Burrows and the associated surrounding habitat are essential ecological requisites for burrowing owls throughout the year and especially during the breeding season. During the non-breeding season, burrowing owls remain closely associated with burrows, as they continue to use them as refuge from predators, shelter from weather and roost sites. Resident populations will remain near the previous season's nest burrow at least some of the time (Coulombe 1971, Thomsen 1971, Botelho 1996, LaFever et al. 2008).

In a study by Lutz and Plumpton (1999) adult males and females nested in formerly used sites at similar rates (75% and 63%, respectively) (Lutz and Plumpton 1999). Burrow fidelity has been reported in some areas; however, more frequently, burrowing owls reuse traditional nesting areas without necessarily using the same burrow (Haug et al. 1993, Dechant et al. 1999). Burrow and nest sites are re-used at a higher rate if the burrowing owl has reproduced successfully during the previous year (Haug et al. 1993) and if the number of burrows isn't limiting nesting opportunity.

Burrowing owls may use "satellite" or non-nesting burrows, moving young at 10-14 days, presumably to reduce risk of predation (Desmond and Savidge 1998) and possibly to avoid nest parasites (Dechant et al. 1999). Successful nests in Nebraska had more active satellite burrows within 75 m of the nest burrow than unsuccessful nests (Desmond and Savidge

1999). Several studies have documented the number of satellite burrows used by young and adult burrowing owls during the breeding season as between one and 11 burrows with an average use of approximately five burrows (Thompsen 1984, Haug 1985, Haug and Oliphant 1990). Supporting the notion of selecting for nest sites near potential satellite burrows, Ronan (2002) found burrowing owl families would move away from a nest site if their satellite burrows were experimentally removed through blocking their entrance.

Habitat adjacent to burrows has been documented to be important to burrowing owls. Gervais et al. (2003) found that home range sizes of male burrowing owls during the nesting season were highly variable within but not between years. Their results also suggested that owls concentrate foraging efforts within 600 meters of the nest burrow, as was observed in Canada (Haug and Oliphant 1990) and southern California (Rosenberg and Haley 2004). James et al. (1997), reported habitat modification factors causing local burrowing owl declines included habitat fragmentation and loss of connectivity.

In conclusion, the best available science indicates that essential habitat for the burrowing owl in California must include suitable year-round habitat, primarily for breeding, foraging, wintering and dispersal habitat consisting of short or sparse vegetation (at least at some time of year), presence of burrows, burrow surrogates or presence of fossorial mammal dens, well-drained soils, and abundant and available prey within close proximity to the burrow.

Threats to Burrowing Owls in California

Habitat loss. Habitat loss, degradation, and fragmentation are the greatest threats to burrowing owls in California. According to DeSante et al. (2007), "the vast majority of burrowing owls [now] occur in the wide, flat lowland valleys and basins of the Imperial Valley and Great Central Valley [where] for the most part,...the highest rates of residential and commercial development in California are occurring." Habitat loss from the State's long history of urbanization in coastal counties has already resulted in either extirpation or drastic reduction of burrowing owl populations there (Gervais et al. 2008). Further, loss of agricultural and other open lands (such as grazed landscapes) also negatively affect owl populations. Because of their need for open habitat with low vegetation, burrowing owls are unlikely to persist in agricultural lands dominated by vineyards and orchards (Gervais et al. 2008).

Control of burrowing rodents. According to Klute et al. (2003), the elimination of burrowing rodents through control programs is a primary factor in the recent and historical decline of burrowing owl populations nationwide. In California, ground squirrel burrows are most often used by burrowing owls for nesting and cover; thus, ground squirrel control programs may affect owl numbers in local areas by eliminating a necessary resource.

Direct mortality. Burrowing owls suffer direct losses from a number of sources. Vehicle collisions are a significant source of mortality especially in the urban interface and where owls nest alongside roads (Haug et al. 1993, Gervais et al. 2008). Road and ditch maintenance, modification of water conveyance structures (Imperial Valley) and discing to control weeds in fallow fields may destroy burrows (Rosenberg and Haley 2004, Catlin and Rosenberg 2006) which may trap or crush owls. Wind turbines at Altamont Pass Wind Resource Area are known to cause direct burrowing owl mortality (Thelander et al. 2003). Exposure to

pesticides Gervais et	may pose al. 2008).	а	threat	to	the	species	but	is	poorly	understood	(Klute	et	al.	2003,

Appendix B. Definitions

Some key terms that appear in this document are defined below.

Adjacent habitat means burrowing owl habitat that abuts the area where habitat and burrows will be impacted and rendered non-suitable for occupancy.

Breeding (nesting) season begins as early as 1 February and continues through 31 August (Thomsen 1971, Zarn 1974). The timing of breeding activities may vary with latitude and climatic conditions. The breeding season includes pairing, egg-laying and incubation, and nestling and fledging stages.

Burrow exclusion is a technique of installing one-way doors in burrow openings during the non-breeding season to temporarily exclude burrowing owls or permanently exclude burrowing owls and excavate and close burrows after confirming burrows are empty.

Burrowing owl habitat generally includes, but is not limited to, short or sparse vegetation (at least at some time of year), presence of burrows, burrow surrogates or presence of fossorial mammal dens, well-drained soils, and abundant and available prey.

Burrow surrogates include culverts, piles of concrete rubble, piles of soil, burrows created along soft banks of ditches and canals, pipes, and similar structures.

Civil twilight - Morning civil twilight begins when the geometric center of the sun is 6 degrees below the horizon (civil dawn) and ends at sunrise. Evening civil twilight begins at sunset and ends when the geometric center of the sun reaches 6 degrees below the horizon (civil dusk). During this period there is enough light from the sun that artificial sources of light may not be needed to carry on outdoor activities. This concept is sometimes enshrined in laws, for example, when drivers of automobiles must turn on their headlights (called lighting-up time in the UK); when pilots may exercise the rights to fly aircraft. Civil twilight can also be described as the limit at which twilight illumination is sufficient, under clear weather conditions, for terrestrial objects to be clearly distinguished; at the beginning of morning civil twilight, or end of evening civil twilight, the horizon is clearly defined and the brightest stars are visible under clear atmospheric conditions.

Conservation for burrowing owls may include but may not be limited to protecting remaining breeding pairs or providing for population expansion, protecting and enhancing breeding and essential habitat, and amending or augmenting land use plans to stabilize populations and other specific actions to avoid the need to list the species pursuant to California or federal Endangered Species Acts.

Contiguous means connected together so as to form an uninterrupted expanse in space.

Essential habitat includes nesting, foraging, wintering, and dispersal habitat.

Foraging habitat is habitat within the estimated home range of an occupied burrow, supports suitable prey base, and allows for effective hunting.

Host burrowers include ground squirrels, badgers, foxes, coyotes, gophers etc.

Locally significant species is a species that is not rare from a statewide perspective but is rare or uncommon in a local context such as within a county or region (CEQA §15125 (c)) or is so designated in local or regional plans, policies, or ordinances (CEQA Guidelines, Appendix G). Examples include a species at the outer limits of its known range or occurring in a unique habitat type.

Non-breeding season is the period of time when nesting activity is not occurring, generally September 1 through January 31, but may vary with latitude and climatic conditions.

Occupied site or occupancy means a site that is assumed occupied if at least one burrowing owl has been observed occupying a burrow within the last three years (Rich 1984). Occupancy of suitable burrowing owl habitat may also be indicated by owl sign including its molted feathers, cast pellets, prey remains, eggshell fragments, or excrement at or near a burrow entrance or perch site.

Other impacting activities may include but may not be limited to agricultural practices, vegetation management and fire control, pest management, conversion of habitat from rangeland or natural lands to more intensive agricultural uses that could result in "take". These impacting activities may not meet the definition of a project under CEQA.

Passive relocation is a technique of installing one-way doors in burrow openings to temporarily or permanently evict burrowing owls and prevent burrow re-occupation.

Peak of the breeding season is between 15 April and 15 July.

Sign includes its tracks, molted feathers, cast pellets (defined as 1-2" long brown to black regurgitated pellets consisting of non-digestible portions of the owls' diet, such as fur, bones, claws, beetle elytra, or feathers), prey remains, egg shell fragments, owl white wash, nest burrow decoration materials (e.g., paper, foil, plastic items, livestock or other animal manure, etc.), possible owl perches, or other items.

Appendix C. Habitat Assessment and Reporting Details

Habitat Assessment Data Collection and Reporting

Current scientific literature indicates that it would be most effective to gather the data in the manner described below when conducting project scoping, conducting a habitat assessment site visit and preparing a habitat assessment report:

- 1. Conduct at least one visit covering the entire potential project/activity area including areas that will be directly or indirectly impacted by the project. Survey adjoining areas within 150 m (Thomsen 1971, Martin 1973), or more where direct or indirect effects could potentially extend offsite. If lawful access cannot be achieved to adjacent areas, surveys can be performed with a spotting scope or other methods.
- 2. Prior to the site visit, compile relevant biological information for the site and surrounding area to provide a local and regional context.
- 3. Check all available sources for burrowing owl occurrence information regionally prior to a field inspection. The CNDDB and BIOS (see References cited) may be consulted for known occurrences of burrowing owls. Other sources of information include, but are not limited to, the Proceedings of the California Burrowing Owl Symposium (Barclay et al. 2007), county bird atlas projects, Breeding Bird Survey records, eBIRD (http://ebird.org), Gervais et al. (2008), local reports or experts, museum records, and other site-specific relevant information.
- 4. Identify vegetation and habitat types potentially supporting burrowing owls in the project area and vicinity.
- 5. Record and report on the following information:
 - a. A full description of the proposed project, including but not limited to, expected work periods, daily work schedules, equipment used, activities performed (such as drilling, construction, excavation, etc.) and whether the expected activities will vary in location or intensity over the project's timeline;
 - b. A regional setting map, showing the general project location relative to major roads and other recognizable features;
 - c. A detailed map (preferably a USGS topo 7.5' quad base map) of the site and proposed project, including the footprint of proposed land and/or vegetation-altering activities, base map source, identifying topography, landscape features, a north arrow, bar scale, and legend;
 - d. A written description of the biological setting, including location (Section, Township, Range, baseline and meridian), acreage, topography, soils, geographic and hydrologic characteristics, land use and management history on and adjoining the site (i.e., whether it is urban, semi-urban or rural; whether there is any evidence of past or current livestock grazing, mowing, disking, or other vegetation management activities);
 - e. An analysis of any relevant, historical information concerning burrowing owl use or occupancy (breeding, foraging, over-wintering) on site or in the assessment area;
 - f. Vegetation type and structure (using Sawyer et al. 2009), vegetation height, habitat types and features in the surrounding area plus a reasonably sized (as supported with logical justification) assessment area; (Note: use caution in discounting habitat based on grass height as it can be a temporary condition variable by season and conditions (such as current grazing regime) or may be distributed as a mosaic).

- g. The presence of burrowing owl individuals or pairs or sign (see Appendix B);
- h. The presence of suitable burrows and/or burrow surrogates (>11 cm in diameter (height and width) and >150 cm in depth) (Johnson et al. 2010), regardless of a lack of any burrowing owl sign and/or burrow surrogates; and burrowing owls and/or their sign that have recently or historically (within the last 3 years) been identified on or adjacent to the site.

Appendix D. Breeding and Non-breeding Season Surveys and Reports

Current scientific literature indicates that it is most effective to conduct breeding and non-breeding season surveys and report in the manner that follows:

Breeding Season Surveys

Number of visits and timing. Conduct 4 survey visits: 1) at least one site visit between 15 February and 15 April, and 2) a minimum of three survey visits, at least three weeks apart, between 15 April and 15 July, with at least one visit after 15 June. Note: many burrowing owl migrants are still present in southwestern California during mid-March, therefore, exercise caution in assuming breeding occupancy early in the breeding season.

Survey method. Rosenberg et al. (2007) confirmed walking line transects were most effective in smaller habitat patches. Conduct surveys in all portions of the project site that were identified in the Habitat Assessment and fit the description of habitat in Appendix A. Conduct surveys by walking straight-line transects spaced 7 m to 20 m apart, adjusting for vegetation height and density (Rosenberg et al. 2007). At the start of each transect and, at least, every 100 m, scan the entire visible project area for burrowing owls using binoculars. During walking surveys, record all potential burrows used by burrowing owls as determined by the presence of one or more burrowing owls, pellets, prey remains, whitewash, or decoration. Some burrowing owls may be detected by their calls, so observers should also listen for burrowing owls while conducting the survey.

Care should be taken to minimize disturbance near occupied burrows during all seasons and not to "flush" burrowing owls especially if predators are present to reduce any potential for needless energy expenditure or burrowing owl mortality. Burrowing owls may flush if approached by pedestrians within 50 m (Conway et al. 2003). If raptors or other predators are present that may suppress burrowing owl activity, return at another time or later date for a follow-up survey.

Check all burrowing owls detected for bands and/or color bands and report band combinations to the Bird Banding Laboratory (BBL). Some site-specific variations to survey methods discussed below may be developed in coordination with species experts and Department staff.

Weather conditions. Poor weather may affect the surveyor's ability to detect burrowing owls, therefore, avoid conducting surveys when wind speed is >20 km/hr, and there is precipitation or dense fog. Surveys have greater detection probability if conducted when ambient temperatures are >20° C, <12 km/hr winds, and cloud cover is <75% (Conway et al. 2008).

Time of day. Daily timing of surveys varies according to the literature, latitude, and survey method. However, surveys between morning civil twilight and 10:00 AM and two hours before sunset until evening civil twilight provide the highest detection probabilities (Barclay pers. comm. 2012, Conway et al. 2008).

Alternate methods. If the project site is large enough to warrant an alternate method, consult current literature for generally accepted survey methods and consult with the Department on the proposed survey approach.

Additional breeding season site visits. Additional breeding season site visits may be necessary, especially if non-breeding season exclusion methods are contemplated. Detailed information, such as approximate home ranges of each individual or of family units, as well as foraging areas as related to the proposed project, will be important to document for evaluating impacts, planning avoidance measure implementation and for mitigation measure performance monitoring.

Adverse conditions may prevent investigators from determining presence or occupancy. Disease, predation, drought, high rainfall or site disturbance may preclude presence of burrowing owls in any given year. Any such conditions should be identified and discussed in the survey report. Visits to the site in more than one year may increase the likelihood of detection. Also, visits to adjacent known occupied habitat may help determine appropriate survey timing.

Given the high site fidelity shown by burrowing owls (see Appendix A, Importance of burrows), conducting surveys over several years may be necessary when project activities are ongoing, occur annually, or start and stop seasonally. (See Negative surveys).

Non-breeding Season Surveys

If conducting non-breeding season surveys, follow the methods described above for breeding season surveys, but conduct at least four (4) visits, spread evenly, throughout the non-breeding season. Burrowing owl experts and local Department staff are available to assist with interpreting results.

Negative Surveys

Adverse conditions may prevent investigators from documenting presence or occupancy. Disease, predation, drought, high rainfall or site disturbance may preclude presence of burrowing owl in any given year. Discuss such conditions in the Survey Report. Visits to the site in more than one year increase the likelihood of detection and failure to locate burrowing owls during one field season does not constitute evidence that the site is no longer occupied, particularly if adverse conditions influenced the survey results. Visits to other nearby known occupied sites can affirm whether the survey timing is appropriate.

Take Avoidance Surveys

Field experience from 1995 to present supports the conclusion that it would be effective to complete an initial take avoidance survey no less than 14 days prior to initiating ground disturbance activities using the recommended methods described in the Detection Surveys section above. Implementation of avoidance and minimization measures would be triggered by positive owl presence on the site where project activities will occur. The development of avoidance and minimization approaches would be informed by monitoring the burrowing owls.

Burrowing owls may re-colonize a site after only a few days. Time lapses between project activities trigger subsequent take avoidance surveys including but not limited to a final survey conducted within 24 hours prior to ground disturbance.

Survey Reports

Report on the survey methods used and results including the information described in the Summary Report and include the reports within the CEQA documentation:

- 1. Date, start and end time of surveys including weather conditions (ambient temperature, wind speed, percent cloud cover, precipitation and visibility);
- 2. Name(s) of surveyor(s) and qualifications;
- 3. A discussion of how the timing of the survey affected the comprehensiveness and detection probability;
- 4. A description of survey methods used including transect spacing, point count dispersal and duration, and any calls used;
- 5. A description and justification of the area surveyed relative to the project area;
- 6. A description that includes: number of owls or nesting pairs at each location (by nestlings, juveniles, adults, and those of an unknown age), number of burrows being used by owls, and burrowing owl sign at burrows. Include a description of individual markers, such as bands (numbers and colors), transmitters, or unique natural identifying features. If any owls are banded, request documentation from the BBL and bander to report on the details regarding the known history of the banded burrowing owl(s) (age, sex, origins, whether it was previously relocated) and provide with the report if available;
- 7. A description of the behavior of burrowing owls during the surveys, including feeding, resting, courtship, alarm, territorial defense, and those indicative of parents or juveniles;
- 8. A list of possible burrowing owl predators present and documentation of any evidence of predation of owls;
- 9. A detailed map (1:24,000 or closer to show details) showing locations of all burrowing owls, potential burrows, occupied burrows, areas of concentrated burrows, and burrowing owl sign. Locations documented by use of global positioning system (GPS) coordinates must include the datum in which they were collected. The map should include a title, north arrow, bar scale and legend;
- 10. Signed field forms, photos, etc., as appendices to the field survey report;
- 11. Recent color photographs of the proposed project or activity site; and
- 12. Original CNDDB Field Survey Forms should be sent directly to the Department's CNDDB office, and copies should be included in the environmental document as an appendix. (http://www.dfg.ca.gov/bdb/html/cnddb.html).

Appendix E. Example Components for Burrowing Owl Artificial Burrow and Exclusion Plans

Whereas the Department does not recommend exclusion and burrow closure, current scientific literature and experience from 1995 to present, indicate that the following example components for burrowing owl artificial burrow and exclusion plans, combined with consultation with the Department to further develop these plans, would be effective.

Artificial Burrow Location

If a burrow is confirmed occupied on-site, artificial burrow locations should be appropriately located and their use should be documented taking into consideration:

- 1. A brief description of the project and project site pre-construction;
- 2. The mitigation measures that will be implemented;
- 3. Potential conflicting site uses or encumbrances;
- 4. A comparison of the occupied burrow site(s) and the artificial burrow site(s) (e.g., vegetation, habitat types, fossorial species use in the area, and other features);
- 5. Artificial burrow(s) proximity to the project activities, roads and drainages;
- 6. Artificial burrow(s) proximity to other burrows and entrance exposure;
- 7. Photographs of the site of the occupied burrow(s) and the artificial burrows;
- 8. Map of the project area that identifies the burrow(s) to be excluded as well as the proposed sites for the artificial burrows;
- 9. A brief description of the artificial burrow design;
- 10. Description of the monitoring that will take place during and after project implementation including information that will be provided in a monitoring report.
- 11. A description of the frequency and type of burrow maintenance.

Exclusion Plan

An Exclusion Plan addresses the following including but not limited to:

- 1. Confirm by site surveillance that the burrow(s) is empty of burrowing owls and other species preceding burrow scoping;
- 2. Type of scope and appropriate timing of scoping to avoid impacts;
- 3. Occupancy factors to look for and what will guide determination of vacancy and excavation timing (one-way doors should be left in place 48 hours to ensure burrowing owls have left the burrow before excavation, visited twice daily and monitored for evidence that owls are inside and can't escape i.e., look for sign immediately inside the door).
- 4. How the burrow(s) will be excavated. Excavation using hand tools with refilling to prevent reoccupation is preferable whenever possible (may include using piping to stabilize the burrow to prevent collapsing until the entire burrow has been excavated and it can be determined that no owls reside inside the burrow);
- 5. Removal of other potential owl burrow surrogates or refugia on site;
- 6. Photographing the excavation and closure of the burrow to demonstrate success and sufficiency;

- 7. Monitoring of the site to evaluate success and, if needed, to implement remedial measures to prevent subsequent owl use to avoid take;
- 8. How the impacted site will continually be made inhospitable to burrowing owls and fossorial mammals (e.g., by allowing vegetation to grow tall, heavy disking, or immediate and continuous grading) until development is complete.

Appendix F. Mitigation Management Plan and Vegetation Management Goals

Mitigation Management Plan

A mitigation site management plan will help ensure the appropriate implementation and maintenance for the mitigation site and persistence of the burrowing owls on the site. For an example to review, refer to Rosenberg et al. (2009). The current scientific literature and field experience from 1995 to present indicate that an effective management plan includes the following:

- 1. Mitigation objectives;
- 2. Site selection factors (including a comparison of the attributes of the impacted and conserved lands) and baseline assessment;
- 3. Enhancement of the conserved lands (enhancement of reproductive capacity, enhancement of breeding areas and dispersal opportunities, and removal or control of population stressors);
- 4. Site protection method and prohibited uses;
- 5. Site manager roles and responsibilities;
- 6. Habitat management goals and objectives:
 - a. Vegetation management goals,
 - i. Vegetation management tools:
 - 1. Grazing
 - 2. Mowing
 - 3. Burning
 - 4. Other
 - b. Management of ground squirrels and other fossorial mammals,
 - c. Semi-annual and annual artificial burrow cleaning and maintenance,
 - d. Non-natives control weeds and wildlife,
 - e. Trash removal:
- 7. Financial assurances:
 - a. Property analysis record or other financial analysis to determine long-term management funding,
 - b. Funding schedule;
- 8. Performance standards and success criteria:
- 9. Monitoring, surveys and adaptive management;
- 10. Maps:
- 11. Annual reports.

Vegetation Management Goals

- Manage vegetation height and density (especially in immediate proximity to burrows).
 Suitable vegetation structure varies across sites and vegetation types, but should generally be at the average effective vegetation height of 4.7 cm (Green and Anthony 1989) and <13 cm average effective vegetation height (MacCracken et al. 1985a).
- Employ experimental prescribed fires (controlled, at a small scale) to manage vegetation structure:

- Vegetation reduction or ground disturbance timing, extent, and configuration should avoid take. While local ordinances may require fire prevention through vegetation management, activities like disking, mowing, and grading during the breeding season can result in take of burrowing owls and collapse of burrows, causing nest destruction. Consult the take avoidance surveys section above for pre-management avoidance survey recommendations:
- Promote natural prey distribution and abundance, especially in proximity to occupied burrows; and
- Promote self-sustaining populations of host burrowers by limiting or prohibiting lethal rodent control measures and by ensuring food availability for host burrowers through vegetation management.

Refer to Rosenberg et al. (2009) for a good discussion of managing grasslands for burrowing owls.

Mitigation Site Success Criteria

In order to evaluate the success of mitigation and management strategies for burrowing owls, monitoring is required that is specific to the burrowing owl management plan. Given limited resources, Barclay et al. (2011) suggests managers focus on accurately estimating annual adult owl populations rather than devoting time to estimating reproduction, which shows high annual variation and is difficult to accurately estimate. Therefore, the key objective will be to determine accurately the number of adult burrowing owls and pairs, and if the numbers are maintained. A frequency of 5-10 years for surveys to estimate population size may suffice if there are no changes in the management of the nesting and foraging habitat of the owls.

Effective monitoring and evaluation of off-site and on-site mitigation management success for burrowing owls includes (Barclay, pers. comm.):

- Site tenacity;
- Number of adult owls present and reproducing;
- Colonization by burrowing owls from elsewhere (by band re-sight);
- Evidence and causes of mortality;
- Changes in distribution; and
- Trends in stressors.

Appendix DA 5.2-3c
Distribution and occupancy of Yuma
Ridgway's rails within proposed
geothermal development areas in
Imperial Valley, California CONFIDENTIAL