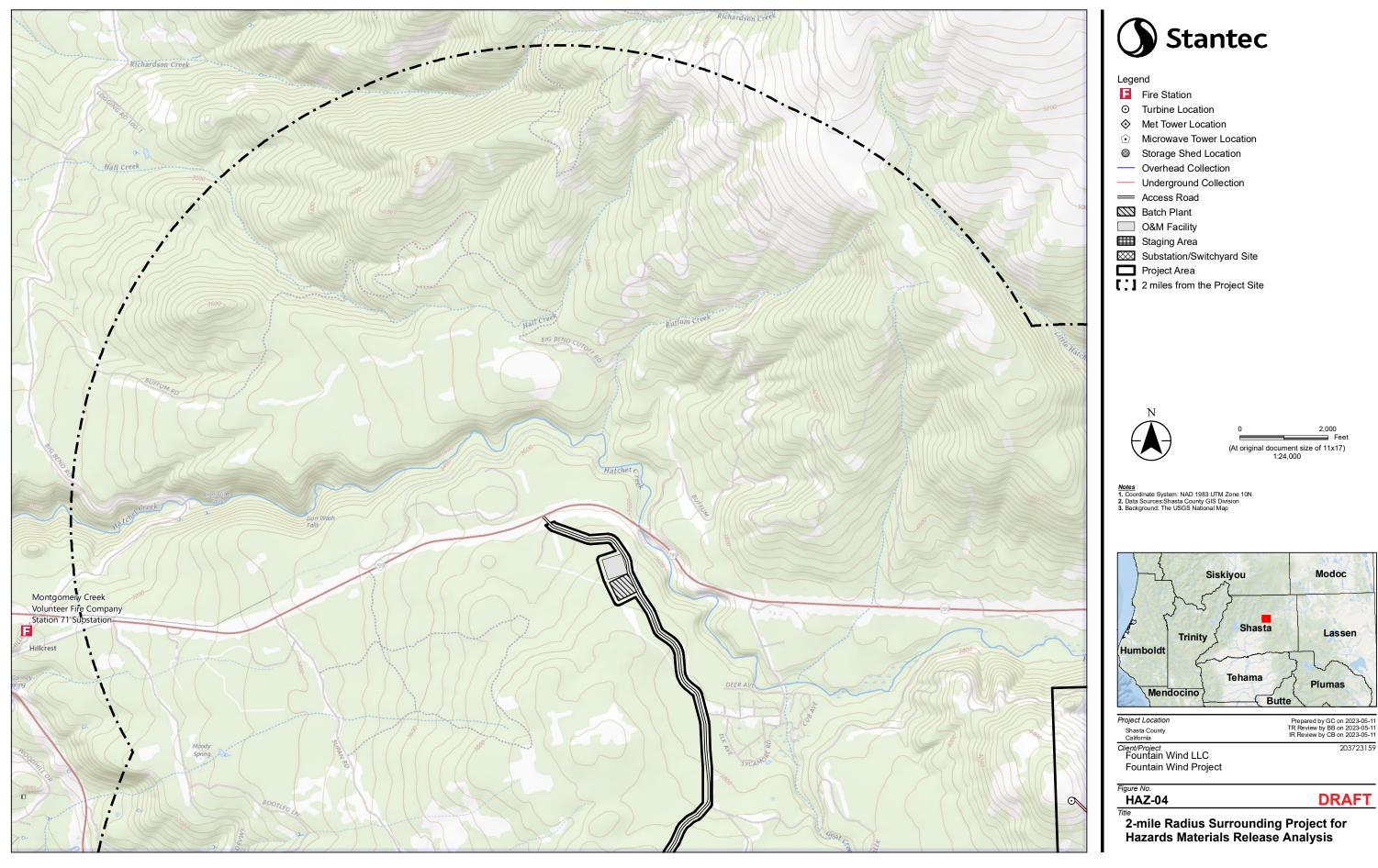
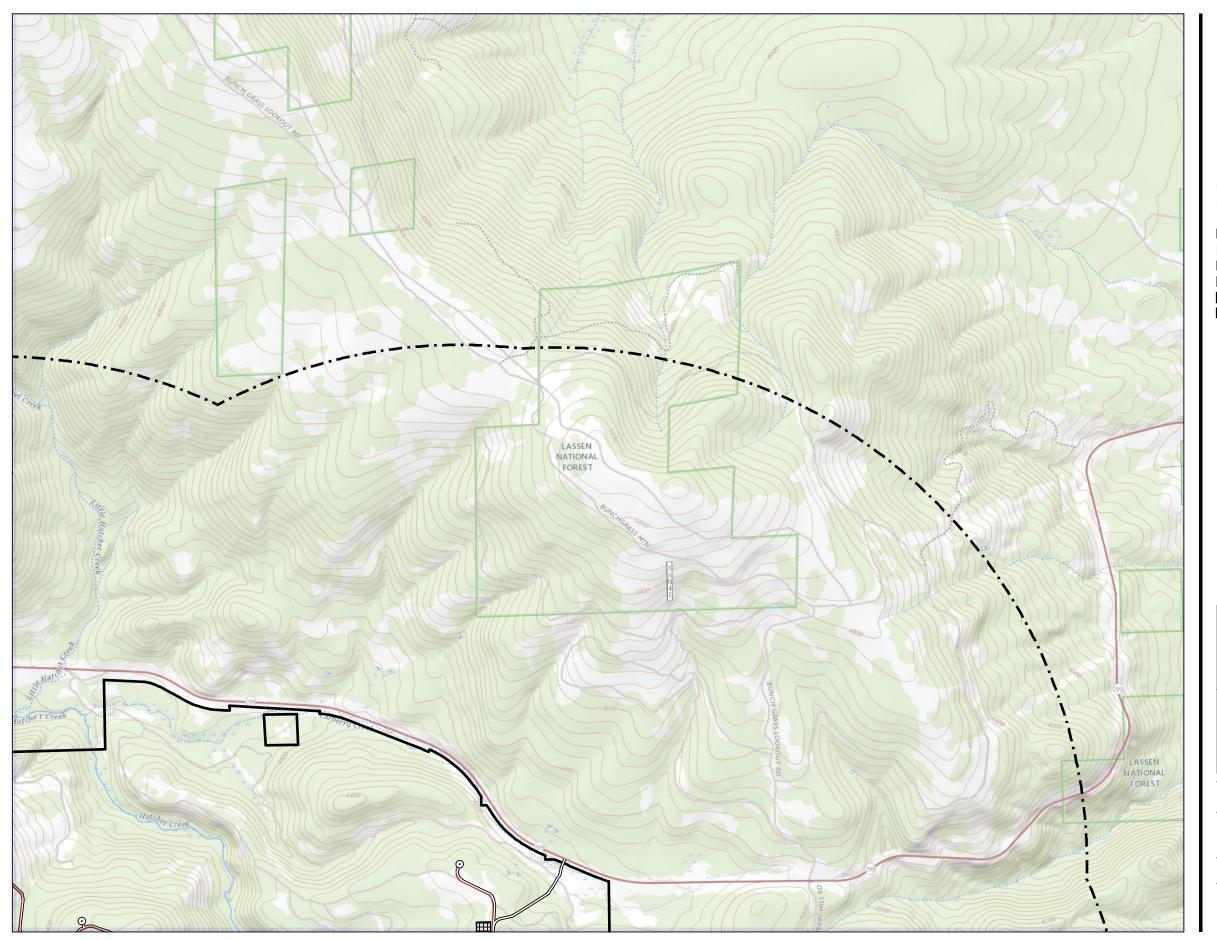
DOCKETED	
Docket Number:	23-OPT-01
Project Title:	Fountain Wind Project
TN #:	250329
Document Title:	HAZ-04_fwp_HazMaterial
Description:	N/A
Filer:	Caitlin Barns
Organization:	Stantec Consulting Services, Inc.
Submitter Role:	Applicant Consultant
Submission Date:	5/25/2023 9:39:56 AM
Docketed Date:	5/25/2023



Disclaimer: This document has been prepared based on information provided by others as cited in the Notes section. Stantec has not verified the accuracy and/or completeness of this information and shall not be responsibility for data supplied in electronic format, and the recipient accepts full responsibility for verifying the accuracy and completeness of the data.





Legend

- Fire Station
- Turbine Location
- Met Tower Location
- Microwave Tower Location
- Storage Shed Location
- Overhead Collection
- Underground Collection
- Access Road
- Batch Plant
- O&M Facility
- Staging Area
- Substation/Switchyard Site
- Project Area
- 2 miles from the Project Site



2,000 (At original document size of 11x17) 1:24,000

- Notes
 1. Coordinate System: NAD 1983 UTM Zone 10N
 2. Data Sources: Shasta County GIS Division
 3. Background: The USGS National Map



Project Location Shasta County California

Prepared by GC on 2023-05-11 TR Review by BB on 2023-05-11 IR Review by CB on 2023-05-11

Client/Project Fountain Wind LLC

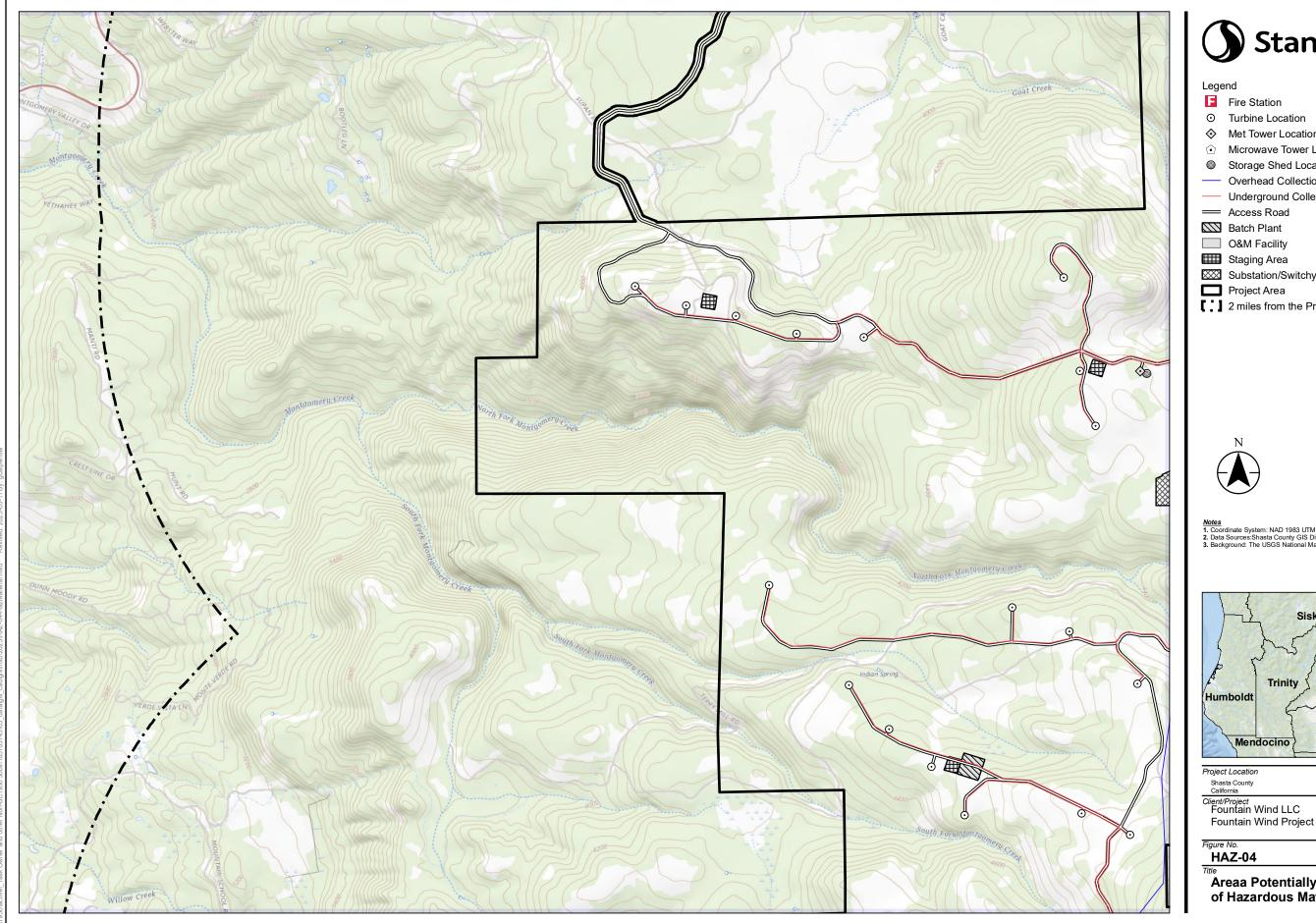
Fountain Wind Project

HAZ-04

DRAFT

Areaa Potentially Affected by Any Release of Hazardous Materials

Disclaimer: This document has been prepared based on information provided by others as cited in the Notes section. Stantec assumes no responsibility for data supplied in electronic format, and the recipient accepts full responsibility for verifying the accuracy and/or completeness of the data.





Legend

- Fire Station
- Turbine Location
- Met Tower Location
- Microwave Tower Location
- Storage Shed Location
- Overhead Collection
- Underground Collection
- Access Road
- Batch Plant
- O&M Facility
- Staging Area
- Substation/Switchyard Site
- Project Area
- 2 miles from the Project Site



2,000 (At original document size of 11x17) 1:24,000

- Notes
 1. Coordinate System: NAD 1983 UTM Zone 10N
 2. Data Sources:Shasta County GIS Division
 3. Background: The USGS National Map



Project Location Shasta County California

Prepared by GC on 2023-05-11 TR Review by BB on 2023-05-11 IR Review by CB on 2023-05-11

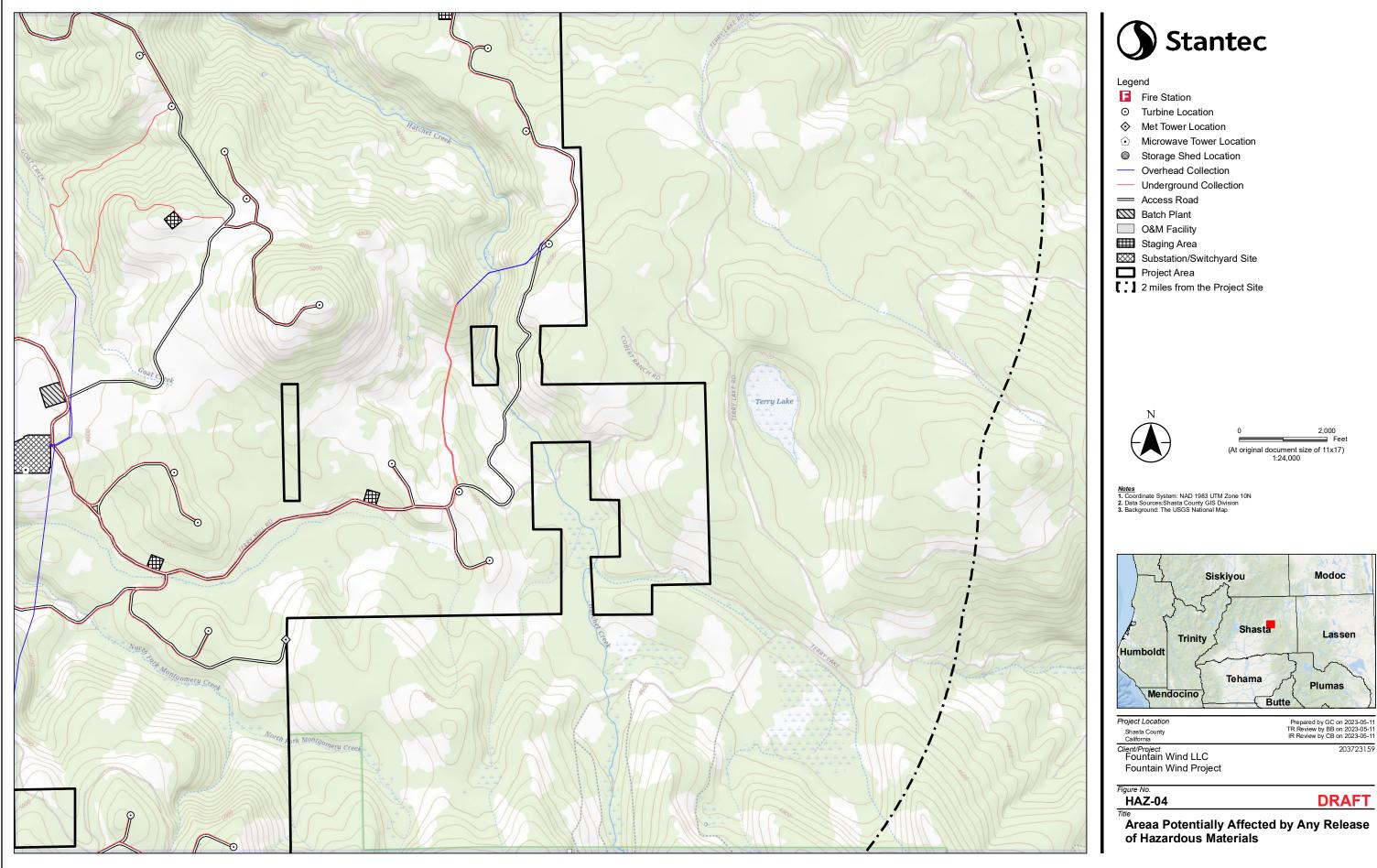
Client/Project Fountain Wind LLC

HAZ-04

DRAFT

Areaa Potentially Affected by Any Release of Hazardous Materials

Disclaimer: This document has been prepared based on information provided by others as cited in the Notes section. Stantec assumes no responsibility for data supplied in electronic format, and the recipient accepts full responsibility for verifying the accuracy and/or completeness of the data.



Disclaimer: This document has been prepared based on information provided by others as cited in the Notes section. Stantec has not verified the accuracy and/or completeness of this information and shall not be responsibility for data supplied in electronic format, and the recipient accepts full responsibility for verifying the accuracy and completeness of the data.

