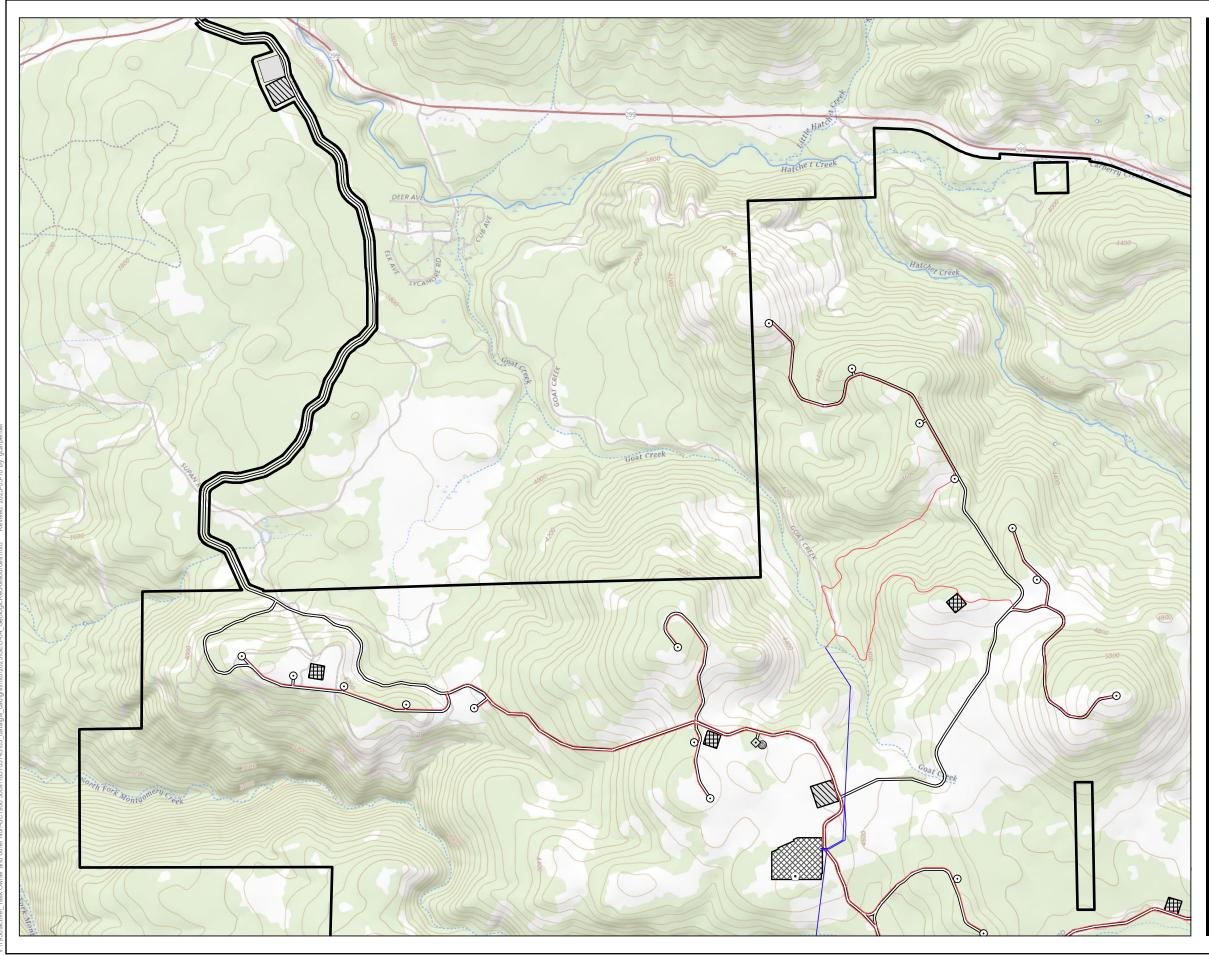
DOCKETED	
Docket Number:	23-OPT-01
Project Title:	Fountain Wind Project
TN #:	250100
Document Title:	GEO-04_Geologic_RecResources
Description:	N/A
Filer:	Caitlin Barns
Organization:	Stantec Consulting Services, Inc.
Submitter Role:	Applicant Consultant
Submission Date:	5/11/2023 11:13:40 AM
Docketed Date:	5/11/2023





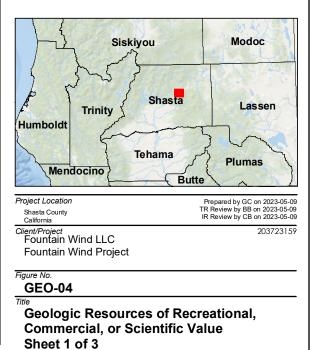


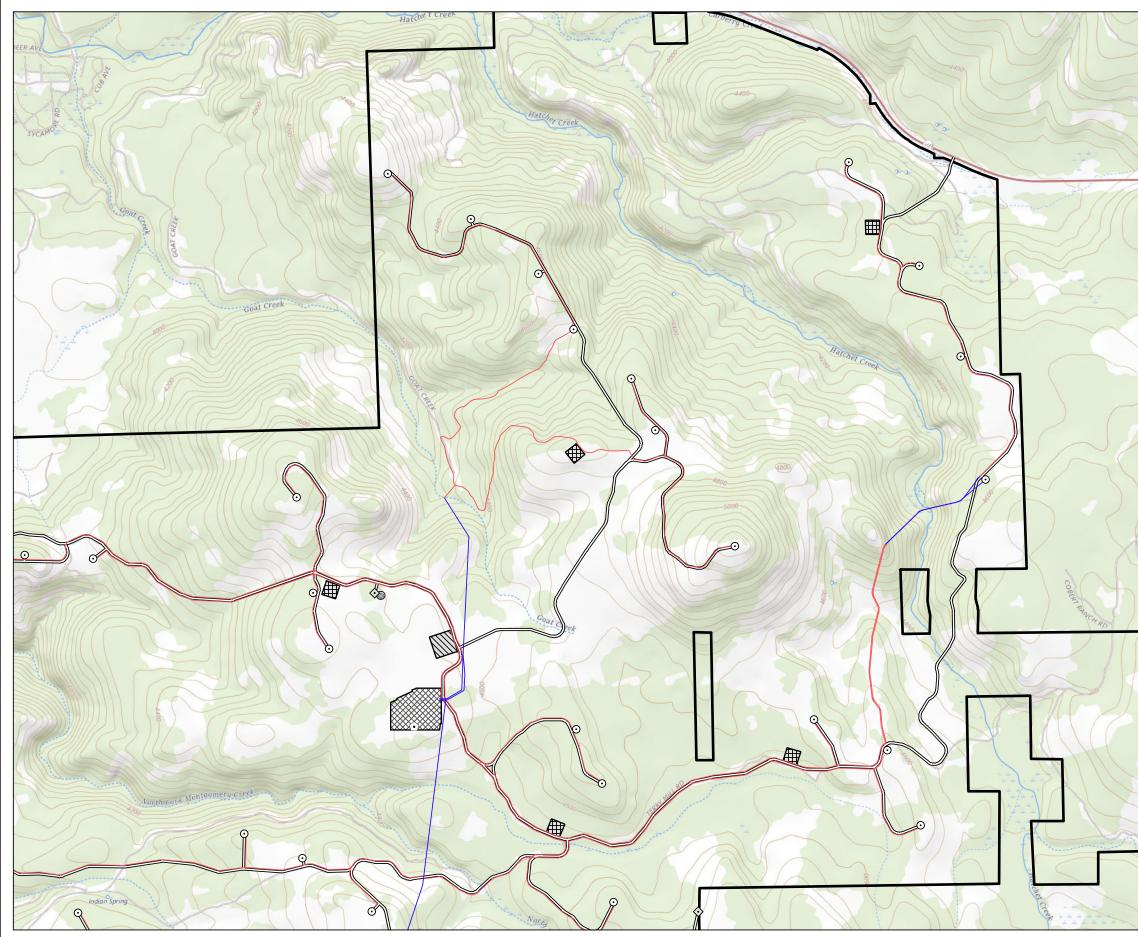
- Turbine Location
- Met Tower Location
- Microwave Tower Location
- Storage Shed Location
- ---- Overhead Collection
- Underground Collection
- Access Road
- Batch Plant
- O&M Facility
- Staging Area
- Substation/Switchyard Site
- Project Area
- California Protected Lands Database
- Lassen National Forest

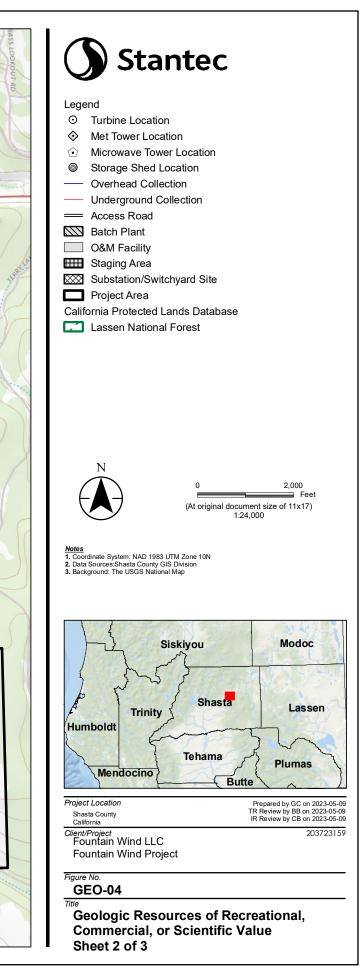


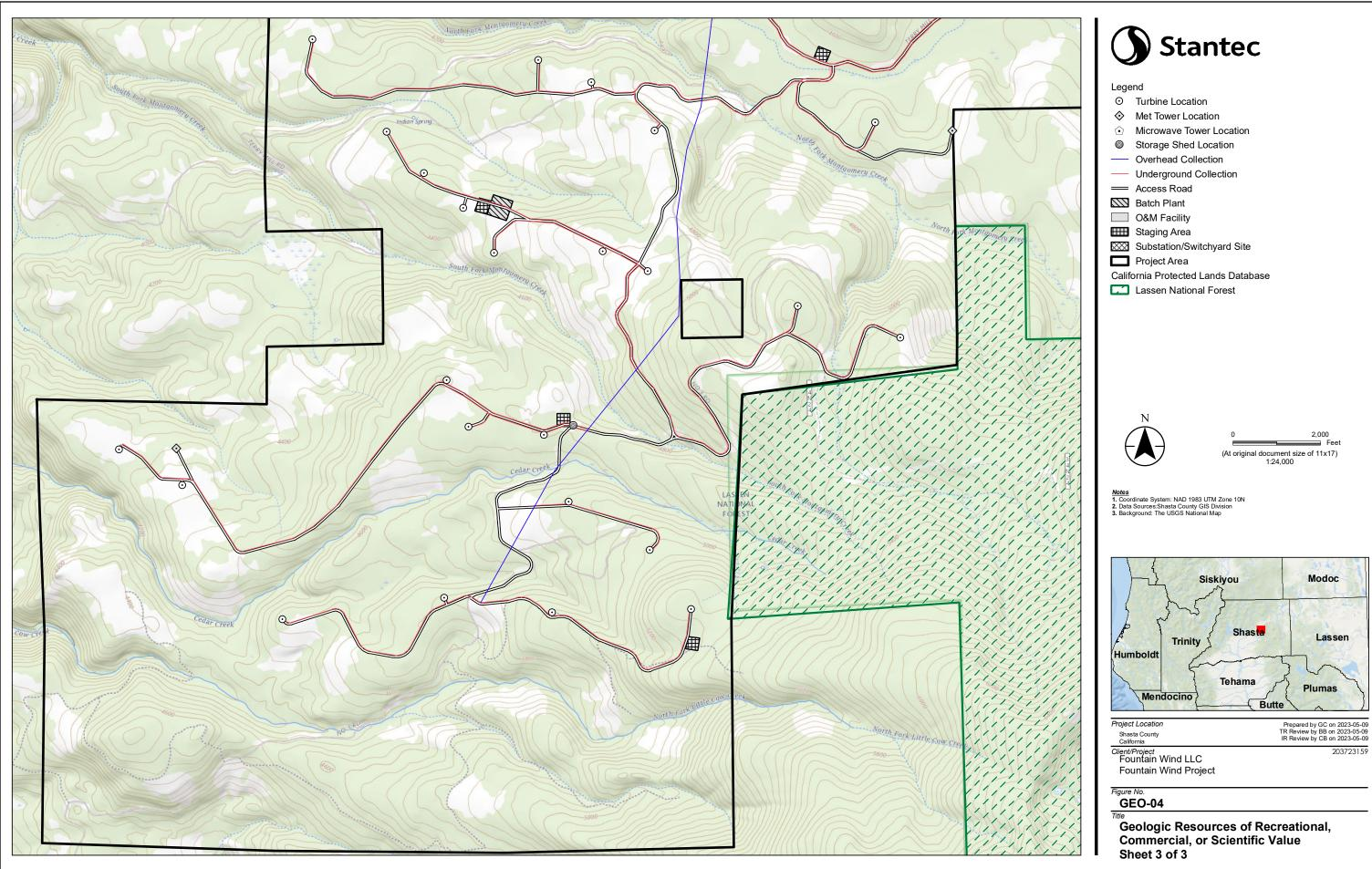
2,000 Feet (At original document size of 11x17) 1:24,000

Notes 1. Coordinate System: NAD 1983 UTM Zone 10N 2. Data Sources:Shasta County GIS Division 3. Background: The USGS National Map









Disclaimer: This document has been prepared based on information provided by others as cited in the Notes section. Stantec has not verified the accuracy and/or completeness of this information and shall not be responsibility for data supplied in electronic format, and the recipient accepts full responsibility for verifying the accuracy and/or completeness of the data.