DOCKETED						
Docket Number:	23-OPT-01					
Project Title:	Fountain Wind Project					
TN #:	318					
Document Title:	site characterization study					
Description:	A					
Filer:	Caitlin Barns					
Organization:	Stantec Consulting Services, Inc.					
Submitter Role:	Applicant Consultant					
Submission Date:	/4/2023 11:59:01 AM					
Docketed Date:	1/4/2023					

# SITE CHARACTERIZATION STUDY REPORT

# Fountain Wind Project Shasta County, California



Prepared for:

Pacific Wind Development, LLC

Prepared by:

### Quentin Hays, Andrea Chatfield and Erik Jansen

Western Ecosystems Technology, Inc. 2725 NW Walnut Boulevard Corvallis, Oregon 97330

January 2017



## EXECUTIVE SUMMARY

Pacific Wind Development, LLC (Pacific Wind) is considering development of a wind energy facility in northern California, referred to as the Fountain Wind Project (Project). The proposed Project encompasses approximately 32,600 acres (50.9 square miles [mi<sup>2</sup>]) of private land in central Shasta County. An initial Site Characterization Study (SCS), which identified potential environmental risks and considerations in the siting of the Project (previously referred to as the McCloud Wind Resource Area), was conducted in 2011 but never released. Since that time, Pacific Wind has refined the project boundary and layout in an effort to avoid potential impacts to environmentally sensitive resources. The objective of this revised SCS is to provide information needed to address questions posed under Tier 1 (Preliminary Site Evaluation) and Tier 2 (Site Characterization) of the United States Fish and Wildlife Service (USFWS) Land-Based Wind Energy Guidelines. The information contained herein reflects a desktop analysis of publicly available information that pertains to plants, animals, and habitat features, within the refined 2017 Project boundary, that may be important considerations during the initial stages of Project planning and development. Environmental resources within the Project boundary (Project Area) and the surrounding 2-mile (3.2-kilometer [km]) buffer (Evaluation Area) were examined through a search of existing data. In addition, an initial reconnaissance-level site visit was conducted in October, 2016, to provide additional cursory, baseline information on landscape and habitat features potentially important during Project development.

The dominant vegetation community within the Project and Evaluation Areas is early seral mixed coniferous forest (post-fire and unburned) with smaller amounts of mixed montane chaparral, logged areas, and mixed montane riparian forest/scrub. Late seral forest is lacking primarily due to effects from fire and management for timber production. Based on review of state and federal databases, no state- or federal-listed or candidate plant species are known to occur within the Project or Evaluation Areas, and only one listed plant species, slender Orcutt grass, is known to occur within 10 miles (16 km) of the Project Area; however, suitable vernal pool habitat appears absent from the Project Area and this species is unlikely to occur. Four plant species designated as rare or sensitive by the California Native Plant Society (CNPS) have been documented within the Project Area, and based on habitats present, several other CNPS-sensitive plants have at least some potential to occur. No sensitive habitats or sensitive river drainages are known to occur within the Project or Evaluation Areas, however, two sensitive habitats, alkali seep and northern interior cypress forest, have at least some potential to occur.

There are 17 diurnal raptor species, 11 owl species, and one vulture species that may occur in or near the Project Area at some point during the year. Of the raptor and vulture species with potential to occur within the Project Area, one species is state endangered (bald eagle), one species is state threatened (Swainson's hawk), three species are state fully protected (golden eagle, American peregrine falcon, and white-tailed kite), four species are state Species of Special Concern (SSC; northern harrier, northern goshawk, California spotted owl, and long-eared owl), and four species are maintained on the California Department of Fish and Wildlife's

(CDFW) watch list (Cooper's hawk, ferruginous hawk, merlin, prairie falcon, osprey, and sharpshinned hawk). Nesting habitat for forest-dependent raptor species is present within the Project Area.

Seventeen bat species have the potential to occur in and around the Project Area. The likelihood of occurrence for these species varies as most prefer habitat with particular characteristics during certain different life history stages (e.g., breeding, roosting, drinking, and migrating). Five of these species are considered California SSC by the CDFW including: pallid bat, spotted bat, Townsend's big-eared bat, western red bat, and western mastiff bat. None of these species are considered threatened or endangered by the USFWS.

The USFWS lists seven species protected by, or under review through, the Endangered Species Act with at least some potential (i.e., unlikely, possible, or likely) to occur in the Project Area: Yellow-billed cuckoo, gray wolf, Sierra Nevada red fox, western pond turtle, California red-legged frog, Shasta crayfish, and Valley elderberry longhorn beetle. Eight state listed or fully protected birds (American peregrine falcon, bald eagle, bank swallow, golden eagle, greater sandhill crane, Swainson's hawk, tricolored blackbird, and willow flycatcher), three state listed mammals (Sierra Nevada red fox, gray wolf, and California wolverine), one amphibian (Shasta salamander), and one invertebrate (Shasta crayfish) have at least some potential to occur in the Project Area. Additionally, 29 species designated as state SSC or watch list species have at least some potential to occur in the Project Area including 13 birds, nine mammals, five amphibians, one reptile, and one fish.

Based on this SCS, significant adverse impacts to species of concern are not anticipated; however, due to the potential for occurrence of some sensitive plant and wildlife species within the Project Area, it is recommended that Tier 3 site-specific studies be conducted to further refine potential risk assessments for these species. The following Tier 3 studies are recommended prior to construction in order to more clearly assess the potential risk to sensitive plants and wildlife: year-round large bird/eagle use surveys, small bird use surveys, raptor nest surveys with particular emphasis on bald and golden eagles, bat acoustic surveys, and a habitat assessment/rare plant survey. Additional species-specific surveys may be warranted following consultation with wildlife agencies and a more detailed habitat assessment.

## TABLE OF CONTENTS

EXECUTIVE SUMMARY	i
INTRODUCTION	1
STUDY AREA	3
METHODS	8
LAND COVER AND VEGETATION	
Special Status Plant Species	13
Slender Orcutt Grass	13
Sensitive Habitats	23
Wetlands and Riparian Areas	23
Vegetation Summary and Conclusions	26
WILDLIFE RESOURCES	26
Raptors	26
Species Likely to Occur in the Area	26
Potential Raptor Nesting Habitat	32
Areas of Potentially High Prey Density	32
Proposed California Condor Reintroduction in Northern California	32
Bird Migration	33
Migrating Raptors	33
Migrating Passerines	33
Breeding Birds	34
Important Bird Areas	34
USFWS Birds of Conservation Concern	35
USGS Breeding Bird Survey	35
Bats	
Species Likely to Occur in the Area	
Federal Listed Species	41
Yellow-billed Cuckoo	44
Gray Wolf	45
Sierra Nevada Red Fox	45
California Red-legged Frog	45
Western Pond Turtle	46
Shasta Crayfish	46
Valley Elderberry Longhorn Beetle	46

State Listed Species	.47
American Peregrine Falcon	.51
Bald Eagle	.51
Bank Swallow	.51
Golden Eagle	.52
Greater Sandhill Crane	.52
Swainson's Hawk	.52
Tricolored Blackbird	.53
Willow Flycatcher	.53
California Wolverine	.53
Shasta Salamander	.54
State Species of Concern and Watch List Species	.54
SUMMARY	.61
USFWS Land-Based Wind Energy Guidelines Tier 2 Questions	.63
CONCLUSION AND NEXT STEPS	.65
LITERATURE CITED	.68

## LIST OF TABLES

Table 1. Land use and habitat types present within the Fountain Wind Project Area and Evaluation Area.	10
Table 2. Federal listed plant species with potential for occurrence in or near the Fountain         Wind Project.	13
Table 3. State listed/rare and CNPS sensitive plant species with potential to occur in or near the Fountain Wind Project.	15
Table 4. State designated sensitive habitats and drainages occurring within 10 miles of the         Fountain Wind Project.	23
Table 5. Wetland types present within the Fountain Wind Project Area and Evaluation Area.Data were obtained from the USFWS National Wetlands Inventory (USFWS NWI 2016).	24
Table 6. Diurnal raptor species, owl species, and vulture species with potential to occur within the Fountain Wind Project.	29
Table 7. Bat species within potential to occur within the Fountain Wind Project.	38
Table 8. Summary of bat fatalities (by species) from wind energy facilities in North America	41



listed, candidate, or under review wildlife species with potential to occur Fountain Wind Project	42
listed or candidate wildlife species with potential to occur within the Wind Project	48
rnia species of special concern and watch list species with potential to ne Fountain Wind Project	55
ary of the potential for wildlife and plant conflicts in the proposed Fountain ject <sup>1</sup> ; VH = Very High, H = High, M = Moderate, and L = Low	62
nmended Pre-construction Wildlife and Botanical Studies for the Fountain	37

### LIST OF FIGURES

Figure	1. Location of the Fountain Wind Project in relation to the original 2011 project boundary (shaded areas; previously referred to as the McCloud Wind Resource Area)
Figure	2. Overview of the Fountain Wind Project Area and surrounding Evaluation Area
Figure	3. Major topographic and water features within the Fountain Wind Project Area and surrounding Evaluation Area
Figure	4. Digital elevation model of the Fountain Wind Project Area and surrounding Evaluation Area
Figure	5. Land cover within the Fountain Wind Project Area and Evaluation Area (USGS NLCD 2011)
Figure	6. Aerial photograph of the Fountain Wind Project Area and Evaluation Area with 1992 Fountain Fire boundary12
Figure	7. Records of previously-documented state sensitive plant species within the Fountain Wind Project
Figure	8. National Wetland Inventory map of the Fountain Wind Project Area and Evaluation Area (USFWS NWI 2016)25
Figure	9. Bald eagle records within 10 miles of the Fountain Wind Project (CNDDB 2017)28
Figure	10. Breeding Bird Survey (BBS) routes closest to Fountain Wind Project
Figure	11. Records of previously documented state sensitive wildlife species within the Fountain Wind Project and surrounding Evaluation Area60

#### LIST OF APPENDICES

- Appendix A. Photographs Taken During the Preliminary Site Visit to the Fountain Wind Project in October 2016
- Appendix B. Citations for Table 8 for Publicly Available Fatality Reports from Wind Energy Facilities in North America that have Reported Bat Fatalities

## INTRODUCTION

Pacific Wind Development, LLC (Pacific Wind) is considering development of a wind energy facility in central Shasta County, California referred to as the Fountain Wind Project (Project). Many wind energy developers now choose to utilize the United States Fish and Wildlife Service (USFWS) voluntary wind project development guidelines, which provide a template for a staged planning process when exploring a potential wind energy project. The Land-based Wind Energy Guidelines (WEG; USFWS 2012a) are intended to function in concert with the USFWS Eagle Conservation Plan Guidance (ECPG; USFWS 2013), and promote intentional tiered project development which strategically minimizes impacts to wildlife. This tiered approach includes: Tier 1 - Preliminary Site Evaluation; Tier 2 - Site Characterization; Tier 3 - Field Studies to Document Site Wildlife and Habitat and Predict Project Impacts; Tier 4 - Post-construction Studies to Document Impacts; Tier 5 - Other Post-construction Studies.

In 2011, prior to the release of the WEG, an initial Site Characterization Study (SCS), which identified potential environmental risks and considerations in the early siting of the Project (previously referred to as the McCloud Wind Resource Area), was prepared but never released. Since that time, Pacific Wind has refined the Project boundary and layout in an effort to avoid potential impacts to environmentally sensitive resources. The original 2011 project boundary in relation to the current (2017) Project boundary is illustrated in Figure 1. In late 2016, Pacific Wind contracted Western Ecosystems Technology, Inc. (WEST) to prepare a revised SCS to describe and evaluate environmental resources within the refined Fountain Wind Project (Project Area) and the surrounding 2-mile (mi; 3.2-kilometer [km]) buffer (Evaluation Area; Figure 2) to address questions posed under Tier 1 and Tier 2 of the WEG. The overall purpose of this revised SCS is to identify the biotic and abiotic environmental characteristics of the Project and Evaluation Areas, evaluate potential impacts to these resources from wind energy development, and inform whether additional environmental resource surveys or assessments are warranted. Identification of resource issues early in the planning process allows developers of wind energy facilities to identify, avoid, and minimize future problems which may occur.

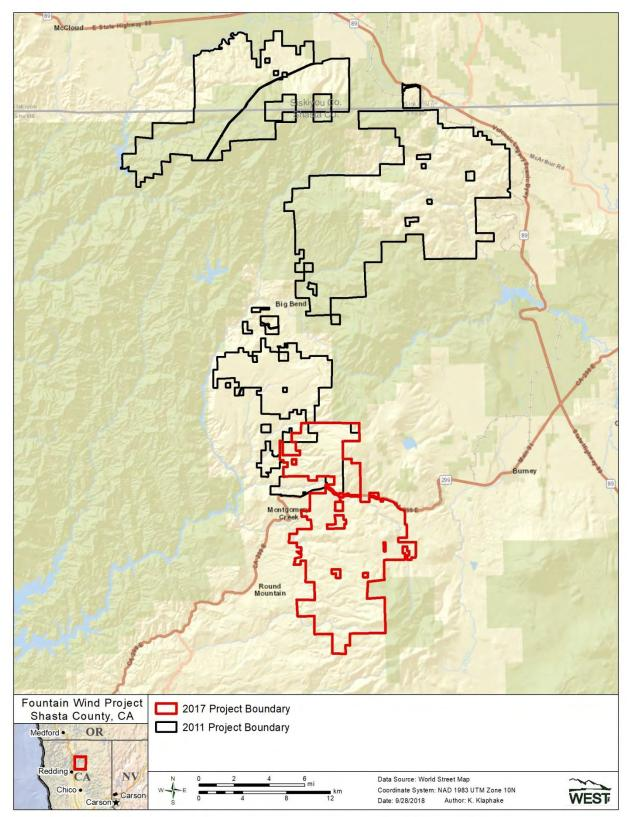


Figure 1. Location of the Fountain Wind Project in relation to the original 2011 project boundary (previously referred to as the McCloud Wind Resource Area).



## STUDY AREA

The Project Area currently encompasses approximately 32,600 acres (50.9 square miles [mi<sup>2</sup>]) within Shasta County in northern California west of the community of Burney and northeast of the larger community of Redding (Figure 2). The east-west running California State Route 299 bisects the northern portion of the Project Area, and the Hatchet Ridge Wind Farm (Hatchet Ridge), in operation since 2010, is located immediately to the north and east. The Lassen National Forest is located to the southeast of the Project Area is privately owned and actively managed for timber production.

The proposed Project falls within the Cascades Ecological Region (ecoregion; Griffith et al. 2016), which is a Level III ecoregion primarily covering parts of Oregon and Washington but also including a discontinuous land area near Mt. Shasta in California. This ecoregion is characterized by underlying volcanic rock strata and a physiography defined by recurring periods of glaciation. With high plateaus and valleys that trend east, this ecoregion includes steep ridges as well as both active and dormant volcanoes, and is marked by a generally mesic, temperate climate which supports productive coniferous forests. At higher elevations, subalpine meadows provide habitat for unique flora and fauna.

Topography within the Project Area is characterized by gently rolling hills that transition to relatively steep, low mountains, with elevations ranging from approximately 2,156 feet (ft; 657 meters [m]) in the southwestern corner of the Project Area to 6,814 ft (2,077 m) near Snow Mountain in the southeast (Figures 3 and 4). Significant waterways within the Project Area include the north and south forks of Montgomery Creek. The dominant vegetation community within the Project is Sierran mixed conifer forest; however, the structure and species composition of this community varies greatly with slope, aspect, elevation, and disturbance (e.g., fire and forest management). Dominant overstory species include a combination of white fir (*Abies concolor*), Douglas fir (*Pseudotsuga menziesii*), incense cedar (*Calocedrus decurrens*), ponderosa pine (*Pinus ponderosa*), sugar pine (*P. lambertiana*), and California black oak (*Quercus kelloggii*).

The site drains to the north and west into the Pit River and Sacramento River watersheds. A number of permanent and intermittent streams run throughout the Project Area, flowing primarily to the west and northwest. The primary drainages in the north are Hatchet Creek and Montgomery Creek (north and south forks), while Cedar Creek and Little Cow Creek drain the southern portions of the Project Area. Riparian vegetation along these creeks includes various willow species (*Salix* spp.), thinleaf alder (*Alnus incana* ssp. *tenuifolia*), several species of maple (*Acer* spp.), mountain dogwood (*Cornus nuttallii*), and California hazel (*Corylus cornata* var. *californica*). Soils within the Project Area are primarily composed of the Cohasset, Windy, McCarthy and Lyonsville-Jiggs series and range from stony to clay loams that have formed in



residuum weathered from volcanic rock (USDA Natural Resources Conservation Service [NRCS] 2017).

Modern land use of the Project Area is primarily management for timber production. Timber management and harvest operations are currently being conducted primarily within the southern half of the site. As such, the entire Project Area is essentially a managed forest system (see Figure 5). In late August, 1992, the Fountain Fire burned approximately 64,000 acres (100 mi<sup>2</sup>) in and around the Project, including an area encompassing the central half of the Project (see Figures 5 and 6). Post-fire management included salvage logging, site preparation, and planting in the year following the fire. Within 5 years of the fire, approximately 17 million seedlings were planted in areas previously supporting timber (Zhang et al. 2008). Species planted included ponderosa pine, Douglas-fir, and white fir at 10-ft (3.0-m) spacing, with incense cedar planted along stream buffers. To reduce competition for (tree) seedling establishment, growth regulator herbicides were applied in many areas that had been colonized by manzanita (*Arctostaphylos* spp.) and California-lilac (*Ceanothus* spp.; Zhang et al. 2008).



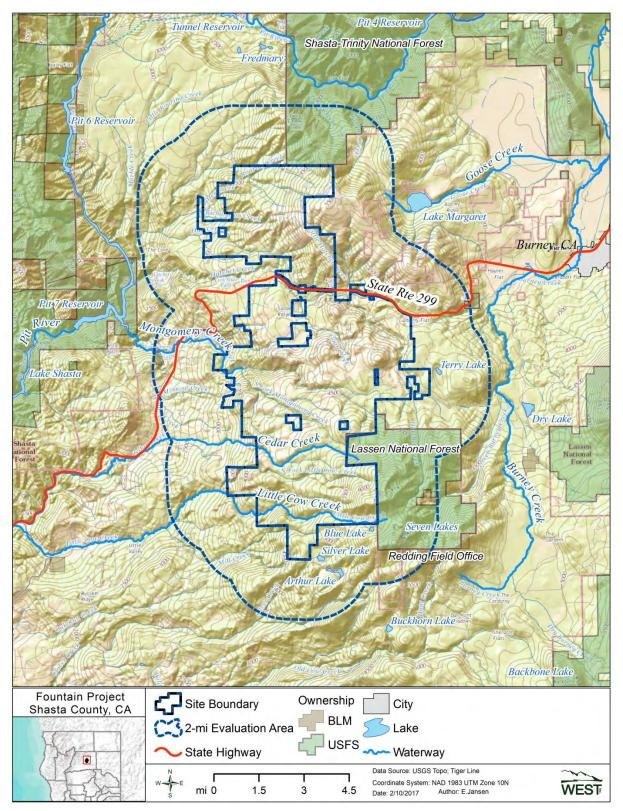


Figure 2. Overview of the Fountain Wind Project Area and surrounding Evaluation Area.

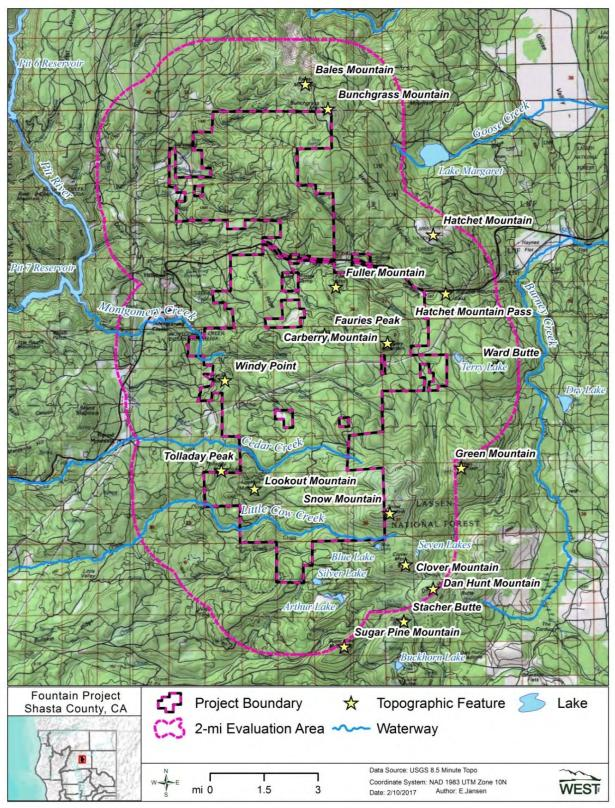


Figure 3. Major topographic and water features within the Fountain Wind Project Area and surrounding Evaluation Area.



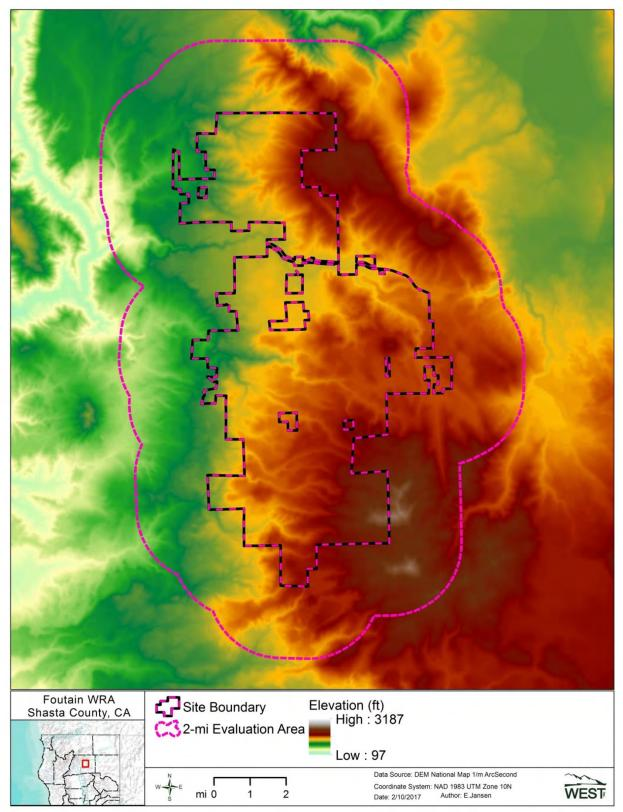


Figure 4. Digital elevation model of the Fountain Wind Project Area and surrounding Evaluation Area.



## **METHODS**

Environmental resources within the Project Area and surrounding Evaluation Area were examined through a search of existing publicly available data and an initial reconnaissance-level site visit. The initial site visit occurred October 19–21, 2016 and entailed a preliminary examination of the area from accessible public and private roads. Biological features and potential wildlife habitat surveyed during the site visit included plant communities, topographic and geological features, potential raptor nesting habitat, habitat for prey populations, and potential bat roosting and foraging habitat. However, due to the relatively late seasonal timing of the site visit, little information was gathered on plant communities. Photographs of the Project and Evaluation Areas are presented in Appendix A.

Published literature, field guides, and public data sets were among the resources reviewed to identify known environmental resources within the Project Area and Evaluation Area. The information presented in this analysis was obtained from the following sources:

- Previous (not released) SCS prepared in 2011 for an earlier version of the Project (referred to as the McCloud Wind Resource Area);
- Bat Conservation International (BCI) species accounts and range maps (BCI 2017);
- California Wildlife Habitat Relationships (CWHR) information system, life history accounts and range maps, maintained by the California Department of Fish and Wildlife (CDFW; CWHR 2017);
- California Natural Diversity Database (CNDDB), maintained by the CDFW, county-level species occurrence information (CNDDB 2017);
- California Native Plant Society's (CNPS) Online Inventory of Rare and Endangered Plants of California (CNPS 2017);
- List of Important Bird Areas (IBAs) by the National Audubon Society (Audubon 2017);
- USDA Soil Survey Geographic (SSURGO) data (NRCS 2017);
- U.S. Fish and Wildlife Service (USFWS) Critical Habitat designations (USFWS 2017a);
- USFWS National Wetland Inventory (NWI) data (USFWS NWI 2016);
- USFWS county-level species occurrence information (USFWS 2017b);
- U.S. Geological Survey (USGS) regional Breeding Bird Survey (BBS) data (USGS 1999; Sauer et al. 2014);
- USGS National Land Cover Dataset (NLCD; USGS NLCD 2011); and
- USGS topographic maps and digital elevation data (USGS 2015, USGS DEM 2016).



WEST determined the likelihood a sensitive animal or plant species may occur within the Project by considering the species' range, habitat suitability within the Project, species' mobility, population size, and records of occurrence within or adjacent to the Project. Based on these factors, the likelihood of occurrence was defined for each sensitive species using the following categories:

- None Project outside the species known range, no suitable habitat within the Project, restricted mobility and small population size.
- Unlikely Project outside the species known range and suitable habitat appears absent within the Project; however, due to the species mobility and population size, species may occur within the Project during migration or other times of the year.
- Possible Project is located within the range of the species but contains marginal suitable habitat; species highly mobile and may occur year-round.
- Likely Project is located within the range of the species and contains suitable habitat; records of species occurrence in the surrounding area but absent from the Project.
- Occurs Records of species occurrence within the Project based on CNDDB data or other survey data.

## LAND COVER AND VEGETATION

The proposed Project Area encompasses 32,613 acres (50.96 mi<sup>2</sup>). According to the NLCD (USGS NLCD 2011), the dominant cover type within the Project Area is evergreen forest, covering 17,906.65 acres (27.98 mi<sup>2</sup>), or 54.9% of the Project Area (Table 1; Figure 5). A further 38.3% of the Project Area is composed of shrub/scrub (12,501.61 acres [19.53 mi<sup>2</sup>]), and 4.5% of herbaceous land cover types (1,478.82 acres [2.21 mi<sup>2</sup>]). The remaining 2.2% of the Project Area is covered by small amounts of deciduous forest (334.85 acres [0.52 mi<sup>2</sup>]), barren land (194.63 acres [0.30 mi<sup>2</sup>]), mixed forest (91.14 acres [0.14 mi<sup>2</sup>]), developed lands (80.04 acres [0.13 mi<sup>2</sup>]), emergent wetlands (20.40 acres [0.03 mi<sup>2</sup>]), and cultivated cropland (5.29 acres [0.01 mi<sup>2</sup>]; Table 1; Figure 5).

The Evaluation Area encompasses 95,199 acres (148.75 mi<sup>2</sup>). Composition of the Evaluation Area is generally similar to that of the Project Area with evergreen forest, scrub/shrub, and herbaceous cover types composing the majority of the land cover (59.2%, 32.1%, and 4.8%, respectively; Table 1; Figure 6). The Evaluation Area does contain small amounts of open water (78.47 acres [0.12 mi<sup>2</sup>]), medium and high intensity developed lands (24.26 acres [0.04 mi<sup>2</sup>]), and woody wetlands (9.14 acres [0.01 mi<sup>2</sup>]) that are not present within the Project Area.



	Proje	ct Area	Evaluation Area*		
Cover Type	Acres	Percent (%)	Acres	Percent (%)	
Evergreen Forest	17,906.65	54.9	56,356.78	59.2	
Shrub/Scrub	12,501.61	38.3	30,523.34	32.1	
Herbaceous	1,478.82	4.5	4,599.68	4.8	
Deciduous Forest	334.85	1.0	1,560.33	1.6	
Barren Land	194.63	0.6	380.61	0.4	
Mixed Forest	91.14	0.3	408.03	0.4	
Developed, Open Space	73.20	0.2	947.35	1.0	
Emergent Herbaceous Wetlands	20.40	0.1	85.26	0.1	
Developed, Low Intensity	6.84	< 0.1	71.73	0.1	
Cultivated Crops	5.29	< 0.1	154.07	0.2	
Open Water	-	-	78.47	0.1	
Developed, Medium Intensity	-	-	15.79	< 0.1	
Woody Wetlands	-	-	9.14	< 0.1	
Developed, High Intensity	-	-	8.47	< 0.1	
Total	32,613.43	100	95,199.05	100	

Table 1. Land	use and	habitat	types	present	within	the	Fountain	Wind	Project	Area	and
Evaluati	ion Area.			-					-		

Data obtained from USGS NLCD, compiled from satellite imagery (USGS NLCD 2011). \*Project Area plus surrounding 2-mile buffer.



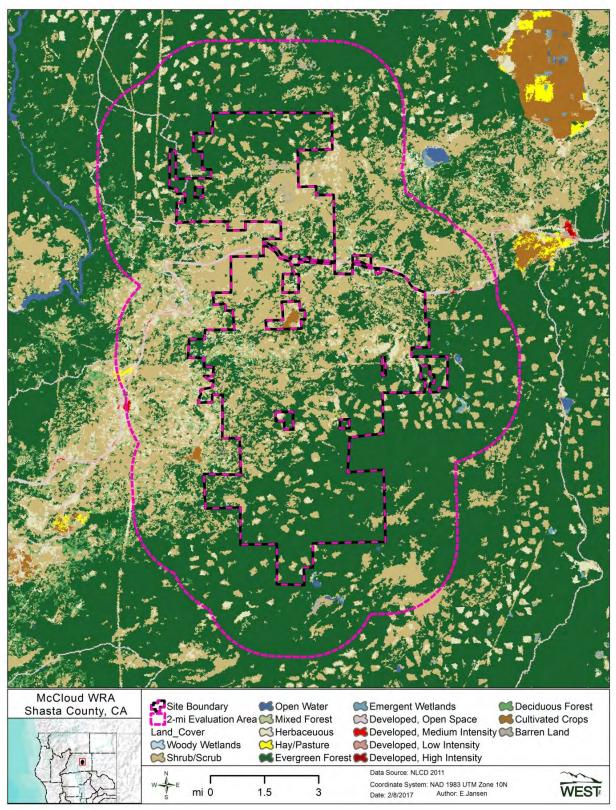


Figure 5. Land cover within the Fountain Wind Project Area and Evaluation Area (USGS NLCD 2011).

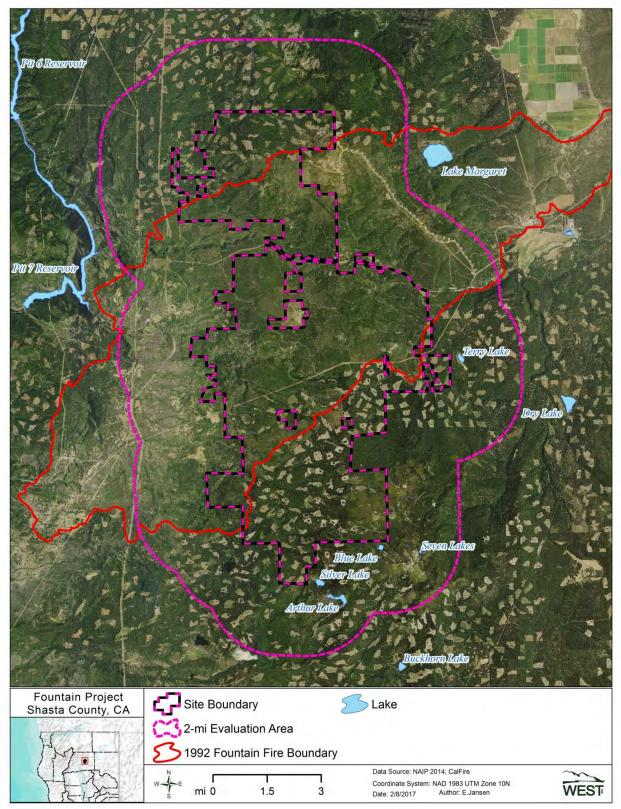


Figure 6. Aerial photograph of the Fountain Wind Project Area and Evaluation Area with 1992 Fountain Fire boundary.



### **Special Status Plant Species**

Plants can be directly impacted by wind energy facilities due to loss of individuals or populations from construction and habitat alteration. Based on data from the CNPS, 191 plant species that occur in Shasta County are considered sensitive. The extensive listing of rare plants was narrowed through cross-reference of databases (CNPS 2017, CNDDB 2017, USFWS 2017b) and identification of range of occurrence, habitat types, and elevational ranges for the Project Area. Based on this review, two federal-listed plant species were identified with at least some potential to occur within the Project Area: Greene's tuctoria (*Tuctoria greenei*) and slender Orcutt grass (*Orcuttia tenuis*; Table 2). However, based on the absence of vernal pools and open grasslands within the Project Area, these species are unlikely to occur. Federally designated critical habitat for slender Orcutt grass is located approximately 6.0 miles (9.7 km) north of the Project Area. This species is discussed in more detail below. No federal-listed or candidate plant species are known to occur within the Project Area or Evaluation Area.

At the state level, based on review of the CNDDB and CNPS databases, 61 state-listed or rare, or CNPS sensitive plants with at least some potential to occur within the Project Area were identified (Table 3). Of these 61 special status plant species, four have been documented within the Project Area: Butte County morning-glory (*Calystegia atriplicifolia* ssp. *buttensis*), rattlesnake fern (*Botrypus virginianus*), northern clarkia (*Clarkia borealis* ssp. *borealis*), and English Peak greenbriar (*Smilax jamesii*; Figure 7). These four species are designated as sensitive by the CNPS, and are tracked by the CNPS, but are not covered by state or federal management regulations.

Listed Species	Federal Status*	CA Endemic	Habitat Requirements	Potential for Occurrence within the Project Area
Greene's tuctoria <i>Tuctoria greenei</i>	E	Yes	Dry bottoms of vernal pools in open grassland; 30 – 1,070 m (98 – 3,510 ft)	<b>Unlikely.</b> Suitable vernal pool habitat absent
slender Orcutt grass Orcuttia tenuis	Т	Yes	Vernal pools	<b>Unlikely.</b> Suitable vernal pool habitat absent; CNDDB documents occurrence 6.0 miles (9.7 km) to the northeast of the site

Table 2. Federal listed plant species with potential for occurrence in or	near the Fountain Wind
Project.	

\*E: federally-listed endangered species; T: federally-listed threatened species Information from CNDDB 2017, USFWS 2017b

### Slender Orcutt Grass

An annual grass restricted to vernal pools, slender Orcutt grass is endemic to California and is listed as both a federal threatened and state endangered species (CNPS 2017, USFWS 2017b). Slender Orcutt grass can be found in valley grassland, foothill woodland, freshwater wetland, and wetland-riparian communities. It is threatened by agriculture, residential development, grazing, recreational activity, logging, fire, and non-native plant invasion (Calflora 2017). The species has not been documented within the Project or Evaluation Areas, and due to the

apparent lack of suitable vernal pool habitat, the species is unlikely to occur. The CNDDB lists occurrences of this species approximately 6.0 mi to the northeast of the Project Area, in the Goose Valley area (CNPS 2017). The USFWS has designated critical habitat for this species on the northeastern side of Goose Valley, approximately 6 miles from the Project (USFWS 2017a).

Species	State Status*	CNPS Status**	CA Endemic	Habitat Requirements         Potential for Occurrence within the           Project Area
Shasta ageratina Agertina shastensis		1B.2	Yes	Rocky, often carbonate sites; <b>Possible.</b> CNDDB documents species lower montane coniferous occurrence 10 miles west of site forest
vanilla-grass Anthoxanthum nitens ssp. nitens		2B.3	No	Meadows and seeps <b>Possible.</b> Suitable wetland habitat limited within site
Klamath manzanita Arctostaphylos klamathensis		1B.2	Yes	Chaparral and upper montane <b>Possible</b> . Suitable habitat present within and subalpine coniferous the site; CNDDB documents only 2 forests; rocky outcrops and slopes
marbled wild-ginger Asarum marmoratum		2B.3	No	Understory of lower montane <b>Possible</b> . Suitable habitat present within coniferous forests the site
northern spleenwort Asplenium septentrionale		2B.3	No	Chaparral and montane <b>Possible</b> . Suitable habitat present within coniferous forests; form the site grass-like tufts in granitic rock crevices
upswept moonwort Botrychium ascendens		2B.3	No	Lower montane coniferous <b>Unlikely.</b> Suitable habitat may be forests; grassy fields and woodlands near springs and creeks County
scalloped moonwort Botrychium crenulatum		2B.2	No	Lower montane coniferous <b>Possible</b> . CNDDB documents species forests; moist meadows occurrence three miles(five km) south near creeks; marshes of site
mingan moonwort Botrychium minganense		2B.2	No	Creek banks in mixed conifer <b>Unlikely.</b> Suitable habitat may be forests present within the site but no CNDDB occurrences reported from Shasta County
western goblin Botrychium montanum		2B.1	No	Creek banks in old-growth <b>Unlikely</b> . Suitable habitat may be coniferous forests present within the site but no CNDDB occurrences reported from Shasta County
northwestern moonwort Botrychium pinnatum		2B.3	No	Montane coniferous forests; in <b>Unlikely.</b> Suitable habitat may be meadows or along creek present within the site but no CNDDB banks occurrences reported from Shasta County

Table 3. State listed/rare and CNPS sensitive plant species with potential to occur in or near the Fountain Wind Project.



Species	State Status*	CNPS Status**	CA Endemic	Habitat Requirements         Potential for Occurrence within the           Project Area
rattlesnake fern Botrypus virginianus		2B.2	No	Streams; bogs and fens; lower <b>Occurs.</b> CNDDB documents species montane coniferous forest; meadows and seeps of site and locations to north and south of site
watershield Brasenia schreberi		2B.3	No	Freshwater marshes and <b>Possible.</b> Potentially suitable wetland swamps habitat limited within site; CNDDB documents presence seven miles east of site
long-haired star-tulip Calochortus longebarbatus var. longebarbatus		1B.2	No	Clay, mesic sites in Great <b>Possible.</b> CNDDB documents species Basin scrub, lower montane presence 3.5 miles (5.6 km) east of coniferous forest openings, site meadows and seeps
Callahan's mariposa lily Calochortus syntrophus		1B.1	Yes	Cismontane woodland; <b>Possible.</b> CNDDB documents species vernally mesic valley and foothill grassland site
Butte County morning-glory Calystegia atriplicifolia ssp. buttensis		4.2	Yes	Rocky, sometimes roadsides; <b>Occurs.</b> CNDDB documents species lower montane coniferous forest presence in northwestern portion of site and numerous locations to north and east of site
Castle Crags harebell Campanula shelteri		1B.3	Yes	In protected rock crevices in <b>Possible</b> , if suitable granitic rock granite; lower montane outcrops present coniferous forests
bristly sedge Carex comosa		2B.1	No	Marshes and swamps (lake <b>Possible.</b> Suitable wetland habitat margins); valley and foothill limited within site, but CNDDB grasslands documents species presence six miles (10 km) north of site
woolly-fruited sedge Carex lasiocarpa		2B.3	No	Bogs and fens; freshwater <b>Possible.</b> Potentially suitable wetland marshes and swamps, lake margins babitat limited within site; CNDDB documents presence six miles north of site
Shasta clarkia Clarkia borealis ssp. arida		1B.1	Yes	Cismontane woodlands <b>Possible.</b> CNDDB documents species presence seven miles to east of site
northern clarkia Clarkia borealis ssp. borealis		1B.3	Yes	Cismontane woodland; lower Occurs. CNDDB documents species montane coniferous forest occurrence near western boundary of site and at numerous locations to northeast

Table 3. State listed/rare and CNPS sensitive plant species with potential to occur in or near the Fountain Wind Project.



Species	State Status*	CNPS Status**	CA Endemic	Habitat Requirements         Potential for Occurrence within the           Project Area
silky cryptantha Cryptantha crinite		1B.2	Yes	Gravelly streambeds of <b>Possible.</b> CNDDB documents cismontane woodlands, occurrence 8.5 miles (13.7 km)south valley foothill grasslands, of site lower montane coniferous forests, and riparian forests
English sundew Drosera anglica		2B.3	No	Bogs and fens; meadows <b>Possible.</b> Suitable wetland habitat limited within site; CNDDB documents species presence seven miles to northeast of site
Oregon fireweed Epilobium oreganum		1B.2	No	Montane coniferous forests; in <b>Possible;</b> but suitable wetland habitat and near springs and bogs; limited within site sometimes on serpentine
Tracy's eriastrum Eriastrum tracyi	R	1B.2	Yes	Chaparral, cismontane <b>Possible</b> . Potential suitable habitat woodlands; gravelly shale within site; nearest known occurrence or clay, often in open areas is 20+ miles to northeast of site
blushing wild buckwheat Eriogonum ursinum var. erubescens		1B.3	Yes	Rocky sites within lower <b>Possible</b> . Suitable rocky habitat may be montane coniferous forest present within site and montane chaparral
Shasta limestone monkeyflower Erythranthe taylorii		1B.1	Yes	Openings, carbonate crevices <b>Possible.</b> Suitable rocky habitat may be and rocky outcrops of present within site cismontane woodlands and lower montane coniferous forest
Klamath fawn lily Erythronium klamathense		2.2	No	Meadows and seeps; upper <b>Possible.</b> Suitable wetland habitat montane coniferous forest limited within site
Shasta fawn lily Erythronium shastense		1B.2	Yes	Usually carbonate, rocky, <b>Possible.</b> Suitable habitat may be north-facing or shaded present within site slopes in cismontane woodland and lower montane coniferous forest
Butte County fritillary <i>Fritillaria eastwoodiae</i>		3.2	Yes	Chaparral, cismontane Likely. CNDDB documents species woodlands, lower montane coniferous forest; usually on dry slopes; serpentine, red clay or sandy soil

Table 3. State listed/rare and CNPS sensitive plant species with potential to occur in or near the Fountain Wind Project.



Species	State Status*	CNPS Status**	CA Endemic	Habitat Requirements         Potential for Occurrence within the           Project Area
Boggs Lake hedge-hyssop Gratiola heterosepala	E	1B.2	No	Freshwater marshes and <b>Unlikely.</b> Suitable wetland habitat very swamps, vernal pools; clay limited within site soils
Stebbins' harmonia Harmonia stebbinsii		1B.2	Yes	Chaparral and lower montane <b>Possible,</b> if ultramafic soils present coniferous forests; in within appropriate habitats on site ultramafic soils, often along roads
little hulsea Hulsea nana		2B.3	No	Alpine boulder and rock fields, <b>Unlikely.</b> Suitable habitat not present; subalpine coniferous forests; volcanic substrates nine (15 km) miles to east of site.
Castle Crags ivesia Ivesia longibracteata		1B.3	Yes	Crevices in granitic cliffs; lower <b>Possible</b> . Suitable cliff habitat may be montane coniferous forests present
Red Bluff dwarf rush Juncus leiospermus var. leiospermus		1B.1	Yes	Vernally mesic meadows and <b>Possible</b> . Suitable habitat present on seeps; valley and foothill grassland; vernal pools occurrence seven miles to northeast of site
Santa Lucia dwarf rush Juncus luciensis		1B.2	Yes	Vernal pools, ephemeral <b>Possible.</b> Suitable habitat present on drainages, wet meadows site; CNDDB documents occurrence five miles (eight km) to east of site
Cantelow's lewisia Lewisia cantelovii		1B.2	Yes	Mesic, granite; lower montane <b>Possible</b> . Suitable habitat may be coniferous forest; present within site cismontane woodland
Bellinger's meadowfoam Limnanthes floccosa ssp. bellingeriana		1B.2	No	Mesic; cismontane woodland; <b>Possible.</b> Suitable wetland habitat meadows and seeps limited within site
woolly meadowfoam Limnanthes floccosa ssp. floccosa		4.2	No	Vernally mesic; cismontane <b>Possible.</b> Suitable habitat present within woodland; valley and foothill grassland; vernal pools site; CNDDB documents occurrence 8.5 miles northeast of site
tufted loosestrife Lysimachia thyrsiflora		2B.3	No	Meadows and seeps; mesic; <b>Possible.</b> Suitable habitat present within upper montane coniferous site; CNDDB documents occurrence forest seven miles east of site
three-ranked hump moss Meesia triquetra		4.2	No	Bogs and fens; mesic; <b>Possible.</b> Suitable wetland habitat subalpine and upper limited within site montane coniferous forests

Table 3. State listed/rare and CNPS s	sensitive plant species with poten	itial to occur in or near the Fountain Wind Project.



Species	State Status*	CNPS Status**		Habitat Requirements Potential for Occurrence within the Project Area
broad-nerved hump moss <i>Meesia uliginosa</i>		2B.2	No	Moss on damp soil within <b>Possible.</b> Suitable wetland habitat meadows and seeps, bogs limited within site and fens, upper montane coniferous forest, and subalpine coniferous forest
Egg Lake monkeyflower Diplacus pygmaeus		4.2	No	Vernally mesic, streamsides, <b>Possible.</b> Potentially suitable habitat volcanic, clay present within site
Shasta snow-wreath Neviusia cliftonii		1B.2	Yes	Lower montane coniferous <b>Possible</b> . Suitable habitat present within forests, riparian woodlands; site; CNDDB documents occurrence shady, north-facing or six miles west of site sheltered canyons
slender Orcutt grass Orcuttia tenuis	E	1B.1	Yes	Vernal pools Unlikely. Suitable vernal pool habitat absent; CNDDB documents occurrence seven miles to northeast of site
Cascade grass-of-Parnassus Parnassia cirrata var. intermedia		2B.2	No	Rock serpentine soils; <b>Possible</b> . Suitable wetland habitat montane coniferous forests, limited within site meadows and seeps, bogs and fens; 780 – 1,980 m
thread-leaved beardtongue Penstemon filiformis		1B.3	Yes	Cismontane woodlands and <b>Possible.</b> Potential suitable habitat lower montane coniferous present within site forests; dry stony sites, grassy openings, and meadows
Scott Mountain howellanthus Howellanthus dalesianus		4.3	Yes	Subalpine, lower, and upper <b>Possible</b> , but suitable wetland habitat montane coniferous forest; limited within site meadows and seeps
Engelmann spruce Picea engelmannii		2B.2	No	Upper montane coniferous <b>Possible</b> . Potential suitable habitat on forest site; nearest CNDDB occurrence approximately 16 miles northeast of site
Sierra blue grass Poa sierra		1B.3	Yes	Lower montane coniferous <b>Possible.</b> Potential suitable habitat forests; shady, moist, rock present within site; CNDDB slopes; often in canyons documents occurrence six miles to west of site

Table 3. State listed/rare and CNPS sensitive plant species with potential to occur in or near the Fountain Wind Project.



Species	State Status*	CNPS Status**	CA Endemic	Habitat Requirements         Potential for Occurrence within the           Project Area
Modoc County knotweed Polygonum polygaloides ssp. esotericum		1B.1	Yes	Mesic; Great Basin scrub; <b>Possible.</b> Potential suitable habitat lower montane coniferous within site forest
Pacific fuzz wort <i>Ptilidium californicum</i>		4.3	No	Epiphytic on trees and <b>Possible</b> . Potential suitable habitat may decaying logs in lower and be present within site; CNDDB upper montane coniferous reports species occurrence within 10 forest miles (north) of site
marsh sckullcap Scutellaria galericulata		2B.2	No	Marshes and swamps of lower <b>Possible</b> . Suitable wetland habitat montane coniferous forests limited within site
Canyon Creek stonecrop Sedum obtusatum ssp. paradisum		1B.3	Yes	In crevices of exposed granite; <b>Possible</b> , if suitable exposed granite chaparral and coniferous habitat present forests; 1,060 – 1,860 m
long-stiped campion Silene occidentalis ssp. longistipitata		1B.2	Yes	Lower and upper montane <b>Possible</b> . Suitable habitat present within site; CNDDB documents occurrence within five miles to east and northeast of site
Klamath Mountain catchfly Silene salmonacea		1B.2	Yes	Openings, usually serpentine, <b>Possible.</b> Potential suitable habitat within lower montane within site coniferous forest
English Peak greenbriar Smilax jamesii		4.2	Yes	Streambanks and lake <b>Occurs.</b> CNDDB documents species margins; lower and upper presence at numerous locations in montane forest the north end of the Project
hairy marsh hedge-nettle Stachys pilosa		2B.3	No	Mesic sites in Great Basin <b>Unlikely.</b> Suitable scrub habitat not scrub present; CNDDB documents species presence four miles (six km) east of site
long-leaved starwort Stellaria longifolia		2B.2	No	Meadows and seeps, riparian <b>Possible.</b> CNDDB documents species woodlands presence seven miles to northeast of site
obtuse startwort <i>Stellaria obtusa</i>		4.3	No	Montane coniferous forests <b>Possible.</b> Potential suitable habitat and riparian woodlands; along streams or seeps site

 Table 3. State listed/rare and CNPS sensitive plant species with potential to occur in or near the Fountain Wind Project.



Species	State Status*	CNPS Status**	CA Endemic	Habitat Requirements Potential for Occurrence within the Project Area
Shasta huckleberry Vaccinium shastense ssp. shastense		1B.3	Yes	Acidic, mesic site; often on <b>Possible</b> . Suitable habitat may be streambanks; sometimes on rocky outcrops, seeps, roadsides, and disturbed areas within chaparral, lower montane and subalpine coniferous forest, and riparian forest
oval-leaved viburnum <i>Viburnum ellipticum</i>		2B.3	No	Chaparral, cismontane <b>Possible</b> . Potential suitable habitat woodlands, and lower montane coniferous forests approximately 16 miles southwest of site

Information from CNPS 2017, CNDDB 2017, USFWS 2017b.

\*E: State-listed endangered species; R: State-listed rare species (CNDDB 2017)

\*\*CNPS: California Native Plant Society rare species categories (CNPS 2001):

CNPS 1B.1: Plants seriously threatened in California and at a minimum rare elsewhere.

CNPS 1B.2: Plants fairly threatened in California and at a minimum rare elsewhere.

CNPS 1B.3: Plants not vey threatened in California and at a minimum rare elsewhere.

CNPS 2B.1: Plants seriously threatened in California but more common elsewhere

CNPS 2B.2: Plants fairly threatened in California but more common elsewhere.

CNPS 2B.3: Plants which are not very threatened in California and are more common elsewhere.

CNPS 3.2: Plants believed to be fairly threatened in California, but about which more information is needed.

CNPS 4.2: Fairly threatened plants with a limited distribution in California.

CNPS 4.3: Plants which are not very threatened but have a limited distribution in California.



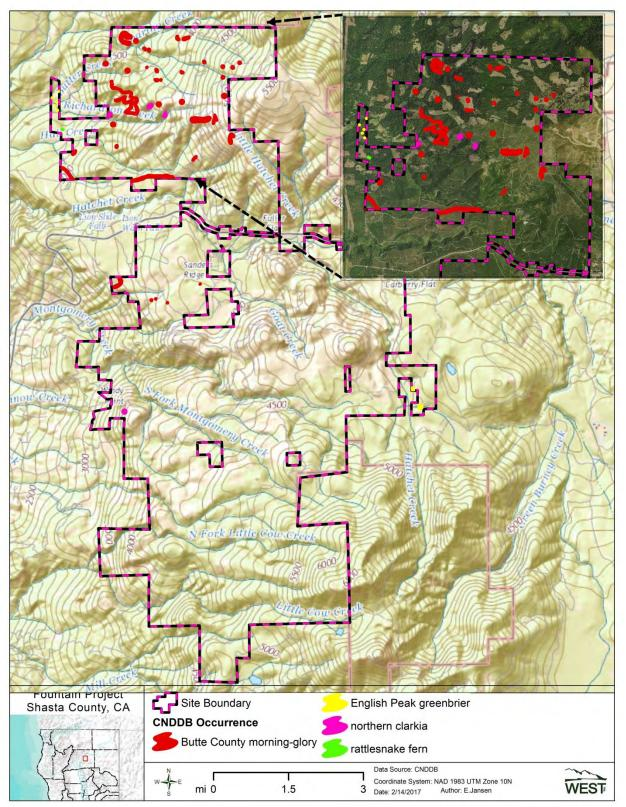


Figure 7. Records of previously-documented state sensitive plant species within the Fountain Wind Project.

#### Sensitive Habitats

The CNDDB (2017) identified three sensitive natural communities and one river drainage important to sensitive fish species within 10 miles of the Project Area (Table 4). The sensitive communities are: alkali seep, northern basalt flow vernal pool, and northern interior cypress forest. While none of these have been documented as occurring within the Project or Evaluation Areas, alkali seep and northern cypress forest have at least some potential to occur within the Project Area. The sensitive river drainage is the lower Pit River/Canyon River drainage, which was designated for the conservation of the hardhead (*Mylopharodon conocephalus*) and Tule perch (*Hysterocarpus traskii*). This section of the Pit/Canyon River is located approximately 2.5 miles (4 km) to the northwest of the Project Area and streams located within the Project Area are generally not suitable for these two fish species.

	-	Potential for Occurrence in
Habitats	Description	the Project Area
Alkali seep	Permanently wet or moist alkaline soils; scattered throughout the desert regions of California but less common in other areas	<b>Unlikely.</b> Closest occurrence in CNDDB is approximately 5.7 miles from southwest corner of Project Area
Northern basalt flow vernal pool	Occur in small depressions on top of massive basalt flows; pools fill and empty many times during the winter, and have extremely thin soils over the solid bedrock that prevents downward rainwater percolation	<b>None.</b> Vernal pool habitat absent from the Project Area; closest occurrence in CNDDB is 7 miles from the northeast corner of the Project.
Northern interior cypress forest	An open, fire-maintained scrubby "forest" dominated by one of several <i>Cupressus</i> species; typified by dry, rocky, sterile, often ultramafic soils, in mesic sites associated with montane coniferous forest	<b>Possible.</b> CNDDB identifies two sites within several miles, east and west of the Project Area
Drainages	Species of Interest	Potential for Occurrence in the Project Area
Lower Pit River/Canyon River	hardhead, Tule perch	<b>None.</b> Portion of river occurs approximately 2.5 miles to the west and north of Project Area; streams in Project Area generally not suitable for species of interest

 Table 4. State designated sensitive habitats and drainages occurring within 10 miles of the Fountain Wind Project.

Data obtained from CNDDB 2017

### Wetlands and Riparian Areas

Digital NWI data (USFWS NWI 2016) were assessed for the Project and Evaluation Areas. According to the NWI, only 2.0% of the Project Area is composed of wetland habitat (Table 5; Figure 8). Forested/shrub wetland is the dominant wetland type in the Project Area, composing 55.0% (351.24 acres [0.55 mi<sup>2</sup>]) of all wetland habitat. Riverine habitats compose a further

41.4% (263.90 acres [0.41 mi<sup>2</sup>]), and the remaining 3.1% of wetlands is composed of very small areas of emergent wetland (22.86 acres [0.04 mi<sup>2</sup>]) and pond (0.20 acres [less than 0.01 mi<sup>2</sup>]) habitat. A number of permanent and intermittent creeks run throughout the Project Area, flowing primarily to the west and northwest. The primary drainages in the north of the Project Area are Hatchet Creek and Montgomery Creek, while Cedar Creek and Little Cow Creek drain the southern portions of the site (Figure 4).

The Evaluation Area has a slightly smaller proportion of wetland habitat than the Project Area (1.3%) with forested/shrub wetland composing 50.7% (1,206.85 acres [1.89 mi<sup>2</sup>]), and riverine composing a further 30.8% (733.05 acres [1.15 mi<sup>2</sup>]; Table 5; Figure 8). The remaining 18.5% of wetlands are composed of smaller amounts of emergent wetlands (350.69 acres [0.55 mi<sup>2</sup>]) and pond habitat (91.19 acres [0.14 mi<sup>2</sup>]). At its closest points, the Pit River occurs about 2.5 miles (4.0 km) to the west of the Project and 2.5 miles to the north (Figure 8). Additionally, a small lake with associated emergent wetlands occurs approximately 2.5 miles to the northeast (Lake Margaret) and Goose Valley, with more extensive emergent wetlands, occurs approximately 5.0 miles (8.0 km) to the northeast of the Project (Figure 8).

 Table 5. Wetland types present within the Fountain Wind Project Area and Evaluation Area.

 Data were obtained from the USFWS National Wetlands Inventory (USFWS NWI 2016).

	Proje	ect Area	Evaluation Area	
Cover Type	Acres	Percent (%)	Acres	Percent (%)
Forested/Shrub Wetland	351.24	55.0	1,206.85	50.7
Riverine	263.90	41.4	733.05	30.8
Emergent Wetland	22.86	3.5	350.69	14.7
Pond	0.20	0.1	91.19	3.8
Total	638.20	100	2,381.78	100

Data obtained from NWI database (USFWS NWI 2016).

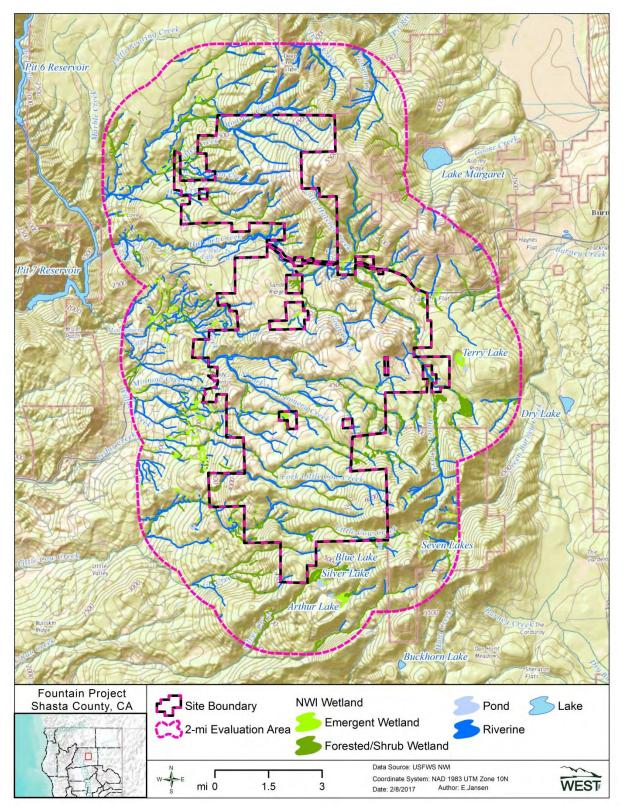


Figure 8. National Wetland Inventory map of the Fountain Wind Project Area and Evaluation Area (USFWS NWI 2016).

### Vegetation Summary and Conclusions

The primary vegetation community within the Project Area is mixed conifer forest, a large portion (59%) of which burned in the 1992 Fountain Fire and is currently in a state of post-fire regeneration or succession. Smaller areas of mixed montane chaparral and logged areas (i.e., clear cuts) are scattered throughout both the Project and Evaluation Areas, and include the majority of remaining habitat. Riparian and wetland vegetation is present in the form of mixed montane riparian forest/shrub and riverine habitats, with much smaller areas of wet montane meadow and open water. Based on the NWI (USFWS NWI 2016), only 2.0% of the Project Area is classified as wetland habitat. No federal and/or state listed or candidate plant species are known to occur within the Project or Evaluation Areas; however one species, slender Orcutt grass (a federal threatened and state endangered species; CNPS 2017, CNDDB 2017, USFWS 2017b) is known to occur within 10 miles of the Project. Four CNPS sensitive species are also known to occur within the Project Area, and based on habitats present, there is potential for several other sensitive species to occur as well. Two sensitive habitats, alkali seep and northern cypress forest, have at least some potential to occur within the Project Area. A habitat assessment and rare/sensitive plant survey, as well as a Wetland and Waters of the U.S. survey, are recommended once the Project layout is determined.

## WILDLIFE RESOURCES

#### Raptors

#### Species Likely to Occur in the Area

Information on the distribution of diurnal raptors, owls, and vultures was collected from the CWHR System (CWHR 2017). Seventeen raptor species have the potential to occur in the Project and Evaluation Areas. In addition, one species of vulture, and 11 species of owl may occur (Table 8).

Of the 17 diurnal raptors with at least some potential to occur within the Project (Table 8), seven species are likely to breed within the Project and/or Evaluation Areas: American kestrel (*Falco sparverius*), bald eagle (*Haliaeetus leucocephalus*), Cooper's hawk (*Accipiter cooperii*), northern goshawk (*Accipiter gentilis*), osprey (*Pandion haliaetus*), red-tailed hawk (*Buteo jamaicensis*), and sharp-shinned hawk (*Accipiter striatus*). Golden eagle (*Aquila chrysaetos*), American peregrine falcon (*Falco peregrines*), and prairie falcon (*Falco mexicanus*) are considered uncommon permanent residents of the region; however, suitable nesting and foraging habitat is generally absent from the Project Area and these species are likely to occur only as uncommon visitors and/or migrants. Swainson's hawk (*Buteo swainsoni*), northern harrier (*Circus cyaneus*), and white-tailed kite (*Elanus leucurus*) likely breed in grassland, agricultural areas, and other open habitats adjacent to the Project Area and may also migrate through the area, but are unlikely to occur within the forested habitats which dominate the Project Area. Four additional species may occur as winter residents in the region: ferruginous hawk (*Buteo regalis*), merlin (*Falco columbarius*), red-shouldered hawk (*Buteo lineatus*), and rough-legged hawk (*Buteo* 



*lagopus*). Each of these species has the potential to occur within the Project Area; however, ferruginous and rough-legged hawks would more typically be found in open habitat in the surrounding landscape. Additionally, turkey vultures (*Cathartes aura*) may breed within the Project and Evaluation Areas.

Nine owl species potentially nest within the Project Area or surrounding area: barn owl (*Tyto alba*), barred owl (*Strix varia*), flammulated owl (*Otus flammeolus*), great horned owl (*Bubo virginianus*), long-eared owl (*Asio otus*), northern pygmy owl (*Glaucidium gnoma*), northern saw-whet owl (*Aegolius acadicus*), California spotted owl (*Strix occidentalis occidentalis*), and western screech-owl (*Megascops kennicottii*; Table 8). Additionally, short-eared owl (*Asio flammeus*) may be a permanent resident and breeder regionally, and burrowing owl (*Athene cunicularia*) may be a winter resident regionally but neither is likely to be found in the forested habitats of the Project or Evaluation Areas.

Both bald and golden eagles are protected under the Bald and Golden Eagle Protection Act (BGEPA; BGEPA 1940), and in California the bald eagle is a state endangered species and the golden eagle is a state fully-protected species (CDFW 2017). Currently, the relative level of eagle use of the Project Area is unknown; bald eagles are known to occur in the Project vicinity (CNDDB 2017). Year round eagle use surveys, consistent with the USFWS Eagle Conservation Plan Guidance (ECPG; USFWS 2013) and the WEG (USFWS 2012a), will help estimate the use of the Project Area by eagles and other raptor species. Of the non-eagle diurnal raptor and vulture species potentially occurring within the Project Area, one species is state threatened (Swainson's hawk), two species are state fully protected (white-tailed kite and American peregrine falcon), two species are state Species of Special Concern (SSC; northern harrier and northern goshawk), and six species are maintained on the CDFW's watch list (Cooper's hawk, ferruginous hawk, merlin, prairie falcon, osprey, and sharp-shinned hawk; CDFW 2017). Of the owl species potentially occurring within the Project Area, two species are considered state SSC: California spotted owl and long-eared owl (CDFW 2017).

At the Hatchet Ridge Wind Farm located immediately to the east of the Project Area, a total of three raptor fatalities (two red-tailed hawks and one sharp-shinned hawk) and one turkey vulture fatality were documented during two years of fatality monitoring at each of Hatchet Ridge's 44 turbines (Tetra Tech 2013a), providing insight into relative raptor use of an adjacent area.

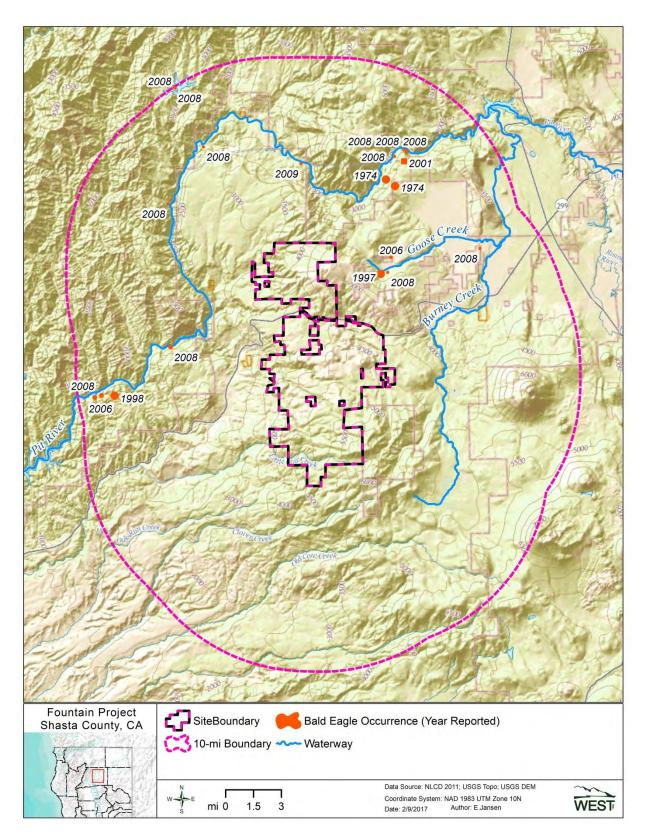


Figure 9. Bald eagle records within 10 miles of the Fountain Wind Project (CNDDB 2017).

Species	Habitat	Potential for occurrence within the Project Area
Raptors		
American kestrel Falco sparverius	Occurs in most open habitats in a variety of shrub and early successional forest habitats and forest openings; nests in cavities	
American peregrine falcon Falco peregrinus anatum	Uncommon resident and migrant; frequents bodies of water in open areas with cliff and canyons nearby for cover and nesting	I habitat generally absent from
bald eagle Haliaeetus leucocephalus	Permanent resident in California; requires large, old-growth trees or snags in remote, mixed stands near water; roosts communally in winter	but present in site vicinity
Cooper's hawk Accipiter cooperii	Dense stands of oak, deciduous riparian, or other forest habitats near water used most	<ul> <li>Likely. Likely breeder and year-round</li> <li>resident; observed during</li> <li>September site visits</li> </ul>
ferruginous hawk <i>Buteo regalis</i>	Winters throughout much of California; requires large, open tracts of grassland, sparse shrub or desert habitats for foraging	
golden eagle Aquila chrysaetos	Uncommon permanent resident and migrant throughout California; uses rolling foothills and mountainous terrain, open mountain slopes, and cliffs and rock outcrops	as transient or migrant within Project Area
merlin <i>Falco columbarius</i>	Frequents open habitats at low elevations near water and tree stands; favors coastlines, lakeshores, and wetlands	e resident and/or migrant
northern goshawk Accipiter gentilis	Prefers mid- and high-elevations, and mature, dense conifer forests	, <b>Occurs.</b> Number of historic observations within Project Area. Potential breeder and year-round resident
northern harrier <i>Circus cyaneus</i>	open rangelands, fresh and saltwater emergent wetlands; seldom found in wooded habitats	Project Area
osprey Pandion haliaetus	Associated strictly with large, fish- bearing waters primarily in pine and mixed-conifer forests; nests in large trees and snags near open water	s but present in site vicinity; may

 Table 6. Diurnal raptor species, owl species, and vulture species with potential to occur within the Fountain Wind Project.



Species	Potential for occurrence within th Habitat Project Area
prairie falcon Falco mexicanus	Nests in open terrain with <b>Possible.</b> May occur as transient of canyons, cliffs, escarpments, migrant; suitable foraging/nestin and rock outcrops; uses open habitat generally absent fror habitat for foraging (grassland, Project Area savannahs, rangelands, and desert scrub)
red-shouldered hawk <i>Buteo lineatus</i>	Dense riparian areas with adjacent <b>Possible.</b> Occurs regionally a edges, swamps, marshes, and wet meadows for hunting habitat generally not present withi the Project Area
red-tailed hawk <i>Buteo jamaicensis</i>	Nearly all habitats at all elevations <b>Likely.</b> Observed during site visits including grasslands, cropland, common permanent residen open brush habitats, and open breeder, and migrant woodlands
rough-legged hawk <i>Buteo lagopus</i>	Winters throughout much of <b>Possible.</b> May occur in as winte California; frequents open areas resident or migrant near riparian or other wooded habitats
sharp-shinned hawk Accipiter striatus	Breeds in fairly dense conifer and <b>Likely.</b> Potential breeder and yea broad-leaved forests; fairly round resident common migrant and winter resident throughout California except in areas with deep snow
Swainson's hawk Buteo swainsoni	Open desert, grassland, or <b>Possible.</b> Preferred habitat abser cropland containing scattered, but may occur as transient of large trees or small groves migrant within Project Area
white-tailed kite Elanus leucurus	Costal and valley lowlands; open <b>Unlikely.</b> Occurs regionally, but no stages of most habitats mainly in cismontane California, often near Project Area agricultural areas
Vultures	
turkey vulture <i>Cathartes aura</i>	Open stages of most habitats that <b>Likely.</b> Observed during site visits provide adequate cliff or large common summer resident an trees for nesting, roosting, and potential uncommon to rare winte resting resident
Owls	
barn owl <i>Tyto alba</i>	Occurs in open habitats including <b>Likely.</b> May occur as breeder an grassland, chaparral, riparian, year-round resident. and other wetlands; nests/roosts in trees, snags, and cavities in cliffs
barred owl <i>Strix varia</i>	Range has expanded into <b>Possible.</b> May occur as year-roun California in past 20 years; resident inhabits a variety of forest types including redwood ( <i>Sequoia</i> spp.), Douglas fir, and mixed- conifer

# Table 6. Diurnal raptor species, owl species, and vulture species with potential to occur within the Fountain Wind Project.

	Potential for occurrence within the
Species	Habitat Project Area
burrowing owl Athene cunicularia	Resident of open, dry grassland <b>Unlikely.</b> Winter resident regionally; and desert habitats and in open but unlikely to occur in forested stages of pinyon-juniper ( <i>Pinus</i> - habitats of Project Area <i>Juniperus</i> spp.) and pine habitats
California spotted owl Strix occidentalis occidentalis	In northern California, associated <b>Occurs.</b> Project Area located at edge with dense, old-growth, multi- layered mixed-conifer, redwood, and Douglas fir forests of range and high quality nesting/roosting habitat generally not present; may forage within or disperse through site; historical records of occurrence in Project Area (CDFG 2011a)
flammulated owl Otus flammeolus	Inhabits a variety of conifer <b>Likely.</b> Likely occurs as summer habitats from ponderosa pine to resident red fir forests with low to intermediate canopy closure
great horned owl Bubo virginianus	Uses a variety of forests with <b>Likely</b> . Likely breeder and year-round meadows and other openings resident of the Project Area from valley foothill hardwood to mixed conifer forest
long-eared owl Asio otus	Frequents dense, riparian and live <b>Possible.</b> May occur as breeder and oak ( <i>Quercus agrifolia</i> ) thickets year-round resident near meadow edges, and nearby woodland and forest habitats; also found in dense conifer stands at higher elevations
northern pygmy owl Glaucidium gnoma	Occurs in most forest habitats in <b>Likely.</b> Likely occurs as year-round California especially valley resident foothill hardwood, mixed conifer, valley foothill riparian, and montane riparian
northern saw-whet owl Aegolius acadicus	Common in mature riparian, oak, <b>Likely.</b> Likely occurs as year-round and mixed-conifer habitats with resident intermediate canopy closure
short-eared owl Asio flammeus	Found in open, treeless areas with <b>Unlikely.</b> Regional year-round or elevated sites for perching, and winter resident but not likely to occur dense vegetation for roosting in forested habitats of Project Area and nesting
western screech-owl Megascops kennicottii	Yearlong resident of open oak, <b>Likely.</b> Likely occurs as year-round pinyon-juniper, riparian, and resident mixed-conifer habitats; nests and roost in tree cavities

# Table 6. Diurnal raptor species, owl species, and vulture species with potential to occur within the Fountain Wind Project.



## Potential Raptor Nesting Habitat

Abundant nesting habitat for forest-nesting raptor species is present within the Project and Evaluation Areas. Those raptor species most likely to be found nesting within the Project's mixed conifer forest, based on habitat alone, are: Cooper's hawk, sharp-shinned hawk, northern goshawk, California spotted owl, flammulated owl, northern pygmy owl, and northern saw-whet owl. The Fountain Fire, which burned much of the central half of the Project Area in 1992, has limited the amount of nesting habitat for some forest-nesting species, but may be suitable for species preferring more open forest and scrub habitats (i.e., early seral) for nesting (e.g., American kestrel, red-tailed hawk, great horned owl, and western screech-owl). Nesting habitat for bald and golden eagles is generally absent from the Project Area; however, bald eagles likely nest within several miles of the Project Area at sites associated with larger rivers and water bodies.

## Areas of Potentially High Prey Density

Rodents (e.g., woodrats [*Neotoma* spp.], chipmunks, and squirrels), lagomorphs (e.g., snowshoe hare), and passerines (i.e., songbirds) are the prey categories most likely to occur within the Project Area. The numerous, scattered clear cuts within the Project and Evaluation Areas likely provide excellent edge habitat for these species and may provide a concentrated food source for some raptors. Fish are also prey for raptors such as osprey and bald eagles. However, larger rivers and streams preferred by these species are absent from the Project and Evaluation Areas.

# Proposed California Condor Reintroduction in Northern California

The California condor, which historically ranged throughout the western U.S., steadily declined throughout the 20<sup>th</sup> century and was close to extinction by the 1980's. The last known occurrence of a condor in northern California was in the early 20<sup>th</sup> century. In 1987, the last of the free-flying condors were taken into captivity. As a result of reintroduction efforts that began in southern California in 1992, the current range of the California condor includes California's southern coastal ranges from Big Sur to Ventura County, east through the Transverse Range and the southern Sierra Nevada, with other populations now occurring northern Baja California and in the Grand Canyon ecoregion in Arizona. The total populations in these areas now number more than 420 birds (USFWS 2016).

In early 2016 the USFWS initiated a formal agreement with the Yurok Tribe of Northern California, the National Park Service's Redwood National Park, California State Parks, and the Ventana Wildlife Society to assess the feasibility of releasing California condors in coastal northern California and southern Oregon with the idea that more widely dispersed populations will enhance recovery efforts. Public meetings are scheduled for January of 2017 and if approved, the reintroduction Plan could be initiated as early as 2018.

While the proposed reintroduction site, the Bald Hills of Redwood National Park, is located approximately 105 miles (169 km) west of the Project, the California condor is a wide-ranging



species known to cover up to 140 miles (225 km) in a day, particularly outside of nesting season. During breeding season, reproductive pairs typically fly less than 44 miles from the nest site (Snyder and Schmitt 2002). If reintroduction efforts are successful, the presence of condors in more inland portions of the state, including the Project Area, is a possibility; however, the likelihood of occurrence within the Project Area is not currently known. If the reintroduction plan is approved, reintroduced condors would be considered an experimental population, defined as members of a listed species that are geographically separate from other populations of the same species. It is unknown what designation this experimental condor population may be provided under the Endangered Species Act (ESA; ESA 1973) and the California Endangered Species Act (CESA; CESA 1984). An experimental population that is deemed nonessential may be subject to relaxed restrictions compared to other populations of the same species. Currently, the reintroduced condor population occurring in Arizona, Nevada, and Utah is designated as a nonessential experimental population (USFWS 2016).

## **Bird Migration**

The Project is located within the Pacific Flyway, a major north-south flyway for migratory birds which extends from Alaska to Patagonia and spans the western U.S. from the Pacific Ocean inland to the Rocky Mountains. The Project and Evaluation Areas contains stopover habitat (i.e., habitat where migratory species may stop to rest, drink, and refuel) for raptors, songbirds, waterfowl, and shorebirds in the form of forest, grassland, shrub-scrub, and smaller areas of riparian and wetland habitat.

## Migrating Raptors

Several factors influence the migratory paths of raptors; one of the most significant influences is geography. Ridgelines and the shorelines of large bodies of water are used by migrating raptors because they provide conditions necessary for energy-efficient travel over long distances (Liguori 2005) and serve as navigational aids. For these reasons, raptors tend to follow corridors or pathways along prominent ridges with defined edges or along shorelines during migration. While it is certain that raptors migrate through the Project Area, higher, north-south trending ridgelines are generally east of the Project Area. There does not appear to be any specific features in the Project or Evaluation Areas that would concentrate or funnel raptors during migration. Additionally, there are no significant open river corridors or large lakes within the Project or Evaluation Areas that would attract or concentrate raptor movements. At its closest point, the Pit River runs approximately 0.5 miles to the west and north of the Evaluation Area and Lake Margaret lies approximately 0.5 miles to the east of the Evaluation Area (see Figure 3).

# Migrating Passerines

Passerines are by far the most abundant bird group in most terrestrial ecosystems (NRC 2007). In inland areas, it is generally assumed that nocturnal migrating passerines move in broad fronts rather than along specific topographical features (Gauthreaux et al. 2003, NRC 2007). Many species of songbirds migrate at night and may collide with tall man-made structures, though no

large mortality events on the scale of those observed at communication towers (National Wind Coordinating Collaborative [NWCC] 2004) have been documented at wind energy facilities in North America. Based on the two-year fatality monitoring study conducted at Hatchet Ridge, seasonal avian mortality was observed to be low (Tetra Tech 2013a). During the first year of monitoring (2010-2011) a total of 30 songbird fatalities were documented with 23 of the fatalities (77%) found during the spring and fall migration period. During the second year of study (2011-2012), nine songbird fatalities were documented with five of the fatalities (56%) recorded during the spring and fall (Tetra Tech 2013a). It should be noted that many of the songbird fatalities found at Hatchet Ridge were resident species, rather than nocturnal migrants, and increased mortality in spring may simply reflect a general increase in avian activity. The results of the Hatchet Ridge fatality study suggest generally low risk to passerines and no disproportionate impacts to nocturnal migrants at the Project.

## Breeding Birds

## Important Bird Areas

The Audubon Society has identified Important Bird Areas (IBAs) throughout the Western Hemisphere that provide essential habitat for birds (Audubon 2017). These IBAs include sites for breeding, wintering, and migrating birds and can range from only a few acres to thousands of acres in size. There are no identified IBAs within 20 miles of the Project Area. The closest IBAs to the Project are the Fall River Valley IBA, located 20 miles (32 km) to the northeast, and the Upper McCloud IBA located 28 miles (45 km) to the north-northwest. These two IBAs are discussed below.

The Fall River Valley IBA is formed by the Pit and Fall Rivers. This is an area of transition between the Cascade Mountains and the Modoc Plateau, resulting in important habitat diversity including mixed oak-coniferous forest, oak-dominated chaparral, and large, shallow lakes with extensive marshy borders (Audubon 2017). This 54,000 acre (84 mi<sup>2</sup>) site supports a high diversity of ducks and shorebirds, including breeding sandhill cranes (*Grus canadensis*). Thousands of ducks and geese over-winter here, and the site provides a staging area for migrating species such as the cackling Canada goose (*Branta hutchinsii*), a rare subspecies. The Pit and Fall rivers support large populations of breeding and wintering bald eagles and osprey and the open valley provides important winter foraging habitat for raptors. Swainson's hawks, long-billed curlews (*Numenius americanus*), burrowing owls, black swifts (*Cypseloides niger*), and tricolored blackbirds (*Agelaius tricolor*) are known to nest in the valley, while bank swallows (*Riparia riparia*), a state threatened species (CDFW 2017), are known to nest along the Pit River (Audubon 2017). The majority of this area is privately owned and used for grazing and irrigated agriculture although there are two state parks within the valley.

The Upper McCloud River IBA is located southeast of Mt. Shasta in Siskiyou County and supports a diverse breeding bird community representative of the Cascade Mountain ecoregion. This IBA encompasses 835 acres (1.3 mi<sup>2</sup>) of extensive riparian and wetland habitat supporting populations of species dependent upon these habitats. The site is notable for a large population of breeding willow flycatchers (*Empidonax traillii*), a state endangered species (Audubon 2017,



CDFW 2017). The land is primarily managed by the USDA Forest Service, with some private inholdings.

## USFWS Birds of Conservation Concern

The USFWS lists 11 birds of conservation concern within the Sierra Nevada Bird Conservation Region (USFWS 2008). These species do not receive special protection unless they are also listed by the USFWS under the ESA (1973) or by the CDFW, but have been identified as vulnerable to population declines in the Conservation Region by the USFWS. Of these, four species are diurnal raptors or owls (bald eagle, American peregrine falcon, flammulated owl, and spotted owl) and have the potential to occur within the Project Area (see Raptors section above). The remaining seven species on the list also have at least some potential to occur within the Project Area. These species include: black swift (*Cypseloides niger*), calliope hummingbird (*Stellula calliope*), Cassin's finch (*Carpodacus cassinii*), Lewis's woodpecker (*Melanerpes lewis*), olive-sided flycatcher (*Contopus cooperi*), Williamson's sapsucker (*Sphyrapicus thyroideus*), and willow flycatcher. The willow flycatcher is listed as a state endangered species (CDFW 2017), and while high quality nesting habitat for the species appears to be absent from the Project Area, there is potential for individuals to migrate through the area. Both black swift and olive-sided flycatcher are also state SSC (CDFW 2017).

## USGS Breeding Bird Survey

The closest USGS BBS (USGS 1999) routes to the Project are the Hat Creek Route, which starts 12 miles (19 km) to the east of the Project Area and extends southward, and the Shasta Lake Route, which is located 13 miles (21 km) northwest of the Project Area (Figure 10). Breeding bird survey routes are 24.5 miles (39.4 km) long and consist of 50 stations distributed along the length of the route where three minute counts are conducted (USGS 2001). Information gathered from the survey allows some indication of species that may use the Project Area and surrounding region either transiently or for breeding habitat during the summer.

The Hat Creek route has been monitored for 37 years between 1973 and 2013, while the Shasta Lake route has been monitored for 36 years between 1972 and 2012 (Sauer et al. 2014). A total of 144 unique species were observed along these two routes including 15 vulture or raptor species (turkey vulture, osprey, bald eagle, northern harrier, sharp-shinned hawk, Cooper's hawk, northern goshawk, red-shouldered hawk, red-tailed hawk, golden eagle, American kestrel, (American) peregrine falcon, western screech-owl, great horned owl, and northern pygmy owl; Sauer et al. 2014). The most common species seen along these BBS routes, with an average of more than 30 individuals sighted per year, are: cliff swallow (*Petrochelidon pyrrhonota*), black-headed grosbeak (*Pheucticus melanocephalus*), mountain chickadee (*Poecile gambeli*), western tanager (*Piranga ludoviciana*), orange-crowned warbler (*Vermivora celata*), spotted towhee (*Pipilo maculates*), black-throated gray warbler (*Setophaga nigrescens*), and acorn woodpecker (*Melanerpes formicivorus*). One state endangered species (bald eagle) and two state fully protected species (golden eagle and [American] peregrine falcon) have been observed along these routes (CDFW 2017). Additionally, nine state SSC (northern harrier, northern goshawk, olive-sided flycatcher, black swift, Vaux's swift [*Chaetura*]



*vauxi*], purple martin [*Progne subis*], yellow warbler [*Setophaga petechial*], yellow-headed blackbird [*Xanthocephalus xanthocephalus*], and yellow-breasted chat [*Icteria virens*]) and three state watch list species (osprey, Cooper's hawk, and sharp-shinned hawk) have also been observed (CDFW 2017). Seven species designated by the USFWS as species of conservation concern within the Sierra Nevada Region have been observed along these routes: bald eagle, (American) peregrine falcon, black swift, calliope hummingbird, Williamson's sapsucker, olive-sided flycatcher, and Cassin's finch (USFWS 2008, Sauer et al. 2014).

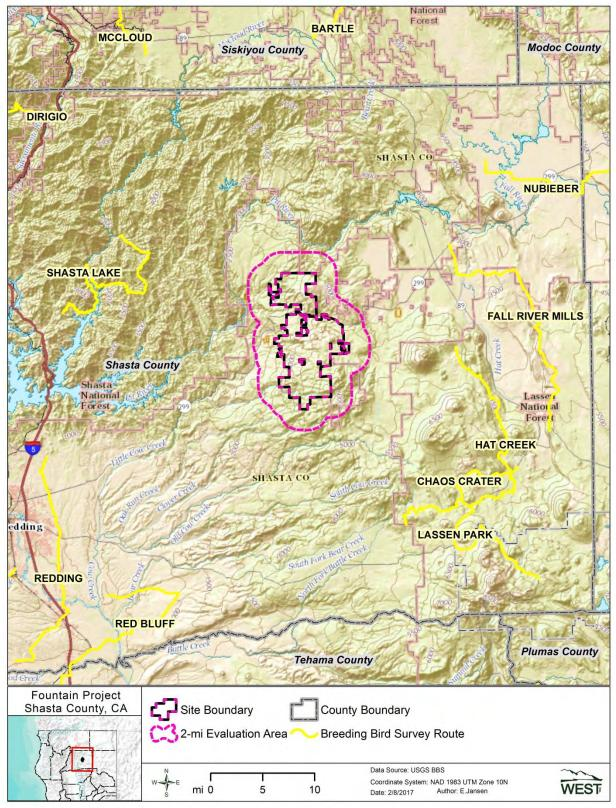


Figure 10. Breeding Bird Survey (BBS) routes closest to Fountain Wind Project.

#### Bats

#### Species Likely to Occur in the Area

Due to the lack of complete understanding of bat populations in North America, species and relative abundance of bats occurring within the Project Area are difficult to determine. Based on range maps and species accounts from BCI (2016) and the CWHR (2017), 23 species of bat are known to occur in California, with 17 species having an approximate range and habitat requirements that include the Project and Evaluation Areas (Table 7). All of these species would find suitable habitat within the Project Area, many for breeding, and have the potential to occur within the Project at some time during the year. Five bat species with potential to occur within the Project Area are designated as SSC by the CDFW (2017): Pallid bat (*Antrozous pallidus*), Townsend's big-eared bat (*Corynorhinus townsendii*), spotted bat (*Euderma maculatum*), western mastiff bat (*Eumops perotis*), and western red bat (*Lasiurus blossevillii*).

Species	Habitat	Potential for Occurrence in the Project Area
big brown bat Eptesicus fuscus	Found in all vegetation types; roosts in buildings and man-made structures	Likely. Year-round resident
Brazilian free-tailed bat <i>Tadarida brasiliensis</i>	Woodlands, mixed conifer forests; roosts in caves, mines, tunnels, crevices	<b>Likely.</b> Summer or year-round resident, however suitable roosting habitat appears limited
California bat <i>Myotis californicus</i>	Woodland and forest from sea level through mixed conifer; crevice roosting, buildings, under bark, caves and mines	<b>Likely.</b> May occur as year-round resident
canyon bat Parastrellus hesperus	Common in arid brushlands, grasslands, and woodlands; uncommon in conifer forests; roosts in rocky canyon walls and cliffs	<b>Unlikely.</b> Preferred desert scrub and grassland habitat not present within Project Area; roosting habitat absent
fringed bat <i>Myotis thysandodes</i>	Valley foothill hardwood and hardwood-conifer; 4,000-7,000 ft (1,219-2,134 m); roosts in caves, buildings, crevices, and mines	<b>Possible.</b> May occur as year- round resident; roosting habitat limited
hoary bat Lasiurus cinereus	Woodland and forest with dense foliage; solitary, tree-roosting species; long-distance migrant	<b>Likely.</b> Summer resident and migrant
little brown bat Myotis lucifugus	Mid- to high-elevation forests; roosts in buildings, trees, under rock or wood; limited by roost sites	Likely. Year-round resident
long-eared bat <i>Myotis evotis</i>		Likely. Year-round resident
long-legged bat <i>Myotis volans</i>	Woodland and forest habitats above 4,000 ft (1,219 m); roosts in rock crevices, buildings, tree bark	Likely. Year-round resident

#### Table 7. Bat species within potential to occur within the Fountain Wind Project.



Species	Habitat	Potential for Occurrence in the Project Area
pallid bat Antrozous pallidus	Woodlands, forests; roosts in caves, crevices, mines, hollow trees	<b>Possible.</b> May occur as year- round resident
silver-haired bat Lasionycteris noctivagans	Montane coniferous forest, valley foothill woodlands; roosts in hollow trees, snags, buildings, rock crevices, under bark; long-distance migrant	resident and migrant through Project Area. Historic records of occurrence within the Project Area
spotted bat Euderma maculatum	Grasslands, mixed conifer forests, sea level to 10,000 ft (3,048 m); prefers rock crevices, cliffs optimal	<b>Possible.</b> May occur as year- round resident; roosting habitat limited within Project Area
Townsend's big-eared bat Corynorhinus townsendii	All habitats except alpine and sub- alpine; caves, mines, tunnels, etc.; roosting sites most important limiting resource	<b>Possible.</b> May occur as year- round resident; roosting habitat limited within Project Area
western mastiff bat* <i>Eumops perotis</i>	Open semi-arid to arid habitats including conifer and deciduous woodlands; roosts in high rock crevices, cliffs, and tall buildings	<b>Possible.</b> May forage within Project Area year-round; roost sites appear to be absent
western red bat* <i>Lasiurus blossevillii</i>	Forests and woodlands from sea level up through mixed conifer forests; roosts primarily in trees; migratory	Likely. Summer resident and migrant
western small-footed bat <i>Myotis ciliolabrum</i>	Arid wooded and brushy uplands, sea level to 8,900ft (2,713 m); caves, buildings, mines, crevices, occasionally under bridges and bark	<b>Possible.</b> May occur as summer or year-round resident
Yuma bat Myotis yumanensis	Open forests and woodlands are preferred habitats; foraging closely tied to water sources; roosts in caves, buildings, mines, under bridges	<b>Possible.</b> May occur as year- round resident; open water foraging habitat limited within site

Table 7. Bat species within potential to occur within the Fountain Wind Project.

\* California Species of Special Concern (CDFW 2017)

Species list based on range maps and species accounts from BCI (2017) and CWHR (2017)

Bat fatalities at wind energy facilities were first noted during bird surveys in the early 1990s (Orloff and Flannery 1992). However, it was not until reports estimated high numbers of bat fatalities at sites in West Virginia (Kerns and Kerlinger 2004) and Tennessee (Fiedler 2004) that concern was elevated and alliances such as the Bats and Wind Energy Cooperative (BWEC) were established to determine the extent of bat mortality at wind power facilities and to develop solutions to the potential problem (Arnett 2007). The NRC published findings of the Committee on Environmental Impacts of Wind Energy Projects, whose task was to provide a comprehensive review of scientific literature pertaining to the effects of wind energy facilities on the local environment (NRC 2007). Bat casualties have been reported from most wind energy facilities where post-construction fatality data are publicly available. Reported estimates of bat mortality at wind energy facilities have ranged from 0.02 - 53.3 fatalities per megawatt (MW) per year (Arnett et al. 2008). Although some wind power facilities have comparatively high numbers of bat fatalities (Arnett et al. 2008), these figures may be underestimates due to relatively high



levels of scavenger removal rates (over 70 percent of bat carcasses removed within 24 hours) and low searcher efficiency, especially where vegetation is relatively high (Arnett 2005b). The small body size of bats also contributes to a lower detection rate compared to that of larger carcasses (e.g., raptors).

Studies conducted at other wind energy facilities have documented use of areas within and around the facilities by resident or breeding bats during the summer reproductive period. However, these species are rarely found as casualties at turbines (Johnson 2005). To date, most bat casualties at wind energy facilities are migratory species (e.g., hoary, silver-haired, and eastern red bats), which conduct relatively long fall migrations between summer roosts and wintering areas (Gruver 2002, Johnson et al. 2003b). For unknown reasons, bat mortality rates are disproportionately high during the fall compared with the spring migration period. However, it may be that tree-roosting bats fly at lower altitudes (AGL) during spring migration than during fall migration. For example, hoary bats fly 3 to 16 ft (1 to 5 m) above the ground while migrating through New Mexico in the spring, but apparently not in the fall (Cryan and Veilleux 2007). Similarly, a hoary bat collided with an aircraft above Oklahoma at an altitude of 8,000 ft (2,438 m) in October of 2001 (Peurach 2003), which may support the theory that bats generally fly at higher altitudes in the fall.

At least 19 bat species have been recovered during carcass searches or incidentally at wind energy facilities throughout the U.S. and of these, nine species are potential residents or migrants within the Project (Table 8). At the adjacent Hatchet Ridge site, a total of 42 bat fatalities were documented during two years of fatality monitoring from 2010 – 2012, for an estimated annual fatality rate of 5.13 bats/turbine/year for the first year of the study and 12.02 bats/turbine/year for the second year (Tetra Tech 2013a). Consistent with the trend observed at other western wind energy projects, the majority of bat fatalities found at Hatchet Ridge were migratory species, with the majority of fatalities found during the fall migration period. It is estimated that impacts to bats at the Project may be similar to that observed at Hatchet Ridge; however, due to an overall lack of knowledge regarding bat and wind turbine interactions, it is difficult to determine definitive risk to bats posed by development of the Project.



Common Name	Scientific Name	# Fatalities <sup>1</sup>	% Composition
hoary bat <sup>2</sup>	Lasiurus cinereus	5,498	36.6
eastern red bat	Lasiurus borealis	3,711	24.7
silver-haired bat <sup>2</sup>	Lasionycteris noctivagans	2,594	17.3
little brown bat <sup>2</sup>	Myotis lucifugus	1,038	6.9
tricolored bat	Perimyotis subflavus	644	4.3
big brown bat <sup>2</sup>	Eptesicus fuscus	582	3.9
Mexican free-tailed bat <sup>2</sup>	Tadarida brasiliensis	517	3.4
unidentified bat		326	2.2
unidentified <i>Myotis</i>	<i>Myotis</i> spp.	39	0.3
northern long-eared bat	Myotis septentrionalis	30	0.2
Seminole bat	Lasiurus seminolus	14	0.1
western red bat <sup>2</sup>	Lasiurus blossevillii	13	0.1
evening bat	Nycticeius humeralis	7	<0.1
big free-tailed bat	Nyctinomops macrotis	6	<0.1
unidentified free-tailed bat		3	<0.1
western yellow bat	Lasiurus xanthinus	3	<0.1
eastern small-footed bat	Myotis leibii	2	<0.1
Indiana bat	Myotis sodalis	2	<0.1
pocketed free-tailed bat	Nyctinomops femorosacca	2	<0.1
unidentified Lasiurus bat	Lasiurus spp.	2	<0.1
canyon bat <sup>2</sup>	Pipistrellus hesperus	1	<0.1
cave bat	Myotis velifer	1	<0.1
long-legged bat <sup>2</sup>	Myotis volans	1	<0.1
Total	19 species	15,036	100

#### Table 8. Summary of bat fatalities (by species) from wind energy facilities in North America.

<sup>1</sup> These are raw data and are not corrected for searcher efficiency or scavenging.

<sup>2</sup> Potential resident or migrant in the Project (Harvey et al. 1999, BCI 2016).

Cumulative fatalities and species from data compiled by Western EcoSystems Technology, Inc. from publicly available fatality documents (see Appendix B).

Additional notes on bat species and numbers:

Indiana bat fatalities in this table are also reported by USFWS (2010, 2011a). Five additional Indiana bat fatalities have been reported (USFWS 2011b, 2012b, 2012c; Pruitt and Okajima 2014), but as little additional data is available, they are not included in this summary of bats found as fatalities.

One long-eared bat (*Myotis evotis*) was an incidental fatality recorded at Tehachapi, California (Anderson et al. 2004), but was not part of a formal search and is not included above.

An additional 677 bat fatalities (evening bat, eastern red bat, hoary bat, tricolored bat, Mexican free-tailed bat, and unidentified bat) have been found in Texas (Hale and Karsten 2010), but the number of fatalities by species is not reported.

Canyon bat formerly known as western pipistrelle (*Pipistrellus hesperus*), and tricolored bat formerly known as eastern pipistrelle (*Pipistrellus subflavus*; BCI 2015a, 2015b).

## Federal Listed Species

Thirteen federal endangered, threatened, or candidate wildlife species have been documented as occurring within Shasta County based on data obtained from the USFWS (2017b) and the CNDDB (2017; Table 9). Most of these species have highly restricted ranges or occupy specialized habitats which do not occur within the Project or Evaluation Areas, and therefore have little or no likelihood of occurrence. The Sierra Nevada red fox (*Vulpes vulpes necator*) and the California red-legged frog (*Rana draytonii*) have at least some potential to occur within the Project Area as suitable habitats may to present; however, both species are rare in the region and have not been documented as occurring in the Project or Evaluation Areas (CNDDB

2017). The gray wolf (*Canis lupus*), extirpated from California in the 1920's, is not currently known to occur in the Project Area, although populations in Oregon are expanding and wolves were recorded in Shasta and Lassen Counties in 2015 and 2016. It is possible that this wide-ranging species will eventually occupy habitats within the Project Area (Kovacs et al. 2016). The western pond turtle is currently under review for potential listing under the ESA (USFWS 2017b), is known to occur just southwest of the Project Area (Figure 11), and suitable habitat is present within the Project Area. The yellow-billed cuckoo (*Coccyzus americanus*), Shasta crayfish (*Pacifastacus fortis*), and Valley elderberry longhorn beetle (*Desmocerus californicus dimorphus*) each have a very low likelihood of occurrence based on current known ranges and habitat requirements. Federal listed species with at least some potential (i.e., unlikely or possible) to occur within the Project Area are discussed in greater detail below.

Species	Status	Habitat	Potential for Occurrence in the Project Area
Birds			· · · · · ·
northern spotted owl Strix occidentalis caurina	Т	Mature forest, multi-layered mixed conifers	None. In Shasta County, northern subspecies occurs only north of the Pit River, which is outside of the Project Area
yellow-billed cuckoo Coccyzus americanus Mammals	Т	Riparian forest along the broad, lower flood- bottoms of larger river systems; nests in riparian jungles of willow often mixed with cottonwoods	Unlikely. Rare breeder throughout California. Not known to occur near Project Area; suitable riparian habitat generally not present within the Project Area
	E	Habitat generalists.	Possible. No documented
gray wolf <i>Canis lupus</i>	E	Habitat generalists, historically occupying diverse habitats including tundra, forests, grasslands, and deserts	observations in the CNDDB for Shasta County since 1924; however, populations in Oregon are expanding and natural recolonization of northern California is occurring, with confirmed presence in Siskiyou and Lassen Counties in 2015 and 2016, respectively; suitable habitat is present within the Project Area

# Table 9. Federal listed, candidate, or under review wildlife species with potential to occur within the Fountain Wind Project.

Species	Status	Habitat	Potential for Occurrence in the Project Area
Sierra Nevada red fox Vulpes vulpes necator	С	Historically found from the Cascades down to the Sierra Nevada. Inhabit a variety of habitats from wet meadows to forested areas, typically at elevations above 5,000 feet. Currently restricted to several small populations in California and Oregon.	<b>Unlikely.</b> Known from only a few observations in CNDDB; Project falls within historical range but outside of species known occupied range.
Amphibians			
California red-legged frog <i>Rana draytonii</i>	Т	Lowlands and foothills in or near permanent sources of deep water with dense, shrubby or emergent riparian vegetation	Unlikely. No known occurrences within Shasta County (CNDDB 2017); however, some suitable stream habitat may be present within Project Area
Reptiles		· · · · · ·	<b>B</b>
western pond turtle Emys marmorata	UR	Aquatic species requiring ponds, marshes, rivers, streams, and irrigation ditches, usually with aquatic vegetation	<b>Possible.</b> Suitable aquatic habitat limited within the Project Area, but may be present within pools of larger creeks or ponds; CNDDB documents species presence near southwest corner of Project Area
Fish			
bull trout <i>Salvelinus confluentus</i>	Т	Deep pools in cold rivers and large tributary streams, often in moderate to fast currents; also large coldwater lakes and reservoirs; historically found only in the McCloud River system	<b>None.</b> No suitable stream habitat present within Project Area; believed to be extinct in California
Chinook salmon	T (spring-	Large freshwater streams	None. No suitable stream
Oncorhynchus tshawytscha	run) E (winter- run)	and rivers and estuaries for spawning; require deep, cold, flowing water	habitat present within Project Area
steelhead (Central Valley	Τ	Sacramento and San	None. Range lies to the west
DPS) Oncorhynchus mykiss irideus		Joaquin rivers and their tributaries	and south of the Project Area; no suitable stream habitat present within Project Area
Invertebrates			
conservancy fairy shrimp Branchinecta conservatio	E	Turbid, slightly alkaline, large, deep, vernal pools and winter lakes in California grassland areas	<b>None.</b> Suitable vernal pool habitat absent within Project Area

# Table 9. Federal listed, candidate, or under review wildlife species with potential to occur within the Fountain Wind Project.



Species	Status	Habitat	Potential for Occurrence in the Project Area
Shasta crayfish Pacifastacus fortis	E	Cool, spring-fed headwaters with clean, volcanic cobbles, over sand and gravel substrates	<b>Unlikely.</b> Known only from the Fall River and Hat Creek subdrainages of the Pit River system
Valley elderberry longhorn beetle Desmocerus californicus dimorphus	Т	Occurs only in the Central Valley of California, in association with blue elderberry (Sambucus mexicana)	<b>Unlikely.</b> Known only to occur in locations west and south of Project Area in California's Central Valley
vernal pool fairy shrimp Branchinecta lynchi	Т	Small, clear-water depression pools and grassed swales; endemic to grasslands of the Central Valley, central coast mountains, and south coast mountains	None. Known only from isolated locations in lower elevations of Shasta County; suitable vernal pool habitat absent from Project Area
vernal pool tadpole shrimp <i>Lepidurus packardi</i>	E	Vernal pools and swales in the Sacramento Valley containing clear to highly turbid water	None. Known only from isolated locations in lower elevations of Shasta County; suitable vernal pool habitat absent from Project Area

# Table 9. Federal listed, candidate, or under review wildlife species with potential to occur within the Fountain Wind Project.

E: federally-listed endangered species; T: federally-listed threatened species; C: federal candidate species for listing; UR: under review (petitioned for listing but 90-day/12-month finding not published, also possible candidate but Candidate Notice of Review [CNOR] not signed)

Species status from USFWS 2017b, CNDDB 2017

### Yellow-billed Cuckoo

The yellow-billed cuckoo is a federal threatened species (USFWS 2017b), as well as a California state endangered species (CDFW 2017). This species inhabits deciduous riparian thickets or forests with dense, low-level or understory foliage which occur adjacent to slow-moving watercourses. Willow is almost always a dominant component of the vegetation (CWHR 2017). The western subspecies (*C. a. occidentalis*) has disappeared over much of it former range in California and other western states, primarily due to habitat loss. In California, yellow-billed cuckoos now occur only as rare summer residents of valley foothill and desert riparian habitats in scattered locations across the state (CWHR 2017). The species' current range in California is generally south of the Project, and riparian willow habitats used by the cuckoo are not present in the Project, though they may occur in the surrounding region. The CNDDB (2017) lists no known occurrences of the species in the Project; however, the USFWS (2017b) lists the species as occurring or potentially occurring in Shasta County. The potential for yellow-billed cuckoos to occur in the Project Area is unlikely given their highly-restricted range and lack of suitable habitat.



# Gray Wolf

The gray wolf is currently an endangered species at both the federal (USFWS 2017b) and state level (CDFW 2017). The species was believed to be extirpated from the state of California in the 1920's and from much of its range in the United States by the mid-1930's. In 1995 and 1996, populations were reintroduced in Idaho and Yellowstone National Park in Wyoming and have expanded rapidly. As of 2014, Washington's wolf population was estimated to be 68 individuals, while Oregon's population was estimated to be 81 individuals (Kovacs et al. 2016). A lone wolf dispersed into northern California from Oregon in 2011, prompting the state listing of the gray wolf under CESA in 2014. In 2015, cameras deployed in Siskiyou County recorded two adult wolves and four pups, suggesting the natural recolonization of northern California by gray wolves (Kovacs et al. 2016); since that time wolves have also been documented in Lassen County. Gray wolves are habitat generalists, historically occupying diverse habitats including tundra, forests, grasslands, and deserts. Primary habitat requirements are the presence of adequate ungulate prey, water, and low human contact (CWHR 2017). It is possible that gray wolves currently inhabit (or travel through) the Project Area, and the probability of occurrence will likely increase in the future as populations in the Pacific Northwest in general, and California specifically, continue to expand.

## Sierra Nevada Red Fox

The Sierra Nevada red fox is a candidate for federal listing (USFWS 2017b) as well as a statelisted threatened species (CDFW 2017). Its historical range is believed to include an area from the Oregon Cascades southward to the northern Sierra Nevada and then south along the Sierran crest to Tulare County (CWHR 2017). Red foxes appear to prefer red fir (*Abies magnifica*) and lodgepole pine (*Pinus contorta*) forests in the subalpine zone and alpine fellfields of the Sierra Nevada, but may also use wet meadows, mixed conifer, montane chaparral, and pine habitats. They may hunt in forest openings, meadows, and barren rocky areas associated with high elevation habitats, typically above 5,000 ft (1,524 m), using dense vegetation and rocky areas for cover and den sites (CWHR 2017). The Project lies outside the known occupied range of the Sierra Nevada red fox; the species is currently known to occur in California in two loosely clustered "sighting areas" (i.e., Lassen and Sonoran Pass; USFWS 2015). There are no known records of the species occurring within 10 miles of the Project (CNDDB 2017). Given their highly restricted range, Sierra Nevada red fox are unlikely to occur in the Project Area.

# California Red-legged Frog

The California red-legged frog is a federal threatened species (USFWS 2017b) occurring along the coast ranges from Mendocino County south and in portions of the Sierra Nevada and Cascades, usually below 3,900 ft (1,200 m) in elevation (CWHR 2017). California red-legged frogs inhabit quiet pools of streams, marshes, and occasionally ponds, preferring shorelines with extensive vegetation (CWHR 2017). The species requires permanent or nearly permanent pools for larval development; therefore intermittent streams must retain water in pools year-round for the species' survival. The Project Area lies at the northern extent of the species' range and suitable aquatic habitat may be present within the Project Area; however, no California red-legged frog occurrences have been documented in Shasta County (CNDDB 2017).



### Western Pond Turtle

The western pond turtle is currently Under Review (UR) by the USFWS (2017b), a status applied to species petitioned for listing but for which a 90-day or 12-month finding has not been published in the Federal Register. This status may also apply to species under review through the candidate process, but for which the Candidate Notice of Review (CNOR) has not been signed. The western pond turtle is a medium-sized pooled water dwelling turtle that historically ranged from southern California north to Puget Sound in Washington, including much of California's Central Valley. It prefers habitat with plentiful aquatic vegetation, with either rocky or muddy bottoms, and where exposed banks are present for basking. Although in decline across much of their range due to habitat loss and competition with red-eared sliders (*Trachemys scripta elegans*) and painted turtles (*Chrysemys picta*), western pond turtles are still found throughout northwestern California south to San Francisco bay, including much of Shasta County (CHWR 2017). Western pond turtles occur from sea level up to approximately 6,700 ft (2,042 m) in a variety of aquatic habitats (CHWR 2017). Because this species still occupies a variety of habitats in California, including a known location just southwest of the Project (Figure 11), it is possible that it may occur in the Project Area.

## Shasta Crayfish

The Shasta crayfish is listed as both a federal and state endangered species (CDFW 2017, USFWS 2017b). The species inhabits cool, clear, spring-fed lakes, rivers, and streams, usually at or near a spring inflow source where waters show little annual fluctuation in temperature and remain cool during summer. In general, Shasta crayfish habitat is defined by the availability of volcanic rock cobble and boulders on sand or gravel to provide refuge from predators (USFWS 1998). While potential food resources, water temperature, and water chemistry may also influence the species distribution, the range of conditions where Shasta crayfish occur is considerable and detailed information of the species ecology is limited. Currently the species range is limited to the midsections of the Pit River drainage, primarily the Fall River and Hat Creek subdrainages in Shasta County. Isolated populations identified within these subdrainages occur between 12 and 28 miles (19.3 to 45.1 km) to the east and northeast of the Project (USFWS 1998).

## Valley Elderberry Longhorn Beetle

The Valley elderberry longhorn beetle, a federal threatened species (USFWS 2017b), is a medium-sized beetle endemic to the Central Valley of California. The beetle is found only in association with its host plant, blue elderberry (*Sambucus mexicanus*; USFWS 2006). Currently, the beetle ranges from southern Shasta County south to Fresno County within the Central Valley; however, range-wide population trend data is scarce. While the beetle's host plant, blue elderberry, likely occurs within the Project Area, the beetle is currently known only from lower elevations south and southwest of the Project and has not been identified as occurring within 10 miles.



### State Listed Species

The CNDDB (2017b) lists 16 state endangered, threatened, candidate, or fully protected species with documented occurrence in Shasta County, including eight birds, three mammals, one amphibian, three fish, and one invertebrate (Table 10). With the exception of the three fish species which require larger streams and rivers than those present within the Project Area, each of the species has at least some potential (i.e., unlikely, possible, likely, or known) to occur within the Project Area at some point in the year, either as residents or migrants within the site, and nine species have at least a moderate potential to occur. With the exception of the Sierra Nevada red fox, gray wolf, and the Shasta crayfish, which are also federal listed or candidate species and therefore presented above, state listed species with at least some potential to occur within the Project Area are discussed in greater detail below.



Species	Status	Habitat	Potential for Occurrence in the Project Area
Birds			
American peregrine falcon Falco peregrines anatum	FP	Uncommon resident and migrant; frequents bodies of water in open areas with cliff and canyons nearby for cover and nesting	<b>Possible.</b> May occur as transient or migrant; suitable foraging/nesting habitat generally absent from Project Area
bald eagle <i>Haliaeetus leucocephalus</i>	E	Requires large, old-growth trees or snags in remote, mixed stands near water; roosts communally in winter	<b>Possible.</b> Nesting and foraging habitat generally absent from Project Area but present in site vicinity; CNDDB documents several occurrences within five miles of Project Area
bank swallow <i>Riparia riparia</i>	Т	Nests colonially in riparian and lowland habitats; requires vertical banks/cliffs with fine-textured soils near streams, rivers, lakes to dig nest cavity	<b>Possible.</b> Not known to occur in site vicinity and suitable nesting habitat unlikely to occur on site; may forage within, or migrate through Project Area
golden eagle Aquila chrysaetos	FP	Uncommon permanent resident and migrant throughout California; uses rolling foothills and mountainous terrain, open mountain slopes, and cliffs and rock outcrops	<b>Possible.</b> Nesting habitat generally absent within site and vicinity but potential to occur as transient or migrant within Project Area
greater sandhill crane Grus canadensis tabida	Т	Wet meadows, shallow lacustrine, and emergent wetlands for nesting and foraging; winters in Central Valley	<b>Possible.</b> Probable migrant over Project Area; suitable nesting/stopover habitat generally absent from site but may breed in open wetlands in region
Swainson's hawk Buteo swainsoni	Т	Open desert, grassland, or cropland containing scattered, large trees or small groves	<b>Possible.</b> Preferred habitat absent but may occur as migrant over Project Area
tricolored blackbird Agelaius tricolor	С	Highly colonial species, most numerous in Central Valley & vicinity; requires open water, protected nesting substrate, & nearby foraging area	<b>Unlikely.</b> Breeds regionally, but suitable nesting habitat appears absent within Project Area; known to nest within the Fall River Valley approximately 20 miles to northeast of site; may occur as migrant through site
willow flycatcher Empidonax traillii	E	Wet meadow and montane riparian habitat 2,000-8,000 ft (610-2,438 m); most often in broad open river valley or large mountain meadows with lush growth of shrubby willows	<b>Possible.</b> Nesting habitat appears to be absent, but may occur as spring/fall migrant in riparian habitats within Project Area

Table 10. State listed or candidate wildlife species with potential to occur within the Fountain Wind Project.



Species	Status	Habitat	Potential for Occurrence in the Project Area
Mammals			
Sierra Nevada red fox* <i>Vulpes vulpes necator</i>	Т	Historically found from the Cascades down to the Sierra Nevada. Inhabit a variety of habitats from wet meadows to forested areas, typically at elevations above 5,000 feet. Currently restricted to several small populations in California and Oregon.	<b>Unlikely.</b> Known from only a few observations in CNDDB; Project falls within historical range but outside of species known occupied range.
California wolverine <i>Gulo gulo</i>	Т	Scarce resident of North Coast Mountains and Sierra Nevada; uses mixed-conifer, red fir, and lodgepole habitats in northern Sierra	<b>Unlikely.</b> Known range is generally to north and east of Project Area; however, some suitable habitat may occur on site; CNDDB documents occurrence in 1968 along the northeastern boundary of Project Area
gray wolf* <i>Canis lupus</i>	E	Habitat generalists, historically occupying diverse habitats including tundra, forests, grasslands, and deserts	<b>Possible.</b> No documented observations in the CNDDB for Shasta County since 1924; however, populations in Oregon are expanding and natural recolonization of northern California is occurring, with confirmed presence in Siskiyou and Lassen Counties in 2015 and 2016, respectively; suitable habitat is present within the Project Area
Amphibians			
Shasta salamander Hydromantes shastae	Т	Cool, wet rivers and valleys near limestone fissures or caves; occurs in valley foothill, hardwood conifers, ponderosa pine, and mixed conifer habitats in vicinity of Shasta Reservoir	<b>Unlikely.</b> Site is outside of species known range; suitable habitat appears to be absent; CNDDB documents species presence five miles to west of Project Area
Fishes			
bull trout Salvelinus confluentus	E	Deep pools in cold rivers and large tributary streams, often in moderate to fast currents; also large coldwater lakes and reservoirs; historically found only in the McCloud River system	<b>None.</b> No suitable stream habitat present within Project Area; believed to be extinct in California
Chinook salmon Oncorhynchus tshawytscha	T (spring- run) E (winter- run)	Large freshwater streams and rivers and estuaries for spawning; require deep, cold, flowing water	<b>None.</b> No suitable stream habitat present within Project Area

Table 10. State listed or candidate wildlife species with potential to occur within the Fountain Wind Project.



Species	Status	Habitat	Potential for Occurrence in the Project Area
rough sculpin Cottus asperrimus	Т	Primarily on muddy bottoms of large streams; restricted to Pit River and the Hat Creek and Fall River subdrainages	<b>None.</b> Suitable large stream habitat absent from Project Area is out of species known range
Invertebrates			
Shasta crayfish* Pacifastacus fortis	E	Cool, spring-fed headwaters with clean, volcanic cobbles, over sand and gravel substrates	<b>Unlikely</b> . Known only from the Fall River and Hat Creek subdrainages of the Pit River system

Table 10. State listed or candidate wildlife species with	potential to occur within the Fountain Wind Project.

E: state-listed endangered species; T: state-listed threatened species; C: state candidate species for listing; FP: fully-protected species Species status from CNDDB 2017, CDFW 2017 \*species account included in federal listed species section above



## American Peregrine Falcon

An uncommon breeding resident and uncommon migrant, the peregrine falcon was delisted as a federal endangered species in 1999 and as a California endangered species in 2009. The peregrine falcon remains, however, a state fully-protected species (CDFW 2017). Active nesting sites are known to exist in the mountains of northern California and the species is often found wintering inland. Additionally, individuals may migrate into California from more northerly breeding sites. This species commonly breeds in woodlands and forests, with wetlands and riparian habitats being an important year-round component of occupied habitat (CWHR 2017). Nests are typically situated on ledges of vertical rocky cliffs or river bluffs; however, tundra mounds, tree hollows, large stick nests of other species, and man-made structures (e.g., ledges of tall city buildings) may be used for nesting. When not breeding, peregrine falcons occur in areas with high prev concentrations such as farmlands, marshes, lakeshores, tidal flats, broad river valleys, and cities (CWHR 2017). The CNDDB currently has no record(s) of the peregrine falcon occurring within 10 miles of the Project Area; however, the species has been observed on the nearby Shasta Lake BBS Route (Sauer et al. 2014). No obvious suitable nesting habitat was observed within the Project Area during the preliminary site visit although isolated nest sites on the Project and in the surrounding region may occur. There is also potential for the species to forage within the site and surrounding area, particularly within wetlands and riparian habitats, or to pass through the Project during migration.

## Bald Eagle

The bald eagle is listed as a state endangered species and is considered a fully protected species in California (CDFW 2017). The species is further projected under the federal BGEPA (1940). Historically, bald eagles occurred throughout California. However, current breeding distribution is limited primarily to mountainous habitat in the northern quarter of the state (CWHR 2017). Bald eagle nesting territories are typically found in pine and mixed conifer forests associated with lakes, reservoirs, rivers, or other large water bodies with abundant fish (CWHR 2017). While there are suitable nesting sites within the Project Area, there are no large water bodies that would typically be necessary to support nesting bald eagles in northern California. Suitable nesting, foraging, and wintering habitat may be available on lakes and rivers in the surrounding region, and bald eagles may occasionally fly over the Project while migrating or commuting between or among foraging areas. The CNDDB (2017) documents the occurrence of bald eagles to the north, northeast, and west of the Project, primarily in association with larger rivers and lakes in the region, and bald eagle have been observed on the nearby Shasta Lake BBS Route (Sauer et al. 2014).

## Bank Swallow

Found primarily in riparian and other lowland habitats, the bank swallow, a state threatened species (CDFW 2017), was historically relatively common in California. Currently, scattered colonies exist throughout central and northern California, including Shasta County (CWHR 2017). This species also occurs as a migrant in the California interior and in mixed flocks with other swallow species. Primarily a colonial breeder, the bank swallow requires cliffs, bluffs, and



river banks with fine-textured or sandy soils in which to excavate nest burrows. It typically feeds over grassland, shrubland, savannah, and open riparian areas (CWHR 2017). The nearest known colony of bank swallows occurs along the Pit River within the Fall River Valley IBA, 20 miles east of the Project. Bank swallows may forage within the Project Area, and may fly over the Project during migration; however, waterways within the site do not appear to provide suitable habitat for nesting colonies.

## Golden Eagle

The golden eagle, a state fully protected species (CDFW 2017) further protected under the BGEPA (1940), is an uncommon permanent resident and migrant throughout all of California, except the central portions of the Central Valley (CWHR 2017). The species is generally more common in southern California than in the northern part of the state. Golden eagles inhabit rolling foothill and mountainous terrain, including prairies, arctic and alpine tundra, wide, arid plateaus deeply cut by streams and canyons, and open mountain slopes. Golden eagles construct large platform nests of sticks and greenery on rock ledges or cliffs, or in large trees within open habitats. While suitable cliffs and open woodlands preferred for nesting are limited within the Project Area, there is potential for golden eagles to forage within the site or to pass through the Project during migration. There is also potential for the species to nest within suitable habitats in the surrounding region.

# Greater Sandhill Crane

Historically, greater sandhill cranes (*Grus canadensis tabida*) were common breeders on the Modoc Plateau of northeastern California. Now listed as threatened by the CDFW (2017), their numbers and breeding range have been greatly reduced. The species nests in open areas of wet meadows that are typically interspersed with tall, emergent marsh vegetation. Sandhill cranes forage in pastures, flooded grain fields, and seasonal wetlands during migration and on their wintering grounds, and forage in emergent marsh and meadow habitats during the nesting season, preferring relatively treeless plains (CWHR 2017). During the spring, sandhill cranes are known to use habitats in the Fall River Valley IBA 20 miles east of the Project Area. While appropriate habitat for the species is generally absent from the Project and Evaluation Areas, the species likely uses open areas in the surrounding landscape and may pass over the Project Area during migration.

## Swainson's Hawk

The Swainson's hawk, a state threatened species (CDFW 2017), is an uncommon breeding resident and migrant in northeastern California. The species breeds in North America and migrates to Central and South American for the winter. In California, the hawk is restricted to portions of the Central Valley and Great Basin where suitable foraging habitat is available (CDFW 2017). Swainson's hawks typically nest in trees along riparian corridors or in isolated trees or small groves in sparsely vegetated flatlands. They forage in adjacent grassland, shrubland, suitable grain or alfalfa fields, or livestock pastures. The forested habitats composing the majority of the Project Area are generally not suitable for nesting or foraging; however, more



open areas adjacent to the Project may provide suitable habitat. This species is a likely migrant throughout the Project Area in spring and fall.

## Tricolored Blackbird

The tricolored blackbird is a candidate for state endangered listing in California (CDFW 2017). The species in highly colonial, breeding near freshwater, preferably in emergent wetland with tall dense cattails or tules, but also in thickets of willow, blackberry, and tall herbs (CWHR 2017). They forage on insects primarily in grassland and cropland habitat within a few kilometers of their breeding locations (CWHR 2017). Tricolored blackbirds are most numerous in the Central Valley of California but also occur locally in northeastern California (CWHR 2017). While the species is not migratory over most of it range, populations in the northeast of the state are believed to migrate south in winter. Flocks become nomadic in fall in search of food. There are a number of documented occurrences of tricolored blackbirds in Shasta County, although none within 10 mi (16 km) of the Project Area (CNDDB 2017; Figure 11). The species is known to occur within the Fall River IBA, approximately 20 miles northeast of the Project. Breeding habitat for the species is generally absent from the Project and Evaluation Areas; however, tricolored blackbirds may occur in the area during fall and winter as migrants or during foraging.

## Willow Flycatcher

The willow flycatcher is listed as an endangered species by the state of California (CDFW 2017). Historically, the willow flycatcher was a common summer resident throughout California, with a breeding range extending wherever extensive willow thickets occurred (CDFW 2017). Currently, only small, scattered nesting populations exist in isolated wet meadows and riparian areas of the Sierra Nevada and Cascade ranges, and along the Kern, Santa Margarita, San Luis Rey, and Santa Ynez Rivers in southern California. The species requires dense willow thickets for nesting and roosting and low exposed branches from which to sing and perch while foraging. It is consistently absent from habitat where heavy livestock grazing has removed the lower branches of woody riparian vegetation. The willow flycatcher is also a fairly common spring and fall migrant, especially in riparian habitats, at lower elevations throughout the state. Some willow riparian areas are found in the vicinity of the Project, notably along Hatchet Creek and within several small meadows within the Project Area. These riparian areas could potentially provide suitable breeding habitat for the species, as could riparian habitat along Burney Creek, approximately 3 miles (4.8 km) to the northeast. It is likely that the species occurs within the Project Area during migration, particularly within riparian areas.

## California Wolverine

The California wolverine is currently a state-threatened species in California (CDFW 2017). Within mixed conifer, red fir, and lodgepole pine habitats in the northern Sierra Nevada, the wolverine is generally found between 4,300 and 7,300 ft (1,311 and 2,225 m). Wolverines feed primarily on carrion and small mammals but will take larger prey as opportunity allows and have been known to force bears (*Ursus* spp.) and mountain lions (*Puma concolor*) off carcasses (CWHR 2017). The species prefers habitats with little human interference, hunting in open areas and using dense forest cover and snow for rest and reproduction. It is generally scarce

throughout its range but can travel vast distances (CWHR 2017). Suitable forested habitat and winter snow cover are available within southeastern portions of the Project; however, intense human activity in the form of logging likely deters use of the Project Area by wolverines. The CNDDB (2017) documents several occurrences of wolverines to the east of the Project Area, including along the northeastern boundary of the Project Area; however, these records are dated from 1966 to 1975.

### Shasta Salamander

The distribution of the Shasta salamander (*Hydromantes shastae*), a state-listed threatened species (CDFW 2017), is discontinuous in limestone areas of Shasta County. It is uncommon, with numerous, isolated populations occurring in limestone areas in valley-foothill hardwood-conifer, ponderosa pine, and mixed-conifer habitat from 1,100 to 2,550 ft (335 to 777 m; CWHR 2017). Shasta salamanders appear to be active during the rainy periods of fall, winter, and spring, using logs, rocks, limestone slabs and talus as surface cover (CWHR 2017). During dry periods it retreats to limestone fissures and caverns or deep limestone talus. The Shasta salamander has a restricted range occurring only in the vicinity of Shasta Reservoir to the west of the Project, and suitable habitat for the species does not appear to be present within the Project Area.

## State Species of Concern and Watch List Species

Based on data obtained from the CNDDB (2017), as well as on known species distributions and habitat requirements, 32 species or subspecies designated as state SSC or species maintained on the CDFW's watch list, have at least some potential to occur within the region (Table 11). Of the 32 species or subspecies listed in the table below, 26 species have at least a moderate potential to occur within the Project Area, including 12 birds, nine mammals, four amphibians, and one reptile. The remaining species have highly restricted ranges or occupy specialized habitats which do not occur within the Project or Evaluation Areas, and therefore have little or no likelihood of occurrence within the Project.



Species	pecies Status Habitat		Potential for Occurrence within Project Area
Birds		-	
black swift <i>Cypseloides niger</i>	SSC	Nests in small colonies on cliffs behind or adjacent to waterfalls in deep canyons and sea-bluffs above the surf; breeds very locally in Sierra Nevada and Cascades	<b>Unlikely.</b> Suitable nesting habitat absent from Project Area, may forage within site; known to nest within the Fall River Valley approx. 20 miles to northeast
California spotted owl Strix occidentalis occidentalis	SSC	Mature forest, multi-layered mixed conifers	<b>Possible.</b> Historical occurrence in Project Area (CNDDB 2017); may occur as year- round resident in mixed conifer forests, particularly in southern Project Area
Cooper's hawk Accipiter cooperii	WL	Dense stands of oak, deciduous riparian, or other forest habitats near water used most	<b>Likely.</b> Potential breeder and year-round resident of Project Area
merlin Falco columbarius	WL	Frequents open habitats at low elevations near water and tree stands; favors coastlines, lakeshores, and wetlands	<b>Possible.</b> May occur as winter resident and/or migrant in Project Area
northern goshawk Accipiter gentilis	SSC	Prefers mid- and high-elevations, and mature, dense conifer forests	<b>Likely.</b> Potential breeder and year-round resident; CNDDB documents several occurrences within the Project Area
northern harrier <i>Circus cyaneus</i>	SSC	Frequents meadows, grasslands, open rangelands, fresh and saltwater emergent wetlands; seldom found in wooded habitats	<b>Possible.</b> Occurs regionally; may forage within more open habitats of the Project Area
osprey Pandion haliaetus	WL	Associated strictly with large, fish-bearing waters primarily in pine and mixed-conifer forests; nests in large trees and snags near open water	<b>Likely.</b> Nesting and foraging habitat generally absent from Project Area but present in site vicinity; CNDDB documents several occurrences within 5 miles of Project Area
prairie falcon Falco mexicanus	WL	Nests in open terrain with canyons, cliffs, escarpments, and rock outcrops; uses open habitat for foraging (grassland, savannahs, rangelands, and desert scrub)	<b>Possible.</b> May occur as transient or migrant; suitable foraging/nesting habitat generally absent from Project Area

#### Table 11. California species of special concern and watch list species with potential to occur in the Fountain Wind Project.



Species	Status	Habitat	Potential for Occurrence within Project Area
purple martin <i>Progne subis</i>	SSC	Inhabits open woodlands and low elevation coniferous forests; nests in old woodpecker cavities, but also human-made structures, often in tall isolated tree/snag	<b>Possible.</b> Suitable habitat appears to be present within Project Area; potential summer resident or migrant; CNDDB documents species presence seven miles west of site along the Pit River
sharp-shinned hawk Accipiter striatus	WL	Breeds in fairly dense conifer and broad-leaved forests; fairly common migrant and winter resident throughout California expect in areas with deep snow	<b>Likely.</b> Potential breeder and year-round resident of Project Area
Vaux's swift Chaetura vauxi	SSC	Summer resident of northern California and fairly common spring/fall migrant throughout state; prefers redwood and Douglas fir forests; occasionally in other conifer forest types; nests and roosts in large hollow trees and snags; preference for foraging over rivers and lakes	<b>Possible.</b> Suitable habitat present within Project Area; potential breeder and migrant
yellow-breasted chat <i>Icteria virens</i>	SSC	Uncommon summer resident of coastal California and interior foothills; inhabits riparian thickets of willow and other brushy vegetation near watercourses; nests in dense shrubs along rivers and streams	<b>Likely.</b> Suitable habitat present within Project Area; potential breeder and migrant
yellow warbler Setophaga petechia	SSC	Uncommon summer resident and fairly common migrant throughout much of California; nests in riparian woodlands from coastal and desert lowlands up to 8,000 ft (2,500 m) in Sierra Nevada; also nests in montane chaparral and open conifer forests with brushy understory	<b>Likely.</b> Suitable habitat present within Project Area; potential breeder and migrant
Mammals			
American badger <i>Taxidea taxus</i>	SSC	Most abundant in drier open stages of most shrub, forest, and herbaceous habitats, with friable soil for digging burrows	<b>Possible.</b> Open habitats preferred by species are generally absent from Project Area; CNDDB documents species presence 6.5 miles (10.5 km) east of site

Table 11. California species of special concern and watch list species with potential to occur in the Fountain Wind Project.
--



Species	Status	Habitat	Potential for Occurrence within Project Area
fisher (Northern California ESU) Pekania pennanti	SSC	Intermediate to large-tree stages of coniferous forest; deciduous riparian habitat	Likely. May occur as uncommon permanent resident; CNDDB documents several occurrences within and near the Project Area; Northern California ESU (covers the Project) considered not warranted for listing, while Southern Sierra ESU was state listed as threatened in 2016; fisher in/adjacent to Project Area have only SSC status
Oregon snowshoe hare Lepus americanus klamathensis	SSC	Prefers edge, heterogeneous habitats, and areas with dense understory, particularly in riparian habitats	<b>Possible.</b> Suitable habitat appears present within the Project Area
Sierra Nevada mountain beaver Aplodontia rufa californica	SSC	Dense riparian-deciduous and open, brushy stages of most forest types	<b>Possible.</b> Suitable riparian habitat appears to occur in Project Area.
pallid bat Antrozous pallidus	SSC	Woodlands, forests; roosts in caves, crevices, mines, hollow trees	<b>Possible.</b> May occur as year-round resident in Project Area
spotted bat Euderma maculatum	SSC	Grasslands, mixed conifer forests, sea level to 10,000 ft (3,048 m); prefers rock crevices, cliffs optimal	<b>Possible.</b> May occur as year-round resident, however, roosting habitat limited within Project Area
Townsend's big-eared bat Corynorhinus townsendii	SSC	All habitats except alpine and sub-alpine; caves, mines, tunnels, etc.; roosting sites most important limiting resource	<b>Possible.</b> May occur as year-round resident; roosting habitat limited within Project Area
western mastiff bat <i>Eumops perotis</i>	SSC	Open semi-arid to arid habitats including conifer and deciduous woodlands; roosts in high rock crevices, cliffs, and tall buildings	<b>Possible.</b> May forage within Project Area year-round; roost sites appear to be absent
western red bat Lasiurus blossevillii	SSC	Forests and woodlands from sea level up through mixed conifer forests; roosts primarily in trees; migratory	<b>Likely.</b> Summer resident and migrant in Project Area
Amphibians		· ·	
Cascades frog <i>Rana cascadae</i>	SSC	Montane aquatic habitat such as mountain lakes, small streams, and ponds in meadows; open coniferous forests; standing water required for reproduction; hibernates in mud on bottom of lake/pond during winter	<b>Possible.</b> Suitable aquatic habitats limited within site, but may occur within several small ponds within and adjacent to Project Area; outside of species known range; CNDDB documents species presence 0.7 miles (1.1 km) south of site

Table 11. California species of s	pecial concern and watch list species with	potential to occur in the Fountain Wind Project.



Species	Status	Habitat	Potential for Occurrence within Project Area
foothill yellow-legged frog <i>Rana boylii</i>	SSC	Partly shaded shallow streams and riffles with a rock substrate in variety of habitats	<b>Possible.</b> Potentially suitable shallow stream habitat present throughout Project Area; CNDDB documents species presence 4 miles south of site
Pacific tailed frog Ascaphus truei	SSC	Restricted to perennial montane streams; occurs in montane hardwood-conifer, redwood, Douglas-fir and ponderosa pine habitats	<b>Likely.</b> Potentially suitable stream habitat present within southern portions of the Project Area; CNDDB documents species presence near center of Project Area
southern long-toed salamander Ambystoma macrodactylum sigillatum	SSC	High elevation meadows and lakes in the Sierra Nevada, Cascade, and Klamath mountains.	<b>Possible.</b> Suitable habitat may be present in Project Area
western spadefoot Spea hammondii	SSC	Ranges throughout the Central Valley and adjacent foothills; occurs primarily in grasslands, but occasional populations also occur in valley-foothill hardwood woodlands	<b>Unlikely.</b> Range is west and south of the Project; suitable habitat does not appear to be present
Reptiles		· · · · · · · · · · · · · · · · · · ·	
western pond turtle Emys marmorata	SSC	Aquatic species requiring ponds, marshes, rivers, streams, and irrigation ditches, usually with aquatic vegetation	<b>Possible.</b> Suitable aquatic habitat limited within the Project Area, but may be present within pools of larger creeks or ponds; CNDDB documents species presence near southwest corner of site; under review for federal listing

Species	Status	Habitat	Potential for Occurrence within Project Area
Fishes	-	-	-
bigeye marbled sculpin Cottus klamathensis macrops	SSC	Large, cool spring-fed streams, but has adapted to conditions in some reservoirs	<b>None.</b> Suitable stream habitat not present within the Project Area
hardhead Mylopharodon conocephalus	SSC	Undisturbed areas of large mid to low-elevation streams and reservoirs; clear, deep pools with sand/gravel/boulder bottoms and slow water velocity	<b>None.</b> Suitable stream habitat not present within the Project Area
McCloud River redband trout Oncorhynchus mykiss ssp. 2	SSC	Small spring-fed tributaries of the McCloud River	<b>None.</b> Project Area is outside of the species current range
Pacific lamprey Entosphenus tridentatus	SSC	Swift-current gravel-bottomed areas of cold, clear streams and rivers	<b>None.</b> Suitable stream habitat not present within the Project Area
Pit roach Lavinia symmetricus mitrulus	SSC	Found in upper Pit River and its tributaries, and tributaries to Goose Lake; inhabits deep pools, but also in areas of low flows, moderate gradients, warm temperatures and mats of vegetation	<b>Unlikely.</b> Suitable stream habitat appears absent from Project Area; CNDDB documents species occurrence 2.7 miles (4.3 km) north of site within the Pit River

#### Table 11. California species of special concern and watch list species with potential to occur in the Fountain Wind Project.

SSC: California species of special concern; WL: California watch list species

Species status and information from CNDDB 2017



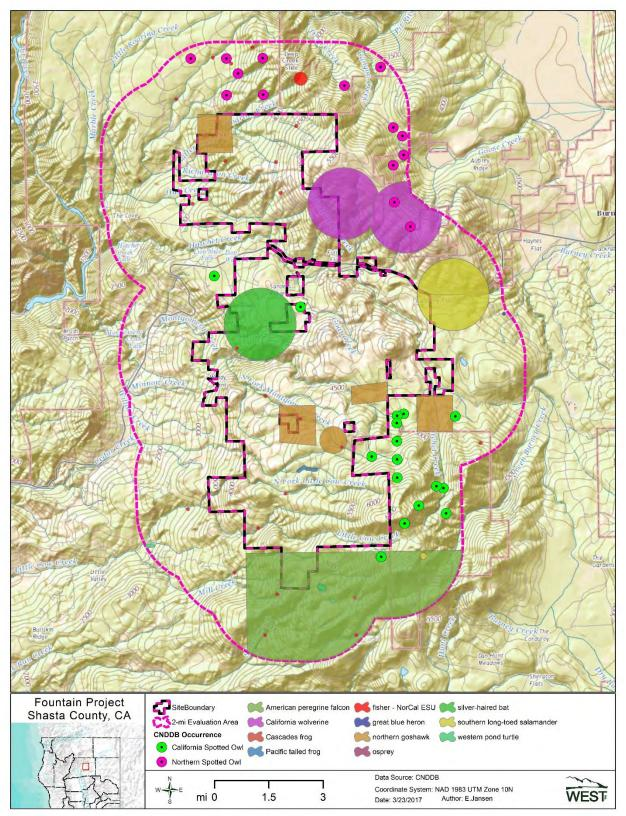


Figure 11. Records of previously documented state sensitive wildlife species within the Fountain Wind Project and surrounding Evaluation Area.



# SUMMARY

Table 12 summarizes key wildlife considerations for the Project. Of the wildlife species protected by or under review through the federal ESA (1973), seven species have at least some potential to occur within the Project Area (yellow-billed cuckoo, gray wolf, Sierra Nevada red fox, western pond turtle, California red-legged frog, Shasta crayfish, and Valley elderberry longhorn beetle), although only the Sierra Nevada red fox, gray wolf, and western pond turtle have at least a moderate potential for occurrence. Thirteen species with state threatened, endangered, or fully-protected status have at least some potential to occur in the Project Area: American peregrine falcon, bald eagle, bank swallow, greater sandhill crane, golden eagle, Swainson's hawk, tricolored blackbird, willow flycatcher, California wolverine, gray wolf, Sierra Nevada red fox, Shasta salamander, and Shasta crayfish. Additionally, 29 species designated as state SSC or watch list species have at least some potential to occur in the Project Area including 13 birds, nine mammals, five amphibians, one reptile and one fish. No state and/or federal listed or candidate plants species are known to occur within the Project or Evaluation Areas; however, one listed plant species (slender Orcutt grass) is known to occur within 10 miles of the Project Area. Four CNPS-designated sensitive plant species are known to occur within the Project Area and several others have the potential to occur.

Seventeen raptor species have the potential to occur as residents and/or migrants in the Project Area. In addition, 11 species of owl and one species of vulture may also occur in the Project Area. Nesting habitat for forest-dependent raptor species is present throughout the Project and Evaluation Areas.

While not currently an issue for the Project, it is anticipated that California condors could be reintroduced to northern coastal California in the next several years. If reintroduction efforts are successful, there is a possibility that condors could inhabit more inland portions of northern California, including the Project Area, at some point in the future. However, the likelihood of this is currently unknown.

The Project Area is located within the Pacific Flyway and numerous birds likely migrate through the region. The Project Area is characterized by rolling mountain terrain that generally would not be expected to concentrate or funnel raptors during migration. Potential exists for migrating raptors to use updrafts and thermals created by topography and to be attracted to riparian areas within the Project and Evaluation Areas. The Project Area also contains stopover habitat for songbirds, waterfowl, and shorebirds in the form of conifer forest, scrub-shrub, and riparian and wetland habitats.

Relatively high bat mortality at other wind energy facilities in North America is a concern, and some species that appear to be at greatest risk, such as hoary and silver-haired bats, are likely to occur in the Project Area, particularly during migration, and 15 additional bat species have the potential to occur within the Project. The Project Area has ample forest that could provide



roosting habitat for bats and sufficient wetland and riparian habitat that may be important foraging or drinking habitat.

lssue	VH	Н	М	L	Notes
Raptor nest sites			Х		Dense early- to mid-seral forest with some larger individual trees likely provides some raptor nesting habitat.
Concentrated raptor flight areas			Х		A number of raptors are likely to use the Project Area but site characteristics not expected to concentrate raptor flight activity or migratory activity.
Avian migratory pathways			х		Project Area located along the Pacific Flyway and suitable stopover habitat present; extensive riparian/wetland habitat absent. Potential use by migrating passerines, but not likely used as concentrated migration pathway or stopover area.
Raptor prey species			Х		Potential for rodents, lagomorphs, and prey bird species to occur within Project Area, but not likely in high concentrations.
Federal protected species			Х		Two federal listed, candidate, or under review species have at least a moderate potential to occur; five additional species have a low likelihood of occurrence.
State protected species		х			Eight state-listed, candidate, or fully-protected species have at least a moderate potential to occur, and five others have a low likelihood of occurrence. Twenty- nine state species of special concern (SSC) or watch list species also have potential to occur.
Uniqueness of habitat				Х	Habitat and land use within the Project Area is similar to the surrounding area. Three sensitive habitats and one sensitive river drainage are found in the vicinity. Two IBAs are within 30 miles (48 km).
Rare plants			Х		One federal and/or state listed plant known to occur within 10 miles of the Project Area; four CNPS sensitive species are known to occur in Project Area and several others have potential to occur.
Bats		x			Seventeen bat species have at least some potential to occur within the Project Area, five of which are state SSC. Bat species that have shown relatively high levels of fatalities at wind energy facilities are likely to be present.

Table 12. Summary of the potential for wildlife and plant conflicts in the proposed Fountain Wind
Project <sup>1</sup> ; VH = Very High, H = High, M = Moderate, and L = Low

<sup>1</sup>Summarized for the Project as a whole but the habitats within the Project Area vary in their ability to support species of concern.

### USFWS Land-Based Wind Energy Guidelines Tier 2 Questions

Chapter 3 of the USFWS WEG (2012a) includes seven Tier 2 questions which should be addressed during site characterization efforts. A contextual review of these questions after synthesis of a SCS report may help identify areas where existing data do not sufficiently address potential impacts to biological resources which may occur through development of a wind energy facility, and should serve to guide formulation of project-specific Tier 3 study plans intended to fill data gaps. This SCS report has attempted to answer the Tier 2 questions through a desktop review of publicly available information. However, some data gaps remain; recommended field studies intended to fill data gaps are included in the following section (Conclusion and Next Steps). It is also useful to consider the seven Tier 2 questions individually in the context of this SCS; although the previous Summary section includes much pertinent information, it does not specifically relate SCS report findings to Tier 2 questions. The following list describes how this report has addressed specific Tier 2 questions, where information related to these questions can be found in this report, and what if any data gaps remain:

1. Are known species of concern present on the proposed site, or is habitat (including designated critical habitat) present for these species?

There are three federal-listed species with at least a moderate potential to occur in the Project (see Federal Listed Species section), 13 state listed species or species with full protection with at least moderate potential to occur (see State Listed Species section), and 26 state SSC or watch list species (see State Species of Concern and Watch List Species section) with potential to occur. No federal or state listed plant species are known to occur in the Project or Evaluation Areas; however four CNPS sensitive plants have been documented within the Project Area and several other have the potential to occur (see Special Status Plant Species section). There is no designated critical habitat for any wildlife or plant species in the Project. Tier 3 field studies will help confirm presence or absence of many of these species (see Conclusion and Next Steps section).

2. Does the landscape contain areas where development is precluded by law or designated as sensitive according to scientifically credible information?

A desktop review of publicly available information did not reveal any areas on the landscape where development is precluded by law, although 2.0 % of the Project Area is classified as wetlands (see Wetlands and Riparian Areas section). Two categorized sensitive habitats have the potential to occur in Project Area including alkali seep and northern interior cypress forest (see Sensitive Habitats section). Tier 3 field studies will help determine the presence or absence of any sensitive areas in the Project (see Conclusion and Next Steps section).

3. Are there plant communities of concern present or likely to be present at the site?

No federal or state listed plant species are known to occur in the Project or Evaluation Areas; however one listed species (see Slender Orcutt Grass section) in known to occur within 10 miles of the Project. Numerous CNPS-designated sensitive plant species have potential to occur in the Project Area and four have been documented as occurring in the Project Area (see Special Status Plant Species section). Tier 3 field studies will help determine the occurrence of plant communities of concern at the Project (see Conclusion and Next Steps section).

4. Are there known critical areas of congregation of species of concern, including, but not limited to: maternity roosts, hibernacula, staging areas, winter ranges, nesting sites, migration stopover or corridors, leks, or other areas of seasonal importance?

There are not any known critical areas of congregation of species of concern within the Project Area, although numerous scattered clearcuts throughout the Project might concentrate prey for raptors (see Areas of Potentially High Prey Density). It is likely that there are other areas (e.g., pooled water, large trees) within the Project and Evaluation Areas which may serve as congregation points for birds and bats, and possibly bird and bat species of concern (see Wetlands and Riparian Areas and Potential Raptor Nesting Habitat sections). Tier 3 field studies will help determine the presence or absence of critical congregation areas in the Project (see Conclusion and Next Steps section).

5. Using best available scientific information has the developer or relevant federal, state, tribal, and/or local agency identified the potential presence of a population of a species of habitat fragmentation concern?

The Project Area consists exclusively of private lands managed for timber production. As such, modern land use of the Project has already led to a fragmented landscape (see Table 1), and it is unlikely that populations of species with high fragmentation concern are present. However, Tier 3 field studies will help determine whether any species prone to impacts from habitat fragmentation are present (see Conclusion and Next Steps section).

6. Which species of birds and bats, especially those known to be at risk by wind energy facilities, are likely to use the proposed site based on an assessment of site attributes?

Many species of birds and bats are likely to use the Project Area at some point during the year (see Raptors, Bird Migration, Breeding Birds and Bats sections); individual species accounts for listed birds are also included (see Federal Listed Species and State Listed Species sections). There are 17 diurnal raptor species, 11 owls, and one vulture which have the potential to occur within the Project. Of these, seven raptors, nine owls, and one vulture may breed within the Project or Evaluation Areas, including state-listed bald eagles and Swainson's hawks, as well as other sensitive bird species (see Raptors section). Diurnal raptors, some owls, and vultures are known to be at risk by wind energy facilities. There are 17 species of bats with the potential to occur in the Project (see Bats section), including both hoary and silver-haired bats, which are known to be at risk by wind energy facilities; an additional seven of 19 species recorded as fatalities at wind facilities may occur at the Project. Tier 3 field studies will help refine the species present.

7. Is there a potential for significant adverse impacts to species of concern based on the answers to the questions above, and considering the design of the proposed project?

Based on the design of the proposed Project and following a desktop review of publicly available information on the Project and Evaluation Areas, there does not appear to be a potential for significant adverse impacts to species of concern that could occur through development of the Fountain Wind Project (see Conclusion and Next Steps section). However, a number of pre-construction baseline biological studies are recommended in order to properly characterize wildlife use and evaluate the biotic resources within the Project Area (see Conclusion and Next Steps section).

## CONCLUSION AND NEXT STEPS

Based on this SCS, the Project does not appear to have a high potential for conflict with the majority of wildlife and plant issues listed in Table 12. Regardless, a number of pre-construction baseline wildlife and botanical studies are recommended for the Project with the purpose of characterizing wildlife use (particularly avian and bat use) within the Project Area, estimating impacts of the proposed facility on sensitive wildlife and botanical resources, and to assist with siting project facilities to minimize impacts to the extent practicable. Baseline studies recommended at this time are presented in Table 13 and include the following:

- Year round large bird/eagle use surveys consistent with recommendations presented in the USFWS Eagle Conservation Plan Guidance (ECPG; USFWS 2013), designed to characterize bald and golden eagle use of the Project Area. Eagle surveys will include collection of use data for other raptor and large bird species.
- Small bird use surveys, consistent with recommendations presented in the WEG (USFWS 2012a) and the California Wind Energy Guidelines (CEC and CDFG 2007), designed to evaluate small bird use of the Project Area.
- Nesting raptor surveys with an emphasis on bald and golden eagles and other sensitive raptor species as recommended in the WEG (USFWS 2012a) and the ECPG (USFWS 2013).
- Bat acoustic monitoring during the spring, summer, and fall using methods recommended in the WEG (USFWS 2012a) and the California Wind Energy Guidelines (CEC and CDFG 2007).



• A habitat assessment and rare plant survey, following methods consistent with CDFW protocols for surveying and evaluating impacts to special status plants and natural communities (CDFG 2009).

The large bird/eagle and small bird use surveys listed above should be sufficient to provide a baseline assessment of species composition, spatial and temporal use, and risk assessment for bird species occurring within the Project Area and the need for additional studies or more detailed spatial distribution mapping. Early and regular consultation with the USFWS and CDFW is recommended, as it is possible that additional species-specific surveys for sensitive bird, mammal, and amphibian species may be encouraged by these agencies. The following Table (13) includes a column for Tier 2 questions. This is intended to highlight how recommended Tier 3 field studies will address information gaps identified during Tier 2 site characterization, and ties directly to information presented in the preceding USFWS Land-Based Wind Energy Guidelines Tier 2 section.

Study	Purpose	Information Gaps Addressed from USFWS Tier 2 Question(s)	Timing
Large bird / Eagle use surveys	To assess spatial and temporal use of the Project Area by bald and golden eagles and other raptor species	Question 1, Question 4, Question 6, Question 7	Year-round
Small bird use surveys	To assess spatial and temporal avian use of the Project Area, with a focus of small bird use	Question 1, Question 4, Question 5, Question 6	Year-round
Nesting raptor surveys	To locate nests that may be subject to disturbance and/or displacement effects from Project construction and/or operation, particularly nests of bald or golden eagles or other sensitive raptor species	Question 1, Question 4, Question 5, Question 6, Question 7	Twice during late winter through early summer breeding season
Bat acoustic surveys	To estimate the level of, and seasonal and spatial patterns of, bat activity within the Project Area	Question 1, Question 5, Question 6, Question 7	A continuous spring, summer, and fall survey period
Habitat assessment and rare plant survey	To determine the presence, as well as the spatial distribution, of state and federal threatened and endangered species, CNPS rare species, species of concern, and other special-status plant species within the Project Area	Question 1, Question 2, Question 3, Question 5, Question 7	Spring and early summer when target sensitive species are in flower

 Table 13. Recommended Pre-construction Wildlife and Botanical Studies for the Fountain Wind Project.



## LITERATURE CITED

- AECOM. 2013. Annual Monitoring Report: July 2012 June 2013. Solano Wind Project Phase 3. Prepared for SMUD - Environmental Management, Sacramento, California. Prepared by AECOM, Sacramento, California. September 2013.
- Anderson, R., N. Neuman, J. Tom, W.P. Erickson, M.D. Strickland, M. Bourassa, K.J. Bay, and K.J. Sernka. 2004. Avian Monitoring and Risk Assessment at the Tehachapi Pass Wind Resource Area, California. Period of Performance: October 2, 1996 May 27, 1998. NREL/SR-500-36416. National Renewable Energy Laboratory, Golden, Colorado. September 2004. <u>http://www.nrel.gov/docs/fy04osti/36416.pdf</u>
- ARCADIS U.S., Inc. 2013. Fall 2012 and Spring 2013 Avian and Bat Post-Construction Mortality Monitoring Report: Pioneer Trail Wind Farm. Prepared for E.On Climate & Renewables, North America. Prepared by ARCADIS U.S., Inc., Milwaukee, Wisconsin. August 2013.
- Arnett, E. 2007. Report from the Bats and Wind Energy Cooperative (Bwec) on Collaborative Work and Plans. Presentation at the National Wind Coordinating Collaborative (NWCC) Wildlife Workgroup Meeting, Boulder Colorado. Conservation International. November 14th, 2007. Information available at <u>www.nationalwind.org</u>
- Arnett, E.B., K. Brown, W.P. Erickson, J. Fiedler, B.L. Hamilton, T.H. Henry, A. Jain, G.D. Johnson, J. Kerns, R.R. Koford, C.P. Nicholson, T. O'Connell, M. Piorkowski, and R. Tankersley, Jr. 2008. Patterns of Bat Fatalities at Wind Energy Facilities in North America. Journal of Wildlife Management 72(1): 61-78.
- Arnett, E.B., W.P. Erickson, J. Kerns, and J. Horn. 2005a. Relationships between Bats and Wind Turbines in Pennsylvania and West Virginia: An Assessment of Fatality Search Protocols, Patterns of Fatality, and Behavioral Interactions with Wind Turbines. Prepared for the Bats and Wind Energy Cooperative. March 2005.
- Arnett, E.B., W.P. Erickson, J. Kerns, and J. Horn. 2005b. Relationships between Bats and Wind Turbines in Pennsylvania and West Virginia: An Assessment of Fatality Search Protocols, Patterns of Fatality, and Behavioral Interactions with Wind Turbines. Final Report. Prepared for Bats and Wind Energy Cooperative, Bat Conservation International, Austin, Texas. June 2005. Available online at: <u>http://www.batsandwind.org/pdf/ar2004.pdf</u>
- Arnett, E.B., M.R. Schirmacher, C.D. Hein, and M.M.P. Huso. 2011. Patterns of Bird and Bat Fatality at the Locust Ridge Ii Wind Project, Pennsylvania. 2009-2010 Final Report. Prepared for the Bats and Wind Energy Cooperative (BWEC) and the Pennsylvania Game Commission (PGC). Prepared by Bat Conservation International (BCI), Austin, Texas. January 2011.
- Arnett, E.B., M.R. Schirmacher, M.M.P. Huso, and J.P. Hayes. 2009. Effectiveness of Changing Wind Turbine Cut-in Speed to Reduce Bat Fatalities at Wind Facilities: 2008 Annual Report. Prepared for the Bats and Wind Energy Cooperative (BWEC) and the Pennsylvania Game Commission. Bat Conservation International (BCI), Austin, Texas. April 2009. <u>http://www.batsandwind.org/ pdf/Curtailment 2008 Final Report.pdf</u>
- Arnett, E.B., M.R. Schirmacher, M.M.P. Huso, and J.P. Hayes. 2010. Patterns of Bat Fatality at the Casselman Wind Project in South-Central Pennsylvania. 2009 Annual Report. Annual report prepared for the Bats and Wind Energy Cooperative (BWEC) and the Pennsylvania Game Commission. Bat Conservation International (BCI), Austin, Texas. January 2010.



- Audubon Society (Audubon). 2017. The Important Bird Areas. Available online at: <u>http://www.audubon.org/bird/iba</u>; Fall River Valley IBA, <u>http://iba.audubon.org/iba/profileReport.do?siteId=109&nav</u> <u>Site=search&pagerOffset=35&page=2</u>; Upper McCloud River IBA, <u>http://iba.audubon.org/iba/profileReport.do?siteId=113&navSite=search&pagerOffset=70&page=3</u>
- Baerwald, E.F. 2008. Variation in the Activity and Fatality of Migratory Bats at Wind Energy Facilities in Southern Alberta: Causes and Consequences. Thesis. University of Calgary, Calgary, Alberta, Canada.
- Bald and Golden Eagle Protection Act (BGEPA). 1940. 16 United States Code (USC) § 668-668d. Bald Eagle Protection Act of 1940, June 8, 1940, Chapter 278, Section (§) 2, 54 Statute (Stat.) 251; Expanded to include the related species of the golden eagle October 24, 1962, Public Law (PL) 87-884, 76 Stat. 1246. As amended: October 23, 1972, PL 92-535, § 2, 86 Stat. 1065; November 8, 1978, PL 95-616, § 9, 92 Stat. 3114.
- Bat Conservation International, Inc. (BCI). 2015a. Species Profiles: *Parastrellus Hesperus*. Canyon bat, formerly western pipistrelle (*Pipistrellus hesperus*). Updated March 2015. Bat Conservation International, Inc. Austin, Texas. Available online at: <u>http://www.batcon.org/resources/media-education/species-profiles/detail/1937</u>
- Bat Conservation International, Inc. (BCI). 2015b. Species Profiles: *Perimyotis Subflavus*. Tri-colored bat, formerly eastern pipistrelle (*Pipistrellus subflavus*). Updated March 2015. Bat Conservation International, Inc. Austin, Texas. Available online at: <u>http://www.batcon.org/resources/media-education/species-profiles/detail/2345</u>
- Bat Conservation International (BCI). 2016. Bat Species: Us Bats. BCI, Inc., Austin, Texas. Accessed October 2016. Homepage: <u>http://www.batcon.org</u>; Species profiles available online at: <u>http://www.batcon.org/resources/media-education/species-profiles</u>, species ranges from 2003-2016 data.
- BHE Environmental, Inc. (BHE). 2010. Post-Construction Bird and Bat Mortality Study: Cedar Ridge Wind Farm, Fond Du Lac County, Wisconsin. Interim Report prepared for Wisconsin Power and Light, Madison, Wisconsin. Prepared by BHE Environmental, Inc. Cincinnati, Ohio. February 2010.
- BHE Environmental, Inc. (BHE). 2011. Post-Construction Bird and Bat Mortality Study: Cedar Ridge Wind Farm, Fond Du Lac County, Wisconsin. Final Report. Prepared for Wisconsin Power and Light, Madison, Wisconsin. Prepared by BHE Environmental, Inc. Cincinnati, Ohio. February 2011.
- BioResource Consultants, Inc. (BRC). 2010. 2009/2010 Annual Report: Bird and Bat Mortality Monitoring, Pine Tree Wind Farm, Kern County, California. To the Los Angeles Department of Water and Power, from AECOM, Irvine, California. Report prepared by BioResource Consultants, Inc., Ojai, California. October 14, 2010.
- Brown, K., K.S. Smallwood, and B. Karas. 2013. Final 2012-2013 Annual Report, Avian and Bat Monitoring Project, Vasco Winds, Llc. Prepared for NextEra Energy Resources, Livermore, California. Prepared by Ventus Environmental Solutions, Portland, Oregon. September 2013.
- Brown, W.K. and B.L. Hamilton. 2004. Bird and Bat Monitoring at the Mcbride Lake Wind Farm, Alberta, 2003-2004. Report for Vision Quest Windelectric, Inc., Calgary, Alberta, Canada. September 2004.
- Brown, W.K. and B.L. Hamilton. 2006a. Bird and Bat Interactions with Wind Turbines Castle River Wind Facility, Alberta, 2001-2002. Report for Vision Quest Windelectric, Inc., Calgary, Alberta, Canada.



- Brown, W.K. and B.L. Hamilton. 2006b. Monitoring of Bird and Bat Collisions with Wind Turbines at the Summerview Wind Power Project, Alberta: 2005-2006. Prepared for Vision Quest Windelectric, Calgary, Alberta by TAEM Ltd., Calgary, Alberta, and BLH Environmental Services, Pincher Creek, Alberta. September 2006. <u>http://www.batsandwind.org/pdf/Brown2006.pdf</u>
- CalFire. 2015. Fire Perimeters (fire15\_1). Edition 2014 version 2. Available online at: <u>http://frap.cdf.ca.</u> <u>gov/data/frapgisdata/select.asp</u>
- Calflora. 2017. Information on California Plants for Education, Research and Conservation, Based on Data Contributed by Dozens of Public and Private Institutions and Individuals, Including the Consortium of California Herbaria. [Web application.] The Calflora Database [a non-profit organization], Berkeley, California. Accessed January 2017. Available online at: <u>http://www. calflora.org/</u>
- California Department of Fish and Game (CDFG). 2009. Protocols for Surveying and Evaluating Impacts to Special Status Native Plant Populations and Natural Communities. <u>http://www.dfg.ca.gov/biogeodata/cnddb/plants\_and\_animals.asp</u>
- California Department of Fish and Wildlife (CDFW). 2017. Special Animals List. CDFW California Natural Diversity Database. Periodic publication. January 2017. 51 pp. Available online at: <u>https://nrm.dfg.ca.gov/FileHandler.ashx?DocumentID=109406&inline</u>

California Endangered Species Act (CESA). 1984. Fish and Game Code §§ 2050 - 2115.5.

- California Energy Commission (CEC) and California Department of Fish and Game (CDFG). 2007. California Guidelines for Reducing Impacts to Birds and Bats from Wind Energy Development. Commission Final Report. CEC, Renewables Committee, and Energy Facilities Siting Division, and CDFG, Resources Management and Policy Division. CEC-700-2007-008-CMF.
- California Native Plant Society (CNPS). 2001. Inventory of Rare and Endangered Plants in California. Sixth Edition. Rare Plant Scientific Advisory Committee, David P. Tibor, Convening Editor. CNPS, Sacramento, California.
- California Native Plant Society (CNPS). 2017. Inventory of Rare and Endangered Plants. (online edition, v8-02). Accessed January 2017. California Native Plant Society. Sacramento, California. Online at: <u>http://www.rareplants.cnps.org</u>
- California Natural Diversity Database (CNDDB). 2017. Inventory of the Status and Location of Rare Plants and Animals in California. State of California, Natural Resources Agency, Department of Fish and Wildlife (CDFW), Biogeographic Data Branch, CNDDB. Accessed January 2017. Available online at: <u>https://www.wildlife.ca.gov/Data/CNDDB</u>
- California Wildlife Habitat Relationships (CWHR). 2017. California Wildlife Habitat Relationships (CWHR) Life History Accounts and Range Maps. CWHR System. California Department of Fish and Game, Sacramento, California. Accessed January 2017. Available online at: <u>http://www.dfg.ca.</u> <u>gov/biogeodata/cwhr/cawildlife.aspx</u>
- Chatfield, A. and K. Bay. 2014. Post-Construction Studies for the Mustang Hills and Alta VIII Wind Energy Facilities, Kern County, California. Final Report for the First Year of Operation: July 2012 -October 2013. Prepared for EverPower Wind Holdings, Inc. and Brookfield Renewable Energy Group. Prepared by Western EcoSystems Technology, Inc. (WEST), Cheyenne, Wyoming. February 28, 2014.



- Chatfield, A., W. Erickson, and K. Bay. 2009. Avian and Bat Fatality Study, Dillon Wind-Energy Facility, Riverside County, California. Final Report: March 26, 2008 - March 26, 2009. Prepared for Iberdrola Renewables, Portland, Oregon. Prepared by Western EcoSystems Technology, Inc. (WEST), Cheyenne, Wyoming. June 3, 2009.
- Chatfield, A., W.P. Erickson, and K. Bay. 2010. Final Report: Avian and Bat Fatality Study at the Alite Wind-Energy Facility, Kern County, California. Final Report: June 15, 2009 – June 15, 2010. Prepared for CH2M HILL, Oakland, California. Prepared by Western EcoSystems Technology, Inc. (WEST), Cheyenne, Wyoming.
- Chatfield, A., D. Riser-Espinoza, and K. Bay. 2014. Bird and Bat Mortality Monitoring at the Alta Wind Energy Center, Phases I - V, Kern County, California. Final Report for the Second Year of Operation: March 4, 2013 - March 6, 2014. Prepared for Alta Windpower Development, LLC, Mojave, California. Prepared by Western EcoSystems Technology, Inc. (WEST), Cheyenne, Wyoming. August 22, 2014.
- Chatfield, A. and D. Russo. 2014. Post-Construction Avian and Bat Fatality Monitoring for the Pinyon Pines I & Ii Wind Energy Project, Kern County, California. Final Report for the First Year of Operation: March 2013 - March 2014. Prepared for MidAmerican Renewables, LLC, Des Moines, Iowa, and Alta Windpower Development, LLC, Mojave, California. Prepared by Western EcoSystems Technology, Inc. (WEST), Cheyenne, Wyoming. July 28, 2014.
- Chatfield, A., M. Sonnenberg, and K. Bay. 2012. Avian and Bat Mortality Monitoring at the Alta-Oak Creek Mojave Project, Kern County, California. Final Report for the First Year of Operation March 22, 2011 – June 15, 2012. Prepared for Alta Windpower Development, LLC, Mojave, California. Prepared by Western EcoSystems Technology, Inc. (WEST), Cheyenne, Wyoming. September 12, 2012.
- Chodachek, K., K. Adachi, and G. DiDonato. 2015. Post Construction Fatality Surveys for the Prairie Rose Wind Energy Facility, Rock County, Minnesota. Final Report: April 15 to June 13, 2014, and August 15 to October 29, 2014. Prepared for Enel Green Power, North America, San Diego, California. Prepared by Western EcoSystems Technology, Inc. (WEST), Bismarck, North Dakota. January 23, 2015.
- Chodachek, K., C. Derby, K. Adachi, and T. Thorn. 2014. Post-Construction Fatality Surveys for the Pioneer Prairie li Wind Energy Facility, Mitchell County, Iowa. Final Report: July 1 – October 18, 2013. Prepared for EDP Renewables, North America LLC, Houston, Texas. Prepared by Western EcoSystems Technology Inc. (WEST), Bismarck, North Dakota. April 2014.
- Chodachek, K., C. Derby, M. Sonnenberg, and T. Thorn. 2012. Post-Construction Fatality Surveys for the Pioneer Prairie Wind Farm I Llc Phase Ii, Mitchell County, Iowa: April 4, 2011 – March 31, 2012. Prepared for EDP Renewables, North America LLC, Houston, Texas. Prepared by Western EcoSystems Technology, Inc. (WEST), Bismarck, North Dakota. August 27, 2012.
- Cryan, P.M. and J.P. Veilleux. 2007. Migration and the Use of Autumn, Winter, and Spring Roosts by Tree Bats. *In*: Bats and Forests. M. J. Lacki, J. P. Hayes, and A. Kurta, eds. The Johns Hopkins University Press, Baltimore, Maryland. Pp. 153-175.
- Derby, C., K. Chodachek, and K. Bay. 2010a. Post-Construction Bat and Bird Fatality Study Crystal Lake II Wind Energy Center, Hancock and Winnebago Counties, Iowa. Final Report: April 2009-October 2009. Prepared for NextEra Energy Resources, Juno Beach, Florida. Prepared by Western EcoSystems Technology, Inc. (WEST), Bismarck, North Dakota. June 2, 2010.



- Derby, C., K. Chodachek, K. Bay, and A. Merrill. 2010b. Post-Construction Fatality Survey for the Buffalo Ridge I Wind Project. May 2009 - May 2010. Prepared for Iberdrola Renewables, Inc., Portland, Oregon. Prepared by Western EcoSystems Technology, Inc. (WEST), Bismarck, North Dakota.
- Derby, C., K. Chodachek, K. Bay, and A. Merrill. 2010c. Post-Construction Fatality Surveys for the Elm Creek Wind Project: March 2009- February 2010. Prepared for Iberdrola Renewables, Inc. (IRI), Portland, Oregon. Prepared by Western EcoSystems Technology, Inc. (WEST), Bismarck, North Dakota.
- Derby, C., K. Chodachek, K. Bay, and A. Merrill. 2010d. Post-Construction Fatality Surveys for the Moraine II Wind Project: March - December 2009. Prepared for Iberdrola Renewables, Inc. (IRI), Portland, Oregon. Prepared by Western EcoSystems Technology, Inc. (WEST), Bismarck, North Dakota.
- Derby, C., K. Chodachek, K. Bay, and A. Merrill. 2010e. Post-Construction Fatality Surveys for the Winnebago Wind Project: March 2009- February 2010. Prepared for Iberdrola Renewables, Inc. (IRI), Portland, Oregon. Prepared by Western EcoSystems Technology, Inc. (WEST), Bismarck, North Dakota.
- Derby, C., K. Chodachek, K. Bay, and S. Nomani. 2011a. Post-Construction Fatality Surveys for the Barton I and Ii Wind Project: Iri. March 2010 - February 2011. Prepared for Iberdrola Renewables, Inc. (IRI), Portland, Oregon. Prepared by Western EcoSystems Technology, Inc. (WEST), Bismarck, North Dakota. Version: September 28, 2011.
- Derby, C., K. Chodachek, K. Bay, and S. Nomani. 2011b. Post-Construction Fatality Surveys for the Rugby Wind Project: Iberdrola Renewables, Inc. March 2010 - March 2011. Prepared for Iberdrola Renewables, Inc. (IRI), Portland, Oregon. Prepared by Western EcoSystems Technology, Inc. (WEST), Bismarck, North Dakota. Version: October 14, 2011.
- Derby, C., K. Chodachek, and M. Sonnenberg. 2012a. Post-Construction Casualty Surveys for the Buffalo Ridge II Wind Project. Iberdrola Renewables: March 2011- February 2012. Prepared for Iberdrola Renewables, LLC, Portland, Oregon. Prepared by Western EcoSystems Technology, Inc. (WEST), Bismarck, North Dakota. August 31, 2012.
- Derby, C., K. Chodachek, and M. Sonnenberg. 2012b. Post-Construction Fatality Surveys for the Elm Creek II Wind Project. Iberdrola Renewables: March 2011-February 2012. Prepared for Iberdrola Renewables, LLC, Portland, Oregon. Prepared by Western EcoSystems Technology, Inc. (WEST), Bismarck, North Dakota. October 8, 2012.
- Derby, C., K. Chodachek, T. Thorn, K. Bay, and S. Nomani. 2011c. Post-Construction Fatality Surveys for the Prairiewinds ND1 Wind Facility, Basin Electric Power Cooperative, March - November 2010.
   Prepared for Basin Electric Power Cooperative, Bismarck, North Dakota. Prepared by Western EcoSystems Technology, Inc. (WEST), Bismarck, North Dakota. August 2, 2011.
- Derby, C., K. Chodachek, T. Thorn, and A. Merrill. 2012c. Post-Construction Surveys for the Prairiewinds ND1 (2011) Wind Facility Basin Electric Power Cooperative: March - October 2011. Prepared for Basin Electric Power Cooperative, Bismarck, North Dakota. Prepared by Western Ecosystems Technology, Inc. (WEST), Bismarck, North Dakota. August 31, 2012.
- Derby, C., A. Dahl, K. Bay, and L. McManus. 2011d. 2010 Post-Construction Monitoring Results for the Wessington Springs Wind Energy Facility, South Dakota. Final Report: March 9 – November 16, 2010. Prepared for Wessington Wind Energy Center, LLC, Juno Beach, Florida. Prepared by Western EcoSystems Technology, Inc. (WEST), Bismarck, North Dakota. November 22, 2011.

- Derby, C., A. Dahl, and G. DiDonato. 2014. Post-Construction Fatality Monitoring Studies for the Prairiewinds SD1 Wind Energy Facility, South Dakota. Final Report: March 2013 - February 2014. Prepared for Basin Electric Power Cooperative, Bismarck, North Dakota. Prepared by Western EcoSystems Technology, Inc. (WEST), Bismarck, North Dakota.
- Derby, C., A. Dahl, W. Erickson, K. Bay, and J. Hoban. 2007. Post-Construction Monitoring Report for Avian and Bat Mortality at the Nppd Ainsworth Wind Farm. Unpublished report prepared by Western EcoSystems Technology, Inc. (WEST), Cheyenne, Wyoming, for the Nebraska Public Power District.
- Derby, C., A. Dahl, and D. Fox. 2013a. Post-Construction Fatality Monitoring Studies for the Prairiewinds Sd1 Wind Energy Facility, South Dakota. Final Report: March 2012 - February 2013. Prepared for Basin Electric Power Cooperative, Bismarck, North Dakota. Prepared by Western EcoSystems Technology, Inc. (WEST), Bismarck, North Dakota. November 13, 2013.
- Derby, C., A. Dahl, and A. Merrill. 2012d. Post-Construction Monitoring Results for the Prairiewinds SD1 Wind Energy Facility, South Dakota. Final Report: March 2011 - February 2012. Prepared for Basin Electric Power Cooperative, Bismarck, North Dakota. Prepared by Western EcoSystems Technology, Inc. (WEST), Bismarck, North Dakota. September 27, 2012.
- Derby, C., A. Dahl, A. Merrill, and K. Bay. 2010f. 2009 Post-Construction Monitoring Results for the Wessington Springs Wind-Energy Facility, South Dakota. Final Report. Prepared for Wessington Wind Energy Center, LLC, Juno Beach, Florida. Prepared by Western EcoSystems Technology, Inc. (WEST), Bismarck, North Dakota. August 19, 2010.
- Derby, C., G. Iskali, S. Howlin, T. Thorn, T. Lyon, and A. Dahl. 2013b. Post-Construction Monitoring Results for the Big Smile Wind Farm, Roger Mills County, Oklahoma. Final Report: March 2012 to February 2013. Prepared for Acciona Wind Energy, Chicago, Illinois. Prepared by Western EcoSystems Technology, Inc. (WEST), Bismarck, North Dakota. June 12, 2013.
- Derby, C., G. Iskali, M. Kauffman, T. Thorn, T. Lyon, and A. Dahl. 2013c. Post-Construction Monitoring Results, Red Hills Wind Farm, Roger Mills and Custer Counties, Oklahoma. Final Report: March 2012 to March 2013. Prepared for Acciona Wind Energy, Chicago, Illinois. Prepared by Western EcoSystems Technology, Inc. (WEST), Bismarck, North Dakota. June 12, 2013.
- Derby, C., J. Ritzert, and K. Bay. 2010g. Bird and Bat Fatality Study, Grand Ridge Wind Resource Area, Lasalle County, Illinois. January 2009 - January 2010. Prepared for Grand Ridge Energy LLC, Chicago, Illinois. Prepared by Western EcoSystems Technology, Inc. (WEST), Bismarck, North Dakota. July 13, 2010. Revised January 2011.
- Downes, S. and R. Gritski. 2012a. Harvest Wind Project Wildlife Monitoring Report: January 2010 January 2012. Prepared for Harvest Wind Project, Roosevelt, Washington. Prepared by Northwest Wildlife Consultants, Inc., Pendleton, Oregon May 1, 2012.
- Downes, S. and R. Gritski. 2012b. White Creek Wind I Wildlife Monitoring Report: November 2007 -November 2011. Prepared for White Creek Wind I, LLC, Roosevelt, Washington. Prepared by Northwest Wildlife Consultants, Inc., Pendleton, Oregon May 1, 2012.
- Endangered Species Act (ESA). 1973. 16 United States Code (USC) §§ 1531-1544, Public Law (PL) 93-205, December 28, 1973, as amended, PL 100-478 [16 USC 1531 *et seq.*]; 50 Code of Federal Regulations (CFR) 402.



- Enk, T., K. Bay, M. Sonnenberg, J. Baker, M. Kesterke, J.R. Boehrs, and A. Palochak. 2010. Biglow Canyon Wind Farm Phase I Post-Construction Avian and Bat Monitoring Second Annual Report, Sherman County, Oregon. January 26, 2009 - December 11, 2009. Prepared for Portland General Electric Company, Portland, Oregon. Prepared by Western EcoSystems Technology, Inc.(WEST) Cheyenne, Wyoming, and Walla Walla, Washington. April 2010.
- Enk, T., K. Bay, M. Sonnenberg, and J.R. Boehrs. 2012a. Year 1 Avian and Bat Monitoring Report: Biglow Canyon Wind Farm Phase III, Sherman County, Oregon. September 13, 2010 -September 9, 2011. Prepared for Portland General Electric Company, Portland, Oregon. Prepared by Western EcoSystems Technology, Inc. (WEST), Cheyenne, Wyoming, and Walla Walla, Washington. April 24, 2012.
- Enk, T., K. Bay, M. Sonnenberg, and J.R. Boehrs. 2012b. Year 2 Avian and Bat Monitoring Report: Biglow Canyon Wind Farm Phase II, Sherman County, Oregon. September 13, 2010 - September 15, 2011. Prepared for Portland General Electric Company, Portland, Oregon. Prepared by Western EcoSystems Technology, Inc. (WEST), Cheyenne, Wyoming, and Walla Walla, Washington. April 23, 2012.
- Enk, T., K. Bay, M. Sonnenberg, J. Flaig, J.R. Boehrs, and A. Palochak. 2011a. Year 1 Post-Construction Avian and Bat Monitoring Report: Biglow Canyon Wind Farm Phase II, Sherman County, Oregon. September 10, 2009 - September 12, 2010. Prepared for Portland General Electric Company, Portland, Oregon. Prepared by Western EcoSystems Technology, Inc. (WEST), Cheyenne, Wyoming, and Walla Walla, Washington. January 7, 2011.
- Enk, T., C. Derby, K. Bay, and M. Sonnenberg. 2011b. 2010 Post-Construction Fatality Monitoring Report, Elkhorn Valley Wind Farm, Union County, Oregon. January – December 2010. Prepared for EDP Renewables, North America LLC, Houston, Texas. Prepared by Western EcoSystems Technology, Inc. (WEST), Walla Walla, Washington, and Cheyenne, Wyoming. December 8, 2011.
- Enz, T. and K. Bay. 2010. Post-Construction Avian and Bat Fatality Monitoring Study, Tuolumne Wind Project, Klickitat County, Washington. Final Report: April 20, 2009 - April 7, 2010. Prepared for Turlock Irrigation District, Turlock, California. Prepared by Western EcoSystems Technology, Inc. (WEST), Cheyenne, Wyoming. July 6, 2010.
- Enz, T. and K. Bay. 2011. Post-Construction Monitoring at the Linden Ranch Wind Farm, Klickitat County, Washington. Final Report: June 30, 2010 - July 17, 2011. Prepared for EnXco. Prepared by Western EcoSystems Technology, Inc. (WEST), Cheyenne, Wyoming. November 10, 2011.
- Enz, T., K. Bay, S. Nomani, and M. Kesterke. 2011. Bird and Bat Fatality Monitoring Study, Windy Flats and Windy Point II Wind Energy Projects, Klickitat County, Washington. Final Report: February 1, 2010 January 14, 2011. Prepared for Windy Flats Partners, LLC, Goldendale, Washington. Prepared by Western EcoSystems Technology, Inc. (WEST), Cheyenne, Wyoming. August 19, 2011.
- Enz, T., K. Bay, M. Sonnenberg, and A. Palochak. 2012. Post-Construction Monitoring Studies for the Combine Hills Turbine Ranch, Umatilla County, Oregon. Final Report: January 7 - December 2, 2011. Prepared for Eurus Energy America Corporation, San Diego, California. Prepared by Western EcoSystems Technology, Inc. (WEST), Walla Walla, Washington.



- Erickson, W.P., J. Jeffrey, K. Kronner, and K. Bay. 2004. Stateline Wind Project Wildlife Monitoring Annual Report. July 2001 - December 2003. Technical report peer-reviewed by and submitted to FPL Energy, the Oregon Energy Facility Siting Council, and the Stateline Technical Advisory Committee. Western EcoSystems Technology, Inc. (WEST), Cheyenne, Wyoming, and Northwest Wildlife Consultants, Inc. (NWC), Pendleton, Oregon. December 2004. Available online at: <u>http://www.west-inc.com/reports/swp\_final\_dec04.pdf</u>
- Erickson, W.P., J.D. Jeffrey, and V.K. Poulton. 2008. Puget Sound Energy Wild Horse Wind Facility Avian and Bat Monitoring: First Annual Report: January–December, 2007. Prepared for Puget Sound Energy, Ellensburg, Washington. Prepared by by Western EcoSystems Technology, Inc. (WEST), Cheyenne, Wyoming. January 2008.
- Erickson, W.P., G.D. Johnson, M.D. Strickland, and K. Kronner. 2000. Avian and Bat Mortality Associated with the Vansycle Wind Project, Umatilla County, Oregon. Technical Report prepared by WEST, Inc., for Umatilla County Department of Resource Services and Development, Pendleton, Oregon. 21 pp.
- Erickson, W.P., K. Kronner, and K.J. Bay. 2007. Stateline 2 Wind Project Wildlife Monitoring Report, January - December 2006. Technical report submitted to FPL Energy, the Oregon Energy Facility Siting Council, and the Stateline Technical Advisory Committee.
- Erickson, W.P., K. Kronner, and R. Gritski. 2003. Nine Canyon Wind Power Project Avian and Bat Monitoring Report. September 2002 – August 2003. Prepared for the Nine Canyon Technical Advisory Committee and Energy Northwest by Western EcoSystems Technology, Inc. (WEST), Cheyenne, Wyoming, and Northwest Wildlife Consultants (NWC), Pendleton, Oregon. October 2003. <u>http://www.west-inc.com/reports/nine\_canyon\_monitoring\_final.pdf</u>
- Erickson, W.P., K. Kronner, and R. Gritski. 2005. Nine Canyon Wind Project Phase II, Fall 2004 Avian and Bat Monitoring Report: July 25 – November 2, 2004. Prepared for the Nine Canyon Technical Advisory Committee, Energy Northwest, by Western Ecosystems Technology, Inc. (WEST), Cheyenne, Wyoming and Northwest Wildlife Consultants, Inc. (NWC), Pendleton, Oregon. March 2005.
- Erickson, W.P. and L. Sharp. 2005. Phase 1 and Phase 1a Avian Mortality Monitoring Report for 2004-2005 for the Smud Solano Wind Project. Prepared for Sacramento Municipal Utility District (SMUD), Sacramento, California. Prepared by URS Sacramento, California and Western EcoSystems Technology, Inc. (WEST). August 2005.
- Fagen Engineering, LLC. 2014. 2013 Avian and Bat Monitoring Annual Report: Big Blue Wind Farm, Blue Earth, Minnesota. Prepared for Big Blue Wind Farm. Prepared by Fagen Engineering, LLC. May 2014.
- Fagen Engineering, LLC. 2015. 2014 Avian and Bat Monitoring Annual Report: Big Blue Wind Farm, Blue Earth, Minnesota. Prepared for Big Blue Wind Farm. Prepared by Fagen Engineering, LLC.
- Fiedler, J.K. 2004. Assessment of Bat Mortality and Activity at Buffalo Mountain Windfarm, Eastern Tennessee. Thesis. University of Tennessee, Knoxville, Tennessee. Available online at: <a href="http://www.tva.gov/environment/bmw">http://www.tva.gov/environment/bmw</a> report/bat mortality bmw.pdf
- Fiedler, J.K., T.H. Henry, R.D. Tankersley, and C.P. Nicholson. 2007. Results of Bat and Bird Mortality Monitoring at the Expanded Buffalo Mountain Windfarm, 2005. Tennessee Valley Authority. June 28, 2007.



- Fishman Ecological Services LLC. 2003. Carcass Survey Results for Seawest Windpower, Inc., Condon Site 2002-2003. Prepared for SeaWest WindPower Inc.
- Gauthreaux, S.A. Jr., C.G. Belser, and D. van Blaricom. 2003. Using a Network of Wsr 88-D Weather Surveillance Radars to Define Patterns of Bird Migration at Large Spatial Scales. *In*: Avian Migration. P. Berthold, E. Gwinner, and E. Sonnenschein, eds. Berlin: Springer. Pp. 335-346.
- Golder Associates. 2010. Report on Fall Post-Construction Monitoring, Ripley Wind Power Project, Acciona Wind. Report Number 09-1126-0029. Submitted to Suncor Energy Products Inc., Calgary, Alberta, and Acciona Wind Energy Canada, Toronto, Ontario. February 2010.
- Good, R.E., W.P. Erickson, A. Merrill, S. Simon, K. Murray, K. Bay, and C. Fritchman. 2011. Bat Monitoring Studies at the Fowler Ridge Wind Energy Facility, Benton County, Indiana: April 13 -October 15, 2010. Prepared for Fowler Ridge Wind Farm. Prepared by Western EcoSystems Technology, Inc. (WEST), Cheyenne, Wyoming. January 28, 2011.
- Good, R.E., A. Merrill, S. Simon, K. Murray, and K. Bay. 2012. Bat Monitoring Studies at the Fowler Ridge Wind Farm, Benton County, Indiana: April 1 - October 31, 2011. Prepared for the Fowler Ridge Wind Farm. Prepared by Western EcoSystems Technology, Inc. (WEST), Bloomington, Indiana. January 31, 2012.
- Good, R.E., J.P. Ritzert, and K. Adachi. 2013a. Post-Construction Monitoring at the Top Crop Wind Farm, Gundy and Lasalle Counties, Illinois. Final Report: May 2012 - May 2013. Prepared for EDP Renewables, Houston, Texas. Prepared by Western EcoSystems Technology, Inc. (WEST), Bloomington, Indiana. October 22, 2013.
- Good, R.E., M.L. Ritzert, and K. Adachi. 2013b. Post-Construction Monitoring at the Rail Splitter Wind Farm, Tazwell and Logan Counties, Illinois. Final Report: May 2012 - May 2013. Prepared for EDP Renewables, Houston, Texas. Prepared by Western EcoSystems Technology, Inc. (WEST), Bloomington, Indiana. October 22, 2013.
- Good, R.E., M. Sonnenburg, and S. Simon. 2013c. Bat Evaluation Monitoring Studies at the Fowler Ridge Wind Farm, Benton County, Indiana: August 1 - October 15, 2012. Prepared for the Fowler Ridge Wind Farm. Prepared by Western EcoSystems Technology, Inc. (WEST), Bloomington, Indiana. January 31, 2013.
- Grehan, J.R. 2008. Steel Winds Bird Mortality Study, Final Report, Lackawanna, New York. Prepared for Steel Winds LLC. April 2008.
- Griffith, G. E., J. M. Omernick, D. W. Smith, T. D. Cook, E. Tallyn, K. Moseley, and C. B. Johnson. 2016. Ecoregions of California. U.S. Geological Survey. Available online at: <u>http://dx.doi.org/10.3133</u> /ofr20161021
- Grinnell, J., J.S. Dixon, and J.M. Linsdale. 1937. Fur-Bearing Mammals of California. 2 Vols. University of California Press, Berkeley, California. 777pp.
- Gritski, R., S. Downes, and K. Kronner. 2010. Klondike III (Phase 1) Wind Power Project Wildlife Monitoring: October 2007-October 2009. Prepared for Iberdrola Renewables, Inc. (IRI), Portland, Oregon, for Klondike Wind Power III LLC. Prepared by Northwest Wildlife Consultants, Inc. (NWC), Pendleton, Oregon. April 21, 2010 (Updated September 2010). Available online at: <u>http://www.oregon.gov/energy/Siting/docs/KWP/KWPWildlifeReport091210.pdf</u>



- Gritski, R., S. Downes, and K. Kronner. 2011. Klondike liia (Phase 2) Wind Power Project Wildlife Monitoring: August 2008 - August 2010. Updated Final. Prepared for Iberdrola Renewables, Inc. (IRI), Portland, Oregon, for Klondike Wind Power III LLC. Prepared by Northwest Wildlife Consultants, Inc. (NWC), Pendleton, Oregon. Updated April 2011. Available online at: <u>http://www.oregon.gov/energy/Siting/docs/KWP/KWPWildlifeReport042711.pdf</u>
- Gritski, R. and K. Kronner. 2010a. Hay Canyon Wind Power Project Wildlife Monitoring Study: May 2009 -May 2010. Prepared for Iberdrola Renewables, Inc. (IRI), Hay Canyon Wind Power Project LLC. Prepared by Northwest Wildlife Consultants, Inc. (NWC), Pendleton, Oregon. September 20, 2010.
- Gritski, R. and K. Kronner. 2010b. Pebble Springs Wind Power Project Wildlife Monitoring Study: January 2009 - January 2010. Prepared for Iberdrola Renewables, Inc. (IRI), and the Pebble Springs Advisory Committee. Prepared by Northwest Wildlife Consultants, Inc. (NWC), Pendleton, Oregon. April 20, 2010.
- Gritski, R., K. Kronner, and S. Downes. 2008. Leaning Juniper Wind Power Project, 2006 2008. Wildlife Monitoring Final Report. Prepared for PacifiCorp Energy, Portland, Oregon. Prepared by Northwest Wildlife Consultants, Inc. (NWC), Pendleton, Oregon. December 30, 2008.
- Grodsky, S.M. and D. Drake. 2011. Assessing Bird and Bat Mortality at the Forward Energy Center. Final Report. Public Service Commission (PSC) of Wisconsin. PSC REF#:152052. Prepared for Forward Energy LLC. Prepared by Department of Forest and Wildlife Ecology, University of Wisconsin-Madison, Madison, Wisconsin. August 2011.
- Gruver, J. 2002. Assessment of Bat Community Structure and Roosting Habitat Preferences for the Hoary Bat (*Lasiurus Cinereus*) near Foote Creek Rim, Wyoming. Thesis. University of Wyoming, Laramie, Wyoming. 149 pp.
- Gruver, J., M. Sonnenberg, K. Bay, and W. Erickson. 2009. Post-Construction Bat and Bird Fatality Study at the Blue Sky Green Field Wind Energy Center, Fond Du Lac County, Wisconsin July 21 -October 31, 2008 and March 15 - June 4, 2009. Unpublished report prepared by Western EcoSystems Technology, Inc. (WEST), Cheyenne, Wyoming. December 17, 2009.
- Hale, A.M. and K.B. Karsten. 2010. Estimating Bird and Bat Mortality at a Wind Energy Facility in North-Central Texas. Presented at the National Wind Coordinating Collaborative (NWCC) Research Meeting VIII, October 19-21, 2010, Lakewood, Colorado. Available online at: <u>http://nationalwind.</u> <u>org/wpcontent/uploads/assets/research\_meetings/Research\_Meeting\_VIII\_Hale.pdf</u>
- Harvey & Associates. 2013. Montezuma II Wind Energy Center: Post Construction Monitoring Report, Year-1. Prepared by NextEra Montezuma II Wind, LLC, Juno Beach, Florida. Prepared by H.T. Harvey & Associates, Los Gatos, California. September 3, 2013.
- Harvey, M.J., J.S. Altenbach, and T.L. Best. 1999. Bats of the United States. Arkansas Game and Fish Commission and US Fish and Wildlife Service, Arkansas.
- Hein, C.D., A. Prichard, T. Mabee, and M.R. Schirmacher. 2013a. Avian and Bat Post-Construction Monitoring at the Pinnacle Wind Farm, Mineral County, West Virginia, 2012. Final Report. Bat Conservation International, Austin, Texas, and ABR, Inc., Forest Grove, Oregon. April 2013.
- Hein, C.D., A. Prichard, T. Mabee, and M.R. Schirmacher. 2013b. Effectiveness of an Operational Mitigation Experiment to Reduce Bat Fatalities at the Pinnacle Wind Farm, Mineral County, West Virginia, 2012. Bat Conservation International, Austin, Texas, and ABR, Inc., Forest Grove, Oregon. April 2013.



- Howe, R.W., W. Evans, and A.T. Wolf. 2002. Effects of Wind Turbines on Birds and Bats in Northeastern Wisconsin. Prepared by University of Wisconsin-Green Bay, for Wisconsin Public Service Corporation and Madison Gas and Electric Company, Madison, Wisconsin. November 21, 2002. 104 pp.
- ICF International. 2012. Montezuma Wind LLC (Montezuma I) 2011 Avian and Bat Fatality Monitoring Report. Prepared for NextEra Energy Resources. Prepared by ICF International, Sacramento, California. May 17, 2012.
- ICF International. 2013. Montezuma Wind Llc (Montezuma I) 2012 Avian and Bat Fatality Monitoring Report. Prepared for NextEra Energy Resources. Prepared by ICF International, Sacramento, California. May 2013.
- Insignia Environmental. 2009. 2008/2009 Annual Report for the Buena Vista Avian and Bat Monitoring Project. Prepared for Contra Costa County, Martinez, California. Prepared by Insignia Environmental, Palo Alto, California. September 4, 2009.
- Jacques Whitford Stantec Limited (Jacques Whitford). 2009. Ripley Wind Power Project Postconstruction Monitoring Report. Project No. 1037529.01. Report to Suncor Energy Products Inc., Calgary, Alberta, and Acciona Energy Products Inc., Calgary, Alberta. Prepared for the Ripley Wind Power Project Post-Construction Monitoring Program. Prepared by Jacques Whitford, Markham, Ontario. April 30, 2009.
- Jain, A. 2005. Bird and Bat Behavior and Mortality at a Northern Iowa Windfarm. M.S. Thesis. Iowa State University, Ames, Iowa.
- Jain, A., P. Kerlinger, R. Curry, and L. Slobodnik. 2007. Annual Report for the Maple Ridge Wind Power Project: Post-Construction Bird and Bat Fatality Study – 2006. Final Report. Prepared for PPM Energy and Horizon Energy and Technical Advisory Committee (TAC) for the Maple Ridge Project Study.
- Jain, A., P. Kerlinger, R. Curry, and L. Slobodnik. 2009a. Annual Report for the Maple Ridge Wind Power Project: Post-Construction Bird and Bat Fatality Study - 2007. Final report prepared for PPM Energy and Horizon Energy and Technical Advisory Committee (TAC) for the Maple Ridge Project Study. May 6, 2009.
- Jain, A., P. Kerlinger, R. Curry, L. Slobodnik, A. Fuerst, and C. Hansen. 2009b. Annual Report for the Noble Ellenburg Windpark, LLC, Postconstruction Bird and Bat Fatality Study - 2008. Prepared for Noble Environmental Power, LLC by Curry and Kerlinger, LLC. April 13, 2009.
- Jain, A., P. Kerlinger, R. Curry, L. Slobodnik, J. Histed, and J. Meacham. 2009c. Annual Report for the Noble Clinton Windpark, Llc, Postconstruction Bird and Bat Fatality Study - 2008. Prepared for Noble Environmental Power, LLC by Curry and Kerlinger, LLC. April 13, 2009.
- Jain, A., P. Kerlinger, R. Curry, L. Slobodnik, and M. Lehman. 2009d. Maple Ridge Wind Power Avian and Bat Fatality Study Report - 2008. Annual Report for the Maple Ridge Wind Power Project, Post-construction Bird and Bat Fatality Study - 2008. Prepared for Iberdrola Renewables, Inc, Horizon Energy, and the Technical Advisory Committee (TAC) for the Maple Ridge Project Study. Prepared by Curry and Kerlinger, LLC. May 14, 2009.
- Jain, A., P. Kerlinger, R. Curry, L. Slobodnik, J. Quant, and D. Pursell. 2009e. Annual Report for the Noble Bliss Windpark, LLC, Postconstruction Bird and Bat Fatality Study - 2008. Prepared for Noble Environmental Power, LLC by Curry and Kerlinger, LLC. April 13, 2009.



- Jain, A., P. Kerlinger, L. Slobodnik, R. Curry, A. Fuerst, and A. Harte. 2010a. Annual Report for the Noble Bliss Windpark, LLC: Postconstruction Bird and Bat Fatality Study - 2009. Prepared for Noble Environmental Power, LLC. Prepared by Curry and Kerlinger, LLC, Cape May, New Jersey. March 9, 2010.
- Jain, A., P. Kerlinger, L. Slobodnik, R. Curry, and A. Harte. 2011a. Annual Report for the Noble Wethersfield Windpark, Llc: Postconstruction Bird and Bat Fatality Study - 2010. Prepared for Noble Environmental Power, LLC. Prepared by Curry and Kerlinger, LLC, Cape May, New Jersey. January 22, 2011.
- Jain, A., P. Kerlinger, L. Slobodnik, R. Curry, and K. Russell. 2010b. Annual Report for the Noble Clinton Windpark, Llc: Postconstruction Bird and Bat Fatality Study - 2009. Prepared for Noble Environmental Power, LLC. Prepared by Curry and Kerlinger, LLC, Cape May, New Jersey. March 9, 2010.
- Jain, A., P. Kerlinger, L. Slobodnik, R. Curry, and K. Russell. 2010c. Annual Report for the Noble Ellenburg Windpark, Llc: Postconstruction Bird and Bat Fatality Study - 2009. Prepared for Noble Environmental Power, LLC. Prepared by Curry and Kerlinger, LLC, Cape May, New Jersey. March 14, 2010.
- Jain, A., P. Kerlinger, L. Slobodnik, R. Curry, and K. Russell. 2011b. Annual Report for the Noble Altona Windpark, Llc: Postconstruction Bird and Bat Fatality Study - 2010. Prepared for Noble Environmental Power, LLC. Prepared by Curry and Kerlinger, LLC, Cape May, New Jersey. January 22, 2011.
- Jain, A., P. Kerlinger, L. Slobodnik, R. Curry, and K. Russell. 2011c. Annual Report for the Noble Chateaugay Windpark, Llc: Postconstruction Bird and Bat Fatality Study - 2010. Prepared for Noble Environmental Power, LLC. Prepared by Curry and Kerlinger, LLC, Cape May, New Jersey. January 22, 2011.
- Jeffrey, J.D., K. Bay, W.P. Erickson, M. Sonneberg, J. Baker, M. Kesterke, J.R. Boehrs, and A. Palochak. 2009a. Portland General Electric Biglow Canyon Wind Farm Phase I Post-Construction Avian and Bat Monitoring First Annual Report, Sherman County, Oregon. January 2008 - December 2008. Technical report prepared for Portland General Electric Company, Portland, Oregon. Prepared by Western EcoSystems Technology (WEST) Inc., Cheyenne, Wyoming, and Walla Walla, Washington. April 29, 2009.
- Jeffrey, J.D., W.P. Erickson, K. Bay, M. Sonneberg, J. Baker, J.R. Boehrs, and A. Palochak. 2009b. Horizon Wind Energy, Elkhorn Valley Wind Project, Post-Construction Avian and Bat Monitoring, First Annual Report, January-December 2008. Technical report prepared for Telocaset Wind Power Partners, a subsidiary of Horizon Wind Energy, Portland, Oregon. Prepared by Western EcoSystems Technology, Inc., Cheyenne, Wyoming, and Walla Walla, Washington. May 4, 2009.
- Johnson, G., W. Erickson, and J. White. 2003a. Avian and Bat Mortality During the First Year of Operation at the Klondike Phase I Wind Project, Sherman County, Oregon. Technical report prepared for Northwestern Wind Power, Goldendale, Washington, by Western EcoSystems Technology, Inc. (WEST), Cheyenne, Wyoming. March 2003. <u>http://www.west-inc.com</u>
- Johnson, G.D. 2005. A Review of Bat Mortality at Wind-Energy Developments in the United States. Bat Research News 46(2): 45-49.



- Johnson, G.D., W.P. Erickson, M.D. Strickland, M.F. Shepherd, and D.A. Shepherd. 2000. Final Report: Avian Monitoring Studies at the Buffalo Ridge Wind Resource Area, Minnesota: Results of a 4-Year Study. Final report prepared for Northern States Power Company, Minneapolis, Minnesota, by Western EcoSystems Technology, Inc. (WEST), Cheyenne, Wyoming. September 22, 2000. 212 pp. http://www.west-inc.com
- Johnson, G.D., W.P. Erickson, M.D. Strickland, M.F. Shepherd, D.A. Shepherd, and S.A. Sarappo. 2003b. Mortality of Bats at a Large-Scale Wind Power Development at Buffalo Ridge, Minnesota. The American Midland Naturalist 150: 332-342.
- Johnson, G.D., M.K. Perlik, W.P. Erickson, and M.D. Strickland. 2004. Bat Activity, Composition and Collision Mortality at a Large Wind Plant in Minnesota. Wildlife Society Bulletin 32(4): 1278-1288.
- Johnson, G.D., M. Ritzert, S. Nomani, and K. Bay. 2010a. Bird and Bat Fatality Studies, Fowler Ridge I Wind-Energy Facility Benton County, Indiana. Unpublished report prepared for British Petroleum Wind Energy North America Inc. (BPWENA) by Western EcoSystems Technology, Inc. (WEST).
- Johnson, G.D., M. Ritzert, S. Nomani, and K. Bay. 2010b. Bird and Bat Fatality Studies, Fowler Ridge III Wind-Energy Facility, Benton County, Indiana. April 2 - June 10, 2009. Prepared for BP Wind Energy North America. Prepared by Western EcoSystems Technology, Inc. (WEST), Cheyenne, Wyoming.
- Kelly, T.A., J. Lewis, T. West, K. Voltura, and J. Davenport. Advances in Avian Radars for Assessing Bird Activity at Offshore Wind Energy Sites. DeTect, Inc. Panama City, Florida. Handout at the 2012 American Wind Energy Association (AWEA) Offshore Windpower Conference and Exhibition, October 9-11, 2012. Virginia Beach, Virginia.
- Kerlinger, P. 2002a. An Assessment of the Impacts of Green Mountain Power Corporation's Wind Power Facility on Breeding and Migrating Birds in Searsburg, Vermont: July 1996-July 1998. NREL/SR-500-28591. Prepared for Vermont Public Service, Montpelier, Vermont. US Department of Energy, National Renewable Energy Laboratory, Golden, Colorado. March 2002. 95 pp. <u>http://www.nrel.gov/docs/fy02osti/28591.pdf</u>
- Kerlinger, P. 2002b. Avian Fatality Study at the Madison Wind Power Project, Madison, New York. Report to PG&E Generating.
- Kerlinger, P., R. Curry, L. Culp, A. Hasch, and A. Jain. 2009. Revised Post-Construction Avian Monitoring Study for the Shiloh I Wind Power Project, Solano County, California. Final Report: October 2009. Third Year Report (Revised 2010). Prepared for Iberdrola Renewables, Inc. (IRI). Prepared by Curry and Kerlinger, LLC., McLean, Virginia. Available online at: <u>https://www.solanocounty. com/civicax/filebank/blobdload.aspx?blobid=8914</u>
- Kerlinger, P., R. Curry, L. Culp, A. Hasch, and A. Jain. 2010. Post-Construction Avian Monitoring Study for the Shiloh II Wind Power Project, Solano County, California. Year One Report. Prepared for enXco Development Inc. Prepared by Curry and Kerlinger, LLC, McLean, Virginia. September 2010. Available online at: <u>https://www.solanocounty.com/civicax/filebank/blobdload.aspx?blobid</u> <u>=12118</u>
- Kerlinger, P., R. Curry, L. Culp, A. Jain, C. Wilkerson, B. Fischer, and A. Hasch. 2006. Post-Construction Avian and Bat Fatality Monitoring Study for the High Winds Wind Power Project, Solano County, California: Two Year Report. Prepared for High Winds LLC, FPL Energy. Prepared by Curry and Kerlinger, LLC, MacLean, Virginia. April 2006. Available online at: <u>http://www.co.solano.ca.us/ civicax/filebank/blobdload.aspx?blobid=8915</u>



- Kerlinger, P., R. Curry, A. Hasch, and J. Guarnaccia. 2007. Migratory Bird and Bat Monitoring Study at the Crescent Ridge Wind Power Project, Bureau County, Illinois: September 2005 - August 2006. Final draft prepared for Orrick Herrington and Sutcliffe, LLP. May 2007.
- Kerlinger, P., R. Curry, A. Hasch, J. Guarnaccia, and D. Riser-Espinoza. 2013a. Post-Construction Bird and Bat Studies at the Shiloh II Wind Project, LLC, Solano County, California. Final Report. Prepared for EDF Renewable Energy (formerly known as enXco). Prepared by Curry and Kerlinger, LLC, McLean, Virginia. December 2012 (Revised June 2013).
- Kerlinger, P., R. Curry, A. Hasch, J. Guarnaccia, and D. Riser-Espinoza. 2013b. Post-Construction Bird and Bat Studies at the Shiloh III Wind Project, LLC, Solano County, California. Report on Year 1 Results. Prepared for EDF Renewable Energy (formerly known as enXco). Prepared by Curry and Kerlinger, LLC, McLean, Virginia. August 2013.
- Kerlinger, P., J. Guarnaccia, R. Curry, and C.J. Vogel. 2014. Bird and Bat Fatality Study, Heritage Garden I Wind Farm, Delta County, Michigan: 2012-2014. Prepared for Heritage Sustainable Energy, LLC. Prepared by Curry and Kerlinger, LLC, McLean, Virginia. November 2014.
- Kerlinger, P., J. Guarnaccia, L. Slobodnik, and R. Curry. 2011a. A Comparison of Bat Mortality in Farmland and Forested Habitats at the Noble Bliss and Wethersfield Windparks, Wyoming County, New York. Report Prepared for Noble Environmental Power. Report prepared by Curry & Kerlinger, LLC, Cape May Point, New Jersey. November 2011.
- Kerlinger, P., D.S. Reynolds, J. Guarnaccia, L. Slobodnik, and R. Curry. 2011b. An Examination of the Relationship between Bat Abundance and Fatalities at the Noble Altona Windpark, Clinton County, New York. Report prepared for Noble Environmental Power. Report prepared by Curry & Kerlinger, LLC, Cape May Point, New Jersey, and North East Ecological Services. December 2011.
- Kerns, J. and P. Kerlinger. 2004. A Study of Bird and Bat Collision Fatalities at the Mountaineer Wind Energy Center, Tucker County, West Virginia: Annual Report for 2003. Prepared for FPL Energy and the Mountaineer Wind Energy Center Technical Review Committee. February 14, 2004. 39 pp. <u>http://www.wyhighlands.org/Birds/MountaineerFinalAvianRpt-%203-15-04PKJK.pdf</u>
- Kovacs, K.E., K.E. Converse, M.C. Stopher, J.H. Hobbs, M.L. Sommer, P.J. Figura, D.A. Applebee, D.L. Clifford, and D.J. Michaels. 2016. Conservation Plan for Gray Wolves. California Department of Fish and Wildlife, Sacramento, California. 329 pp.
- Krenz, J.D. and B.R. McMillan. 2000. Final Report: Wind-Turbine Related Bat Mortality in Southwestern Minnesota. Minnesota Department of Natural Resources, St. Paul, Minnesota.
- Kronner, K., B. Gritski, and S. Downes. 2008. Big Horn Wind Power Project Wildlife Fatality Monitoring Study: 2006–2007. Final report prepared for PPM Energy and the Big Horn Wind Project Technical Advisory Committee by Northwest Wildlife Consultants, Inc. (NWC), Mid-Columbia Field Office, Goldendale, Washington. June 1, 2008.
- Liguori, J. 2005. Hawks from Every Angle: How to Identify Raptors in Flight. Princeton University Press, Princeton, New Jersey.
- Martin, C., E. Arnett, and M. Wallace. 2013. Evaluating Bird and Bat Post-Construction Impacts at the Sheffield Wind Facility, Vermont: 2012 Annual Report. Prepared for Bat Conservation International and First Wind. Prepared by Department of Natural Resources Management, Texas Tech University, Lubbock, Texas. March 25, 2013.



Migratory Bird Treaty Act (MBTA). 1918. 16 United States Code (USC) §§ 703-712. July 13, 1918.

- Miller, A. 2008. Patterns of Avian and Bat Mortality at a Utility-Scaled Wind Farm on the Southern High Plains. Thesis. Texas Tech University, August 2008.
- Minnesota Public Utilities Commission (MPUC). 2012. Lakefield Wind Project Avian and Bat Fatality Monitoring. MPUC Site Permit Quarterly Report and USFWS Special Purpose – Utility (Avian Take Monitoring) 30-Day Report: April 1 – September 30, 2012. USFWS Permit No: MB70161A-0; MDNR Permit No: 17930; MPUC Permit No: IP-6829/WS-09-1239, Permit Special Condition VII.B. October 15, 2012.
- National Research Council (NRC). 2007. Environmental Impacts of Wind-Energy Projects. National Academies Press. Washington, D.C. www.nap.edu
- National Wind Coordinating Collaborative (NWCC). 2004. Wind Turbine Interactions with Birds and Bats: A Summary of Research Results and Remaining Questions. Fact Sheet. 2nd Edition. November 2004. Available online at: <u>http://nationalwind.org/wpcontent/uploads/assets/archive/Wind</u> <u>Turbine\_Interactions\_with\_Birds\_and\_Bats\_-\_A\_Summary\_of\_Research\_Results\_and\_</u> <u>Remaining\_Questions\_2004\_.pdf</u>
- Natural Resource Solutions Inc. (NRSI). 2011. Harrow Wind Farm 2010 Post-Construction Monitoring Report. Project No. 0953. Prepared for International Power Canada, Inc., Markham, Ontario. Prepared by NRSI. August 2011.
- Natural Resources Conservation Service. 2017. Web Soil Survey. US Department of Agriculture. Available online at: <u>https://websoilsurvey.sc.egov.usda.gov/App/HomePage.htm</u>
- New Jersey Audubon Society (NJAS). 2008a. Post-Construction Wildlife Monitoring at the Atlantic City Utilities Authority - Jersey Atlantic Wind Power Facility: Periodic Report Covering Work Conducted between 1 August and 30 September 2008. Submitted to New Jersey Board of Public Utilities, New Jersey Clean Energy Program, Newark, New Jersey. Submitted by New Jersey Audubon Society, Center for Research and Education, Cape May Court House, New Jersey. Available online at: <u>http://www.njcleanenergy.com/files/file/Renewable\_Programs/Wind/ACUA\_ Interim%20Report\_Jan-Sep08\_all.pdf</u>
- New Jersey Audubon Society (NJAS). 2008b. Post-Construction Wildlife Monitoring at the Atlantic City Utilities Authority - Jersey Atlantic Wind Power Facility: Periodic Report Covering Work Conducted between 20 July and 31 December 2007. Submitted to New Jersey Board of Public Utilities, New Jersey Clean Energy Program, Newark, New Jersey. Submitted by New Jersey Audubon Society, Center for Research and Education, Cape May Court House, New Jersey. Available online at: <u>http://www.njcleanenergy.com/files/file/Renewable\_Programs/CORE/ACUA</u> <u>Reportwithimages123107LowRes.pdf</u>
- New Jersey Audubon Society (NJAS). 2009. Post-Construction Wildlife Monitoring at the Atlantic City Utilities Authority - Jersey Atlantic Wind Power Facility: Project Status Report Iv. Available online at: <u>http://www.njcleanenergy.com/files/file/Renewable\_Programs/Wind/ACUA\_Quarterly%20</u> report to-date\_Jan-Aug09\_1c.pdf
- Nicholson, C.P., J. R.D. Tankersley, J.K. Fiedler, and N.S. Nicholas. 2005. Assessment and Prediction of Bird and Bat Mortality at Wind Energy Facilities in the Southeastern United States. Final Report. Tennessee Valley Authority, Knoxville, Tennessee.



- Normandeau Associates, Inc. 2010. Stetson Mountain II Wind Project Year 1 Post-Construction Avian and Bat Mortality Monitoring Study, T8 R4 Nbpp, Maine. Prepared for First Wind, LLC, Portland, Maine. Prepared by Normandeau Associates, Inc., Falmouth, Maine. December 2, 2010.
- Normandeau Associates, Inc. 2011. Year 3 Post- Construction Avian and Bat Casualty Monitoring at the Stetson I Wind Farm, T8 R4 Nbpp, Maine. Prepared for First Wind Energy, LLC, Portland, Maine. Prepared by Normandeau Associates, Inc., Falmouth, Maine. December 2011.

North American Datum (NAD). 1983. Nad83 Geodetic Datum.

- Northwest Wildlife Consultants, Inc. (NWC) and Western EcoSystems Technology, Inc. (WEST). 2007. Avian and Bat Monitoring Report for the Klondike II Wind Power Project. Sherman County, Oregon. Prepared for PPM Energy, Portland, Oregon. Managed and conducted by NWC, Pendleton, Oregon. Analysis conducted by WEST, Cheyenne, Wyoming. July 17, 2007.
- Orloff, S. and A. Flannery. 1992. Wind Turbine Effects on Avian Activity, Habitat Use, and Mortality in Altamont Pass and Solano County Wind Resource Areas, 1989-1991. Final Report P700-92-001 to Alameda, Contra Costa, and Solano Counties, and the California Energy Commission, Sacramento, California, by Biosystems Analysis, Inc., Tiburon, California. March 1992.
- Osborn, R.G., K.F. Higgins, C.D. Dieter, and R.E. Usgaard. 1996. Bat Collisions with Wind Turbines in Southwestern Minnesota. Bat Research News 37: 105-108.
- Osborn, R.G., K.F. Higgins, R.E. Usgaard, C.D. Dieter, and R.G. Neiger. 2000. Bird Mortality Associated with Wind Turbines at the Buffalo Ridge Wind Resource Area, Minnesota. American Midland Naturalist 143: 41-52.
- Peurach, S.C. 2003. High-Altitude Collision between an Airplane and a Hoary Bat, *Lasiurus Cinereus*. Bat Research News 44(1): 2-3.
- Piorkowski, M.D. and T.J. O'Connell. 2010. Spatial Pattern of Summer Bat Mortality from Collisions with Wind Turbines in Mixed-Grass Prairie. American Midland Naturalist 164: 260-269.
- Poulton, V. and W.P. Erickson. 2010. Post-Construction Bat and Bird Fatality Study, Judith Gap Wind Farm, Wheatland County, Montana. Final Report: Results from June–October 2009 Study and Comparison with 2006-2007 Study. Prepared for Judith Gap Energy, LLC. Prepared by Western EcoSystems Technology, Inc. (WEST), Cheyenne, Wyoming. March 2010.
- Pruitt, L. and J. Okajima. 2014. Indiana Bat Fatalities at Wind Energy Facilities. US Fish and Wildlife Service (USFWS) Bloomington Indiana Field Office. Update December 2014. Available online at: <u>http://www.fws.gov/midwest/wind/wildlifeimpacts/pdf/IndianaBatFatalitiesUpdatedDec2014.pdf</u>
- Sapphos Environmental, Inc. (Sapphos). 2014. Pacific Wind Energy Project: Year I Avian and Bat Fatality Monitoring Report. Prepared for Pacific Wind, LLC, San Diego, California. Prepared by Sapphos, Pasadena, California. September 15, 2014.
- Sauer, J.R., J.E. Hines, J.E. Fallon, K.L. Pardieck, D. J. Ziolkowski, Jr., and W.A. Link. 2014. The North American Breeding Bird Survey, Results and Analysis 1966 - 2012. Version 02.19.2014. US Geological Survey [USGS] Patuxent Wildlife Research Center. Laurel, Maryland. BBS Routes available online at: <u>http://www.mbr-pwrc.usgs.gov/bbs/bbs.html</u>
- Schempf, P.F. and M. White. 1977. Status of Furbearer Population in the Mountains of Northern California. US Department of Agriculture (USDA) Forest Service, San Francisco, California. 51 pp.



- Snyder, N.F.R. and N.J. Schmitt. 2002. California Condor (*Gymnogyps Californianus*). A. Poole, ed. The Birds of North America Online. Cornell Lab of Ornithology. Ithaca, New York. Retrieved from the Birds of North America Online: <u>http://bna.birds.cornell.edu/bna/species/610</u>
- Stantec Consulting, Inc. (Stantec). 2008. 2007 Spring, Summer, and Fall Post-Construction Bird and Bat Mortality Study at the Mars Hill Wind Farm, Maine. Prepared for UPC Wind Management, LLC, Cumberland, Maine. Prepared by Stantec (formerly Woodlot Alternatives, Inc.), Topsham, Maine. January 2008.
- Stantec Consulting, Inc. (Stantec). 2009a. Post-Construction Monitoring at the Mars Hill Wind Farm, Maine - Year 2, 2008. Prepared for First Wind Management, LLC, Portland, Maine. Prepared by Stantec Consulting, Topsham, Maine. January 2009.
- Stantec Consulting, Inc. (Stantec). 2009b. Post-Construction Monitoring at the Munnsville Wind Farm, New York: 2008. Prepared for E.ON Climate and Renewables, Austin, Texas. Prepared by Stantec Consulting, Topsham, Maine. January 2009.
- Stantec Consulting, Inc. (Stantec). 2009c. Stetson I Mountain Wind Project: Year 1 Post-Construction Monitoring Report, 2009 for the Stetson Mountain Wind Project in Penobscot and Washington Counties, Maine. Prepared for First Wind Management, LLC. Portland, Maine. Prepared by Stantec, Topsham, Maine. December 2009.
- Stantec Consulting, Inc. (Stantec). 2010. Cohocton and Dutch Hill Wind Farms Year 1 Post-Construction Monitoring Report, 2009, for the Cohocton and Dutch Hill Wind Farms in Cohocton, New York. Prepared for Canandaigua Power Partners, LLC and Canandaigua Power Partners II, LLC, Portland, Maine. Prepared by Stantec, Topsham, Maine. January 2010.
- Stantec Consulting, Inc. (Stantec). 2011a. Cohocton and Dutch Hill Wind Farms Year 2 Post-Construction Monitoring Report, 2010, for the Cohocton and Dutch Hill Wind Farms in Cohocton, New York. Prepared for Canandaigua Power Partners, LLC, and Canandaigua Power Partners II, LLC, Portland, Maine. Prepared by Stantec, Topsham, Maine. October 2011.
- Stantec Consulting, Inc. (Stantec). 2011b. Post-Construction Monitoring 2010 Final Annual Report Year 1, Milford Wind Corridor Phase I, Milford, Utah. Prepared for First Wind Management, LLC, Portland, Maine. Prepared by Stantec, Topsham, Maine. August 2011.
- Stantec Consulting, Inc. (Stantec). 2012a. 2011 Post-Construction Monitoring Report, Kibby Wind Power Project, Franklin County, Maine. Prepared for TransCanada Hydro Northeast, Inc., North Walpole, New Hampshire. Prepared by Stantec, Topsham, Maine. March 2012.
- Stantec Consulting, Inc. (Stantec). 2012b. Post-Construction Monitoring 2011 2012, Milford Wind Corridor Phase I and II, Milford, Utah. Prepared for First Wind Management, LLC, Portland, Maine. Prepared by Stantec, Topsham, Maine. May 2012.
- Stantec Consulting, Inc. (Stantec). 2013a. Palouse Wind Post-Construction Wildlife Monitoring Report, 2012-2013. Prepared for Palouse Wind, Whitman County, Washington. Prepared by Stantec, Topsham, Maine. December 2013.
- Stantec Consulting, Inc. (Stantec). 2013b. Record Hill Wind Project Post-Construction Monitoring Report, 2012. Prepared for Record Hill Wind LLC, Lyme, New Hampshire. Prepared by Stantec, Topsham, Maine. March 2013. Available online at: <u>http://www.maine.gov/dep/ftp/WindPower ProjectFiles/PostConstructionMonitoring/RH%202012%20PCM%20Report\_031313.pdf</u>



- Stantec Consulting, Inc. (Stantec). 2013c. Rollins Wind Project Post-Construction Monitoring Report, 2012. Prepared for First Wind, Portland, Maine. Prepared by Stantec, Topsham, Maine. March 2013.
- Stantec Consulting, Inc. (Stantec). 2013d. Steel Winds I and II Post-Construction Monitoring Report, 2012, Lackwanna and Hamburg, New York. Prepared for First Wind Management, LLC, Portland, Maine. Prepared by Stantec, Topsham, Maine. April 2013.
- Stantec Consulting, Inc. (Stantec). 2013e. Stetson II Wind Project Post-Construction Monitoring Report, 2012. Prepared for First Wind, Portland, Maine. Prepared by Stantec, Topsham, Maine. March 2013.
- Stantec Consulting, Inc. (Stantec). 2014. Stetson I Wind Project 2013 Post-Construction Wildlife Monitoring Report, Year 5. Stetson I Wind Project, Washington County, Maine. Prepared for First Wind, Portland, Maine. Prepared by Stantec, Topsham, Maine. February 2014.
- Stantec Consulting, Inc. (Stantec). 2015. Record Hill Wind Project Year 2 Post-Construction Wildlife Monitoring Report, 2014. Prepared for Record Hill Wind LLC and Wagner Forest Management, Ltd., Lyme, New Hampshire. Prepared by Stantec Consulting, Topsham, Maine. March 2015.
- Stantec Consulting Ltd. (Stantec Ltd.). 2008. Melancthon I Wind Plant Post-Construction Bird and Bat Monitoring Report: 2007. File No. 160960220. Prepared for Canadian Hydro Developers, Inc., Guelph, Ontario. Prepared by Stantec Ltd., Guelph, Ontario. June 2008.
- Stantec Consulting Ltd. (Stantec Ltd.). 2010a. Wolfe Island Ecopower Centre Post-Construction Followup Plan. Bird and Bat Resources Monitoring Report No. 1: May - June 2009. File No. 160960494.
   Prepared for Canadian Hydro Developers, Inc.'s wholly owned subsidiary, Canadian Renewable Energy Corporation. Prepared by Stantec Ltd., Guelph, Ontario. February 2010.
- Stantec Consulting Ltd. (Stantec Ltd.). 2010b. Wolfe Island Ecopower Centre Post-Construction Followup Plan. Bird and Bat Resources Monitoring Report No. 2: July - December 2009. File No. 160960494. Prepared for TransAlta Corporation's wholly owned subsidiary, Canadian Renewable Energy Corporation. Prepared by Stantec Ltd., Guelph, Ontario. May 2010.
- Stantec Consulting Ltd. (Stantec Ltd.). 2011a. Wolfe Island Wind Plant Post-Construction Followup Plan.
   Bird and Bat Resources Monitoring Report No. 3: January June 2010. File No. 160960494.
   Prepared for TransAlta Corporation's wholly owned subsidiary, Canadian Renewable Energy Corporation. Prepared by Stantec Consulting Ltd., Guelph, Ontario. January 2011.
- Stantec Consulting Ltd. (Stantec Ltd.). 2011b. Wolfe Island Wind Plant Post-Construction Followup Plan.
   Bird and Bat Resources Monitoring Report No. 4: July December 2010. File No. 160960494.
   Prepared for TransAlta Corporation's wholly owned subsidiary, Canadian Renewable Energy Corporation. Prepared by Stantec Consulting Ltd., Guelph, Ontario. July 2011.
- Stantec Consulting Ltd. (Stantec Ltd.). 2011c. Wolfe Island Wind Plant Post-Construction Followup Plan.
   Bird and Bat Resources Monitoring Report No. 5: January June 2011. File No. 160960494.
   Prepared for TransAlta Corporation's wholly owned subsidiary, Canadian Renewable Energy Corporation. Prepared by Stantec Consulting Ltd., Guelph, Ontario. December 2011.
- Stantec Consulting Ltd. (Stantec Ltd.). 2012. Wolfe Island Wind Plant Post-Construction Follow-up Plan.
   Bird and Bat Resources Monitoring Report No. 6: July-December 2011. File No. 160960494.
   Prepared for TransAlta Corporation's wholly owned subsidiary, Canadian Renewable Energy Corporation. Prepared by Stantec Consulting Ltd., Guelph, Ontario. July 2012.



- Stantec Consulting Ltd. (Stantec Ltd.). 2014. Wolfe Island Wind Plant Post-Construction Follow-up Plan. Bird and Bat Resources Monitoring Report No. 7: January - June 2012. File No. 160960494. Prepared for TransAlta Corporation's wholly owned subsidiary, Canadian Renewable Energy Corporation. Prepared by Stantec Consulting Ltd., Guelph, Ontario. April 2014. Available online at: <u>http://www.transalta.com/sites/default/files/Wolfelsland\_TransAlta\_PostConstruction\_BirdBat\_ Report\_7.pdf</u>
- Stantec Consulting Services, Inc. (Stantec Consulting). 2012. Post-Construction Monitoring, Summer 2011 - Spring 2012. Year 1 Annual Report. Kittitas Valley Wind Power Project, Cle Elum, Washington. Prepared for Sagebrush Power Partners, LLC, Houston, Texas. Prepared by Stantec Consulting, Salt Lake City, Utah.
- Stantec Consulting Services, Inc. (Stantec Consulting). 2013. Kittitas Valley Wind Power Project, Cle Elum, Washington. Post-Construction Monitoring: Summer 2012 - Spring 2013. Year 2 Annual Report. Prepared for Sagebrush Power Partners LLC, Houston Texas. Prepared by Stantec Consulting, Salt Lake City, Utah.
- Tetra Tech. 2013a. Hatchet Ridge Wind Farm Post-Construction Mortality Monitoring: Year Two Annual Report. Prepared for Hatchet Ridge Wind, LLC. Prepared by Tetra Tech, Portland, Oregon. March 2013. Available online at: <u>http://wintuaudubon.org/Documents/HatchetRidgeYear2Final</u> <u>Report3-13.pdf</u>
- Tetra Tech. 2013b. Spruce Mountain Wind Project Post-Construction Bird and Bat Fatality and Raptor Monitoring: Year 1 Annual Report. Prepared for Patriot Renewables. Prepared by Tetra Tech, Portland, Maine. May 2013.
- Thompson, J. and K. Bay. 2012. Post-Construction Fatality Surveys for the Dry Lake II Wind Project: February 2011 – February 2012. Prepared for Iberdrola Renewables, LLC, Portland, Oregon. Prepared by Western Ecosystems Technology, Inc. (WEST), Cheyenne, Wyoming. June 6, 2012.
- Thompson, J., D. Solick, and K. Bay. 2011. Post-Construction Fatality Surveys for the Dry Lake Phase I Wind Project. Iberdrola Renewables: September 2009 - November 2010. Prepared for Iberdrola Renewables, Portland, Oregon. Prepared by Western Ecosystems Technology, Inc. (WEST), Cheyenne, Wyoming. February 10, 2011.
- Tidhar, D., L. McManus, Z. Courage, and W.L. Tidhar. 2012a. 2010 Post-Construction Fatality Monitoring Study and Bat Acoustic Study for the High Sheldon Wind Farm, Wyoming County, New York. Final Report: April 15 - November 15, 2010. Prepared for High Sheldon Wind Farm, Sheldon Energy LLC, Chicago, Illinois. Prepared by Western EcoSystems Technology, Inc. (WEST), Waterbury, Vermont. April 15, 2012.
- Tidhar, D., L. McManus, D. Solick, Z. Courage, and K. Bay. 2012b. 2011 Post-Construction Fatality Monitoring Study and Bat Acoustic Study for the High Sheldon Wind Farm, Wyoming County, New York. Final Report: April 15 - November 15, 2011. Prepared for High Sheldon Wind Farm, Sheldon Energy LLC, Chicago, Illinois. Prepared by Western EcoSystems Technology, Inc. (WEST), Waterbury, Vermont. April 25, 2012.
- Tidhar, D., J. Ritzert, M. Sonnenberg, M. Lout, and K. Bay. 2013a. 2012 Post-Construction Fatality Monitoring Study for the Maple Ridge Wind Farm, Lewis County, New York. Final Report: July 12 - October 15, 2012. Prepared for EDP Renewables North, Houston, Texas. Prepared by Western EcoSystems Technology, Inc. (WEST), NE/Mid-Atlantic Branch, Waterbury, Vermont. February 12, 2013.



- Tidhar, D., M. Sonnenberg, and D.P. Young, Jr. 2013b. 2012 Post-Construction Carcass Monitoring Study for the Beech Ridge Wind Farm, Greenbrier County, West Virginia. Final Report: April 1 -October 28, 2012. Prepared for Beech Ridge Wind Farm, Beech Ridge Energy, LLC, Chicago, Illinois. Prepared by Western EcoSystems Technology, Inc. (WEST), NE/Mid-Atlantic Branch, Waterbury, Vermont. January 18, 2013.
- Tidhar, D., W. Tidhar, and M. Sonnenberg. 2010. Post-Construction Fatality Surveys for Lempster Wind Project, Iberdrola Renewables. Prepared for Lempster Wind, Llc, Lempster Wind Technical Advisory Committee, and Iberdrola Renewables, Inc. Prepared by Western EcoSystems Technology Inc. (WEST), Waterbury, Vermont. September 30, 2010.
- Tidhar, D., W.L. Tidhar, L. McManus, and Z. Courage. 2011. 2010 Post-Construction Fatality Surveys for the Lempster Wind Project, Lempster, New Hampshire. Prepared for Iberdrola Renewables, Inc. and the Lempster Wind Technical Committee. Prepared by Western EcoSystems Technology, Inc., Waterbury, Vermont. May 18, 2011.
- Tierney, R. 2007. Buffalo Gap I Wind Farm Avian Mortality Study: February 2006-January 2007. Final Survey Report. Prepared for AES SeaWest, Inc. TRC, Albuquerque, New Mexico. TRC Report No. 110766-C-01. May 2007.
- Tierney, R. 2009. Buffalo Gap 2 Wind Farm Avian Mortality Study: July 2007 December 2008. Final Survey Report. Submitted by TRC, Albuquerque, New Mexico. TRC Report No. 151143-B-01. June 2009.
- TRC Environmental Corporation. 2008. Post-Construction Avian and Bat Fatality Monitoring and Grassland Bird Displacement Surveys at the Judith Gap Wind Energy Project, Wheatland County, Montana. Prepared for Judith Gap Energy, LLC, Chicago, Illinois. TRC Environmental Corporation, Laramie, Wyoming. TRC Project 51883-01 (112416). January 2008. <u>http://www.newwest.net/pdfs/AvianBatFatalityMonitoring.pdf</u>
- URS Corporation. 2010a. Final Goodnoe Hills Wind Project Avian Mortality Monitoring Report. Prepared for PacifiCorp, Salt Lake City, Utah. Prepared by URS Corporation, Seattle, Washington. March 16, 2010.
- URS Corporation. 2010b. Final Marengo I Wind Project Year One Avian Mortality Monitoring Report. Prepared for PacifiCorp, Salt Lake City, Utah. Prepared by URS Corporation, Seattle, Washington. March 22, 2010.
- URS Corporation. 2010c. Final Marengo II Wind Project Year One Avian Mortality Monitoring Report. Prepared for PacifiCorp, Salt Lake City, Utah. Prepared by URS Corporation, Seattle, Washington. March 22, 2010.
- US Department of Agriculture (USDA). 2014. Imagery Programs National Agriculture Imagery Program (Naip). USDA Farm Service Agency (FSA). Aerial Photography Field Office (APFO), Salt Lake City, Utah. Last updated September 2014. Information available online at: <u>http://www.fsa.usda.gov/programs-and-services/aerial-photography/imagery-programs/index</u>
- US Fish and Wildlife Service (USFWS). 1998. Recovery Plan for the Shasta Crayfish (*Pacifastacus Fortis*). USFWS, Portland, Oregon.
- US Fish and Wildlife Service (USFWS). 2006. Valley Elderberry Longhorn Beetle (*Desmocerus Californicus Dimorphus*). 5-Year Review: Summary and Evaluation. USFWS, Sacramento, California.



- US Fish and Wildlife Service (USFWS). 2008. Birds of Conservation Concern 2008. December 2008. Division of Migratory Bird Management. Arlington, Virginia. Available online at: <u>https://www.fws.gov/migratorybirds/pdf/grants/BirdsofConservationConcern2008.pdf</u>
- US Fish and Wildlife Service (USFWS). 2011a. U.S. Fish and Wildlife Service Seeks Input on Developing Indiana Bat Habitat Conservation Plan for Wind Facility in Benton County. News release prepared by G. Parham, USFWS. May 25, 2011. Available online at: <u>http://www.fws.gov/midwest/</u> <u>Endangered/permits/hcp/FowlerRidge/NR\_FowlerNOI25May2011.html</u>; Information on fatalities at: <u>http://www.fws.gov/midwest/Endangered/permits/hcp/FowlerRidge/FowlerRidgeSummary.html</u>
- US Fish and Wildlife Service (USFWS). 2011b. U.S. Fish and Wildlife Service Statement on Indiana Bat Fatality at North Allegheny Wind Facility. Lowell Whitney, Northeast Regional HCP Coordinator, USFWS.
- US Fish and Wildlife Service (USFWS). 2012a. Land-Based Wind Energy Guidelines. March 23, 2012. 82 pp. Available online at: <u>http://www.fws.gov/cno/pdf/Energy/2012\_Wind\_Energy\_Guidelines\_final.pdf</u>
- US Fish and Wildlife Service (USFWS). 2012b. Endangered Indiana Bat Found Dead at Ohio Wind Facility; Steps Underway to Reduce Future Mortalities. Newsroom, Midwest Region, USFWS. November 29, 2012. Available online at: <u>http://www.fws.gov/midwest/news/604.html</u>
- US Fish and Wildlife Service (USFWS). 2012c. Indiana Bat Fatality at West Virginia Wind Facility. West Virginia Field Office, Northeast Region, USFWS. Last updated August 23, 2012. Available online at: <u>http://www.fws.gov/westvirginiafieldoffice/ibatfatality.html</u>
- US Fish and Wildlife Service (USFWS). 2013. Eagle Conservation Plan Guidance: Module 1 Land-Based Wind Energy, Version 2. US Department of the Interior, Fish and Wildlife Service, Division of Migratory Bird Management. April 2013. Executive Summary and frontmatter + 103 pp. Available online at: <u>https://www.fws.gov/migratorybirds/pdf/management/eagleconservationplan guidance.pdf</u>
- US Fish and Wildlife Service (USFWS). 2015. SPECIES REPORT: Sierra Nevada Red Fox (Vulpes vulpes necator). August 14, 2015. Available online at: <u>http://www.fws.gov/sacramento/outreach/2015/10-07/docs/20150814\_SNRF\_SpeciesReport.pdf</u>
- US Fish and Wildlife Service (USFWS). 2017. Critical Habitat Portal. USFWS Critical Habitat for Threatened and Endangered Species: Online Mapper. Accessed April 2015. Online at: <u>http://ecos.fws.gov/crithab/</u>
- US Fish and Wildlife Service (USFWS). 2016. California Condor Recovery Program Population Status v, California Condor Recovery Program. Filmore, California. Available online at: <u>https://www.fws.gov/cno/es/CalCondor/Condor-population.html</u>
- US Fish and Wildlife Service (USFWS). 2017a. Species by County Report. Environmental Conservation Online System (ECOS), USFWS. Accessed January 2017. Shasta County report available online at: <u>https://ecos.fws.gov/ecp0/reports/species-by-current-range-county?fips=06089</u>
- US Fish and Wildlife Service (USFWS). 2017b. Critical Habitat Portal. USFWS Critical Habitat for Threatened and Endangered Species: Online Mapper. Accessed February 2017. Online at: <u>http://ecos.fws.gov/crithab/</u>



- US Fish and Wildlife Service (USFWS) National Wetlands Inventory (NWI). 2016. Seamless Wetlands Data by State. National Wetlands Inventory website. Last updated: October 13, 2016. U.S. Department of the Interior, Fish and Wildlife Service. Washington, D.C. Geodatabase and Shapefile data available online at: <u>http://www.fws.gov/wetlands/data/State-Downloads.html</u>
- US Geological Survey (USGS). 1999. North American Breeding Bird Survey Route Locations for Lower 48 States, Patuxent Wildlife Research Center, USGS. Available online at: <u>https://sagemap.wr.usgs.gov/FTP/unitedstates/NATLAS/birdm.htm</u>
- US Geological Survey (USGS). 2001. North American Breeding Bird Survey: About BBS. USGS Breeding Bird Surveys (BBS), Patuxent Wildlife Research Center. Laurel, Maryland. Homepage available online at: <u>http://www.pwrc.usgs.gov/bbs/about/</u>
- US Geological Survey (USGS). 2015. USGS Topographic Maps. Last updated August 2015. Homepage available at: <u>http://topomaps.usgs.gov/</u>
- US Geological Survey (USGS). 1999. North American Breeding Bird Survey Route Locations for Lower 48 States, Patuxent Wildlife Research Center, USGS. Available online at: <u>https://sagemap.wr.usgs.gov/FTP/unitedstates/NATLAS/birdm.htm</u>
- US Geological Survey (USGS) Digital Elevation Model (DEM). 2016. Digital Elevation Model (DEM) Imagery.
- US Geological Survey (USGS) National Land Cover Database (NLCD). 2011. Multi-Resolution Land Characteristics Consortium (MRLC), National Land Cover Database (NLCD). USGS Earth Resources Observation and Science (EROS) Center, Sioux Falls, South Dakota. Information available online at: <u>http://www.mrlc.gov/nlcd2011.php</u>; Legend information available at: <u>http://www.mrlc.gov/nlcd11\_leg.php</u>
- Ventus Environmental Solutions (Ventus). 2012. Vantage Wind Energy Center Avian and Bat Monitoring Study: March 2011- March 2012. Prepared for Vantage Wind Energy, LLC, Chicago, Illinois. Prepared by Ventus, Portland, Oregon. May 16, 2012.
- Western EcoSystems Technology, Inc. (WEST). 2006. Diablo Winds Wildlife Monitoring Progress Report, March 2005 - February 2006. Technical report submitted to FPL Energy and Alameda County California. WEST. Cheyenne, Wyoming.
- Western EcoSystems Technology, Inc. (WEST). 2008. Diablo Winds Wildlife Monitoring Progress Report: March 2005 – February 2007. Prepared by WEST, Cheyenne, Wyoming. August 2008.
- Western EcoSystems Technology, Inc. (WEST). 2011. Post-Construction Fatality Surveys for the Barton Chapel Wind Project: Iberdrola Renewables. Version: July 2011. Iberdrola Renewables, Portland, Oregon.
- Young, D.P., Jr., K. Bay, S. Nomani, and W. Tidhar. 2009a. Nedpower Mount Storm Wind Energy Facility, Post-Construction Avian and Bat Monitoring: March - June 2009. Prepared for NedPower Mount Storm, LLC, Houston, Texas. Prepared by Western EcoSystems Technology (WEST), Inc., Cheyenne, Wyoming. August 17, 2009.
- Young, D.P., Jr., K. Bay, S. Nomani, and W. Tidhar. 2010a. Nedpower Mount Storm Wind Energy Facility, Post-Construction Avian and Bat Monitoring: April - July 2010. Prepared for NedPower Mount Storm, LLC, Houston, Texas. Prepared by Western EcoSystems Technology, Inc. (WEST), Cheyenne, Wyoming. August 27, 2010.



- Young, D.P., Jr., K. Bay, S. Nomani, and W. Tidhar. 2010b. Nedpower Mount Storm Wind Energy Facility, Post-Construction Avian and Bat Monitoring: July - October 2009. Prepared for NedPower Mount Storm, LLC, Houston, Texas. Prepared by Western EcoSystems Technology (WEST), Inc., Cheyenne, Wyoming. February 12, 2010.
- Young, D.P., Jr., W.P. Erickson, K. Bay, S. Nomani, and W. Tidhar. 2009b. Mount Storm Wind Energy Facility, Phase 1 Post-Construction Avian and Bat Monitoring, July - October 2008. Prepared for NedPower Mount Storm, LLC, Houston, Texas. Prepared by Western EcoSystems Technology (WEST), Inc., Cheyenne, Wyoming. February 17, 2009.
- Young, D.P., Jr., W.P. Erickson, R.E. Good, M.D. Strickland, and G.D. Johnson. 2003. Avian and Bat Mortality Associated with the Initial Phase of the Foote Creek Rim Windpower Project, Carbon County, Wyoming, Final Report, November 1998 - June 2002. Prepared for Pacificorp, Inc. Portland, Oregon, SeaWest Windpower Inc. San Diego, California, and Bureau of Land Management, Rawlins District Office, Rawlins, Wyoming. January 10, 2003. Available online at: http://west-inc.com/reports/fcr\_final\_mortality.pdf
- Young, D.P., Jr., W.P. Erickson, J. Jeffrey, and V.K. Poulton. 2007. Puget Sound Energy Hopkins Ridge Wind Project Phase 1 Post-Construction Avian and Bat Monitoring First Annual Report, January -December 2006. Technical report for Puget Sound Energy, Dayton, Washington and Hopkins Ridge Wind Project Technical Advisory Committee, Columbia County, Washington. Western EcoSystems Technology, Inc. (WEST) Cheyenne, Wyoming, and Walla Walla, Washington. 25 pp.
- Young, D.P., Jr., J. Jeffrey, W.P. Erickson, K. Bay, V.K. Poulton, K. Kronner, R. Gritski, and J. Baker. 2006. Eurus Combine Hills Turbine Ranch. Phase 1 Post Construction Wildlife Monitoring First Annual Report: February 2004 - February 2005. Technical report prepared for Eurus Energy America Corporation, San Diego, California, and the Combine Hills Technical Advisory Committee, Umatilla County, Oregon. Prepared by Western EcoSystems Technology, Inc. (WEST), Cheyenne, Wyoming, and Walla Walla Washington, and Northwest Wildlife Consultants, Inc. (NWC), Pendleton, Oregon. February 21, 2006. Available online at: <u>http://wind.nrel.gov/public/library/young7.pdf</u>
- Young, D.P., Jr., J.D. Jeffrey, K. Bay, and W.P. Erickson. 2009c. Puget Sound Energy Hopkins Ridge Wind Project, Phase 1, Columbia County, Washington. Post-Construction Avian and Bat Monitoring, Second Annual Report: January - December, 2008. Prepared for Puget Sound Energy, Dayton, Washington, and the Hopkins Ridge Wind Project Technical Advisory Committee, Columbia County, Washington. Prepared by Western EcoSystems Technology, Inc. (WEST), Cheyenne, Wyoming, and Walla Walla, Washington. May 20, 2009.
- Young, D.P., Jr., M. Kauffman, M. Lout, and K. Bay. 2014a. 2013 Post-Construction Monitoring Study, Criterion Wind Project, Garrett County, Maryland. April - November 2013. Prepared for Criterion Power Partners, LLC, Oakland, Maryland. Prepared by Western EcoSystems Technology, Inc. (WEST), Cheyenne, Wyoming, and Waterbury, Vermont. February 18, 2014.
- Young, D.P., Jr., M. Lout, Z. Courage, S. Nomani, and K. Bay. 2012a. 2011 Post-Construction Monitoring Study, Criterion Wind Project, Garrett County, Maryland: April - November 2011. Prepared for Criterion Power Partners, LLC, Oakland, Maryland. Prepared by Western EcoSystems Technology, Inc. (WEST), Cheyenne, Wyoming, and Waterbury, Vermont. April 20, 2012. Revised November 25, 2013.



- Young, D.P., Jr., M. Lout, L. McManus, and K. Bay. 2014b. 2013 Post-Construction Monitoring Study, Beech Ridge Wind Energy Project, Greenbrier and Nicholas Counties, West Virginia. Final Report: April 1 - November 15, 2013. Prepared for Beech Ridge Energy, LLC, Chicago, Illinois. Prepared by Western EcoSystems Technology, Inc. (WEST), Cheyenne, Wyoming, and Burlington, Vermont. January 28, 2014.
- Young, D.P., Jr., C. Nations, M. Lout, and K. Bay. 2013. 2012 Post-Construction Monitoring Study, Criterion Wind Project, Garrett County, Maryland. April - November 2012. Prepared for Criterion Power Partners, LLC, Oakland, Maryland. Prepared by Western EcoSystems Technology, Inc. (WEST), Cheyenne, Wyoming, and Waterbury, Vermont. January 15, 2013.
- Young, D.P., Jr., S. Nomani, Z. Courage, and K. Bay. 2011a. Nedpower Mount Storm Wind Energy Facility, Post-Construction Avian and Bat Monitoring: April - July 2011. Prepared for NedPower Mount Storm, LLC, Houston, Texas. Prepared by Western EcoSystems Technology (WEST), Inc., Cheyenne, Wyoming. August 29, 2011.
- Young, D.P., Jr., S. Nomani, Z. Courage, and K. Bay. 2012b. Nedpower Mount Storm Wind Energy Facility, Post-Construction Avian and Bat Monitoring: July - October 2011. Prepared for NedPower Mount Storm, LLC, Houston, Texas. Prepared by Western EcoSystems Technology (WEST), Inc., Cheyenne, Wyoming. February 27, 2012.
- Young, D.P., Jr., S. Nomani, W. Tidhar, and K. Bay. 2011b. Nedpower Mount Storm Wind Energy Facility, Post-Construction Avian and Bat Monitoring: July - October 2010. Prepared for NedPower Mount Storm, LLC, Houston, Texas. Prepared by Western EcoSystems Technology (WEST), Inc., Cheyenne, Wyoming. February 10, 2011.
- Zhang, J., J. Webster, R. F. Powers, and J. Mills. 2008. Reforestation after the Fountain Fire in Northern California: an Untold Success Story. Journal of Forestry 106:425–430.

Appendix A. Photographs Taken During the Preliminary Site Visit to the Fountain Wind Project in October 2016



Variable-aged stand structure found throughout the Fountain Wind Project



Regenerating stand with shrub cover and residual leave trees



Typical clear cut with new regeneration



View across private timber land in the northern section of Fountain Wind Project



Landscape view of uneven-aged stands within the Fountain Wind Project



Brushy riparian area within early- to mid-seral conifer stand

Appendix B. Citations for Table 8 for Publicly Available Fatality Reports from Wind Energy Facilities in North America that have Reported Bat Fatalities

## Appendix B. Summary of publicly available studies at modern North American wind energy facilities that report fatality and species data for bats. Data from the following sources:

Project, Location

Alta Wind I, CA (11-12) Chatfield et al. 2012 Alta Wind I-V, CA (13-14) Chatfield et al. 2014 Alta Wind II-V, CA (11-12) Chatfieldet al. 2012 Alta VIII, CA (12-13) Chatfield and Bay 2014 Mars Hill, ME (07) Barton I & II, IA (10-11) Derby et al. 2011a Mars Hill, ME (08) Barton Chapel, TX (09-10) WEST 2011 McBride, Alb (04) Tidhar et al. 2013b Beech Ridge, WV (12) Beech Ridge, WV (13) Young et al. 2014b Meyersdale, PA (04) Big Blue, MN (13) Fagen Engineering 2014 Milford I, UT (10-11) Big Blue, MN (14) Fagen Engineering 2015 Big Horn, WA (06-07) Kronner et al. 2008 Montezuma I, CA (11) Big Smile, OK (12-13) Derby et al. 2013b Montezuma I, CA (12) Biglow Canyon, OR (Phase I; 08) Jeffrey et al. 2009a Biglow Canyon, OR (Phase I; 09) Enk et al. 2010 Moraine II, MN (09) Biglow Canyon, OR (Phase II; 09-10) Enk et al. 2011a Biglow Canyon, OR (Phase II; 10-11) Biglow Canyon, OR (Phase II; 10-11) Enk et al. 2012b Enk et al. 2012a Blue Sky Green Field, WI (08; 09) Buena Vista, CA (08-09) Mount Storm, WV (10) Mount Storm, WV (11) Mountaineer, WV (03) Gruver et al. 2009 Insignia Environmental 2009 Buffalo Gap I, TX (06) Mountaineer, WV (04) Tierney 2007 Buffalo Gap II, TX (07-08) Tierney 2009 Munnsville, NY (08) Buffalo Mountain, TN (00-03) Nicholson et al. 2005 Buffalo Mountain, TN (05) Fiedler et al. 2007 Osborn et al. 1996, 2000 Buffalo Ridge, MN (94-95) Buffalo Ridge, MN (00) Krenz and McMillan 2000 Noble Altona, NY (10) Buffalo Ridge, MN (Phase I; 96) Johnson et al. 2000 Noble Altona, NY (11) Buffalo Ridge, MN (Phase I; 97) Johnson et al. 2000 Noble Bliss, NY (08) Buffalo Ridge, MN (Phase I; 98) Johnson et al. 2000 Noble Bliss, NY (09) Buffalo Ridge, MN (Phase I; 99) Johnson et al. 2000 Buffalo Ridge, MN (Phase II; 98) Johnson et al. 2000 Buffalo Ridge, MN (Phase II; 99) Noble Clinton, NY (08) Johnson et al. 2000 Buffalo Ridge, MN (Phase II; 01/Lake Johnson et al. 2004 Noble Clinton, NY (09) Benton I) Buffalo Ridge, MN (Phase II; 02/Lake Johnson et al. 2004 Benton I) Buffalo Ridge, MN (Phase III; 99) Johnson et al. 2000 Buffalo Ridge, MN (Phase III; 01/Lake Johnson et al. 2004 Benton II) Buffalo Ridge, MN (Phase III; 02/Lake Johnson et al. 2004 Benton II) Buffalo Ridge I, SD (09-10) Derby et al. 2010b (04; 05) Buffalo Ridge II, SD (11-12) Derby et al. 2012a Pacific, CA (12-13) Casselman, PA (08) Arnett et al. 2009 Casselman, PA (09) Arnett et al. 2010 Castle River, Alb. (01) Brown and Hamilton 2006a

Reference

Chatfield et al. 2010

Cohocton/Dutch Hill, NY (09) Cohocton/Dutch Hills, NY (10) Combine Hills, OR (Phase I; 04-05) Combine Hills, OR (11) Condon, OR Crescent Ridge, IL (05-06) Criterion, MD (11) Criterion, MD (12) Criterion, MD (13) Crystal Lake II, IA (09) Diablo Winds, CA (05-07) Dillon, CA (08-09) Dry Lake I, AZ (09-10) Dry Lake II, AZ (11-12) Elkhorn, OR (08) Elkhorn, OR (10) Elm Creek, MN (09-10) Elm Creek II, MN (11-12) Foote Creek Rim, WY (Phase I; 99) Foote Creek Rim, WY (Phase I; 00)

Castle River, Alb. (02)

Cedar Ridge, WI (09)

Cedar Ridge, WI (10)

Project, Location

Alite, CA (09-10)

Young et al. 2012a Young et al. 2013 Young et al. 2014a Derby et al. 2010a WEST 2006, 2008 Chatfield et al. 2009 Thompson et al. 2011 Thompson and Bay 2012 Jeffrey et a. 2009b Enk et al. 2011b Derby et al. 2010c Derby et al. 2012b Young et al. 2003 Young et al. 2003

Brown and Hamilton 2006a

BHE Environmental 2010

BHE Environmental 2011

Fishman Ecological Services 2003

Stantec 2010

Stantec 2011a

Enz et al. 2012

Young et al. 2006

Kerlinger et al. 2007

Maple Ridge, NY (07-08) Jain et al. 2009d Maple Ridge, NY (12) Tidhar et al. 2013a URS Corporation 2010b Marengo I, WA (09-10) Marengo II, WA (09-10) URS Corporation 2010c Stantec 2008 Stantec 2009a Brown and Hamilton 2004 Melancthon, Ont (Phase I; 07) Stantec Ltd. 2008 Arnett et al. 2005a Stantec 2011b Milford I & II, UT (11-12) Stantec 2012b ICF International 2012 ICF International 2013 Montezuma II, CA (12-13) Harvey & Associates 2013 Derby et al. 2010d Mount Storm, WV (Fall 08) Mount Storm, WV (09) Mount Storm, WV (10) Young et al. 2009b Young et al. 2009a, 2010b Young et al. 2010a, 2011b Young et al. 2011a, 2012b Kerns and Kerlinger 2004 Arnett et al. 2005a Stantec 2009b Chatfield and Bay 2014 Mustang Hills, CA (12-13) Nine Canyon, WA (02-03) Erickson et al. 2003 Nine Canyon II, WA (04) Erickson et al. 2005 Jain et al. 2011b Kerlinger et al. 2011b Jain et al.2009e Jain et al. 2010a Noble Bliss/Wethersfield, NY (11) Kerlinger et al. 2011a Noble Chateaugay, NY (10) Jain et al. 2011c Jain et al. 2009c Jain et al. 2010b Noble Ellenburg, NY (08) Jain et al. 2009b Noble Ellenburg, NY (09) Jain et al. 2010c Noble Wethersfield, NY (10) Jain et al. 2011a NPPD Ainsworth, NE (06) Oklahoma Wind Energy Center, OK Piorkowski and O'Connell 2010 Sapphos 2014 Palouse Wind, WA (12-13) Stantec 2013a Pebble Springs, OR (09-10) Pine Tree, CA (09-10) Pinnacle, WV (12) Hein et al. 2013a Plinacle, www.iz./ Pinnacle Operational Mitigation Study Hein et al. 2013b (12) Pinyon Pines I & II, CA (13-14) Chatfield and Russo 2014 Pioneer Prairie I, IA (Phase II; 11-12) Chodachek et al. 2012 Pioneer Prairie II, IA (13) Chodachek et al. 2014 Pioneer Trail, IL (12-13) Prairie Rose, MN (14) PrairieWinds ND1 (Minot), ND (10) PrairieWinds ND1 (Minot), ND (11) PrairieWinds SD1 (Crow Lake), SD (11-12) PrairieWinds SD1 (Crow Lake), SD (12-13) PrairieWinds SD1 (Crow Lake), SD Derby et al. 2014 (13-14) Rail Splitter, IL (12-13) Record Hill, ME (12) Stantec 2013b Record Hill, ME (14) Stantec 2015 Red Canyon, TX (06-07) Red Hills, OK (12-13) Miller 2008 Ripley, Ont (08) Ripley, Ont (08-09) Rollins, ME (12) Stantec 2013c Rugby, ND (10-11) Searsburg, VT (97) Sheffield, VT (12) Kerlinger 2002a Martin et al. 2013

Derby et al. 2007 Gritski and Kronner 2010b **BioResource Consultants 2010** 

Reference

ARCADIS U.S. 2013 Chodachek et al. 2015 Derby et al. 2011c Derby et al. 2012c Derby et al. 2012d Derby et al. 2013a Good et al. 2013b Derby et al. 2013c Jacques Whitford 2009 Golder Associates 2010 Derby et al. 2011b

Appendix B. Summary of publicly available st	tudies at modern North American wind energ	JУ					
facilities that report fatality and species data for bats.							
Data from the following sources:							

Project, Location	Reference	Project, Location	Reference
Foote Creek Rim, WY (Phase I; 01-02)	Young et al. 2003	Sheffield Operational Mitigation Study (12)	<sup>′</sup> Martinet al. 2013
Forward Energy Center, WI (08-10)	Grodsky and Drake 2011	Shiloh I, CA (06-09)	Kerlinger et al. 2009
Fowler I, IN (09)	Johnson et al. 2010a	Shiloh II, CA (09-10)	Kerlinger et al. 2010
Fowler III, IN (09)	Johnson et al. 2010b	Shiloh II, CA (10-11)	Kerlinger et al. 2013a
Fowler I, II, III, IN (10)	Good et al. 2011	Shiloh III, CA (12-13)	Kerlinger et al. 2013b
Fowler I, II, III, IN (11)	Good et al. 2012	SMUD Solano, CA (04-05)	Erickson and Sharp 2005
Fowler I, II, III, IN (12)	Good et al. 2013c	Solano III, CA (12-13)	AECOM 2013
Goodnoe, WA (09-10)	URS Corporation 2010a	Spruce Mountain, ME (12)	Tetra Tech 2013b
Grand Ridge I, IL (09-10)	Derby et al. 2010g	Stateline, OR/WA (01-02)	Erickson et al. 2004
Harrow, Ont (10)	Natural Resource Solutions 2011	Stateline, OR/WA (03)	Erickson et al. 2004
Harvest Wind, WA (10-12)	Downes and Gritski 2012a	Stateline, OR/WA (06)	Erickson et al. 2007
Hay Canyon, OR (09-10)	Gritski and Kronner 2010a	Steel Winds I, NY	Grehan 2008
Heritage Garden I, MI (12-14)	Kerlinger et al. 2014	Steel Winds I & II, NY (12)	Stantec 2013d
High Sheldon, NY (10)	Tidhar et al. 2012a	Stetson Mountain I, ME (09)	Stantec 2009c
High Sheldon, NY (11)	Tidhar et al. 2012b	Stetson Mountain I, ME (11)	Normandeau Associates 2011
High Winds, CA (03-04)	Kerlinger et al. 2006	Stetson Mountain I, ME (13)	Stantec 2014
High Winds, CA (04-05)	Kerlinger et al. 2006	Stetson Mountain II, ME (10)	Normandeau Associates 2010
Hopkins Ridge, WA (06)	Young et al. 2007	Stetson Mountain II, ME (12)	Stantec 2013e
Hopkins Ridge, WA (08)	Young et al. 2009c	Summerview, Alb (05-06)	Brown and Hamilton 2006b
Jersey Atlantic, NJ (08)	NJAS 2008a, 2008b, 2009	Summerview, Alb (06; 07)	Baerwald 2008
Judith Gap, MT (06-07)	TRC 2008	Top Crop I & II, IL (12-13)	Good et al. 2013a
Judith Gap, MT (09)	Poulton and Erickson 2010	Top of Iowa, IA (03)	Jain 2005
Kewaunee County, WI (99-01)	Howe et al. 2002	Top of Iowa, IA (04)	Jain 2005
Kibby, ME (11)	Stantec 2012a	Tuolumne (Windy Point I), WA (09-10)	Enz and Bay 2010
Kittitas Valley, WA (11-12)	Stantec Consulting 2012	Vansycle, OR (99)	Erickson et al. 2000
Kittitas Valley, WA (12-13)	Stantec Consulting 2013	Vantage, WA (10-11)	Ventus Environmental Solutions 2012
Klondike, OR (02-03)	Johnson et al. 2003a	Vasco, CA (12-13)	Brown et al. 2013
Klondike II, OR (05-06)	NWC and WEST 2007	Wessington Springs, SD (09)	Derby et al. 2010f
Klondike III (Phase I), OR (07-09)	Gritski et al. 2010	Wessington Springs, SD (10)	Derby et al. 2011d
Klondike IIIa (Phase II), OR (08-10)	Gritski et al. 2011	White Creek, WA (07-11)	Downes and Gritski 2012b
Lakefield Wind, MN (12)	Minnesota Public Utilities Commission (MPUC) 2012	Wild Horse, WA (07)	Erickson et al. 2008
Leaning Juniper, OR (06-08)	Gritski et al. 2008	Windy Flats, WA (10-11)	Enz et al. 2011
Lempster, NH (09)	Tidhar et al. 2010	Winnebago, IA (09-10)	Derby et al. 2010e
Lempster, NH (10)	Tidhar et al. 2011	Wolfe Island, Ont (May-June 09)	Stantec Ltd. 2010a
Linden Ranch, WA (10-11)	Enz and Bay 2011	Wolfe Island, Ont (July-December 09)	Stantec Ltd. 2010b
Locust Ridge, PA (Phase II; 09)	Arnett et al. 2011	Wolfe Island, Ont (January-June 10)	Stantec Ltd. 2011a
Locust Ridge, PA (Phase II; 10)	Arnett et al. 2011	Wolfe Island, Ont (July-December 10)	Stantec Ltd. 2011b
Madison, NY (01-02)	Kerlinger 2002b	Wolfe Island, Ont (January-June 11)	Stantec Ltd. 2011c
Maple Ridge, NY (06)	Jain et al. 2007	Wolfe Island, Ont (July-December 11)	Stantec Ltd. 2012
Maple Ridge, NY (07)	Jain et al. 2009a	Wolfe Island, Ont (January-June 12)	Stantec Ltd. 2014

Two Indiana bat fatalities are reported by USFWS (2010, 2011a), among other reports. Five additional Indiana bat fatalities have been reported (USFWS 2011b, 2012b, 2012c; Pruitt and Okajima 2014), but are not included in this list of public reports. One incidental long-eared bat (*Myotis evotis*) was recorded at Tehachapi, California (Anderson et al. 2004), but is not included in this list of public reports. Additional bat fatalities (evening bat, eastern red bat, hoary bat, tricolored bat, Mexican free-tailed bat, and unidentified bat) have been found in Texas (Hale and Karsten 2010), but the number of fatalities by species is not reported.