DOCKETED	
Docket Number:	08-AFC-13
Project Title:	Calico Solar Project
TN #:	233606
Document Title:	B 2 - Alternatives
Description:	Summary of Conclusions - Document was on proceeding webpage and is now moved over to the docket log.
Filer:	Marichka Haws
Organization:	California Energy Commission
Submitter Role:	Commission Staff
Submission Date:	6/22/2020 4:51:51 PM
Docketed Date:	6/22/2020

B.2 – ALTERNATIVES

Testimony of Susan V. Lee

B.2.1 SUMMARY OF CONCLUSIONS

In this analysis of the Calico Solar Project (formerly the Stirling Energy Systems Solar One Project), 24 alternatives to the project were identified and evaluated. These include three alternative site locations or configurations, a range of different solar and renewable technologies, generation technologies using different fuels, and conservation/demand-side management. Of the 24 alternatives, two action alternatives were determined to be reasonable by the Bureau of Land Management because, as assessed, the two alternatives will avoid or minimize adverse effects of the proposed action. These two alternatives were also determined reasonable by the Energy Commission because they have the potential to result in reduced impacts in comparison with the proposed project: the Reduced Acreage Alternative and the Avoidance of Donated and Acquired Lands Alternative. In addition to the proposed action and the reasonable alternatives, the agencies considered the No Project/No Action Alternative.

The Reduced Acreage Alternative would be a 275 MW solar facility located within the central portion of the proposed 850 MW project. It would affect substantially less native vegetation, Mojave fringe toed-lizard, bighorn sheep, and desert tortoise, including east-west movement for desert tortoise. Additionally, the Reduced Acreage Alternative would avoid impacts to lands acquired by Land and Water Conservation Funds and would comply with all land use laws, ordinances, regulations, and standards. The alternative would also reduce impacts to visual resources to less than significant. However, as highlighted in the Section C.1 (Air Quality), the Reduced Acreage Alternative would reduce the benefits of the proposed Calico Solar Project in displacing fossil fuel fired generation and reducing associated criteria pollutant emissions. The extent to which the Reduced Acreage Alternative would be feasible or meet project objectives is uncertain.

The Avoidance of Donated and Acquired Lands Alternative would generate 720 MW. It was found to have impacts similar to the proposed project for most resource elements. The alternative avoids direct impacts to all lands within the Calico Solar Project boundary that were donated to or acquired by the Bureau of Land Management, but because a large parcel of lands purchased from Catellus would be entirely enclosed within the developed solar field, indirect impacts to this parcel would occur and the parcel would lose much of its value as wildlife habitat. The Avoidance of Donated and Acquired Lands Alternative would create the same general impacts to Mojave fringetoed lizard, Nelson big-horn sheep, and other wide-ranging species as the proposed Calico Solar Project. However, the alternative would avoid impacts to lands acquired by Land and Water Conservation Funds and would comply with all land use laws, ordinances, regulations, and standards. The Avoidance of Donated and Acquired Lands Alternative would reduce the benefits of the proposed Calico Solar Project in displacing fossil fuel fired generation and reducing associated criteria pollutant emissions. The extent to which the Reduced Acreage Alternative would be feasible or meet project objectives is uncertain.

CEC staff has determined that the No Project/No Action Alternative is not superior to the proposed project because it would likely delay development of renewable resources or shift renewable development to other similar areas, and could lead to increased operation of existing power plants that use non-renewable technologies. However, the No Project/No Action Alternative is evaluated in detail in this SA/DEIS, as required by NEPA and CEQA.

One site alternative was evaluated in detail by the Energy Commission and evaluated under the California Environmental Quality Act only: the Private Lands Alternative. While the impacts of the site would be similar to those of the proposed site in many disciplines, the alternative site is likely to have less severe cultural, visual, and biological resources impacts than the proposed site, as it is located on disturbed lands used for agriculture. The Private Land Alternative presents an additional challenge: the Private Lands Alternative northern section is made up of approximately 64 parcels with 27 separate landowners and the Private Lands Alternative southern portion is made up of 45 parcels with 22 separate landowners. Due to the number of parcels that would have to be acquired, obtaining site control would be more challenging at this site. At the proposed site, BLM is the only land management entity. The Private Lands Alternative was not analyzed under NEPA because it is not consistent with the Federal agency's Purpose and Need statement for the proposed action.

Six alternative sites on federal lands were identified but were not evaluated in detail due to conflicting land use classifications and/or a greater potential for environmental impacts compared to the proposed project site. Alternative solar thermal technologies (solar trough, solar power tower, utility scale solar photovoltaics, and linear Fresnel) are also evaluated. As compared with the proposed solar trough technology, these technologies would not substantially change the severity of visual impacts, biological resources impacts and cultural impacts, though land requirements and water use vary among the technologies. Distributed solar photovoltaic facilities would likewise require extensive acreage, although distributed PV would minimize the need for undisturbed open space. However, increased deployment of distributed solar photovoltaics faces challenges in manufacturing capacity, cost, and policy implementation.

Other generation technologies (wind, geothermal, biomass, tidal, wave, natural gas, and nuclear) are also examined as possible alternatives to the project. These technologies would either be infeasible at the scale of the Calico Solar Project, or would not eliminate significant impacts caused by the Calico Solar Project without creating their own significant impacts in other locations. A natural gas plant would contribute to greenhouse gas emissions and would not meet the project's renewable generation objective. Construction of new nuclear power plants is currently prohibited under California law.

Conservation and demand side management programs would likely not meet the state's growing electricity needs that would be served by the Calico Solar Project. In addition, these programs would not provide the renewable energy required to meet the California Renewable Portfolio Standard requirements.

Staff's analysis of renewable energy technology options indicates that contributions from each commercially available renewable technology will be needed to meet SCE's

RPS requirements and to achieve the statewide RPS target for 2020 (between 45,000 gigawatt hours (GWhs) to almost 75,000 GWhs according to the 2009 IEPR). Wave and tidal technologies are not yet commercially available in the United States. Therefore, the combined contribution of the alternatives of wind, distributed solar photovoltaic, geothermal, and biomass is needed to complement rather than substitute for the Calico Solar Project solar thermal contribution to meeting SCE and statewide RPS requirements. The table below indicates that each of these four alternative technology options, when considered individually, is insufficient to meet the project objectives related to the RPS.

Alternatives Table 1 lists the alternatives retained for analysis in this SA/DEIS and those eliminated, and summarizes the rationale for each conclusion.

Alternatives Table 1 Summary of Alternatives Retained and Eliminated

Alternative	Rationale for Retention or Elimination			
Alternatives Retained for CEQA and NEPA analysis				
Proposed Project/Action	Retained. Evaluated as the applicant's proposal.			
- 850 MW				
- 8,230 acres				
- 34,000 SunCatchers				
Reduced Acreage Alternative	Retained. Evaluated in the SA/DEIS because it would			
- 275 MW	substantially reduce impacts of the Calico Solar			
 2,600 acres (31% of proposed) 	Project while meeting most or all of the project			
- 11,000 SunCatchers	objectives.			
Avoidance of Donated and Acquired	Retained. Evaluated in the SA/DEIS because it would			
Lands Alternative	substantially reduce impacts to acquired and donated			
- 720 MW	lands from the Calico Solar Project while meeting			
- 7,050 acres (85 % of proposed)	most or all of the project objectives as required by			
- 28,800 SunCatchers	CEQA. It is assessed as a reasonable alternative			
	under NEPA because it will avoid or minimize adverse			
	effects of the proposed action and would be			
	consistent with BLM interim management policy.			
No Project/No Action Alternative	Retained. Required under CEQA and NEPA. Note			
	that additional NEPA No Action Alternatives are			
	described below under Land Use Plan Amendment			
	Alternatives.			
CDCA Plan Amendment Actions with Alternatives Evaluated under NEPA				
Authorize Calico Solar Project through	Retained as part of Proposed Action. Action would be			
a CDCA Land Use Plan amendment	required under the CDCA Plan of 1980, as amended,			
	for BLM to authorize a ROW for the project location.			
Authorize a reduced size project	Retained as part of either action alternative. A smaller			
within the proposed project's	project reduces impacts; site location is an action for			
boundaries through a CDCA Land	which an amendment to the CDCA Plan of 1980, as			
Use Plan amendment (Reduced	amended, would be required for BLM to authorize a			
Acreage Alternative, Avoidance of	ROW for this location.			
Donated and Acquired Lands				
Alternative)	Detained on the first NEDA No Action Alternatives down			
Do not approve the ROW grant and do not amend the CDCA Land Use	Retained as the first NEPA No Action Alternative: deny			
	the ROW application and do not amend the CDCA Land Use Plan of 1980.			
Plan of 1980, as amended.	Lanu USE Fian On 1900.			

Alternative	Rationale for Retention or Elimination		
Do not approve the ROW grant and	Retained as the second NEPA No Action Alternative:		
amend the CDCA Land Use Plan of	deny the ROW application and amend the CDCA Land		
1980, as amended, to make the area	Use Plan of 1980 to make the site unavailable for any		
unavailable for future solar	future solar development.		
development.	Tatare solar development.		
Do not approve the ROW grant and	Retained as the third NEPA No Action Alternative:		
amend the CDCA Land Use Plan of	deny the ROW application but amend the CDCA Land		
1980 to make the area available for	Use Plan of 1980 to make the site available for future		
future solar development.	solar development.		
Site Alternatives Evaluated under CEQA and not NEPA			
Private Land Alternative	Would substantially reduce impacts of the Calico Solar		
	Project while meeting most project objectives.		
Public Land Alternatives Eliminated			
Camp Rock Road (AS1)	Would not substantially reduce impacts of the Calico		
Camp Hook Hoad (Horr)	Solar Project; located in Category I desert tortoise		
	habitat, partially located in the Johnson Valley OHV		
	area and would require use of LWCF acquisition lands.		
Upper Johnson Valley (AS2)	Would not substantially reduce impacts of the Calico		
oppor doringen valley (7.02)	Solar Project; located entirely within the Upper		
	Johnson Valley OHV Area and in study area for		
	MCAGCC Twentynine Palms expansion.		
West of Twentynine Palms Military	Would not substantially reduce impacts of the Calico		
Base (AS3)	Solar Project; located entirely within the Upper		
<i>Buse (1.00)</i>	Johnson Valley OHV Area and in study area for		
	MCAGCC Twentynine Palms expansion, would require		
	use of LWCF acquired lands.		
I-40 South (AS4)	Would not substantially reduce impacts of the Calico		
1 10 Godin (716 1)	Solar Project; located in desert tortoise critical habitat,		
	would impact approximately 3 miles of the Pisgah		
	Crater Lava Flow, would potentially impact access to		
	three existing mines.		
Broadwell Lake (AS5)	Would not substantially reduce impacts of the Calico		
Brodawen Lake (7100)	Solar Project; potentially located within proposed		
	national monument; pending right-of-way grant		
	application for the site, therefore not considered a		
	viable alternative.		
SES Solar Three Alternative	Pending right-of-way grant application for the site,		
SEG Goldi Tilleg / Morriadive	therefore not considered a viable alternative.		
Technology Alternatives Evaluated	and refer to the confidence a viable alternative.		
Alternative	Rationale for Retention or Elimination		
Parabolic Trough Technology	Would not substantially reduce impacts of the Calico		
3 3,	Solar Project		
Solar Power Tower Technology	Would not substantially reduce impacts of the Calico		
3,	Solar Project		
Linear Fresnel Technology	Would reduce area required by 40% but would not		
3 ,	eliminate significant impacts of the Calico Solar Project		
Solar Photovoltaic Technology - Utility	Would not substantially reduce impacts of the Calico		
Scale	Solar Project		
	•		

Alternative	Rationale for Retention or Elimination
Distributed Solar Technology	While it will very likely be possible to achieve 850 MW
	of distributed solar energy over the coming years, the
	limited numbers of existing facilities make it difficult to
	conclude with confidence that this much distributed
	solar will be available within the timeframe required for
	the Calico Solar Project. Barriers exist related to
	interconnection with the electric distribution grid. Solar
	PV is one components of the renewable energy mix
	required to meet the California Renewable Portfolio
	Standard requirements, and additional technologies
	like solar thermal generation, would also be required.
Wind Energy	While there are substantial wind resources in the
	region, environmental impacts could also be significant
	so wind would not reduce impacts in comparison to the
	Calico Solar Project. Also, wind is one of the
	components of the renewable energy mix required to
	meet the California Renewable Portfolio Standard
	requirements, so additional technologies like solar
	thermal generation, would also be required.
Geothermal Energy	Despite the encouragement provided by Renewable
	Portfolio Standards and ARRA funding, few new
	geothermal projects have been proposed in the
	California and no geothermal projects are included on
	the Renewable Energy Action Team list of projects
	requesting ARRA funds. Therefore, the development of
	850 MW of new geothermal generation capacity within
	the timeframe required for the Calico Solar Project is
	considered speculative.
Biomass Energy	Most biomass facilities produce only small amounts of
	electricity (in the range of 3 to 10 MW) and so could
	not meet the project objectives related to the California
	Renewable Portfolio Standard. In addition, between 85
	and 250 facilities would be needed to achieve 850 MW
Tidal Francis	of generation, creating substantial adverse impacts.
Tidal Energy	Tidal fence technology is commercially available in
	Europe. However, it has not been demonstrated and
	proven at the scale that would be required to replace
	the proposed project, particularly with Pacific tides. Therefore, it would not substantially reduce impacts of
	the Calico Solar Project.
Wave Energy	Unproven technology at the scale that would be
vvave Lileigy	required to replace the proposed project; it may also
	result in substantial adverse environmental impacts
Natural Gas	Would not attain the objective of generating renewable
	power meeting California's renewable energy needs
Coal	Would not attain the objective of generating renewable
	power meeting California's renewable energy needs
	and is not a feasible alternative in California
Nuclear Energy	The permitting of new nuclear facilities in California is
	not currently allowable by law
	sarrorray anorranio of law

Alternative	Rationale for Retention or Elimination
Conservation and Demand-side	Conservation and demand-management alone are not
Management	sufficient to address all of California's energy needs, and would not provide the renewable energy required to meet the California Renewable Portfolio Standard
	requirements

B.2.2 INTRODUCTION

Calico Solar, LLC proposes to build the Calico Solar Project on BLM land, which is under the jurisdiction of the federal government. Since the Bureau of Land Management (BLM) is a federal agency, the Calico Solar Project power plant is subject to review under the National Environmental Policy Act (NEPA) in addition to CEQA. The purpose of this alternatives analysis is to identify range of reasonable alternatives which, under CEQA, would feasibly attain most of the basic objectives of the project but would substantially lessen or avoid any potentially significant adverse impacts of the proposed project, or under NEPA, would inform decision-makers and the public of the reasonable alternatives which would avoid or minimize adverse impacts or enhance the quality of the human environment [40 CFR 1502.1]. This section summarizes the potentially significant adverse impacts of the proposed project and analyzes different technologies and alternative sites that may reduce or avoid some or all of those significant adverse impacts.

Of the 24 alternatives, two alternatives in addition to the proposed project were determined to be feasible by both the BLM and Energy Commission: the Reduced Acreage Alternative and the Avoidance of Donated and Acquired Lands Alternative. These alternatives and the no project/no action alternatives are described in Section B.2.6 and are analyzed in detail within each of the technical sections of this document. Any of these alternatives – the proposed action, one of the action alternatives, or one of the no action alternatives – may be selected by either BLM or the Energy Commission as that agency's respective Preferred Alternative.

Section B.2.7 presents analysis of the site alternatives that are evaluated under CEQA only and presents the plan amendment alternatives evaluated under NEPA only. The section also presents the discussion and analysis of all alternatives eliminated from consideration by both the Energy Commission and the BLM.

B.2.3 ALTERNATIVES DEVELOPMENT AND SCREENING PROCESS

LAWS, ORDINANCES, REGULATIONS, AND STANDARDS

Calico Solar, LLC proposes to build the Calico Solar Project on federal land within the jurisdiction of the BLM. Since the BLM is a federal agency and the California Energy Commission has State authority to license thermal power plants, the Calico Solar Project power plant is subject to review under both NEPA and CEQA.

California Environmental Quality Act Criteria

The Guidelines for Implementation of the California Environmental Quality Act, Title 14, California Code of Regulation, section 15126.6(a), provides direction by requiring an evaluation of the comparative merits of "a range of reasonable alternatives to the project, or to the location of the project, which would feasibly attain most of the basic objectives of the project but would avoid or substantially lessen any of the significant effects of the project." In addition, the analysis must address the No Project Alternative (Cal. Code Regs., tit. 14, § 15126.6(e)).

The range of alternatives is governed by the "rule of reason" which requires consideration only of those alternatives necessary to permit informed decision making and public participation. CEQA states that an environmental document does not have to consider an alternative of which the effect cannot be reasonably ascertained and of which the implementation is remote and speculative (Cal. Code Regs., tit. 14, § 15125(d)(5)).

National Environmental Policy Act Criteria

NEPA requires that the decision-makers and the public be fully informed of the impacts associated with the proposed project. The intent is to make decisions based on an understanding of environmental consequences, and to take actions to protect, restore, and enhance the environment.

Regulations promulgated by the Council on Environmental Quality require that an EIS rigorously explore and objectively evaluate all reasonable alternatives to a proposed action. Reasonable alternatives are those for which effects can be reasonably ascertained, whose implementation is not remote or speculative, that are feasible, effective, are not remote from reality, and those that are consistent with the basic policy objectives for management of the area. (40 CFR 1502.14; CEQ Forty Questions, No. 1A; Headwaters, Inc. v. BLM, 914 F.2d. 1174 (9th Cir. 1990)). Reasonable alternatives are dictated by the nature and scope of the proposed action. To determine reasonable alternatives, an agency must define the purpose and need of the proposal. The purpose and need of the proposed action is to be evaluated under a reasonableness standard. CEQ regulations state that an agency should include reasonable alternatives not within the jurisdiction of the lead agency [40 CFR 1502.14(c)]. BLM interprets this to apply to exceptional circumstances and limits its application to broad, programmatic EISs that would involve multiple agencies. For most actions, the purpose and need statement should be constructed to reflect BLM's discretion consistent with its decision space under its statutory and regulatory requirements. Thus, alternatives that are not within BLM jurisdiction would not be considered reasonable. Further, "[i]n determining the scope of alternatives to be considered, the emphasis is on what is 'reasonable' rather than on whether the proponent or applicant likes or is itself capable of carrying out a particular alternative..." (CEQ Forty Questions, No. 2a.)

Consideration of a No Action Alternative is mandated by NEPA. As with the CEQA No Project Alternative, this is the scenario that would exist if the proposed project were not constructed and no land use plan amendment were undertaken. Under the first NEPA No Action Alternative, the land would continue to be managed by BLM under the existing management plan as defined in the California Desert Conservation Area plan.

This SA/DEIS also evaluates two other NEPA No Action Alternatives. The second No Action Alternative would not approve the project and would approve a plan amendment to allow other solar projects on the proposed project site. The third No Action Alternative would not approve the project and would approve a plan amendment to prohibit solar or renewable project development at the site.

B.2.4 SCREENING METHODOLOGY

To prepare the alternatives analysis, the following methodology was used:

- 1. Develop an understanding of the project, identify the basic objectives of the project, and describe its potentially significant adverse impacts.
- 2. Identify and evaluate technology alternatives to the project such as increased energy efficiency (or demand-side management) and the use of alternative generation technologies (e.g., solar or other renewable or nonrenewable technologies).
- 3. Identify and evaluate alternative locations.
- 4. Evaluate potential alternatives to select those qualified for detailed evaluation. Under NEPA, explore and evaluate all reasonable alternatives, and of those reasonable alternatives, identify those that would avoid or minimize adverse impacts or enhance the quality of the human environment
- 5. Evaluate the impacts of not constructing the project, known as the No Project Alternative under CEQA and the No Action Alternative under NEPA.

Based on this methodology, each potential alternative was evaluated according the following criteria for its ability to:

- for CEQA purposes, avoid or substantially lessen one or more of the potential significant adverse effects of the project as described above;
- for CEQA purposes, meet most or all of the project objectives;
- for NEPA purposes, be consistent with BLM's purpose and need, and be otherwise reasonable.

B.2.4.1 APPLICANT'S PROJECT OBJECTIVES AND PURPOSE

Two primary objectives are set forth by the applicant (SES 2008a):

- to provide clean, renewable, solar-powered electricity and to assist Southern California Edison (SCE) in meeting its legislatively mandated obligations under California's Renewable Portfolio Standard Program;
- to assist SCE in reducing its greenhouse gas emissions as required by the California Global Warming Solutions Act of 2006.

Additionally, the applicant states the purpose of the project as:

- to provide up to 850 MW of renewable electric capacity under a 20-year power purchase agreement (PPA) to SCE;
- to contribute to the achievement of the 20% renewables RPS target set by California's governor and legislature;

- to assist in reducing greenhouse gas emissions from the electricity sector;
- to contribute to meeting California's future electric power needs, and
- to assist the California Independent System Operator (CAISO) in meeting its strategic goals for the integration of renewable resources, as listed in its Five-Year Strategic Plan for 2008-2012.

B.2.4.2 PROJECT OBJECTIVES OF THE ENERGY COMMISSION (CEQA)

After considering the objectives set out by the applicant, the Energy Commission has identified the following basic project objectives, which are used to evaluate the viability of alternatives in accordance with CEQA requirements:

- to construct and operate an up to 850 MW renewable power generating facility in California capable of selling competitively priced renewable energy consistent with the needs of California utilities:
- to locate the facility in areas of high solarity with ground slope of less than 5%.

In addition, when considering retention or elimination of alternative renewable technologies, in addition to evaluating the likelihood of reducing or eliminating the potential impacts of Calico Solar Project at its proposed site, staff evaluated whether alternative technologies could meet the following key project objectives:

- to provide clean, renewable electricity and to assist Southern California Edison in meeting its obligations under California's Renewable Portfolio Standard Program (RPS);
- to assist SCE in reducing its greenhouse gas emissions as required by the California Global Warming Solutions Act; and
- to contribute to the achievement of the 33% RPS target set by California's governor and legislature.

B.2.2.3 PURPOSE AND NEED FOR PROPOSED PROJECT AND PLAN AMENDMENT (BLM)

Bureau of Land Management. Federal orders and laws require government agencies to expedite the review of energy related projects to the extent allowed by law, evaluate energy generation projects and facilitate the development of renewable energy sources. The Energy Policy Act of 2005 (EPAct) encourages the United States Department of the Interior (DOI) to approve at least 10,000 MW of renewable energy on public lands by 2015. Executive Order 13212, dated May 18, 2001, mandates that agencies expedite their "review of permits or take other actions as necessary to accelerate the completion of such projects, while maintaining safety, public health, and environmental protections" in the "production and transmission of energy in a safe and environmentally sound manner."

Secretarial Order 3283, *Enhancing Renewable Energy Development on the Public Lands*, requires the BLM to ensure that processing and permitting of renewable energy projects complies with the requirements of the National Environmental Policy Act,

Endangered Species Act, National Historic Preservation Act, and all other laws and regulations; improve efficiencies in the processing of renewable energy applications and the consistent application of renewable energy policies; and develop Best Management Practices for renewable energy projects on public lands to ensure the most environmentally responsible development of renewable energy, among other things.

Secretarial Order 3285, Renewable Energy Development by the Department of the Interior requires BLM to encourage the development of environmentally responsible renewable energy generation. Both of these Secretarial Orders will be considered in responding to the Calico Solar, LLC application for the proposed Calico Solar Project.

Calico Solar, LLC has filed an application with BLM for a land use right-of-way (ROW) grant pursuant to the Federal Land Policy and Management Act (FLPMA, 43 USC 1761). Under FLPMA Title V Section 501 (a)(4) (Rights-of-Way), the United States Secretary of the Interior, as delegated to the BLM, is authorized to grant ROW on lands under the jurisdiction of the BLM for the purpose of allowing systems for generation, transmission, and distribution of electric energy.

BLM Purpose and Need Statement: The BLM's purpose and need for action is to respond to the application under Title V of FLPMA for a ROW grant to construct, operate and decommission the Calico Solar Project and associated infrastructure in compliance with FLPMA, BLM ROW regulations, and other applicable federal laws. The BLM will decide whether to approve, approve with modification, or deny issuance of a ROW grant to Calico Solar for the proposed Calico Solar Project. BLM's actions will also include concurrent consideration of amending the California Desert Conservation Area (CDCA) Plan of 1980. The decision the BLM will make is whether or not to grant a ROW and, if so, under what terms and conditions, and whether or not to amend the land use plan.

As discussed in Section A, solar power facilities are an allowable use of lands under BLM jurisdiction in Multiple Use Class (MUC) L (limited use) areas. Since the site for the proposed Calico Solar Project is currently classified within an MUC L area, solar power facilities are generally allowed. However, Chapter 3, the "Energy Production and Utility Corridors Element" of the CDCA Plan requires that newly proposed sites associated with power generation or transmission facilities not already identified in the Plan will be considered through the plan amendment process. The proposed Calico Solar Project site is not currently identified in the proposed power facility and transmission line element within the Plan. As such, a plan amendment is required in order to approve the site location consistent with the CDCA Plan.

Department of Energy. Calico Solar has also applied to the United States (US) Department of Energy (DOE) for a loan guarantee pursuant to Title XVII of the EPAct. Title XVII of EPAct authorizes the United States Secretary of Energy to make loan guarantees for a variety of types of projects, including those that "avoid, reduce, or sequester air pollutants or anthropogenic emissions of greenhouse gases, and employ new or significantly improved technologies as compared to commercial technologies in service in the United States at the time the guarantee is issued." The two principal goals of the loan guarantee program are to encourage commercial use in the United States of new or significantly improved energy-related technologies and to achieve substantial

environmental benefits. The purpose and need for action by DOE is to comply with their mandate under EPAct by selecting eligible projects that meet the goals of the Act.

B.2.4.4 SUMMARY DESCRIPTION OF THE PROPOSED PROJECT AND PROJECT IMPACTS

Section B.1 of the SA/EIS provides a detailed description of the proposed project, and a summary is presented here as context for the alternatives analysis. The proposed Calico Solar Project is a nominal 850 MW solar plant located on approximately 8,230 acres. Due to limitations in the SCE transmission system, the project is proposed for development in two phases, as follows:

- Phase I would include 11,000 SunCatchers located on approximately 2,320 acres and would create 275 MW of solar energy;
- Phase II would include 23,000 SunCatchers located on approximately 5,910 acres and would create 575 MW of solar energy.

Each phase is divided into groups consisting of 60 SunCatchers that would create 1.5 MW and be connected in series of 3, 6, and 9 MW. These groups would be clustered and connected to overhead collection lines at 48 or 51 MWs.

For Phase I, the project would include a new on-site Calico electrical substation and an approximately 2 mile long transmission line interconnection with SCE's Pisgah substation and would require an expansion and upgrade to the existing Pisgah substation increasing the voltage to 500 kV. Phase I would also require installation of a fiber optics link on SCE's Pisgah to Lugo and Pisgah to Gale transmission lines.

Phase II of the project would require upgrading approximately 65 miles of the existing Lugo-Pisgah No. 2 220 kV transmission line to 500 kV with new infrastructure. Either additional expansion of the Pisgah Substation or a newly located substation would be required. Ten miles of new transmission route may be required.

Based on the analysis presented in the technical sections of this Staff Assessment/Draft Environmental Impact statement (SA/DEIS), the issues defined below have been identified as issues of greatest concern the proposed Calico Solar Project. These are the issues that most drive the development of alternatives.

- Cultural Resources: The proposed Calico project would have a significant direct impact on historically significant archaeological resources. Mitigation for project impacts to cultural resources will be handled in a Programmatic Agreement (PA) negotiated among all stakeholders-federal, state, and private. Development of the PA by the BLM is underway, but will not be completed until mid-summer
- Biological Resources: The Calico Solar Project would have major impacts to the biological resources of the Newberry Springs/Ludlow area of the Mojave Desert, affecting many sensitive plant and wildlife species and eliminating a broad expanse of relatively undisturbed Mojave Desert habitat. Implementation of the Calico Solar Project will result in adverse effects to desert tortoise. Construction of the proposed project would result in the permanent loss of approximately 8,230 acres of occupied desert tortoise habitat (5,829 acres of good quality habitat north of the Burlington

Northern Santa Fe (BNSF) Railroad and 2,390 acres of less suitable habitat below the BNSF tracks). In addition, the applicant has indicated that approximately 100 desert tortoises would need to be translocated outside of the Calico Solar Project site. The project would interfere with both aeolian and fluvial sand deposits on and near the site, which would result in habitat loss and degradation for the Mojave fringe-toed lizard and other sand-associated species and would result in direct impacts to occupied habitat. Golden eagles are known to nest within 5 miles of the project site and have been observed foraging over the project area. The large scale land use conversion for the Calico Solar project would in essence remove approximately 8,230 acres of foraging habitat for this species. The project would directly or indirectly affect numerous ephemeral washes that occur on the Calico Solar site. Cumulative effects to the watershed streams, desert tortoise, Mojave fringe-toed lizard, and white-margined beardtongue from the project in combination with future projects would be significant.

- Visual Resources: The proposed project would substantially degrade the existing
 visual character and quality of the site and its surroundings, resulting in potentially
 significant impacts to motorists on Highway Interstate 40 and National Trails
 Highway/Route 66. The anticipated visual impacts of the Calico Solar Project in
 combination with past and foreseeable future local projects in the immediate project
 viewshed, and past and foreseeable future region-wide projects in the southern
 California desert are considered cumulatively considerable, potentially significant,
 and unavoidable.
- Land Use: In an Interim policy dated May 28, 2009, the State Director of the BLM issued an Instruction Memorandum regarding management of donated land and lands acquired by Land and Water Conservation Funds (LWCF), which requires LWCF lands to be managed as avoidance/exclusion areas for land use authorizations that could result in surface disturbing activities (BLM 2009a). Construction and operation of the proposed project would not comply with this policy. Additionally, for purposes of CEQA compliance Impacts related to laws, ordinances, regulations, and standards compliance would be significant and unavoidable.

The alternatives analysis focuses on the consideration of these impacts and the extent to which they could be reduced or eliminated by alternatives to the proposed project as required by CEQA, and the extent to which the alternatives would avoid or minimize adverse effects or enhance the quality of the environment pursuant to NEPA.

B.2.5 SUMMARY OF SCOPING AND SCREENING RESULTS

The public scoping comment period, which occurred from June 8, 2009 to July 9, 2009, allowed the public and regulatory agencies an opportunity to comment on the scope of the SA/DEIS, comment on the alternatives considered, and identify issues that should be addressed in the SA/DEIS. An information hearing and public site visit and BLM public scoping meeting was held in Barstow, California on June 22, 2009. The discussion below presents the key issues identified from the written and oral comments received during the scoping process on the Calico Solar Project. The specific issues regarding alternatives that were raised during the public scoping process are:

- Concerns regarding alternatives, suggestions for a reduced alternative, alternative sites, continued recreational access alternative, degraded lands, and smaller sites, alternative technologies, and distributed rooftop solar (See Section B.2.6.1, Section B.2.6.2, B.2.7.2, and B.2.8.2)
- Concerns regarding the viability of the proposed technology
- A reconfigured alternative was suggested by the Defenders of Wildlife that would removed portions northeastern part of the project and incorporate some land that is immediately west of the proposed Calico Solar Project and north of the railroad (DW 2010b) (See Section B.2.6.1 and B.2.8.1 SES Solar Three Alternative)

Scoping comments are also listed in **Introduction Table 1** of the **INTRODUCTION** section of this SA/DEIS and in the BLM's Final Scoping Report, which is available for review at BLM's Barstow Field Office as part of the EIS administrative record.

B.2.6 ALTERNATIVES EVALUATED UNDER BOTH CEQA AND NEPA

Section B.2.1 describes the requirements for evaluation of alternatives under NEPA and CEQA. This section describes the three alternatives to the proposed project that are retained for analysis: the Reduced Acreage Alternative, the Avoidance of Donated and Acquired Lands Alternative, as well as the No Project/No Action Alternative. The proposed project is described in Section B.1. The proposed project and the retained alternatives are evaluated under both NEPA and CEQA in Sections C and D (Environmental and Engineering Analysis).

B.2.6.1 REDUCED ACREAGE ALTERNATIVE

The Reduced Acreage Alternative would be a 275 MW solar facility located within the boundaries of the proposed project as defined by Calico Solar. This alternative is analyzed because (1) it eliminates about 67% of the proposed project area so all impacts are reduced, especially those related to desert washes, biological resources, and cultural resources, and (2) it could transmit the power generated without requiring an upgrade to 65 miles of the existing 220 kV SCE Pisgah-Lugo transmission line.

The Reduced Acreage Alternative would consist of 11,000 SunCatchers with a net generating capacity of approximately 275 MW occupying approximately 2,600 acres of land. This alternative would retain 31% of the proposed SunCatchers and would affect 33% of the land of the proposed 850 MW project.

The boundaries of the Reduced Acreage Alternative are shown in **Alternatives Figure 1**. This area was designed to avoid sensitive cultural resources and areas that were mapped as occupied tortoise habitat (live tortoise and/or active burrows and sign). It also excludes all donated lands and lands acquired by BLM with conservation funds. The boundaries of the Reduced Acreage Alternative do not coincide with the Applicant's Phase I project boundaries.

Similar to the proposed project, the Reduced Acreage Alternative would transmit power to the grid through the SCE Pisgah Substation and would require infrastructure

including water storage tanks, transmission line, road access, main services complex, and substation (SES 2008a). However, as stated above, the Reduced Acreage alternative would not require the 65-mile upgrade to the SCE transmission line. SCE would complete system upgrades within existing substation boundaries to accommodate the 275 MW, and the 220 kV transmission line would be used. The main services complex, primary water well, and substation and onsite transmission line for the Reduced Acreage Alternative would remain at the location proposed for the proposed project.

As stated above, the Reduced Acreage Alternative is evaluated in this SA/DEIS because it would substantially reduce the impacts of the project. Additionally, the Reduced Acreage Alternative would allow the applicant to demonstrate the success of the Stirling engine technology and construction techniques, while minimizing impacts to the desert environment. A scaled-down project was suggested in numerous scoping comments.

B.2.6.2 AVOIDANCE OF DONATED AND ACQUIRED LANDS ALTERNATIVE

The Avoidance of Donated and Acquired Lands Alternative would be an approximately 720 MW solar facility located within the boundaries of the proposed project. This alternative is analyzed because (1) it eliminates about 15% of the proposed project area so all impacts are reduced, and (2) it would not require use of any lands that were donated to BLM or acquired by BLM through the Land and Water Conservation Fund program. This alternative would be consistent with the May 27, 2009 BLM Interim Policy Memorandum (CA-2009-020) on donated and acquired lands. The Interim Policy Memorandum (CA-2009-020) states the following.

- Lands acquired by BLM under donation agreements, acquired for mitigation/compensation purposes and with LWCF funds, are to be managed as avoidance/exclusion areas for land use authorizations that could result in surface disturbing activities.
- Should BLM –California managers have use authorizations applications pending, or receive new applications on lands that meet the above criteria, they are required to notify the State Director and set up a briefing to address how to respond to those applications.
- Should managers have inquiries related to pre-application activities for any land use authorizations on lands that meet the above criteria, please notify applicants regarding the location of these lands as soon as possible and advise them to avoid these lands or provide details on how they would plan to operate or mitigate their project in a manner consistent with the values of the lands donated or acquired for conservation purposes.

The Avoidance of Donated and Acquired Lands Alternative would contain approximately 28,800 SunCatchers with a net generating capacity of approximately 720 MW occupying approximately 7,050 acres of land. This alternative would retain 85% of the proposed SunCatchers and would affect 85% of the land of the proposed 850 MW project.

The boundaries of the Avoidance of Donated and Acquired Lands Alternative are shown in **Alternatives Figure 2**. The easternmost parcel of the alternative is bordered by LWCF acquired lands to the north, south, and west. Because this parcel could not be reached via project lands, access to this section would be limited to use of the existing transmission line access road that forms the eastern boundary of the parcel, therefore avoiding any new direct impacts to LWCF lands.

The Avoidance of Donated and Acquired Lands Alternative would transmit power to the grid through the SCE Pisgah Substation and would require infrastructure including water storage tanks, transmission line, road access, main services complex, and substation. Because the Avoidance of Donated and Acquired Lands Alternative would generate approximately 720 MW of power, it would require a 65-mile upgrade to the SCE Pisgah-Lugo transmission line. The main services complex, primary water well, and substation, and transmission line for the Reduced Acreage Alternative would be at the same locations as for the proposed project.

B.2.6.3 NO PROJECT/NO ACTION ALTERNATIVE

CEQA No Project Alternative

The No Project Alternative under CEQA defines the scenario that would exist if the proposed Calico Solar Project were not constructed. The CEQA Guidelines state that "the purpose of describing and analyzing a 'no project' alternative is to allow decision makers to compare the impacts of approving the proposed project with the impacts of not approving the proposed project" (Cal. Code Regs., tit. 14 § 15126.6(i)). The No Project analysis in this SA/DEIS considers existing conditions and "what would be reasonably expected to occur in the foreseeable future if the project were not approved..." (Cal. Code Regs, tit. 14 § 15126.6(e)(2)).

If the No Project Alternative were selected, the construction and operational impacts of the Calico Solar Project would not occur. There would be no grading of the site, no loss of resources or disturbance of approximately 8,230 acres of desert habitat, and no installation of power generation and transmission equipment. The No Project Alternative would also eliminate contributions to cumulative impacts on a number of resources and environmental parameters in San Bernardino County and in the Mojave Desert as a whole.

In the absence of the Calico Solar Project, however, other power plants, both renewable and non-renewable, may have to be constructed to serve the demand for electricity and to meet RPS. The impacts of these other facilities may be similar to those of the proposed project because these technologies require large amounts of land like that required for the Calico Solar Project. The No Project/No Action Alternative may also lead to siting of other non-solar renewable technologies to help achieve the California RPS.

Additionally, if the No Project/No Action Alternative were chosen, additional gas-fired power plants may be built, or that existing gas-fired plants may operate longer. If the proposed project were not built, California would not benefit from the reduction in greenhouse gases that this facility would provide, and SCE would not receive the 850 MW contribution to its renewable state-mandated energy portfolio.

NEPA No Action Alternatives

Under NEPA, the No Action Alternative is used as a benchmark of existing conditions by which the public and decision makers can compare the environmental effects of the proposed action and the alternatives. Like the No Project Alternative described above, under the No Action Alternative, the impacts of the Calico Solar Project would not occur.

BLM is considering two separate actions (whether to approve a plan amendment and whether to approve the proposed project or an alternative). The "proposed action" includes amending the CDCA Plan to include Calico Solar Project (850 MW), and to approve the project as proposed (850 MW). The Calico Solar Project 850 MW project and ancillary facilities would be approved, a ROW grant would be issued, and the CDCA Plan would be amended to include the Calico Solar Project power generation facilities and transmission line as an approved site under the Plan. Similarly, BLM could amend the CDCA Plan to include one of the action alternatives fully analyzed in this Draft EIS (the Reduced Acreage or Avoidance of Donated and Acquired Lands alternatives), and approve the construction and operation of those alternatives. The alternative and ancillary facilities would be approved, a ROW grant for the appropriate acreage would be issued, and the CDCA Plan would be amended to include the alternative power generation facilities and transmission line as an approved site under the Plan.

BLM's alternatives related to the No Action Alternative and the Plan amendment are the following.

NO PROJECT/NO ACTION ALTERNATIVE #1

No Action on the Calico Solar Project Application and on CDCA Land Use Plan Amendment

In the No Project / No Action Alternative, the proposed action would not be undertaken. The BLM land on which the project is proposed would continue to be managed within BLM's framework of a program of multiple use and sustained yield, and the maintenance of environmental quality [43 U.S.C. 1781 (b)] in conformance with applicable statutes, regulations, policy and land use plan.

The results of the No Project / No Action Alternative would be the following:

- The impacts of the proposed project would not occur.
- The land on which the project is proposed may or may not become available to other uses (including another solar project), depending on BLM's actions with respect to the amendment of the California Desert Conservation Area Plan.
- The benefits of the proposed project in reducing greenhouse gas emissions from gas-fired generation would not occur. Both State and Federal law support the increased use of renewable power generation.

Under this alternative, the proposed Calico Solar Project would not be approved and BLM would not amend the CDCA Plan. As a result, no solar energy project would be constructed on the project site and BLM would continue to manage the site consistent

with the existing land use designation in the CDCA Land Use Plan of 1980, as amended.

Because there would be no amendment to the CDCA Plan and no solar project approved for the site under this alternative, it is expected that the site would continue to remain in its existing condition, with no new structures or facilities constructed or operated on the site and no new ground disturbance. As a result, no loss or degradations to cultural resources from construction or operation of the proposed project would occur. However, the land on which the project is proposed would become available to other uses that are consistent with BLM's land use plan, including another solar project requiring a land use plan amendment. In addition, in the absence of this project, other renewable energy projects may be constructed to meet State and Federal mandates, and those projects would have similar impacts in other locations.

If this project is not approved, renewable projects would likely be developed on other sites in the California Desert or in adjacent states as developers strive to provide renewable power that complies with utility requirements and State/Federal mandates. For example, there are large solar and wind projects proposed on BLM land along the Interstate 40 corridor within a few miles of the Calico Solar Project site. In addition, there are currently over 70 applications for solar projects covering over 650,000 acres pending with BLM in California.

NO PROJECT/NO ACTION ALTERNATIVE #2

No Action on Calico Solar Project and Amend the CDCA Land Use Plan to Make the Area Available for Future Solar Development

Under this alternative, the proposed Calico Solar Project would not be approved and BLM would amend the CDCA Land Use Plan of 1980, as amended, to allow for other solar projects on the site. As a result, it is possible that another solar energy project could be constructed on the project site.

Because the CDCA Plan would be amended, it is possible that the site would be developed with a different solar technology. As a result, ground disturbance would result from the construction and operation of the facility providing different solar technology and would likely result in a loss or degradation to cultural resources. Different solar technologies require different amounts of grading and maintenance; however, it is expected that all solar technologies require some grading and ground disturbance. As such, this No Project/No Action Alternative could result in impacts to cultural resources similar to the impacts under the proposed project.

NO PROJECT/NO ACTION ALTERNATIVE #3

No Action on the Calico Solar Project Application and Amend the CDCA Land Use Plan to Make the Area Unavailable for Future Solar Development

Under this alternative, the proposed the Calico Solar Project would not be approved and the BLM would amend the CDCA Plan to make the proposed site unavailable for future solar development. As a result, no solar energy project would be constructed on the

project site and BLM would continue to manage the site consistent with the existing land use designation in the CDCA Land Use Plan of 1980, as amended.

Because the CDCA Plan would be amended to make the area unavailable for future solar development, it is expected that the site would continue to remain in its existing condition, with no new structures or facilities constructed or operated on the site and no corresponding land disturbance. As a result, the cultural resources of the site are not expected to change noticeably from existing conditions and, as such, this No Project/No Action Alternative would not result in impacts to cultural resources. However, in the absence of this project, other renewable energy projects may be constructed to meet State and Federal mandates, and those projects would have similar impacts in other locations.

The potential impacts of each of the No Action Alternatives are addressed under each resource element of Sections C and D.

B.2.7 CEQA-ONLY ALTERNATIVES RETAINED

One site alternative is evaluated by the Energy Commission under CEQA only. The BLM considers the Private Lands Alternative in the category of "considered but eliminated from detailed analysis" because it would be inconsistent with BLM's purpose and need for the action under consideration or is otherwise an unreasonable alternative under NEPA. An unreasonable alternative under NEPA is one whose effects cannot be reasonably ascertained, whose implementation is remote or speculative, which is infeasible, ineffective, and remote from reality; which is inconsistent with basic policy objectives for management of the area. Reasonable alternatives are dictated by the nature and scope of the proposed action and are defined by the purpose and need.

CEQ regulations require that an alternatives analysis present the environmental impacts of the proposal and the alternatives in comparative form, sharply defining issues and providing a clear basis for choice among options by the decision-maker and the public (43 CFR 1502.14). They further require an analysis of reasonable alternatives that are not within the jurisdiction of the lead agency, and an analysis of the no action alternative.

While a project to be located on private land is not within the approval jurisdiction of the BLM as lead agency, if otherwise reasonable, it is still required to be analyzed by the BLM. A Private Land Alternative is not a reasonable alternative to the BLM since analysis of such an alternative, over which BLM has no discretionary approval authority, would not present impacts in a form that would define issues or provide a basis for choice in a manner any different than the no action alternative, which is fully considered in this document. Impact to public land resources would not occur if the project was located on private land just as impact to public land resources would not occur if the no action alternative was approved (and the project was denied). In addition, since the proposed actions under review in this document are whether to approve or deny, or approve with modification an application for the Calico Solar project to be sited on public land, analysis of a private land alternative would not be consistent with the stated purpose and need of the proposal. Finally, approval of a private land alternative is remote and speculative since BLM has no approval jurisdiction over such an alternative and no such application is

before the private land project permitting authority, the CEC, and/or the County of San Bernardino, and the private land owners.

The alternative site evaluated in this section (Private Land Alternative) is located on private lands. The Energy Commission does not have the authority to approve an alternative or require Calico Solar to move the proposed project to another location, even if it identifies an alternative site that meets the project objectives and avoids or substantially lessens one or more of the significant adverse effects of the project. Implementation of an alternative site would require the applicant to submit a new Application for Certification (AFC), including revised engineering and environmental analyses. This more rigorous AFC-level analysis of any of the alternative sites could reveal environmental impacts; nonconformity with laws, ordinances, regulations, and standards; or potential mitigation requirements that were not identified during the more general alternatives analysis presented herein. Preparation and review of a new AFC for the Calico Solar Project on an alternative site would require substantial additional time.

Alternatives sites for the Calico Solar Project were suggested in scoping comments as means to reduce the project impacts to undisturbed land and desert environments. The Private Land Alternative was suggested by scoping comments, and numerous scoping comments suggested consideration of a private/disturbed land alternative. Scoping comments stated that because the Stirling technology is developed in clusters, it is not necessary for the solar facility site to be on a single contiguous parcel.

The Private Land Alternative site considered in the analysis in this SA/EIS is illustrated on **Alternatives Figure 3** at the end of this section.

B.2.7.1 SITE SELECTION CRITERIA

The following site selection criteria identified in the Calico Solar AFC were used to choose the proposed site (SES 2008a):

- facility should be located in an area of long hours of sunlight (low cloudiness), insolation should be at a level of 7 kilowatt-hours per square meter per day;
- the site should be relatively flat, site grade may be up to 5%;
- wind speed of less than 35 miles per hour 98% of the time;
- land must be available for sale or use, landowner must be willing to negotiate a longterm option agreement so that site control does not require a large capital investment until license is obtained:
- site should have ease of access and close proximity to access roads and railroads is preferred;
- site should have few or no environmentally sensitive areas (particularly biological and cultural resources) and should allow development with minimal environmental impacts;
- site should be located out of environmentally excluded areas (such as State and National Parks or areas of critical environmental concern);

- proposed use should be consisted with existing laws, ordinances, regulations, and standards:
- site should be located on property currently available at a reasonable cost.

The site criteria do not state a minimum acreage required for an 850 MW Stirling engine system facility. Within the 8,230 acres proposed for Calico Solar Project, approximately 3,270 acres would be graded for the project, including access roads and infrastructure (SES 2008a). It is assumed that additional acreage (approximately 5,000) would be required for project design and to avoid shading; however, the exact amount of total acreage required is unclear. Because the site alternatives do not contain major washes or sensitive habitat and cultural resources, it is possible that less than 8,230 acres would be required for an 850 MW facility at the Private Land site.

In a June 2009 comment letter, Audubon California and other groups defined a list of criteria for areas to avoid in siting renewable projects. This list is presented below, since it presents other factors related to site selection.

- Locations that support sensitive biological resources, including: federally designated and proposed critical habitat; significant populations of federal or state threatened and endangered species, significant populations of sensitive, rare and special status species, and rare or unique plant communities;
- Areas of Critical Environmental Concern, Wildlife Habitat Management Areas, proposed Habitat Conservation Plan and Natural Community Conservation Plan Conservation Reserves:
- Lands purchased for conservation including those conveyed to the BLM;
- Landscape-level biological linkage areas required for the continued functioning of biological and ecological processes;
- Proposed Wilderness Areas, proposed National Monuments, and Citizens' Wilderness Inventory Areas;
- Wetlands and riparian areas, including the upland habitat and groundwater resources required to protect the integrity of seeps, springs, streams or wetlands;
- National Register of Historic Places eligible sites and other known cultural resources;
- Locations directly adjacent to National or State Park units.

During the FLPMA ROW grant pre-application period, BLM worked closely with the project applicant to identify a feasible site without known environmental concerns. This effort resulting in an identification of the propose site, which does reflect many of the suggested criteria for siting presented by Audubon California as noted above. As a result of the pre-application activity (pre-scoping activity), and the scoping and public comment process, alternative sites considered in this SA/DEIS were selected based on an attempt to meet as many of these criteria as possible.

Other Sites on BLM Land

The BLM has received a large number of utility-scale solar energy project proposals for BLM-administered lands throughout California. The BLM processes solar energy ROW grant applications under its Solar Energy Development Policy (Instructional Memorandum No. 2007-097) and addresses environmental concerns for the utility-scale energy projects on a case-by-case basis in conformance with its existing policies, manuals, and statutory and regulatory authorities. Under its existing regulations, BLM determines if competing applications exist for the same facility or system. Applications that are first in time are given priority in consideration and are not considered competing applications with those filed later in time.

In addition, another site with an active pending application (Site 2) is not a reasonable alternative to a proposed project, such as Calico Solar Project. Site 2 is not a reasonable alternative because selection and approval of Site 2 in lieu of the proposed project (or one of its alternatives) is remote and speculative. If BLM were to consider Site 2 as an alternative to the proposed project, it would inherently be making a determination of reasonableness of the proposed alternative. However, an active pending application for Site 2 commands priority in consideration for that site location just as an active pending application for the Calico Solar Project site commands priority for its site location. Unless and until the active pending application for Site 2 is eliminated from consideration, the BLM would not approve the Site 2 alternative over the proposed project, in this case Calico Solar Project. Therefore, an alternative site on BLM land with an active pending application for another project is not considered a reasonable alternative to the proposed project for purposes of alternatives analysis.

The BLM and DOE are preparing a Programmatic Environmental Impact Statement (PEIS) on solar energy development in six states in the western U.S. (Arizona, California, Colorado, New Mexico, Nevada, and Utah) (USDOE 2008). As part of that PEIS, the BLM and DOE identified 24 tracts of BLM-administered land for in-depth study for solar development, some or all of which may be found appropriate for designation as solar energy zones in the future. The public scoping period on the solar energy zone maps ended in September 2009. The Draft PEIS is anticipated to be published in 2010.

B.2.7.2 PRIVATE LAND ALTERNATIVE

The proposed Calico Solar Project is described above. Multiple scoping comments requested that an alternative site be considered on disturbed land, and specifically on the agriculture lands and brownfields in the Daggett/Yermo area, thereby lessening the potential project impacts to the desert environment. Commenters also noted that because the technology allows for distributed units, a contiguous site may not be necessary.

The applicant considered two alternatives in the AFC that included the use of some private land (Upper Johnson Valley – AS2, and I-40 South – AS4; see **Alternatives Figure 4**). These sites were eliminated from further consideration by the applicant because they lacked railroad access and major highway access and conflicted with other uses. The sites are addressed in Section B.2-8, Alternatives Considered but not Evaluated in Further Detail.

There are limited areas where undeveloped contiguous private land exists within the California desert with the slope and solarity requirements defined by the applicant. The RETI Phase 2A Draft Final Maps (9/01/09) identified private, disturbed land appropriate for solar development east of Barstow, bounded by I-15 on the north and I-40 on the south. This land also achieves most of the site selection criteria defined by Calico Solar, provided earlier in this section, and was suggested in a scoping comment. The Mojave River passes through this region, and its floodplain ranges from about 2,000 feet to one mile wide. The river parallels I-15 on a northeasterly trend.

Alternatives Figure 3 shows this area of private land. Alternatives Figure 3A and 3B illustrate the alternative in more detail. This alternative is made up of two separate and unconnected sections. The Private Land Alternative northern section has a total of approximately 64 parcels (27 separate landowners) making up approximately 4,000 acres. The Private Land Alternative southern section has a total of approximately 45 parcels (22 separate landowners), also comprising approximately 4,000 acres. Because each section is approximately 4,000 acres, the alternative would require two phases, each approximately 425 MW. The alternative is considered viable as an alternative site because the Calico Solar project defines construction of separate groups of SunCatchers. However, because the alternative would not be one contiguous parcel, additional major equipment and substations would be required for at this site, increasing the cost of the project.

The Private Land Alternative northern section would be located on private land with a few BLM parcels included, south of and adjacent to Interstate 15 in the community of Harvard, north of Newberry Springs. The Private Land Alternative northern section has appropriate insolation and minimal slope. The elevation of the site is approximately 1,800 feet above mean sea level. The site would be accessed via Harvard Road, off Interstate 15 at the Harvard Road exit. The California Department of Fish and Game (CDFG) owns lands located just south of the site boundary. Additionally, there are several existing structures and residences on some of this private land, and removal of houses or other structures may be required.

The Private Land Alternative southern section is located north of the National Trails Highway and BNSF railroad. This land has appropriate insolation and minimal slope and has been previously graded for agriculture use. Existing solar thermal projects (SEGS I and II) are sited immediately south of the alternative and the original U.S. DOE Solar Two project was located at this site; however, it was decommissioned in November, 2009 and the site may potentially be developed as a solar energy project. The elevation of the site is between sea level and 20 feet below sea level. The site would be accessed via I-40 at the Hidden Springs Road exit.

The Private Land Alternative would require acquisition of approximately 110 parcels, although the number of separate landowners is fewer. Due to the number of parcels that would have to be acquired, this alternative would be substantially more challenging for an applicant to obtain site control (in comparison to BLM land). The applicant would have to negotiate separately with multiple landowners. The Draft Phase 2a Report published by the Renewable Energy Transmission Initiative (RETI) in early June 2009 identified private land areas for solar development only if there were no more than 20 owners in a 2 square mile (1,280 acre) area.

The Mojave River is located in between the Private Land Alternative northern section and the Private Land Alternative southern section. The river is dry most of the year and flows only during the largest rain events. The land use character of the immediate alternative site area is open space, agriculture, and rural residential. Desert Wildlife Management Areas (DWMA) for protection of desert tortoise are located north and south of the alternative.

Approximately five residences are located within the Private Land Alternative northern section. Existing agriculture structures are located on the Private Land Alternative southern section. The Private Land Alternative would also be located adjacent to low density residential areas near Daggett and Newberry Springs. The Private Land Alternative southern section would be located adjacent to an area zoned as regional industrial.

Transmission Interconnection. The SCE Coolwater-Dunn Siding 115 kV transmission line runs through the Private Land Alternative northern and southern sections. The Private Land Alternative sites would require either an upgrade of the SCE Coolwater-Dunn Siding 115 kV transmission line or the construction of a new 10-mile 230 kV transmission line that would follow the existing corridor southwest to the Coolwater Substation. Both the Private Land Alternative sections would require substations; however, one transmission line could be used for both sites.

Environmental and Engineering Assessment of the Private Land Alternative

Air Quality

Environmental Setting. Like the proposed Calico Solar Project, the Private Land Alternative would be located within the Mojave Desert Air Basin, regulated by the Mojave Desert Air Quality Management District (MDAQMD). The Private Land Alternative would be located in the Western Mojave Desert where ozone and particulate matter violate ambient standards, despite the low population density east of Barstow (USEPA 2008).

Environmental Impacts. Exhaust emissions from heavy-duty diesel and gasoline-powered construction equipment and fugitive particulate matter (dust) would be essentially the same at any site. Exhaust emissions would also be caused by workers commuting to and from the work sites, from trucks hauling equipment and supplies to the sites, and crew trucks (e.g., derrick trucks, bucket trucks, pickups). Workers and trucks hauling equipment and supplies would have to commute up to 20 miles (to Barstow) or 60 miles (to Victorville) to reach the Private Land Alternative. The proposed Calico Solar Project site is located approximately 37 miles east of Barstow. Appropriate mitigation at the Private Land Alternative site would likely involve similar, locally oriented recommendations such as the conditions of certification presented in the AIR QUALITY section of this SA/DEIS.

Comparison to Proposed Project. The construction and operational emissions at the Private Land Alternative would be similar to those of the Calico Solar Project site. The emissions caused by workers commuting to the work site would be slightly reduced at the Private Land Alternative.

Biological Resources

Environmental Setting. Barstow is located in the Mojave bioregion, encompassing nearly all of San Bernardino County, most of Inyo County, the southeastern tips of Mono and Tulare Counties, the eastern end of Kern County, the northeastern desert area of Los Angeles County, and a piece of north-central Riverside County (California Environmental Resources Evaluation System [CERES] 2010).

The Mojave bioregion is one of the largest bioregions in California, and is part of the vast desert that covers Southern Nevada, the southwestern tip of Utah, and almost one quarter of California in the southeast. Much of the Mojave bioregion lies on a high plateau averaging 2,000 to 3,000 feet above mean sea level (AMSL); however, it also includes the lowest elevation in North America (located in Death Valley) as well as isolated peaks that can exceed 7,000 feet. Common habitats include desert wash, Mojave creosote bush scrub, desert saltbush scrub, Joshua tree scrub, alkali scrub, palm oasis, juniper-pinyon woodland, and some hardwood and conifer forests at higher elevations. Summers are hot and dry, and winters are cool to cold (CERES 2010).

The Mojave bioregion supports a diverse array of plant and animal species. Rare animals include the Mohave ground squirrel (*Spermophilus mohavensis*), prairie falcon (*Falco mexicanus*), Le Conte's thrasher (*Toxostoma lecontei*), Nelson's bighorn sheep (*Ovis canadensis nelsoni*), desert tortoise (*Gopherus agassizi*), pale big-eared bat (*Corynorhinus townsendii*), and Mohave tui chub (*Gila bicolor mohavensis*). Rare plants include white bear poppy (*Arctomecon merriamii*), Barstow woolly sunflower (*Eriophyllum mohavense*), alkali mariposa lily (*Calochortus striatus*), Red Rock poppy (*Eschscholzia minutiflora* ssp. *twisselmannii*), Mojave monkeyflower (*Mimulus mohavensis*), and Stephen's beardtongue (*Penstemon stephensii*; CERES 2010).

The Private Land Alternative is located in the desert region of unincorporated San Bernardino County within the BLM West Mojave Planning Area. The western Mojave Desert comprises a distinct area of the Mojave Desert biome, and flora and fauna have adapted to local conditions and formed distinct natural communities. Freezing temperatures occur on a limited basis in the winter, and summer temperatures regularly exceed 100 degrees. The desert habitat of San Bernardino County includes soils that are predominantly sandy gravel, as well as major dune formations, desert pavement, and dry alkaline lake beds (San Bernardino County 2007). The Mojave Desert region is characterized by arid conditions with low precipitation, and the eastern portion of the West Mojave Planning Area is crossed by expansive alluvial washes.

The West Mojave Planning Area supports a diverse array of plant and wildlife species because of the varied topography and landforms within the planning area (BLM 2005a). The predominant aspect of the West Mojave is a flat, sparsely vegetated region interspersed with mountain ranges and dry lakes. The characteristic creosote bush and saltbush plant communities bloom during years of above-normal winter rainfall, and up to 90% of the flora is comprised of annual plants (BLM 2005a).

The Private Land Alternative would be located immediately north and immediately south of the Mojave River. The Mojave River is in many ways the most prominent landscape feature of the West Mojave desert (BLM 2004). The now-dry river and playas of the historic Mojave River supported species of invertebrates, fish, amphibians, and pond

turtles, and attracted migratory birds dependent on water. Remnant populations of these animals are still present today, and comprise many of the rare species in the vicinity of the river. The ancient river and lakes formed sandy beaches and prevailing winds carried the finer particles to the east, forming hummocks and dunes. These blowsand areas now support unique species of insects, plants, and reptiles, including the Mojave fringe-toed lizard, whose entire distribution can be traced to the former path of the ancient Mojave River and Amargosa River (BLM 2004).

The Private Land Alternative would be located on habitat that is considered suitable for the Mohave Ground Squirrel but is outside of the Mohave Ground Squirrel Historic Range (CDFG 2005, CDFG 2009). The Mohave Ground Squirrel is restricted to the Mojave Desert in San Bernardino, Los Angeles, Kern and Inyo Counties and populations have been reduced by urban development, off-road vehicle use, and agriculture. Populations in the southwestern San Bernardino County appear to be extirpated (CDFG 2005). The Mohave Ground Squirrel was not identified in the CNDDB data for this site.

Private Land Alternative northern section. The Private Land Alternative northern section would be located immediately north of the CDFG Camp Cady Wildlife Area (BLM 2004). Camp Cady supports mesquite thickets and riparian forest, and protects western pond turtle, summer tanager, yellow-breasted chat, and a variety of birds of prey, especially in winter. Camp Cady includes habitat for Mojave tui chub, hawks, songbirds and shorebirds. Adjacent public and private lands west of Camp Cady including the Private Land Alternative contain blowsand deposits with Mojave fringetoed lizard habitat (BLM 2004).

A reconnaissance survey of the biological resources of the Private Land Alternative northern section was conducted on August 16, 2009 from public access roads which allowed visitation throughout the site. The two dominant habitat types of the Private Land Alternative northern section are Mojave creosote bush scrub and atriplex scrub. The Private Land Alternative northern section also included some lands dominated by fallow and ruderal fields and developed areas. During this survey, a number of habitat characteristics were used to rate the quality of the habitat and the capacity to support desert tortoises. These include topography, soil texture, dominant shrubs, herb layer, plant diversity, likelihood of desert tortoise occurrence, likelihood of other special status species occurrence, quality of surrounding habitat, overall habitat quality for wildlife, and overall habitat quality for desert tortoise. Results of the survey show that the Private Land Alternative northern section has varying habitat quality for desert tortoise and wildlife and is generally made up of unsuitable to medium quality habitat for desert tortoise.

The Private Land Alternative northern section had poor quality habitat for rare plants, except on Harvard Hill (where no impacts would be expected due to unbuildable slopes). Much of the Mojave River lacks any notable riparian vegetation. Even where riparian vegetation is good, impacts to wildlife using the river vegetation during breeding season from a solar facility up on the ridge of private lands was expected to be low. There is a buffer of perhaps 300-500 feet from river vegetation/active channel to buildable flats to north where the Private Land Alternative could be expected to be built.

Private Land Alternative southern section. The Private Land Alternative southern section consists mostly of active and fallow agricultural land. A major Los Angeles Department of Water and Power transmission line traverses the central portion of the site from the southwest to the northeast, and an existing solar facility is located at the western site boundary. Surrounding lands, in addition to the airport, are comprised of active and inactive agriculture, a salt pond and a solar facility, private residences, and undeveloped lands. Topography on site is relatively flat, with elevation ranging from approximately 1,804 to 1,969 feet AMSL. Soils mapped for the Private Land Alternative southern section are comprised mostly of Cajon sand and Cajon loamy sand, with smaller patches of Halloran sandy loam, Kimberlina loamy fine sands, and Kimberlina gravelly sandy loam. These soil types are classified as prime farmland.

One small manmade pond surrounded by riparian habitat occurs adjacent to a private residence at the northwestern site perimeter. It is vegetated with wetland species (i.e., giant reed [Arundo donax]) and areas with extant wetland vegetation would potentially be considered jurisdictional to the CDFG and ACOE. A focused delineation would be necessary to confirm that this is the case.

Additionally, a small portion of the site (owned by BLM) in the northwestern corner is immediately adjacent to or overlaps with the southern bank of the Mojave River floodplain, but does not contain wetland vegetation. It is likely that the floodplain would be considered waters of the state under the jurisdiction of the CDFG and could potentially be considered waters of the U.S. under the jurisdiction of the ACOE. Similarly, a focused delineation may be necessary to confirm that this is the case.

Although access to the site was restricted primarily to public roads, a variety of animal species were detected or observed on site. Common animal species included harvester ants (*Pogonomyrmex* sp.), coyote (*Canis latrans*), black-tailed jackrabbit (*Lepus californicus*), and various resident and migratory bird species, such as western meadowlark (*Sturnella neglecta*), Say's phoebe (*Sayornis saya*), common raven (*Corvus corax*), yellow-rumped warbler (*Dendroica cornata*), greater roadrunner (*Geococcyx californianus*), European starlings (*Sturnus vulgaris*), and white-crowned sparrow (*Zonotrichia leucophrys*). Also observed in the northwestern portion of the site were a loggerhead shrike (*Lanius ludovicianus*), prairie falcon (*Falco mexicanus*), and red-tailed hawk (*Buteo jamaicenis*). Several small burrows (0.5 to 2") were noted during the reconnaissance on the BLM portions of the site, many of which were inactive. The burrows are likely used by kangaroo rats, lizards, and snakes.

The Barstow-Daggett County Airport bordering the central-south portion of the site, in addition to the I-40 further south and I-15 further north of the site, may potentially restrict wildlife movement for species using the site.

Agriculture, Mohave creosote bush scrub, and desert saltbush scrub are the three primary vegetation communities on the Private Land Agriculture southern section. Additionally, a small area of stabilized sand dunes occurs in the northeastern portion of the site owned by BLM, and the small manmade pond contains riparian vegetation. Areas that are developed (i.e., solar facility and rural residences) or comprised of disturbed habitat occur adjacent to agricultural fields.

Agriculture occurs on approximately 2,602 acres (approximately 53%) of the Private Land Alternative southern section. The active and inactive agriculture is comprised of hay fields, fallow fields, and associated infrastructure. In addition, approximately 296 acres of developed land and 292 acres of disturbed habitat occur adjacent to the agricultural fields. Altogether, agricultural and developed land consists of approximately 65% of the site. Small areas of highly disturbed native habitat, comprised of Mohave creosote bush scrub and desert saltbush scrub, also occur adjacent to the agricultural fields.

Mojave creosote bush scrub occurs on approximately 1,258 acres of the Private Land Alternative southern section and is dominated by varying densities of creosote bush (*Larrea tridentata*), white bur-sage (*Ambrosia dumosa*), and buckwheat (*Eriogonum* spp.). Occassional species observed within the Mojave creosote bush scrub include desert saltbush (*Atriplex polycarpa*), cholla (*Cylindropuntia echionocarpa* and *C.ramosissima*), ephedra (*Ephedra trifurca*), button brittlebush (*Encelia frutescens*), and annual species such as cryptantha (*Cryptantha* sp.), dune primrose (*Oenethera deltoids*), and brown-eyed primrose (*Camissonia claviformis*). Disturbed areas of the Mojave creosote bush scrub are characterized by sparse vegetative cover and greater densities of Russian thistles (*Salsola paulsenii* and *S.tragus*) and Sahara mustard (*Brassica tournefortii*). The northwestern portion of the site, owned by BLM and adjacent to the Mojave River floodplain, contains higher quality Mohave creosote bush scrub. The small area of disturbed Mojave creosote bush immediately adjacent to the BLM-owned areas and north of the manmade pond showed signs of having been burned.

Desert saltbush scrub occurs in small patches on approximately 399 acres of the Private Land Alternative southern section and is comprised primarily of desert saltbush, Russian thistle, and Mediterranean grass (*Schismus barbatus*), with a few creosote bush sometimes present. The largest area of contiguous desert saltbush scrub on site occurs in the southeastern corner between the agricultural fields.

Stabilized sand dunes support species found in Mojave creosote bush scrub and occur on approximately 12 acres of the Private Land Alternative southern section. The riparian habitat near the small pond (< 2 acres) is comprised primarily of non-native vegetation (i.e., giant reed and athel tamarisk [*Tamarix aphylla*]) with native species Fremont cottonwood (*Populus fremontii*), arroweed (*Pluchea sericea*), and pine (*Pinus* sp.).

Two California species of special concern (SSC) were observed during the site reconnaissance: a single loggerhead shrike observed on a shrub adjacent and south of Valley Center Road, and a single prairie falcon observed on a powerline pole at the intersection of Valley Center Road and Hidden Springs Road. CNDDB species records for the site include two locations for prairie falcon at the southeastern corner adjacent to an agricultural field. There is some potential for all species observed on the proposed project site to occur on (or migrate through) the Private Land Alternative southern section, particularly in the native vegetation communities; however, sensitive plants are unlikely to occur on site due to extensive disturbance from agriculture activities.

The following sensitive species occur in the vicinity of the Private Land Alternative southern and northern sites (CNDDB, 2009). Several species are noted because of the proximity to the Mojave River, which flows rarely.

Alternatives Table 2 California Natural Diversity Database Records for Special Status Species within Five Miles of the Private Land Alternative Sections

Common Name Scientific Name	Status State/Fed/CNPS/BLM	Occurrence Within 5 Miles of Private Land Alternative Sections		
PLANTS				
Crucifixion thorn Castela emoryi	//List 2.3/	Reported approximately 1 mile west of the site.		
Barstow woolly sunflower Eriophyllum mohavense	//List 1B.2/	Reported approximately 2 to 3 miles northwest of the site.		
Creamy blazing star Mentzelia tridentate	//List 1B.3/	Reported approximately 1 mile south of the site and 1 mile west of the site.		
Mojave monkey flower Mimulus mohavensis	//List 1B.2/	Reported approximately 1 mile southwest of the site.		
Parish's phacelia Phacelia parishii	//List 1B.1/	Reported approximately 2 miles northwest of the site.		
	ANIMALS			
Southwestern pond turtle Actinemys marmorata	/SSC//S	Reported approximately 1 mile north of the site.		
Pallid bat Antrozous pallidus	SC/SC//S	Reported approximately 3 miles northeast of the site.		
Prairie falcon Falco mexicanus	//*	Reported on site in the southeastern corner of the site.		
Desert tortoise Gopherus agassizii	ST/FT//S	Reported approximately 2 miles northwest of the site and approximately 0.75 mile southwest of the site.		
Yellow-breasted chat Icteria virens	/SSC//	Reported approximately 1 mile north of the site.		
Mojave ground squirrel Spermophilus mohavensis	SC/ST//S	Reported less than 0.5 mile south of the site.		
Townsend's big-eared bat Plecotus townsendii	/SSC//S	Reported approximately 2 to 3 miles northwest of the site.		
Vermilion flycatcher Pyrocephalus rubinus	/SSC//	Reported approximately 2 to 3 miles northeast of the site.		
Le Conte's Thrasher Toxostoma lecontei	/SSC//	Reported approximately 1 mile north of the site and 1.5 miles southeast of the site.		
Nelson's bighorn sheep Ovis canadensis nelson	FE/ST//S	Reported approximately 1 to 2 miles south of the site.		

^{*}Formerly a California Species of Special Concern but no longer is of special status. Source: CDFG 2009.

Status Codes:

Federal FE - Federally listed endangered: species in danger of extinction throughout a significant portion of its range

FT - Federally listed threatened: species likely to become endangered within the foreseeable future

State SE - State listed endangered

ST = State listed threatened SSC = Species of special concern

California Native Plant Society

List 1B - Rare, threatened, or endangered in California and elsewhere

List 2 - Rare, threatened, or endangered in California but more common elsewhere

List 3 - Plants which need more information

List 4 - Limited distribution - a watch list

0.1 - Seriously threatened in California (high degree/immediacy of threat)

0.2 - Fairly threatened in California (moderate degree/immediacy of threat)

0.3 - Not very threatened in California (low degree/immediacy of threats or no current threats known)

BLM S = Sensitive

BLM Manual § 6840 defines sensitive species as "...those species that are (1) under status review by the FWS/NMFS; or (2) whose numbers are declining so rapidly that federal listing may become necessary, or (3) with typically small and widely dispersed populations; or (4) those inhabiting ecological refugia or other specialized or unique habitats." <www.blm.gov/ca/pdfs/pa pdfs/biology pdfs/SensitiveAnimals.pdf>

Environmental Impacts. Approximately 650 acres of the Private Land Alternative northern section and 3,400 acres of the Private Land Alternative southern section are disturbed agricultural land. Approximately 3,950 acres of Mojave creosote scrub and other native plant communities would be permanently lost by vegetation clearing, grading, and construction of the solar facilities, potentially affecting special status animal species. It is expected that the entire Private Lands Alternative northern and southern sections and all of the vegetation communities on them (i.e., agriculture, Mojave creosote bush scrub, desert saltbush scrub, stabilized sand dunes) as well as any potential jurisdictional areas (e.g., manmade pond and associated riparian habitat, bank of Mojave River floodplain) would be permanently lost as a result of vegetation clearing, grading, and construction of the solar facilities. It is also assumed that there would be additional impacts by transmission lines; however, data for a transmission line was not available for the alternative site.

Impacts to listed or sensitive plant species would result from direct or indirect loss of known locations of individuals or direct loss of habitat. Indirect loss of individuals may occur in instances such as sediments transported (e.g., from cleared areas during rain events) that cover adjacent plants or changes in a plant's environment that cause its loss (e.g., adjacent shrubs that provided necessary shade are removed). In addition, this alternative is located near the Mojave River, so conditions of certification to protect river corridor species and habitat would be important.

Impacts/Mitigation to Wildlife—Overview

Building a solar facility at the Private Land Alternative sites would potentially have an adverse effect on listed and sensitive wildlife species and their habitats either directly or through habitat modifications. Any wildlife residing within the alternative sites would potentially be displaced, injured, or killed during project activities. Animal species in the project area could fall into construction trenches, be crushed by construction vehicles or equipment, or be harmed by project personnel. In addition, construction activities may attract predators or crush animal burrows or nests. Few impacts to special status animal species would be expected at the Private Lands Alternative southern section because the site is largely active and inactive agricultural land. However, both the loggerhead shrike and prairie falcon were observed using the southern section, and would be affected. Also, the burrowing owl, which is known to use agricultural land for foraging, may be affected if it is present.

Migratory/Special Status Bird Species. Mojave creosote bush scrub at the alternative provides foraging, cover, and/or breeding habitat for migratory birds, including special-status bird species that may be present at the sites. Project construction and operation could impact nesting birds in violation of the Migratory Bird Treaty Act. Preconstruction surveys and avoidance of nesting birds could reduce such impacts.

Desert Tortoise. The Private Lands Alternative is located in habitat of varying quality for desert tortoise. Although the habitat/plant community varies somewhat with elevation, slope, and soils, many areas have been heavily disturbed and some are actively farmed. The majority of the Private Land Alternative southern section and portions of the Private Land Alternative northern section are unsuitable for desert tortoise. Portions of the Private Land Alternative northern section range between low and medium quality habitat for desert tortoise. It is anticipated that the Private Land Alternative also provides unsuitable to medium quality habitat for other special status species that are known to occur in the area. This site is of less value to desert tortoise than the Calico Solar Project site. Critical habitat and ACEC for the desert tortoise is located approximately 1 mile south of the Private Lands Alternative southern section, and desert tortoise has been reported to the CNDDB in between the southern and northern sections and approximately 0.75 mile southwest of the Private Land Alternative southern section.

The Mojave River is located approximately one-half mile from the site. There are patches of well developed riparian habitat and areas of no and poorly developed riparian habitat. The proximity of the river to the project sites would most likely result in increased bird activity in the area but this increase is not expected to result in significant impacts.

This notwithstanding, construction and operation activities may result in direct or indirect impacts to the desert tortoise or its occupied habitat and mitigation measures similar to those required for the proposed Calico Solar Project site would be required should the project be build at the Private Land Alternative.

Human activities in the Private Land Alternative project area potentially provide food or other attractants in the form of trash, litter, or water, which draw unnaturally high numbers of tortoise predators such as the common raven, kit fox, and coyote. Predation could be reduced through the preparation of a Raven Management Plan and other avoidance and minimization measures such as the conditions of certification presented in the **BIOLOGICAL RESOURCES** section of the SA/DEIS.

Mohave Ground Squirrel. Construction and operation activities may result in direct or indirect impacts to the Mohave ground squirrel or its occupied habitat. The project would result in potential take of individuals and permanent loss of up to 4,000 acres of habitat on the solar facility site. The project could also result in disturbance to nearby populations should there be any and increased road kill hazard from construction and operation traffic.

Furthermore, there is some potential for Mojave fringe-toed lizard, golden eagle, California horned lark, Bendire's thrasher, Le Conte's thrasher (Toxostoma lecontei), American badger, and desert kit fox (among other species that could be present) to be

impacted on the Private Lands Alternative site because potential habitat for these species is also present and would be impacted.

Finally, wildlife movement across the site is already affected by the disruption in native vegetation communities from agriculture, and the Barstow-Daggett Airport and the I-15 and I-40 to the north and south of the Private Lands Alternative sections, and hence, development of the Private Lands Alternative site would likely only significantly affect the movement of avian species.

Spread of Noxious Weeds. Construction of a solar facility at the Private Land Alternative could result in the introduction and dispersal of invasive or exotic weeds. The permanent and temporary earth disturbance adjacent to native habitats increases the potential for exotic, invasive plant species to establish and disperse into native plant communities, which leads to community and habitat degradation. A weed reduction program could potentially reduce and mitigate impacts.

Noise. Noise from construction activities could temporarily discourage wildlife from foraging and nesting immediately adjacent to the project area. Many bird species rely on vocalization during the breeding season to attract a mate within their territory. Noise levels from certain construction, operations, and demolition activities could reduce the reproductive success of nesting birds.

Lighting and Collisions. The SunCatchers at the Private Land Alternative would potentially include FAA-required lighting and a lightning pole. Lighting may increase the collision risk because lights can attract nocturnal migrant songbirds. Bright night lighting close to the ground at the alternative sites could also disturb wildlife that occurs adjacent to the project site (e.g., nesting birds, foraging mammals, and flying insects).

Operation of a 10-mile transmission line could result in increased avian mortality due to collision with new transmission lines. Mitigation could include installing the transmission line in accordance with the Avian Powerline Interaction Committee (APLIC) Guidelines designed to minimize avian-power line interactions.

Definite conclusions about the potential for significant impacts to biological resources cannot be made in the absence of site-specific survey and project design information.

Comparison to Proposed Project – Biological Resources

Definitive conclusions about the amount of potential adverse impacts to biological resources in the absence of site-specific survey and project design information for the Private Land Alternative site cannot be made. However, development of a solar project at the Private Land Alternative site would impact fewer biological resources compared to the Proposed Project site because development of the Private Land Alternative site would occur partially on agricultural land, whereas development of the Proposed Project site would occur primarily on land supporting native vegetation communities. The Private Land Alternative southern section consists primarily of active and fallow agricultural lands, but also supports smaller areas of native habitat: Mojave creosote bush scrub, desert saltbush scrub, and stabilized sand dunes; most of which is disturbed. The Private Land Alternative northern sections consists of varying habitat quality for desert tortoise and wildlife and is generally made up of unsuitable to medium

quality habitat compared with the proposed Calico Solar Project site which supports primarily Mojave creosote bush scrub and one small patch of desert saltbush scrub.

Apart from bird species that may use the agricultural lands for foraging, general wildlife use of the Private Land Alternative also would be expected to be less than for the Proposed Project since much of it is active agricultural lands, while the proposed Project site supports primarily native desert scrub habitat.

Overall, development of a solar project on the Daggett Agriculture alternative site would have fewer impacts to biological resources than the Proposed Project site. Given that most of this alternative (approximately 50%) is agricultural land, disturbed habitat, and developed land it may be possible to site facilities such that most or all of the sensitive biological resources on site would be avoided, making this an even more biologically preferable alternative. The Private Land Alternative is preferred over the Calico Solar Project for impacts to biological resources.

Cultural Resources

Environmental Setting. The Private Land Alternative is located on a combination of agricultural land, undeveloped BLM land, and open space private land in San Bernardino County, California. The alternative site is located in the Mojave Desert adjacent to the Mojave River. The California desert has been inhabited for at least 8,000 to 12,000 years and perhaps longer (BLM 2005a). Prehistoric settlement was often centered on lakes, now the dry playas characteristic of the Mojave Desert and Great Basin. The lakes and marsh environments along the edges had abundant plant and animal species providing food, fibers, medicines, tools, clothing, and ritual objects required for daily life (BLM 2005a). The Mojave River was a significant focus of prehistoric settlement and the principal corridor for prehistoric travel and trade, particularly during the Protohistoric Period (A.D. 1200 to ca. A.D. 1850) (Moratto 1984, pp. 426–430).

From 8,000 to 6,000 years before present, climatic change caused the lakes to dry, and food gathering and land use patterns began that continued into the historic period, including a use of a greater variety of habitats, plants, and animals (BLM 2005a). The bow and arrow may have appeared around 2,000 years ago as evidenced by a shift in projectile point types, and the expansion of bow-and-arrow technology is evidenced by the late prehistoric introduction of the Desert Side-Notched and Cottonwood Triangular points found through the California desert (BLM 2005a). A pattern of exploitation of seasonally available resources resulted in the use of large areas by relatively small populations and left archaeological sites widely scattered (BLM 2005a).

The first documented exploration of the Mojave Desert by nonindigenous people occurred in the mid-1700s by Francisco Garces, a Spanish Franciscan priest looking for a route from Arizona to Northern California (BLM 2005a). Much of the history of this region is because of its use as a corridor, one used by fur trappers and caravans. California was annexed in 1848, the same year that gold was discovered, leading to an influx of prospectors (BLM 2005a). Roads were established to transport goods, people, livestock, food, and ore between the Mojave Desert and Los Angeles, and the western Mojave Desert began to have a large mining industry.

Railroad surveys began in 1853; the San Pedro, Los Angeles, and Salt Lake Line, predecessor to the Union Pacific through the Mojave Desert, was completed in 1905, and the Tonopah and Tidewater finished its line from Ludlow to Beatty, Nevada, in 1907 (BLM 2005a). In 1914, a road was completed to parallel the tracks of the Atlantic & Pacific Railroad, which was the precursor to U.S. 66 (National Trails Highway).

Military bases were established in the desert prior to World War II, and large tracts were set aside for military use, including the MCAGCC (BLM 2005a). Further information regarding this region can be found in the **CULTURAL RESOURCES** section of the SA/DEIS.

One California State Historical Landmark is located immediately south of the Private Land Alternative northern section. Camp Cady (No. 963-1) was located on the Mojave Road which connected Los Angeles to Albuquerque. Non-Indian travel on this and the nearby Salt Lake Road was beset by Paiutes, Mohaves, and Chemehuevis defending their homeland. To protect both roads, Camp Cady was established by U.S. Dragoons in 1860. The main building was a stout mud redoubt. Improved camp structures were built 1/2 mile west in 1868. After peace was achieved, the military withdrew in 1871. This protection provided by Camp Cady enabled travelers, merchandise, and mail using both roads to boost California's economy and growth (OHP 2009). Much of the camp has been destroyed, and unrelated wooden structures exist onsite. The Camp Cady site today is bare of apparent evidences of early use, because a flood in 1938 washed away all traces of the original adobe structures.

A records search for the Private Land Alternative at the San Bernardino Archeological Information Center of the California Historical Resources Information System reveals that the alternative, which is in and adjacent to the Mojave River floodplain, is in a landscape context that has a moderately high frequency of prehistoric archaeological sites. Energy Commission staff conducted the records search on August 5, 2009, focusing on the Private Land Alternative and areas 4 miles to the east and west along the Mojave River. The records search documents the presence of diverse archeological site types on the alluvial terraces that flank the river. The site types include habitation areas, village sites, and campsites, each of which may have food processing, lithic reduction, burial, and cremation components. Other site types typical on and beyond the terraces include lithic quarry sites, rock art sites, ceramic scatters, and trails.

The known prehistoric archaeological site distribution across the area of the Private Land Alternative reflects both the frequency and the diversity of the site types in adjacent areas. Roughly 27% of the Private Land Alternative appears to have been subject to reliable pedestrian surveys. The surveys document three prehistoric archaeological sites in or immediately adjacent to the area of the alternative, a moderately complex habitation area on the alternative that includes three food processing areas, one campsite, and one ceramic scatter (P1801-14), a village site found adjacent to the alternative in 1966 and destroyed by agriculture prior to 1980 (CA-SBR-2689), and a lithic quarry site related to the exploitation of toolstone available on Harvard Hill on the western portion of the alternative (CA-SBR-1933). The extrapolation of the archaeological site frequency for the known, roughly 27% sample of the alternative would appear to indicate the potential presence of three to four times the number of known archaeological sites on the alternative.

Environmental Impacts. The construction and operation of a solar facility on the site of the Private Land Alternative would appear likely to destroy one whole known prehistoric archaeological site and part of a second, and may destroy components of a third, and has the further potential to wholly or partially destroy a number of other prehistoric archaeological sites on portions of the alternative that have not yet been subject to pedestrian survey. One would need to establish the historical significance of the three known resources above and any additional ones that would be found as a result of the complete pedestrian survey of the alternative to comment more definitively on whether any of these resources would qualify for treatment under Federal and State regulatory programs. Given the historic significance of the Mojave River corridor during most of prehistory and the character of the diverse archaeological site types known for the Private Land Alternative and adjacent areas, it is, however, reasonable to conclude that the alternative would most likely have the potential to destroy significant prehistoric archaeological deposits. Federal and State regulatory programs would require treatment for all such deposits.

One historical archaeological site, Camp Cady (California State Historical Landmark No. 963-1), is known in the vicinity of the Private Land Alternative. As the resource is roughly one half of a mile to the south of the alternative, it is relatively unlikely that the presence of a solar facility would result in a significant impact to the particular values for which the resource may be significant. The primary value of the resource probably relates to the information that the careful excavation of the historical archaeological deposits that make up the camp would produce. The construction and operation of a solar facility on the Private Land Alternative would not disturb or destroy any of these deposits. The historical archaeological deposits of Camp Cady could also potentially be found to have historical value for the association of the deposits with significant events or patterns in history. Were the deposits found to have such value, the potential for a nearby solar facility to degrade the visual integrity of the resource would have to be taken into account. The resolution of this issue would require further study.

There are a number of known built environment resources (buildings, structure, and linear infrastructure elements) in and near the Private Land Alternative. The former San Pedro, Los Angeles, and Salt Lake Railroad, now the Union Pacific Railroad, and segments of the Old Spanish Trail, the Mormon Trail, and the Mojave Road are thought to run through the area of the alternative. Camp Cady Ranch is roughly one half of a mile south of the alternative. The presence of the trail and road segments on the alternative is presently unconfirmed, and the integrity of the railroad, trail and road segments, or Camp Cady Ranch is similarly unconfirmed. Further study of the resources could reveal that a solar facility on the Private Land Alternative would have significant physical and visual impacts on historically significant railroad, road, and trail segments that contribute respectively to the historic significance of each overall transportation route, and have a visual impact to Camp Cady Ranch.

Comparison to Proposed Project. The development of a solar facility on the site of the Private Land Alternative would most likely have fewer cultural resource impacts those of the Calico Solar Project. The construction and operation of a solar facility on the Private Land Alternative has the real potential to wholly or partially destroy a number of significant prehistoric archaeological sites. The partial destruction or visual degradation of historical archaeological resources and built environment resources are

other potential significant impacts of such a facility. More site-specific information about the cultural resources on the Private Land Alternative would serve to better qualify this comparison.

Hazardous Materials

Environmental Setting. The topography of the Private Land Alternative sites is essentially flat, as are the immediately surrounding areas. Sensitive receptors are present within and adjacent to the Private Land Alternative.

Private Land Alternative northern section. Access to the Private Land Alternative northern section would likely be via Interstate 15 from Barstow to the Harvard Road exit. At Harvard Road, transport would likely turn south onto Harvard Road and would continue southeast for approximately 1 mile through primarily undisturbed land and agriculture land. A religious camp is located adjacent to the southeast corner of the Private Land Alternative northern section.

Private Land Alternative southern section. Access to Private Land Alternative southern section would likely be via Interstate 40 from Barstow to the Hidden Springs Road exit. At Hidden Springs Road, transport would likely turn north for approximately 1.5 miles through agriculture land adjacent to the Barstow/Daggett airport. A residential community is located north of Private Land Alternative southern section.

Environmental Impacts. Hazardous materials use at the Private Land Alternative, including the quantities handled during transportation and disposal, would be the same as those of the proposed project. As stated in the **HAZARDOUS MATERIALS** discipline for the proposed project, hazardous materials used during the construction phase of the project would include gasoline, diesel fuel, motor oil, lubricants, and small amounts of solvents and paint. No acutely toxic hazardous materials would be used on site during construction, and none of these materials pose a significant potential for off-site impacts as a result of the quantities on site, their relative toxicity, their physical states, and/or their environmental mobility.

Transportation of hazardous materials to the Private Land Alternative sites would require passing near residences located in the town of Barstow, Daggett, and Newberry Springs approximately 20 miles from the Private Land Alternative. However, the transportation would be primarily on either Interstate 15 or Interstate 40 and not on smaller road with residences.

Comparison to Proposed Project. The hazardous materials that would be used at the Private Land Alternative sites would be the same as those used at the proposed Calico Solar Project site; however, the Private Land Alternative has sensitive subgroups within 1,000 feet. As such, the potential impacts at the Private Land Alternative would likely be somewhat greater. Compared to the proposed project, selecting the Private Land site would result in similar impacts from transportation of hazardous materials because the transportation route through Barstow, Daggett, and Newberry Springs would be essentially the same. With adoption of the proposed conditions of certification, the Private Land Alternative would comply with all applicable laws, ordinances, regulations, and standards (LORS) and result in no significant impacts to the public.

Land Use

Environmental Setting. The Private Land Alternative would be located on private undisturbed land containing a few rural residences, industrial land, and on agricultural lands. The Private Land Alternative would include approximately 900 acres of unclassified BLM land. The San Bernardino General Plan Land Use designation for the area is Rural Living. The intended use of Rural Living is to provide sites for rural residential uses, incidental agriculture uses, and similar and compatible uses. The primary purpose of the Rural Living Land Use District is to identify areas and encourage appropriate rural development, and prevent inappropriate demands for urban services. Electrical power generation is an allowed use on Rural Living land with a Conditional Use Permit (San Bernardino 2009).

Private Land Alternative northern section. The Private Land Alternative northern section would be located on approximately 320 acres of Prime Farmland and approximately 150 acres of Farmland of Statewide Importance (DOC 2006). Approximately 650 acres of the Private Land Alternative northern section are or were used for agricultural purposes; no lands under Williamson Act contracts would be impacted. The zoning designation for the Private Land Alternative northern section is Rural Living and Resource Conservation.

Approximately 900 acres of the Private Land Alternative northern section are BLM land, and approximately 2,450 acres are private undisturbed lands. The BLM land is within the BLM Western Mojave Planning Area, the purpose of which is to develop management strategies for the desert tortoise, Mohave ground squirrel and over 100 other sensitive plants and animals throughout the western Mojave Desert.

Approximately five rural residences exist on the Private Land Alternative northern section; however, during a site visit it appeared that some of the residences may not be occupied. There is a large private religious camp (Ironwood) located near the alternative site.

Private Land Alternative southern section. The Private Land Alternative southern section would be located on approximately 780 acres of Prime Farmland, approximately 1,760 acres of Farmland of Statewide Importance, approximately 320 acres of Unique farmland, and approximately 320 acres of grazing (DOC 2008). Approximately 3,680 acres of the Private Land Alternative southern section are or were used for agricultural purposes; however, no lands under Williamson Act contracts would be impacted (DOC 2008). The Private Land Alternative southern section would be located immediately east of the Coolwater Generating Station and would include some land zoned as regional industrial.

The Private Land Alternative southern section would be located immediately adjacent to two solar power plants (SEGS I and II), the Blythe-Daggett Airport, and the Coolwater Generation Station.

Environmental Impacts. The Private Land Alternative would be located within San Bernardino County Land Use designation Rural Living. As stated above, electrical power generation is an allowed use in an area designated as Rural Living with a

Conditional Use Permit which would require a General Plan Amendment to apply the Energy Facilities Overlay (San Bernardino 2009).

Based on the site review, there are approximately 3,650 acres of agricultural land at the Private Land Alternative of which approximately 780 acres are considered Prime Farmland. The construction and/or operation of the proposed project would result in a removal of approximately 2,650 acres of actively-used agriculture land (2,000 acres in the Private Land Alternative southern section and 650 acres in the Private Land Alternative northern section). The construction and operation of the solar power plant would eliminate existing agricultural operations and foreseeable future agricultural use. This loss of agricultural lands is a potentially significant impact, and would require a condition of certification potentially requiring purchase of an equivalent number of acres of farmland.

Like the Calico Solar Project proposed site, a key land use plan affecting this project is the U.S. Bureau of Land Management's California Desert Conservation Area (CDCA) Plan of 1980, as amended. The Private Land Alternative, as stated above, is located within areas of the CDCA West Mojave Plan on land that has not been classified by the BLM. Unclassified lands consist of scattered and isolated parcels of public land in the CDCA which have not been placed within the multiple-use classes. Unclassified land is managed by the BLM on a case-by-case basis. As such, at this time it cannot be concluded whether the project is in conformance with the CDCA Plan.

The Private Land Alternative would be build on land that currently has approximately five houses and numerous agricultural facilities. It is not certain if the houses are currently occupied and some of the housing structures appeared abandoned. The Newberry Springs area has a total of 1,522 housing units (US Census, 2009). The five houses within the Private Land Alternative represent less than 1% of the housing units in the Newberry Springs area. If this area were purchased for the purpose of constructing a solar project, the residences would likely be demolished. The landowners cannot be compelled to sell, since BrightSource does not have eminent domain powers, and the current owners would be compensated based on the negotiated sale price of the property. Therefore, while the removal of the five homes by the project would result in a loss of residential dwelling units and associated agricultural facilities, this impact is not considered to be significant.

One group of residences is located immediately north of the Private Land Alternative southern section, at the intersection of Minneola Road and Valley Center Road. One additional sensitive receptor, a Christian camp, is located within 1,000 feet of the Private Land Alternative northern section, east of the intersection of Troy Road and Cherokee Street. Construction activities for the alternative would create temporary disturbance to these residential areas (i.e., heavy construction equipment on temporary and permanent access roads and moving building materials to and from construction staging areas). Conditions of certification to reduce noise and air quality impacts are presented in the Noise and Air Quality sections for the proposed Calico Solar Project site. However, these measures would not eliminate the disturbance to nearby residences. While this disturbance would be temporary at any one location, impacts would be significant if construction was not carefully managed and residents not kept informed.

Comparison to Proposed Project. Selecting the Private Land Alternative site would result in greater impacts to land use than would the Calico Solar Project site because approximately five residences would potentially require demolition. Additionally, approximately 3,650 acres of agricultural land would no longer be available as agriculture land and there would be construction and operational impacts to the nearby religious camp. Additional conditions of certification to offset loss of agricultural lands would be required.

Recreation and Wilderness

Environmental Setting

Private Land Alternative northern section. The Private Land Alternative northern section would be located immediately adjacent to the California Department of Fish and Game Cady Camp Wildlife Area. The Cady Camp Wildlife Area is approximately 1,870 acres of desert riparian habitat with opportunities for hiking and bird watching along with dove, quail, and rabbit hunting (DFG 2009). Camping is allowed at the Cady Camp headquarters and at the Harvard Road "dove" field. Cady Camp Wildlife Area hosts a variety of Game Bird Heritage Program Special Hunts such as a Junior Pheasant Hunt and a Family Pheasant Hunt in the 2007-2008 season (DFG 2009).

A number of man-made water ski lakes are located in the vicinity of the Private Land Alternative sites. The nearest lake is located southeast of the eastern border of the Private Land Alternative northern section adjacent to the Cady Camp Wildlife Area.

The BLM Manix ACEC is located approximately 2 miles east of the Private Land Alternative. The Manix ACEC was established in 1990 by the BLM to protect paleontological and cultural resources. The site also contains terminus of the Mojave Road, which is used by off-highway vehicles.

Private Land Alternative southern section. The Private Land Alternative southern section would be located immediately adjacent to industrial land, an airport, some BLM land and residential areas, and agriculture lands. No recreation or wilderness lands or opportunities are available within 1,000 feet of the site.

Environmental Impacts. The Private Land Alternative southern section would create no impacts to recreation and wilderness areas.

The Private Land Alternative northern section would be located adjacent to the CDFG Cady Camp Wildlife Area, and one to 3 miles north of ski lakes in the Newberry Springs area. Because of the flat topography and the close proximity of the Private Land Alternative northern section to the Cady Camp Wildlife Area, the solar power plant would be visible from the Wildlife Area.

Project construction activities would create a number of temporary conditions that may dissuade recreationists from visiting the Cady Camp Wildlife Area. Noise, dust and heavy equipment traffic generated during construction activities would negatively affect a visitor's enjoyment of the recreation area. The location of construction equipment may temporarily preclude access to recreation areas, especially in the vicinity of Harvard Road and in the Harvard Road "dove" field. Disturbances to recreational activities would

potentially cause a temporary reduction of access and visitation during construction activities.

Construction of the 4,000 acres of Stirling engine systems would change the character of the Cady Camp Wildlife Area. While the wildlife area is located in an area that is zoned Rural Living, few residences are located immediately adjacent to the wildlife area except on the eastern border. Presence of the Stirling engines would significantly contrast with the existing open space and agriculture areas north of the Cady Camp Wildlife Area. The facility would also result in a long-term visual impact to travelers and recreationists in this region. The noise and activity of the solar power plant may potentially scare hunting prey and preclude hunting at the Cady Camp Wildlife Area.

Comparison to Proposed Project. Both the proposed site and the Private Land Alternative northern section are located in areas with existing recreational use. The proposed site is adjacent to the Pisgah Crater lava Flow and south of the Cady Mountains Wilderness Study Area open to camping and some off-highway vehicle use. Additionally, the proposed project would preclude the use of some off-highway vehicle routes that traverse the proposed project area. Recreation and wilderness impacts would be similar at the Private Land Alternative than at the Calico Solar Project site because of the close proximity between the Private Land Alternative and the Cady Camp Wildlife Area and the recreational water ski lakes in the communities of Newberry Springs and Harvard. No natural or man-made feature would block the alternative site from view at the wildlife area. Use of the wildlife area as a hunting ground may no longer be possible should the Private Lands Alternative be chosen. Overall, recreation impacts at the two sites would be similar.

Noise and Vibration

Environmental Setting

Private Land Alternative northern section. Generally low levels of ambient noise exist along the southern portion of the Private Land Alternative northern section, as this portion of the site is primarily undeveloped land. Low noise levels under 50 dBA generally are expected to occur on these lands, which are used for agriculture and recreation with scattered rural residences. Noise levels would be elevated along the northern boundary of the project due to the presence of heavily traveled Interstate 15 and a railroad track. For the majority of the Interstate 15 freeway corridor, a 65 dBA contour extends approximately 100 to 150 feet in either direction from the centerline (FRA 2009).

Intermittent noise is expected to occur at the eastern side of the Private Land Alternative northern section where the alternative site is located near a small religious camp. Nearby sensitive receptors include the camp community adjacent to the Private Land Alternative northern section and the Cady Camp Headquarters which is also used for camping.

Private Land Alternative southern section. The Private Land Alternative southern section is adjacent to BNSF railroad tracks to the south, a conventional power plant and substation to the west, and the Barstow/Daggett airport to the southeast. These existing land uses increase the noise levels of the surrounding areas.

Nearby sensitive receptors include the residential communities north and east of the Private Land Alternative southern section. The nearest residential area would be about 500 feet from the alternative site boundary, immediately north of the site between the alternative and the Mojave River.

Environmental Impacts. As stated in the Noise section of this SA/DEIS, the construction of the Calico Solar Project plant would create noise, or unwanted sound. The character and loudness of this noise, the times of day or night at which it is produced, and the proximity of the facility to sensitive receptors combine to determine whether the facility would meet applicable noise control laws and ordinances and whether it would cause significant adverse environmental impacts.

The noise experienced at any specific receptor during operation of a solar facility on this site would depend on which facility components were closest to the receptor. The Stirling engines would not create operational noise, but the power block would create more noticeable noise.

If built in accordance to conditions of certification similar to those proposed for the Calico Solar Project site, adverse noise impacts to sensitive receptors from construction and operation would be reduced to less than significant levels.

Comparison to Proposed Project. Given the proximity of the Private Land Alternative sites to freeways, an airport, and a railroad the baseline noise levels are elevated at these locations than at the proposed Calico Solar Project site. However, the Private Land Alternative northern section would be in a location adjacent to sensitive receptors, so impacts would be more severe at the proposed Calico Solar Project site.

Public Health and Safety

Environmental Setting

Private Land Alternative northern section. The Private Land Alternative northern section is located in an isolated desert area. The nearest small community, a religious camp, is located approximately 500 feet southeast of the site.

Private Land Alternative southern section. The Private Land Alternative southern site is located in an area primarily dedicated to agricultural, solar power production, and fossil fueled power plants. The nearest residences are immediately north of the site along Valley Center Road.

Environmental Impacts. While the meteorological conditions and topography at the site are not exactly the same as at the applicant's proposed site, they are similar enough that the results of air dispersion modeling and a human health risk assessment for the Private Land Alternative would be similar to that found for the proposed site. The cancer risk and hazard indices are much below the level of significance at the point of maximum impact, so the project would be unlikely to pose a significant risk to public health at this location.

Comparison to Proposed Project. There is no significant difference between this location and the proposed site for public health & safety.

Socioeconomics and Environmental Justice

Environmental Setting. Like the proposed Calico Solar Project site, the Private Land Alternative is located in San Bernardino County. The demographic characteristics of San Bernardino County are described in the **SOCIOECONOMICS AND ENVIRONMENTAL JUSTICE** discipline of the SA/DEIS.

Environmental Impacts. Because of the limited population in Daggett and Newberry Springs, construction workers would most likely be from larger nearby cities such as Victorville and Barstow. The construction workers would most likely have to commute 20 to 50 miles or more daily to reach the construction sites due to the limited housing availability in the Daggett and Newberry Springs region. There are no hotels in Daggett or Newberry Springs, although RV camp sites are available. An additional option would be to erect temporary housing in the immediate area of the Private Land Alternative; however, this would increase the construction impacts and require provision of additional services such as electricity, water, and food. Because it is unlikely that the construction workers would relocate to the Daggett or Newberry Springs region, the Private Land Alternative would not cause a significant adverse socioeconomic impact on the area's housing, schools, police, emergency services, hospitals, and utilities.

There would be no adverse socioeconomic impacts since most of the construction and operation workforce is within the regional labor market area, and construction activities are short-term. Benefits from the Calico Solar Project, should it be built at the Private Land Alternative, are likely to be similar to the benefits from project at the proposed site. Benefits include increases in sales taxes, employment, and income for San Bernardino County.

Comparison to Proposed Project. The socioeconomic impacts of the Calico Solar Project at the Private Land Alternative sites would be similar to building and operating the project at the proposed site. Workers would have a longer commute to reach the proposed site than to reach the alternative site. Air quality impacts from commute traffic are addressed in the Air Quality Section above.

Soil and Water Resources

Environmental Setting. Soils in the San Bernardino County Desert Region are primarily sandy gravel with low runoff coefficients and fast percolation (San Bernardino County 2006). The desert habitat of San Bernardino County includes soils that are predominantly sandy gravel and include major dune formations, desert pavement, and dry alkaline lake beds (San Bernardino County 2007).

The entire region is crossed by alluvial wash deposits. Desert soils are susceptible to erosion where disturbed due to the limited vegetation and low moisture content, as well as common high winds and infrequent high-intensity rainfall events that may occur (San Bernardino County 2006).

The Private Land Alternative lies within the Lower Mojave River Valley Groundwater Basin (DWR 2004b). The Lower Mojave River Valley Groundwater Basin underlies an elongate east-west valley with the Mojave River flowing occasionally through the valley from the west across the Waterman fault and the existing valley to the east through

Afton Canyon. Precipitation is between 4 to 6 inches with the average for the basin near 4 inches. Water-bearing deposits in this basin are predominantly unconfined (DWR 2004b). Wells yield range from 100 to 4,000 gpm and the average yield is about 480 gpm. The basin is bounded by the Camp Rock-Harper Lake, Calico-Newberry and Pisgah fault zones which form barriers or partial barriers to groundwater flow. Historically springs were located on the west side of many of these faults but most are no longer flowing because of a decline in the water table (DWR 2004b). In the northeastern portion of the basin relatively shallow clay layers result in shallow water levels near Camp Cady.

The published total storage capacity of the Lower Mojave River Valley Groundwater Basin varies. DWR calculated the total storage capacity for the Troy and Daggett storage units as 7,950,000 acre feet (DWR 2004b). The Mojave Water Agency calculated a total storage capacity of approximately 9,010,000 acre feet for the Lower Mojave River Valley Groundwater Basin (DWR 2004b). The site is located in a FEMA Flood Zone D, defined as areas with possible but undetermined flood hazards, no flood hazard analysis has been conducted (FEMA 2009).

An existing lined evaporation pond is located immediately west of the Private Land Alternative southern section and is used by the SEGS I and II (now owned by Cogentrix Energy, LLC) and Coolwater Generation Station.

Environmental Impacts

Soil Erosion Potential by Wind and Water. As stated in the SOILS AND WATER discipline of this SA/DEIS, construction activities can lead to adverse impacts to soil resources including increased soil erosion, soil compaction, loss of soil productivity, and disturbance of soils crucial for supporting vegetation and water-dependent habitats. Activities that expose and disturb the soil leave soil particles vulnerable to detachment by wind and water. Soil erosion results in the loss of topsoil and increased sediment loading to nearby receiving waters. Access to the Private Land Alternative would be via the Harvard Road exit off I-15 and via the Hidden Springs Road exit off I-40. Additional access would not be required to reach the site. While the volume of earth movement is unknown at this time, the topography and slopes of the Private Land Alternative and the Calico Solar Project site are similar. Therefore, it is expected that the footprint would be similar at both the Private Land Alternative and Calico Solar Project site, and similar erosion and sedimentation control methods would be used at both sites. However, because approximately 4,000 acres of the Private Land Alternative has been used for agricultural purposes, grading requirements would likely be reduced at the Private Land Alternative. Because of the high erosion potential of the desert soil, impacts to the soils at the Private Land Alternative would likely be significant and require mitigation similar to the mitigation required at the Calico Solar Project site. A Storm Water Pollution Prevention Plan (SWPPP) and a Drainage Erosion and Sediment Control Plan (DESCP) would be required. While grading plans, a SWPPP, and a DESCP would potentially reduce impacts to a less than significant level, near final grading plans, the SWPPP, and the DESCP would need to be prepared and reviewed to be certain this would be feasible.

Storm Water. As stated in the **SOIL AND WATER** discipline, potentially significant water quality impacts could occur during construction, excavation, and grading activities

if contaminated or hazardous soil or other materials used during construction were to drain off site. The Private Land Alternative is in primarily undeveloped area and farmland. Brush would be cleared prior to grading. The storm water runoff percolates either into the soil or into flows overland off site. Impacts from storm water runoff would likely be similar to those at the Calico Solar Project site because of the high volume of earth displacement and the long duration for construction. Similar conditions of certification would be required.

Project Water Supply. It is unlikely that groundwater would be encountered during grading activities as the recorded depth to groundwater in the Lower Mojave River Valley Groundwater Basin is between 50 and 800 feet. However, as stated above relatively shallow clay layers result in shallow water levels near the Private Land Alternative northern section. The volume of groundwater required for construction would be similar to that required for constructing the projects at the Calico Solar Project location; however, there is a general trend in this basin for declining groundwater levels. While it is unknown at this time if there is sufficient groundwater available in the Lower Mojave River Valley Groundwater Basin to meet the construction and operation requirements of the Private Land Alternative, staff expects that water use associated with current agriculture practices would be higher than the annual volume of water required of the project. Because the Private Land Alternative site includes 4,000 acres of farmland, the existing water use for agriculture is expected be greater than the average project construction and operational water demand.

Wastewater. Groundwater would be needed during construction of the SunCatchers at the Private Land Alternative. Once used, this water would be reused to the extent possible and then discharged as wastewater. Improper handling or containment of construction wastewater could cause a broader dispersion of contaminants to soil or groundwater. The discharge of any nonhazardous wastewater during construction would be required to be in compliance with regulations for discharge. Water that could not be reused would be transported to an appropriate treatment facility. With implementation of required regulations, impacts would likely be less than significant.

Comparison to Proposed Project – Soil and Water Resources

Due to the large footprint and extensive grading required for the solar facility at both the Calico Solar Project and Private Land Alternative, similar erosion and sedimentation control methods would be required. Impacts to soil and water erosion would be similar at the two sites, although approximately 4,000 acres of the Private Land Alternative have been previously graded for agricultural use and may reduce the amount of grading required for the project. Based on the current water used for agriculture at the Private Land Alternative, sufficient water availability is expected at the Private Land Alternative.

Traffic & Transportation

Environmental Setting

Private Land Alternative northern section. The Private Land Alternative northern section would be located adjacent to Interstate 15. Access to this site would be via Interstate 15 to the Harvard Road exit in Harvard, then approximately 1 mile south on Harvard Road. The Private Land Alternative northern section entrance would most likely

be from Harvard Road. A Union Pacific railroad track is located adjacent to Interstate 15.

Workers employed to construct the project at this alternative site would most likely commute from Barstow (20 miles) or Victorville (60 miles). Given the freeway access, there would not likely be added traffic on the Interstate 15 east of the sites (towards Las Vegas).

Private Land Alternative southern section. The Private Land Alternative southern section would be located approximately one mile north of I-40. Access to the site would be via I-40 from the Hidden Springs Road exit. The site is approximately 1 mile south of the Union Pacific terminal at Yermo and 1 mile north of the BNSF track 7200. The Private Land Alternative southern section is located approximately 1,000 feet from the Barstow/Daggett airport. The Barstow/Daggett airport has two runways and receives approximately 36,500 annual operations or approximately 100 flights per day.

Environmental Impacts. Before construction could occur for the Private Land Alternative sites, a construction traffic control and transportation demand implementation program would need to be developed in coordination with Caltrans. This analysis may result in the need to limit construction-period truck and commute traffic to off-peak periods to avoid or reduce traffic and transportation impacts. These impacts would likely be similar to those of the proposed project because construction at the Private Land Alternative would also require travel on I-40. Use of the Private Land Alternative would also require travel on I-15 which operates at a congested level on Friday afternoons. As with the proposed Calico Solar Project site, construction equipment could travel to the Private Land Alternative via railroad.

The project would potentially impact the Union Pacific right-of-way because it would be located immediately south and north of an active railroad right of way. Impacts to rail operations would be less than significant through proper coordination with local agencies.

The Private Land Alternative southern section would be less than 1 mile from the Barstow/Daggett airport. This may require additional marking and lighting along the Stirling engines in order to ensure safety of aircraft.

Comparison to Proposed Project. Impacts to traffic and transportation at the Private Land Alternative would be similar to those at the proposed Calico Solar Project site; including the use of Interstate 40 east of Barstow and potential use of the BNSF to transport materials. The Private Land Alternative site would require the use of Interstate 15 east of Barstow; however, this would be unlikely to cause a significant impact because of its location closer to sources of workers in the Victor Valley and Barstow.

Transmission Line Safety and Nuisance

Environmental Setting. The Private Land Alternative would connect with the SCE transmission system by two possible options. The first would be through an interconnection with the existing SCE 115 kV transmission line that crosses the sites; this would potentially require a transmission line upgrade to 230 kV. The second option would be to construct a 230 kV transmission line for approximately 10 miles southwest

to the existing SCE Coolwater Substation in Daggett. The new transmission line would follow the existing 115 kV corridor. The Private Land Alternative is in uninhabited open space, agriculture land, and some rural residences crossed by a BLM utility corridor. BLM utility corridors are typically between 2 and 5 miles wide to provide flexibility in selecting alternative routes for rights-of-way (BLM 1999).

Environmental Impacts. Similar to the proposed project, this alternative would not be likely to cause transmission line safety hazards or nuisances. As stated in the Transmission Line Safety and Nuisance section, the potential for nuisance shocks would be minimized through grounding and other field-reducing measures that would be implemented in keeping with current standard industry practices, and the potential for hazardous shocks would be minimized through compliance with the height and clearance requirements of CPUC's General Order 95. Compliance with Title 14, California Code of Regulations, section 1250, would minimize fire hazards, while the use of low-corona line design, together with appropriate corona-minimizing construction practices, would minimize the potential for corona noise and its related interference with radio-frequency communication in the area around the route. As with the proposed Calico Solar Project transmission lines, the public health significance of any related field exposures cannot be characterized with certainty. The only conclusion to be reached with certainty is that the proposed lines' design and operational plan would be adequate to ensure that the generated electric and magnetic fields are managed to an extent the CPUC considers appropriate in light of the available health effects information.

Comparison to Proposed Project. The transmission line safety and nuisance impacts at the Private Land Alternative sites would be similar to building and operating the project at the proposed Calico Solar Project site. The Private Land Alternative would potentially require a longer transmission line interconnection with the SCE transmission system should a new transmission line be built. The Private Land Alternative would not require an upgrade to the Lugo-Pisgah No. 2 220 kV transmission line.

Visual Resources

Environmental Setting. The alternative site parallels Interstate 15 and Interstate 40, and a 115kV transmission line crosses the alternative sites from southwest to northeast.

Private Land Alternative northern section. Few buildings are located in the area of the Private Land Alternative northern section; they include scattered rural residences and the Cady Camp Headquarters. The transmission line and the freeway introduce a more developed and industrial feature to the otherwise rural setting.

Nearby views from the Private Land Alternative northern section to the south, west and east are of undisturbed desert landscape crossed by a few unpaved roads, some agriculture lands, and some rural residential areas. A berm crosses the alternative along the northern boundary, along which are located railroad tracks, approximately one mile south of I-15. Further views become more residential once the community of Newberry Springs is in view. Elevation rises to the east of the site, eventually becoming the foothills of the Cady Mountains. More rural communities are located north of Interstate 15 within viewing distance of the site in addition to a number of other major transmission lines paralleling the freeway.

Private Land Alternative southern section. The Private Land Alternative southern section parallels Interstate 40 and the same 115kV transmission line crosses the alternative sites from southwest to northeast. The site is located adjacent to SEGS I and II, now owned and operated by Cogentrix Energy, LLC. The site is also adjacent to the existing Coolwater Generation Station, a natural gas fired station comprised of 4 units. Units 1 and 2 are conventional steam turbine/boiler units with a total capacity of 146 megawatts and are of 1961 and 1964 vintages, respectively. Constructed in 1978, both Units 3 and 4 are combined cycle gas turbine units with a total capacity of 462 megawatts. The Barstow/Daggett airport is located immediately southeast of the site.

Nearby views from the Private Land Alternative southern section are of agriculture landscape crossed by a few unpaved roads and some rural residential areas. Views to the south also include the Barstow/Daggett airport. Views to the west are industrial in nature, including solar facilities, fossil fuel facilities, railroad tracks, and a lined evaporation pond. Further views become more residential once the community of Daggett and Newberry Springs come into view. Elevation rises to the east of the site, eventually becoming the foothills of the Cady Mountains.

Environmental Impacts. As stated in the VISUAL RESOURCES section, the Energy Commission staff, in coordination with BLM, applied the BLM Visual Resource Management (VRM) system of visual assessment to the proposed Calico Solar Project site. The existing visual setting baseline under the VRM methodology is characterized in terms of Visual Resource (VR) Classes. Under the VRM system, areas of the project viewshed are delineated and mapped based on broadly uniform characteristics of visual quality, viewers' sensitivity, and distance from project to viewers. These delineated areas are then assigned a VR Class (from I through IV). VR Classes are analogous to Overall Sensitivity ratings under the Energy Commission method and are used to determine an area's visual objective, that is, the level of project-caused contrast that is acceptable, above which contrast could constitute a potentially significant adverse impact. The BLM land areas considered for the Private Land Alternative have not been assigned a VR Class so a formal impact determination under BLM's system cannot be made.

For the non-BLM land (the bulk of the Private Land Alternative), visual impact analysis would be based on a comparison of the area's visual sensitivity with the industrial features added by the solar project at this location. With the addition of the project in the Private Land Alternative northern section, views of the desert and rural communities would change from a relatively undisturbed desert landscape to a substantially more industrial, highly altered one, dominated by roughly 6 square miles of SunCatchers, graded areas, and retention ponds, as well as light rays reflected off ambient atmospheric dust and the bright glow of the receiving portions of the solar collectors.

The site would be prominently visible from Interstate 15, for both westbound and eastbound traffic. Travelers would see the site from a distance although the berm that is located along the northern boundary of the project would potentially block some of the SunCatchers from view. Additionally, because of the shape of the site (see Alternatives – Figure 3A, Interstate 15 would run the entire length of the solar power plant making the visible components more visually intrusive to westbound and eastbound traffic.

For the Private Land Alternative southern section, views of agriculture lands would change to a more industrial, highly altered one as well. However, because the views immediately west of the Private Land Alternative southern section are industrial in nature and views south of the site include the Barstow-Daggett airport, this change would be less prominent and viewers would be less sensitive to the change. The site would be prominently visible from Interstate 40, for both westbound and eastbound traffic. As with the northern section, because of the shape of the site (see Alternatives – Figure 3B), Interstate 40 would run the entire length of the solar power plant making the visible components more intrusive to westbound and eastbound traffic.

The linear facilities associated with the Private Land Alternative include a potential 230-kV transmission line approximately 10 miles long. The transmission line would follow the existing utility corridor and would roughly parallel an existing 115 kV transmission line for 10 miles until reaching the SCE Coolwater Substation and would be prominently visible from Interstate 15. The Private Land Alternative interconnection would introduce additional industrial character to the Interstate 15 corridor.

Comparison to Proposed Project. The Private Land site is preferred over the proposed Calico Solar Project site. While the SunCatchers at the Private Land Alternative site would be visible to more riders along Interstate 15 than along Interstate 40, it would be located in a more urban setting near existing communities and some of the project components would be potentially blocked by an existing berm. The proposed Calico Solar Project site would be visible to recreation areas including wilderness study areas. While the Private Land site would be prominently visible to the Cady Camp Wildlife Area, views from this camp to the south and east are already relatively built up due to the communities of Harvard and Newberry Springs which surround the site. As a result, a large solar project in the Calico Solar Project area would create a more dramatic change to the visual environment than would occur at the Private Land site.

The Private Land Alternative transmission line would create a visual impact similar to that of the Calico Solar Project transmission interconnection. The interconnection transmission line at the Private Land Alternative would be longer than the transmission interconnection, but would be located adjacent to an existing line in an existing corridor.

Waste Management

Environmental Setting. As discussed in the **WASTE MANAGEMENT** section of this SA/DEIS, hazardous and nonhazardous solid and liquid wastes, including wastewater, would be generated at the Calico Solar Project site during construction and operation of the solar power plant. Waste would be recycled where practical and nonrecyclable waste would be deposited in a Class III landfill. The Private Land Alternative would use the same waste recycling/disposal facilities as the Calico Solar Project site.

The hazardous waste generated during project construction could include scrap wood, steel, glass, plastic or paper, solvents, used oils, paints, oily rags, cleaners and adhesives, waste oil, spent batteries, concrete particles, and empty hazardous waste material containers (SES 2008a). The two Class I landfills that accept hazardous wastes in California are the Clean Harbor Landfill (Buttonwillow) in Kern County and the Chemical Waste Management Landfill (Kettleman Hills) in Kings County (SES 2008a).

The Kettleman Hills facility also accepts Class II and Class III wastes. In total, there is in excess of 11 million cubic yards of remaining hazardous waste disposal capacity at these landfills, with approximately 30 years of remaining operating lifetimes (SES 2008a).

Environmental Impacts. Construction at the Private Land Alternative site would require excavation of fill material that underlies the site similar to that of the proposed project. Both nonhazardous and hazardous wastes would be created by the construction of the project at the Private Land Alternative in similar quantities as at the proposed Calico Solar Project site and would be disposed of at appropriate facilities. As with the proposed Calico Solar Project site, the applicant would be required to obtain a unique hazardous waste generator identification number for the site prior to starting construction and would be required to comply with similar conditions of certification. The project would produce minimal maintenance and plant wastes.

All nonhazardous wastes would be recycled to the extent possible, and nonrecyclable wastes would be regularly transported off site to a local solid waste disposal facility. Generation plant wastes include: oily rags, broken and rusted metal and machine parts, defective or broken electrical materials, empty containers, and other miscellaneous solid wastes, including the typical refuse generated by workers. As with the proposed project, all construction and operation activities would need to be conducted in compliance with regulations pertaining to the appropriate management of wastes. The total amount of nonhazardous waste generated from the project is estimated to be 40 cubic yards per week of solid waste from construction, and approximately 10 cubic yards per week from operation. The disposal of the solid wastes generated by the Calico Solar Project facility can occur without significantly impacting the capacity or remaining life of any of these disposal facilities.

Like nonhazardous wastes, hazardous wastes would be recycled to the extent possible. The 1 cubic yard per week of hazardous waste from the Calico Solar Project requiring off-site disposal would be far less than the threshold of significance and would therefore not significantly impact the capacity or remaining life of the Class I waste facilities. Similar to the proposed project, the project would need to implement a comprehensive program to manage hazardous wastes and obtain a hazardous waste generator identification number (required by law for any generator of hazardous wastes).

Comparison to Proposed Project. The environmental impacts of waste disposal at the Private Land Alternative site would be similar to those at the proposed Calico Solar Project site.

Worker Safety and Fire Protection

Environmental Setting. The Private Land Alternative would be located within an area that is open space and agriculture lands. The area is currently served by the San Bernardino County Fire Department. See the **WORKER SAFETY AND FIRE PROTECTION** section for more information regarding the San Bernardino County Fire Department. The fire risks of this alternative would be similar to those of the proposed Calico Solar Project site as both have similar habitat and desert conditions and both sites are adjacent to a heavily used transportation corridor.

Environmental Impacts. Similar to the proposed Calico Solar Project, it would be appropriate for a solar plant at Private Land Alternative to provide a Project Demolition and Construction Injury and Illness Prevention Program and a Project Operations Safety and Health Program in order to ensure adequate levels of industrial safety. The applicant would also be required to provide safety and health programs for project construction, operation, and maintenance, similar to the requirements for the proposed Calico Solar Project site. Also similar to the proposed project, the San Bernardino County fire department would be contacted to assure that the level of staffing, equipment, and response time for fire services and emergency medical services are adequate.

Comparison to Proposed Project. The environmental impact of worker safety and fire protection at the Private Land Alternative site would be similar to that at the proposed Calico Solar Project site.

Engineering Assessment for Private Land Alternative

There would be no difference in the assessment of facility design, power plant efficiency, and power plant reliability, so these areas are not addressed here.

Geology, Paleontology and Minerals

Environmental Setting. The Private Land Alternative is located in an area mapped as Pleistocene nonmarine, dune sand, and alluvium along with limited undivided Miocene nonmarine areas (USGS 2008). Portions of the Private Land Alternative southern section are known to contain fossil resources (San Bernardino County 2007). No known active mineral resources are located at the Private Land Alternative.

The Manix fault, a left-lateral, strike slip located on the southeast side of and subparallel to Interstate 15 in the community of Manix between Barstow and Baker, crosses the site (USGS 2008, FTA 2009). The Manix fault is active; in April 1947 a M6.5 earthquake occurred on the Manix fault (FTA 2009). The length of the surface rupture was approximately 3 miles and the maximum slip was approximately 5 centimeters.

The Bedrock Peak Ground Acceleration (10% in 50 years) at the Private Land Alternative is 0.27g (CGS 2009). This includes faults within 100 miles of the solar plant site and estimates of potential seismic ground motion. An active fault runs through the Private Land Alternative site which has experienced a M6.5 earthquake and the fault is considered capable of producing a M7.0 earthquake (FTA 2009).

Environmental Impacts. Seismic ground shaking is probable at the alternative site because the Manix fault crosses the site. The severity and frequency of ground shaking associated with earthquake activity at the Private Land Alternative is slightly higher than at the proposed Calico Solar Project site. As such, more stringent design criteria may be required for the Private Land Alternative in accordance with a design-level geotechnical report and California Building Code (2007) standards. Adequate design parameters for the facility would need to be determined through a site-specific evaluation by a Certified Engineering Geologist or Geotechnical Engineer. Impacts due to seismic hazards and soil conditions would be addressed by compliance with the requirements and design standards of the California Building Code. The potential for liquefaction exists in San

Bernardino County in areas where relatively loose, sandy soils exist with high groundwater level during long duration, high seismic ground shaking. While few areas within the desert region of the county have potential for liquefaction, there is potential for liquefaction along the Mojave River and along the Private Land Alternative (San Bernardino 2009).

The paleontological sensitivity and potential to encounter significant paleontological resources in Quaternary alluvium at the alternative site and the Calico Solar Project site is similar. As stated in the **GEOLOGY, PALEONTOLOGY & MINERALS** discipline, construction of the proposed project will include grading, foundation excavation, utility trenching, and possibly drilled shafts. There exists the probability of encountering paleontological resources. As with the Calico Solar Project site, the proposed conditions of certification are designed to mitigate any paleontological resource impacts to a less-than-significant level.

Comparison to Proposed Project. With the exception of stronger ground shaking and potential for liquefaction, the Private Land Alternative site is subject to geologic hazards of similar magnitude as the Calico Solar Project site. Strong ground shaking could be effectively mitigated through facility design. The potential to encounter geologic resources and significant paleontological resources at the alternative sites is similar to the Calico Solar Project site. The conditions of certification provided in the GEOLOGY, PALEONTOLOGY AND MINERALS section would be applicable to the Private Land Alternative.

Transmission System Engineering

Locating a solar facility at the Private Land Alternative would require re-evaluating the capacity of the SCE transmission lines that would be used for interconnection. This alternative may cause adverse effects to the SCE transmission system and require system upgrades at the Coolwater Substation. However, the Private Land Alternative would not require the 65-mile upgrade to the Lugo-Pisgah No. 2 220 kV transmission line that would be required by the Calico Solar Project.

Summary of Impacts. The Private Land Alternative would have impacts similar to the proposed Calico Solar Project site at for air quality, hazardous materials management, recreation, public health, socioeconomics, transmission line safety and nuisance, waste management, worker safety and fire protection, facility design, power plant efficiency, geology and paleontology, and power plant reliability.

The Private Land Alternative would be preferred to the proposed Calico Solar Project site for biological resources, cultural resources, visual resources, and potentially transmission system engineering. The Private Land Alternative would be less preferred than the proposed Calico Solar Project site for land use (including agriculture) and noise.

It is believed that impacts to soils and water at the Private Land Alternative would be similar to those at the proposed Calico Solar Project site; it is assumed that there is groundwater available at the Private Land Alternative site because of the existing irrigated agriculture that would be replaced by the solar project.

B.2.8 ALTERNATIVES CONSIDERED BUT NOT EVALUATED IN FURTHER DETAIL

This section considers potential alternatives to the proposed Calico Solar Project that were evaluated, and determined to not be feasible for meeting key project objectives, they are not yet commercially available, or they would not result in lesser impacts than the proposed action. Because these alternatives would not avoid or substantially reduce the adverse impacts of the proposed Calico Solar Project or because they do not meet project objectives, the purpose and need for the project, or are otherwise not reasonable alternatives, they are not analyzed in further detail in this SA/DEIS.

B.2.8.1 PUBLIC LAND SITE ALTERNATIVES

The following sites located largely on public land managed by the BLM were identified by the Applicant as alternatives for analysis in its Application for Certification. They were evaluated here and, based on the findings of those analyses, were not carried forward for detailed evaluation in this SA/DEIS:

- Camp Rock Road (Site AS1)
- Upper Johnson Valley (Site AS2)
- West of Twentynine Palms (Site AS3)
- I-40 South (Site AS4)
- Broadwell Lake (Site AS5)
- SES Solar Three

Each site is discussed in the following paragraphs.

Camp Rock Road AS1

Camp Rock Road (Site AS1) was identified by the Applicant in the AFC as a potential alternative site for the proposed project. Camp Rock Road is located on nine sections, southwest of T6NR2E north of Camp Rock Road and bisected by an existing transmission line corridor. Two of the sections in the alternative site were acquired by the National Park Service Land & Water Conservation Fund (LWCF) which provides matching grants to States and local governments for the acquisition and development of public outdoor recreation areas and facilities (NPS 2009). The LWCF Act provides legal protection for areas or facilities for which LWCF assistance was obtained and ensures that the Federal investments in LWCF are maintained in public outdoor recreation use unless the National Park Service approves substitution property of reasonably equivalent usefulness and location and of at least fair market value [36 CFR §59.3]. The LAND USE discipline of this SA/DEIS discusses the BLM policy regarding LWCF acquired lands in more detail.

The Camp Rock Road site is located adjacent to and partially on the Johnson Valley Off Highway Vehicle (OHV) Area. The OHV area is a 154,700-acre off-highway vehicle area. All forms of motorized vehicle use are allowed within the boundaries of the area. Staging and camping areas include Anderson Dry Lake, Soggy Dry Lake, Cougar

Buttes, and the Rockpile. Competitive events are often held in Johnson Valley. As an example, over 25 OHV events were scheduled in Johnson Valley in 2009 (BLM 2009).

Slopes at the site range from 3 to 6%. Existing access to the site is from a county-maintained road although access would require an additional 3-mile access road to Harrod Road (SES Data Response Set 2 Pt 1). Additionally, there is no railroad within 10 miles. The entire site is classified as Category I Desert Tortoise habitat and is within the Ord-Rodman DWMA (SES Data Response Set 2 Pt 1).

Camp Rock Road was not pursued by the applicant as a possible site for the proposed project because of the lack of railroad access and lack of major highway access and because the site is located on designated critical habitat for Desert Tortoise (SES 2008a). Camp Rock Road is located southwest of the proposed Calico Solar Project site; see **Alternatives Figure 4**.

Environmental Assessment. As with the proposed Calico Solar Project site, Camp Rock Road would require use of a vast amount of land and would result in the permanent loss of approximately 5,750 acres of desert habitat, including Category I desert tortoise habitat, and would likely result in impacts to biological and cultural resources. Additionally, because the site would require a 3-mile access road to reach the site, the alternative would like result in a greater amount of earth movement than the proposed project which is located adjacent to an existing access road.

Impacts to land use and recreation at Camp Rock Road would potentially be significant as it is adjacent and partially located on the Johnson Valley Off Highway Vehicle (OHV) Area and on lands acquired with LWCF funding. Use of the Camp Rock Road Alternative would potentially conflict with the CDCA Recreation Element goals and with the use of lands acquired with LWCF funds and would require appropriate conditions of certification or mitigation such as those required for the proposed project in the **LAND USE** discipline.

Both the proposed Calico Solar Project site and Camp Rock Road would have a large footprint and require extensive grading, potentially resulting in erosion and runoff. Camp Rock Road is within one mile of Lucerne Valley and would likely be visible from this area. Given the size of the power plants and the approximately 40-ft tall SunCatchers, visual impacts would be considerable and similar to those at the proposed Calico Solar Project site.

Rationale for Elimination

Camp Rock Road would likely cause biological and cultural resources impacts due to the extensive grading required for the 850 MW solar power plant. Additionally, because of Camp Rock Road is in Category I desert tortoise habitat, compared with the proposed site which is Category II desert tortoise habitat, impacts to desert tortoise would be expected to more severe than at the proposed Calico Solar Project site. Because Camp Rock Road would be partially located on an OHV area and on lands acquired with LWCF funds, the project would conflict with the use of this land. Under CEQA, the alternative site was eliminated because it would not substantially lessen the significant effects of the proposed Calico Solar Project, and because a portion of the site is not a viable alternative because of conflicts with OHV areas.

The Camp Rock Road alternative site location was not found to be a reasonable alternative for the proposed project because of the land classification of the alternative site. The alternative site is located within a recreational use area which was established pursuant to BLM's multiple use and sustained yield management plan, the CDCA Plan of 1980, as amended over time, in conformance with FLPMA section 601 [43 U.S.C. 1781 (b)]. Without an additional land use plan amendment, which BLM could initiate, solar energy facilities within a designated Off-Highway Vehicle open area are precluded. While the BLM could initiate a land use plan amendment to accommodate the Camp Rock Road alternative site location, the alternative site does not avoid or minimize impacts to recreational interests, desert tortoise habitat, cultural resources, or approved CDCA plan land use.

Upper Johnson Valley AS2

Upper Johnson Valley (Site AS2) was identified by the Applicant in the AFC as a potential alternative site for the proposed Calico project. The site would be located on nine sections, three of which are owned by SCE. The site is located on Category III desert tortoise habitat. The site is located east of Lucerne Valley and north of Bessemer Mine Road. Slopes range from 3 to 5%. Access to the site would be on a county maintained road although it would require an additional 9.5-mile access road to State Hwy 247 (SES Data Response Set 2 Pt 1). Additionally, there is no railroad within 10 miles of the alternative site.

The site would be located on six sections of land that are part of the Upper Johnson Valley OHV Area and would be entirely surrounded by the OHV area. It would be located 8 miles east of Marine Corps Air Ground Combat Center Twentynine Palms (MCAGCC Twentynine Palms).

The site was not pursued by the applicant as a possible site for the proposed project because of the lack of railroad access, lack of major highway access, and because it is located on BLM OHV use area. Upper Johnson Valley site is located southwest of the proposed site; see **Alternatives Figure 4**.

Rationale for Elimination

The Upper Johnson Valley Alternative site location was not found to be a reasonable alternative for the proposed project because of the land classification of the alternative site. The alternative site is located within a designated recreational use area which was established pursuant to BLM's multiple use and sustained yield management plan, the CDCA Plan of 1980, as amended over time, in conformance with FLPMA section 601 (43 U.S.C. 1781 (b)). Without an additional land use plan amendment, which BLM could initiate, solar energy facilities within a designated Off-Highway Vehicle open area are precluded. While the BLM could initiate a land use plan amendment to accommodate the Camp Rock Road alternative site location, the alternative site does not avoid or minimize impacts.

Additionally, the purpose and need statement for the proposed action was developed by BLM consistent with its statutory and regulatory responsibilities. Thus, the portion of the alternative that is not within BLM jurisdiction would not be considered reasonable.

West of Twentynine Palms Military Base (AS3)

West of Twentynine Palms Military Base (Site AS3) was identified by the Applicant in the AFC as a potential alternative site for the proposed project. This site is located on eight sections of land that are part of the Upper Johnson Valley OHV Area and would be entirely surrounded by the OHV area. Additionally, the alternative is immediately west of MCAGCC Twentynine Palms and two of the sections are LWCF acquisition lands. MCAGCC Twentynine Palms is currently considering a Training Land/Airspace Acquisition Study. The DEIS for this study is expected to be released in October 2010. The West of Twentynine Palms Military Base Alternative site would be located within the West Study Area.

Access to the site would require an 11.5-mile access road to I-40 (SES Data Response Set 2 Pt 1). Additionally, there is no railroad within 10 miles of the alternative site. The alternative site was not located in any identified critical habitat land.

The alternative was not pursued as an alternative to the proposed site by the applicant because of land use conflicts, lack of railroad and major highway access, and distance from existing transmission corridors. West of Twentynine Palms Military Base Alternative is located due west of MCAGCC Twentynine Palms and south of the proposed site as shown on **Alternatives Figure 4**.

West of Twentynine Palms Military Base is located in the CDCA Planning area and includes use of lands acquired with LWCF funds.

Rationale for Elimination

The West of Twentynine Palms Military Base Alternative was not found to be a reasonable alternative for the proposed project because the land classification of the alternative. The alternative site is located within a designated recreational use area which was established pursuant to BLM's multiple use and sustained yield management plan, the CDCA Plan of 1980, as amended over time, in conformance with FLPMA section 601 (43 U.S.C. 1781 (b)). Without an additional land use plan amendment, which BLM could initiate, solar energy facilities within a designated Off-Highway Vehicle open area are precluded. While the BLM could initiate a land use plan amendment to accommodate the Camp Rock Road alternative site location, the alternative site does not avoid or minimize impacts.

I-40 South (AS4)

The I-40 South Alternative site was suggested by the applicant. The site is located on twelve sections of land both federal and private. The site is traversed by the Lugo-Pisgah No. 2 transmission line and is located approximately 2 miles south of I-40. Access to the site would require a .5-mile access road to I-40 (SES Data Response Set 2 Pt 1). Slopes at the site range from 3 to 5%. Three sections of the alternative site (T7N R5E Sections 4, 5, and 6) are located within the Ord-Rodman unit of desert tortoise critical habitat which would limit their use for energy development. CNDDB data indicate the purple-nerve cymopterus (CNPS List 2.2) is present on the site (SES Data Response Set 2 Pt 1).

Three existing mining claims, the National Mine, Silver Bell Mine, and Silver Cliffs Mine, are located within one mile of the alternative site. Access roads to the existing mines cross the alternative site. MCAGCC Twentynine Palms would be located immediately southwest of the alternative site. Rodman Mountains Wilderness would be located one mile west of the alternative site. Additionally the project would be located on approximately 3 miles of the Pisgah Crater Lava Flow. The Pisgah Crater Lava Flow includes what may be the youngest pahoehoe basalts found in California and are open to visitors on BLM managed land.

Environmental Assessment. As with the proposed Calico Solar Project site, the I-40 South Alternative would require use of a vast amount of land and would result in the permanent loss of approximately 7,600 acres of desert habitat. The project would require extensive grading and would likely result in impacts to biological and cultural resources. The project would be located on approximately 1,920 acres of critical desert tortoise habitat and would likely result in significant biological impacts.

Impacts to land use and recreation at I-40 South would potentially be significant as it includes a portion of the Pisgah Crater Lava Flow and has potential conflicts with existing land uses including a number of mines. The project would deny access to three existing mines, and new access routes would be required. The I-40 South would potentially conflict with the MCAGCC Twentynine Palms which is located immediately southeast of the alternative site.

Both the proposed Calico Solar Project site and I-40 South site would have a large footprint and require extensive grading, potentially resulting in erosion and runoff. As with the proposed Calico Solar Project site, the I-40 South site would be within 2 miles of the I-40 and given the size of the power plants and the approximately 40 foot tall SunCatchers, visual impacts to travelers along the I-40 would be considerable. Additionally, the project would likely be visible from the Rodman Mountains Wilderness and potentially visible from the Rodman Mountains ACEC.

Rationale for Elimination

I-40 South Alternative would likely cause biological and cultural resources impacts due to the extensive grading required for the 850 MW solar power plant. Additionally, the alternative site is located on desert tortoise critical habitat and would potentially result in more significant impacts to the species.

As with the existing project, the I-40 South Alternative would impede access to existing uses and alternative access routes would be required. Approximately 3 miles of the Pisgah Crater Lava Flow would be impacted by the project. Impacts to visual resources would likely be severe given the proximity of the project to I-40 and the Rodman Mountains Wilderness. Under CEQA, the alternative site was eliminated because it would not substantially lessen the significant effects of the proposed Calico Solar Project, and because a portion of the site is not a viable alternative because it is located on desert tortoise critical habitat.

Broadwell Lake (AS5)

The Broadwell Lake Alternative site was considered by the applicant because it was near the SCE Lugo-Pisgah No. 2 transmission line. The site is located on 12 sections of BLM land approximately 9 miles north of I-40. The site would be located approximately 5 miles east of the proposed Calico Solar Project site. The site would be east of the Cady Mountain Wilderness Study Area and north of the Sleeping Beauty mountain range and within the proposed national monument. CNDDB data indicate the presence of desert tortoise (Federally and State listed threatened), emory's crucifixion-thorn, small-flowered androstephium (CNPS List 2.2), white-margined beardtongue (CNPS List 1B.2/ BLM Sensitive), and Mojave Fringe-toed Lizard (State species of concern) (SES Data Response Set 2 Pt 1).

Rationale for Elimination

In March 2009, Senator Feinstein announced intention of introducing new legislation to establish a national monument. The proposed national monument would connect the Joshua Tree National Park and Mojave National Preserve and would potentially include the former Catellus Lands donated by the Wildlands Conservancy to the BLM. The proposed Mojave Trails National Monument boundary was released in December 2009 and includes the Broadwell Lake Alternative Site.

Additionally, in January 2007, DPT Broadwell Lake, LLC (BrightSource) submitted an application to the BLM for use of the majority of the land identified in Broadwell Lake (AS5) for the construction and operation of a 500 MW solar power tower facility (BLM 2009). BrightSource has stated that it will not move forward with this application until questions are resolved about whether the land would be included in the national monument (Press Enterprise 2009). However, the application has not been formally withdrawn from the BLM queue. As discussed earlier, under its existing regulations, BLM determines if competing applications exist for the same facility or system. Applications that are first in time are given priority in consideration and are not considered competing applications with those filed later in time. An alternative site on BLM land with a pending application for another project is not considered a reasonable alternative to the proposed project for purposes of alternatives analysis. Therefore, an alternative site on BLM land with a pending application, such as Broadwell Lake, would not be a reasonable alternative for the proposed Calico Solar Project unless that other application is timely rejected or withdrawn.

SES Solar Three Alternative

As suggested by the Defenders of Wildlife, the Stirling Energy System (SES) Solar Three Alternative site was considered in conjunction with the Reduced Acreage Alternative because it would allow for additional development of solar power while avoiding resources of greatest concern. In November 2006, SES Inc. Solar Three, LLC filed an application with the BLM for use of 6,779 acres of land immediately west of Calico Solar Project. Approximately 2,500 acres of the land within the SES Solar Three boundaries show no tortoise sign present, as illustrated in applicant figure 5.6-4 and was considered as a potential alternative to the proposed project.

Rationale for Elimination

SES withdrew the Solar Three application in December of 2009 and the case file for SES Solar Three was closed by the BLM. Prior to the withdrawal of the SES Solar Three application, a second-in-line application had filed for the site. As discussed earlier, under its existing regulations, BLM determines if competing applications exist for the same facility or system. Applications that are first in time are given priority in consideration and are not considered competing applications with those filed later in time. An alternative site on BLM land with a pending application for another project is not considered a reasonable alternative to the proposed project for purposes of alternatives analysis. Therefore, an alternative site on BLM land with a pending application, such as Solar Three, would not be a reasonable alternative for the proposed Calico Solar Project unless that other application is timely rejected or withdrawn.

B.2.8.2 ALTERNATIVE SOLAR GENERATION TECHNOLOGIES

In addition to the range of alternative sites discussed earlier, several alternative solar generation technologies were identified by the Energy Commission and evaluated as potential alternatives to the proposed Calico Solar Project. Although alternative solar generation technologies would achieve most of the project objectives, each would have different environmental or feasibility concerns. BLM did not find these alternatives to be consistent with the project purpose and need, and they are therefore not analyzed in detail under NEPA. The following solar generation technologies were considered in this analysis:

- parabolic trough technology
- solar power tower technology
- linear Fresnel technology
- photovoltaic technology

Alternatives Table 2 Summary Characteristics of Solar Technologies

Technology	Parabolic	Solar Power	Stirling	Linear	Photovoltaic
	trough	Tower	Engine	Fresnel	
Water Use/ 100 MW	~65 AFY	~20 AFY	~5 AFY	~12 AFY	~2-10 AFY
(Assumes dry					
cooling)					
Acres per MW	6-7	10	9	4	8-12
Low Impact	No	Yes	Yes	No	Yes
Construction					
Possible					
Tallest component	25 feet –	300 - 650	38 feet -	56 feet	10 -15 feet
(does not include	trough	feel	engine		(+ inverter
cooling towers or					station)
Transmission Line)					,
Slope requirements	2% or less	5% or less,	6% or less,	1% or less	3% or less,
		can use LID	can use		can use LID
			LID		

Technology	Parabolic	Solar Power	Stirling	Linear	Photovoltaic
	trough	Tower	Engine	Fresnel	
Siting restrictions	Troughs are 1300 feet long, requires contiguous land	Heliostats must be in concentric circles around power tower	Can be sited in irregular shapes	Requires rectangles, requires contiguous land	Can be sited in irregular shapes
Heat Transfer Fluid (do not include water)	Yes	No	No	No (water used)	No

Among the solar thermal technology alternatives, the linear Fresnel alternative has the potential for least impacts due to its more compact configuration (reducing ground disturbance); however, the technology is proprietary and is not available to other applicants or developers. Additionally, in February 2009 Ausra, the proprietary owner of the linear Fresnel technology, changed focus to exit the business of building solar-power plants and instead serves other developers with solar thermal energy systems for industrial use and utility-scale generation. As such, the linear Fresnel technology will only be addressed briefly below.

The distributed solar alternative would have fewer impacts than the proposed Calico Solar Project because it would be located on already existing buildings or on already disturbed land. However, achieving 850 MW of distributed solar PV or solar thermal would depend on additional policy support, manufacturing capacity, and lower cost than currently exists to provide the renewable energy required to meet the California Renewable Portfolio Standard requirements so additional technologies, like utility-scale solar thermal generation, would be necessary.

These analyses assumed that the alternative technologies would be implemented on the site for the proposed Calico Solar Project, east of Newberry Springs.

Parabolic Trough Technology

A parabolic trough system converts solar radiation to electricity by using sunlight to heat a fluid, such as oil, which is then used to generate steam. The plant consists of a large field of trough-shaped solar collectors arranged in parallel rows, normally aligned on a north-south horizontal axis, see **Alternatives Figure 5**. Each parabolic trough collector has a linear parabolic-shaped reflector that focuses the sun's direct beam radiation on a linear receiver, also referred to as a heat collection element located at the focus of the parabola. Heat transfer fluid within the collector is heated to approximately 740 degrees Fahrenheit (°F) as it circulates through the receiver and returns to a series of heat exchangers where the fluid is used to generate high-pressure steam. The superheated steam is then fed to a conventional reheat steam turbine/generator to produce electricity.

A solar trough power plant generally requires land with a less than 2% grade. On average, 5 to 8 acres of land are required per MW of power generated. A parabolic trough power plant would include the following major elements:

- **Parabolic Trough Collectors**. The parabolic trough collectors would rotate around the horizontal north/south axis to track the sun. Reflectors, or mirrors, would focus the sun's radiation on a linear receiver located along the length of the collector.
- **Solar Boiler.** Solar boilers are designed differently than conventional gas-fired boilers in that they are fueled with hot oil instead of hot gases. This design is similar to any shell and tube heat exchanger in that the hot heat transfer fluid is circulated through tubes and the steam is produced on the shell side.
- **Heat Transfer Fluid Oil Heater**. Due to the high freezing temperature of the solar field's heat transfer fluid (54°F), to eliminate the problem of oil freezing, an oil heater would be installed to protect the system during the night hours and colder months.

Parabolic trough power plants are the currently the most established type of large solar generator. Existing facilities are located in several places, including the following:

- Nevada SolarOne (shown in Alternatives Figure 5) near Boulder City, Nevada, has been operating since June 2007. It cost over \$260 million and generates 64 MW. It is the largest concentrating solar power plant to be built in the last 17 years and is the third largest plant of its kind in the world (Nevada SolarOne 2008).
- Sunray Energy, Inc. Solar Energy Generating System is located in Daggett, California adjacent to an abandoned power tower facility. It generates 44 MW and is shown in Alternatives Figure 5.
- Kramer Junction Solar Energy Generating System is located about 30 miles west of Barstow, California. The project is a series of utility-scale solar thermal electric power plants, which were designed and developed in the mid-1980s by LUZ Industries. The facility can produce 165 MW at full capacity (Solel 2008).

Environmental Assessment. Approximately 4,250 to 6,800 acres of land would be required for a 850 MW solar trough power plant, resulting in a permanent loss of natural desert habitat.

If the solar trough technology were used at the Calico Solar Project site, slightly less acreage would be required. However, parabolic troughs require a more level ground surface, so the entire site would need to be graded for the solar trough power plant, removing all vegetation from the area. This results in a somewhat more severe effect on biological and cultural resources than the Calico Solar Project, which would not require grading the entire site.

The size and height of the solar trough mirrors (each approximately 28 feet high) would cause visual impacts from I-40 Highway and Cady Mountains Wilderness Study Area. While the solar trough technology would be slightly lower to the ground than the Stirling Engine SunCatchers, the number of solar troughs and the large acreage required would introduce prominent and reflective structures, industrializing the area.

Solar trough plants require water to generate the steam that powers the turbines. The technology uses a closed-loop circulation that requires some boiler make-up water to replace water lost in the system. Water is also required to wash the mirrors for both types of technologies. If wet cooling were used, the cooling towers would require

approximately 600 acre-feet/year (AFY) per 100 MW of capacity. Dry cooling would use significantly less water, approximately 18 AFY per 100 MW (NRDC 2008a).

Because of the extensive grading required for a solar trough plant, soil erosion and air emissions during construction could be more severe than with the Calico Solar Project.

Summary of Impacts. The land area needed for a solar trough power plant would likely be less than required for the proposed Calico Solar Project, but more intensive in terms of ground disturbance. Because of the more intensive use of the land and the grading required to achieve a 2% grade, there could be more severe impacts to biological and cultural resources than would occur with the Stirling engine facility. Use of a heat transfer fluid as would be conveyed in miles of pipelines from the parabolic trough collectors to the solar boiler would create a potential for spills of hazardous materials into soil or water, which would not be present with the proposed Calico Solar Project engine.

Rationale for Elimination

Solar trough technology is a viable renewable technology and could potentially reduce the footprint of the project between 10 and 45%. However, due to its requirement for a nearly flat, graded site, it would require more construction with greater air emissions and more erosion potential. With a minimum size of nearly 4,000 acres, solar trough technology would not eliminate any of the significant impacts of the Calico Solar Project. Therefore, this alternative technology was eliminated from further consideration in this SA/DEIS.

Solar Power Tower Technology

The solar power tower technology converts thermal energy to electricity by using heliostat (mirror) fields to focus energy on a boiler located on power tower receivers near the center of each heliostat array. Each mirror tracks the sun during the day. The heliostats would be 7.2 feet high by 10.5 feet wide. See **Alternatives Figure 5** for an illustration. The solar power towers can be up to 459 feet tall with additional 10-foot tall lightening rods. The solar power tower would receive heat from the heliostats then convert the heat into steam by heating water in the solar boilers. A secondary phase would convert the steam into electricity using a Rankine-cycle reheat steam turbine electric generator housed in a power block facility at each of the plants.

In general, a solar power tower power plant requires 5 to 10 acres of land per MW of power generated. An 850 MW solar power tower field would require from 4,250 acres to 8,500 acres of land.

Site preparation involves grading the heliostat field and grading the access roads required for maintenance. Each heliostat field has the following primary components.

• **Heliostats.** The heliostat mirrors are arranged around each solar receiver boiler. Each mirror tracks the sun throughout the day and reflects the solar energy to the receiver boiler. The heliostats are approximately 7.2 feet high by 10.5 feet wide. They are arranged in arcs around the solar boiler towers asymmetrically.

- Power Tower. The power tower structure height is up to 459 feet. Primary thermal
 input is via solar receiver boilers, superheater and reheaters at the top of the
 distributed power towers.
- Steam Turbine Generator (STGs). The steam turbine system consists of a condensing steam turbine generator with reheat, gland steam system, lubricating oil system, hydraulic control system, and steam admission/induction valving. Power will be generated by the STGs at 19 kV (hydrogen cooled) and then stepped up by transformers for more efficient transmission across the grid.

Environmental Assessment. The land area required for an 850 MW solar power tower plant is similar to that required for the proposed Calico Solar Project. Grading of almost the entire Calico Solar Project site would be required along with grading of permanent access roads due to the need for regular washing of the mirrors. This grading would cause removal of vegetation. Additionally, because the proposed Calico Solar Project site is crossed by several desert washes, the installation of the heliostats and power towers could require a larger total acreage of land, resulting in a greater loss of habitat.

Due to the size and height of the solar power towers and mirrors, impacts to visual resources would be greater than those of the Calico Solar Project. The grading of approximately 4,250 to 8,500 acres required for a 850 MW of power along with the approximately 459 foot tall towers would introduce an industrial character to this site and the surrounding areas.

Because of the height of the solar power towers, there may be concerns regarding any nearby aviation or military operations. While the solar power tower technology built at the Solar One site would not be located in the military no fly/no build areas, it would be located in a DOD Airspace Consultation Area and conflicts with the nearby MCAGCC Twentynine Palms may arise.

Rationale for Elimination

The area needed for a solar power tower plant would be comparable to the land requirement for the Calico Solar Project. Grading requirements for the solar power tower would be similar to the proposed Stirling technology because both technologies require access roads in between the rows of heliostats or engines. For these reasons, recreation and land use, biological resources, cultural resource and soil erosion impacts would be similar to those of the Calico Solar Project facility. In addition, due to the extent of the facility and the height of the power towers, visual impacts would like be greater for this alternative. Additionally, the height of the power tower would create potential impacts with the adjacent military facilities.

Because no substantial reduction in impacts would occur under this alternative technology, the solar power tower technology was eliminated from further consideration in this SA/DEIS as an alternative technology.

Linear Fresnel Technology

A solar linear Fresnel power plant converts solar radiation to electricity by using flat moving mirrors to follow the path of the sun and reflect its heat on the fixed pipe receivers located about the mirrors. During daylight hours, the solar concentrators focus

heat on the receivers to produce steam, which is collected in a piping system and delivered to steam drums located in a solar field and then transferred to steam drums in a power block (Carrizo 2007). The steam drums transferred to the power block will be used to turn steam turbine generators and produce electricity. The steam is then cooled, condensed into water, and recirculated back into the process.

Each row-segment is supported by large hoops that rotate independently on metal castors. Rotation of the reflectors would be driven by a small electrical pulse motor. Reflectors are stowed with the mirror aimed down at the ground during the night. The major components are:

- Compact Linear Fresnel Reflector (CLFR) Solar Concentrator. A solar Fresnel power plant would use Ausra's CLFR technology which consists of slightly curved linear solar reflectors that concentrate solar energy on an elevated receiver structure. Reflectors measure 52.5 by 7.5 feet (Carrizo 2007). There are 24 reflectors in each row. A line is made up of 10 adjacent rows and operates as a unit, focusing on a single receiver (Carrizo 2007).
- Receiver Structure. The receiver structure is approximately 56 feet tall (Carrizo 2007). It would carry a row of specially coated steel pipes in an insulated cavity. The receiver would produce saturated steam at approximately 518°F from cool water pumped through the receiver pipes and heated (Carrizo 2007). The steam would drive turbines and produce electricity.

Rationale for Elimination

The Fresnel solar technology is a proprietary technology owned by Ausra, Inc. However, Ausra, Inc. has changed its focus to being a technology and equipment provider rather than an independent power developer and owner and will focus on medium-sized (50 MW) solar steam generating systems for customers including steam users, such as food processors and enhanced oil recovery firms and utilities for power augmentation systems that deliver steam into existing fossil-fuel power plants. A project of 850 MW is theoretically possible, and would require smaller acreage per megawatt. However, at nearly 4,000 acres for 850 MW, this technology would not eliminate the significant impacts of the proposed SES technology at this site.

<u>Solar Photovoltaic Technology – Utility Scale</u>

A solar photovoltaic (PV) power generation facility would consist of PV panels that would absorb solar radiation and convert it directly to electricity. PV facilities have been suggested using two general technologies:

- Thin film installed on fixed metal racks, as proposed by First Solar, Inc. (see Alternatives Figure 6)
- Concentrating photovoltaics installed in elevated groups of panels that track the sun.
 These technologies are available from companies such as SunPower and Amonix.
 SunPower's PowerTracker technology consists of a single-axis mechanism that
 rotates the PV panels to follow the sunlight. The Amonix technology allows tracking
 on two axes. See Alternatives Figure 6.

Examples of existing utility scale PV facilities are:

- El Dorado Energy (Boulder City, NV): First Solar built a 10 MW facility using thin film technology for Sempra Energy demonstrating the commercial viability of its technology. The facility consists of over 167,000 solar modules on 80 acres of land and was completed in December 2008. (Sempra 2008). Additionally, Sempra Generation will begin expanding the facility by 48 MW in January 2010. All 58 MWs would be purchased by PG&E (Sempra 2009).
- NRG Solar (Blythe, CA): NRG Solar acquired a 21 MW thin film PV project in Blythe, CA. Commercial operation of the facility began in December 2009 and the electricity generated by the project is being sold to SCE under a 20 year power purchase agreement (NRG 2009).

Because PV technologies vary, the acreage required per MW of electricity produced from a large solar PV power plant is wide ranging and likely to change as technology continues to develop. The land requirement varies from approximately 3 acres per MW of capacity for crystalline silicon to more than 10 acres per MW produced for thin film and tracking technologies (NRDC 2008c). Therefore, a nominal 850 MW solar PV power plant would require between 2,550 and 8,500 acres.

Utility-scale solar PV installations require land with less than 3% slope. Solar photovoltaics do not require water for electricity generation. Because some water will be required to wash the solar panels to maintain efficiency, approximately 2-10 AFY of water is estimated to be required for a 100 MW utility solar PV installation or 15 to 75 AFY for a 850 MW installation (NRDC 2008c). The SunPower-CA Valley Solar Ranch states that the facility would use approximately 11.6 AFY for a 250 MW PV facility, or approximately 40 AFY for an 850 MW PV facility (SLO 2009).

Solar PV arrays and inverters would be approximately 15 to 20 feet high; however, some components of the solar PV facility, such as collector power lines or a transmission interconnection may be substantially taller (SLO 2009).

As with any large solar facility, additional operational components may be required. The SunPower-California Valley Solar Ranch would require such operational components such as electrical equipment, collector power lines, access roads, a substation, an operation and maintenance building, and water tanks (SLO 2009).

Environmental Assessment. A utility scale solar PV facility would create a number of substantial adverse effects similar to those created by the proposed Calico Solar Project facility. If utility scale solar PV technology were built at the Calico Solar Project site, approximately 2,550 to 8,500 acres may be required, depending on the technology. Because the proposed site is crossed by several desert washes, it is likely that additional acreage would be required to site the solar PV arrays away from the major washes. Additionally, because solar PV technology requires ground surface with less than 3% slope, most of the site would be graded, removing all vegetation from the area. This results in a somewhat more severe effect on biological and cultural resources than the Calico Solar Project, which would not require grading the entire site.

The size and height of the solar PV arrays would likely be visible from nearby areas, such as I-40 and the Cady Wilderness Study Area due to the large size of the solar PV facility. The large number of solar PV arrays, access roads, and interconnection power

lines required for a 850 MW solar facility would introduce prominent industrial features; however, the solar PV technology would not introduce components as tall as the 40-foot Stirling SunCatchers. Additionally, because most PV panels are black to absorb sun, rather than mirrored to reflect it, glare would be lessened.

Because the solar PV technology does not require any water for cooling or steam generation, the technology uses less water than solar concentrating technologies. Water would be required for washing the solar PV arrays. Approximately 40 AFY would be required (SLO 2009). This is similar to the amount of water required by the Calico Solar Project which estimates use of approximately 36.2 AF annually.

More extensive grading would be required for a PV facility than the proposed Calico Solar Project facility. Because solar PV facilities require land with only 3% slope and the solar panels are grouped more densely together, it is likely that more grading would be required for a solar PV facility. Additionally, many miles of permanent access roads would be required for washing and maintenance of the solar panels. The extensive grading would likely create erosion concerns similar to those of the Calico Solar Project.

Summary of Impacts. The large land area required for PV development would result in similar impacts to recreation, land use, biological and cultural resources, and likely greater impacts to soil and water resources as those of the Calico Solar Project facility. A utility scale PV project would reduce impacts to glare and would require minimal water for washing of the PV panels.

Rationale for Elimination

While utility scale solar PV technology is a viable renewable technology, its use would not reduce major impacts of the proposed Calico Solar Project facility because the extent of land and access roads required, and the more extensive grading and stormwater management system required. Due to its requirement for a nearly flat, graded site, it would require more construction with greater air emissions and more erosion potential. With a minimum size of nearly 2,500 acres, solar PV technology would not eliminate any of the significant impacts of the Calico Solar Project. Therefore, this alternative technology was eliminated from further consideration in this SA/DEIS.

Distributed Solar Technology

There is no single accepted definition of distributed solar technology. The 2009 Integrated Energy Policy Report (IEPR) defines distributed generation resources as "grid-connected or stand-alone electrical generation or storage systems, connected to the distribution level of the transmission and distribution grid, and located at or very near the location where the energy is used."

Distributed solar facilities vary in size from kilowatts to tens of megawatts but do not require transmission to get to the areas in which the generation is used. Distributed solar generation is generally considered to use photovoltaic (PV) technology although at slightly larger scales it is also being implemented using solar thermal technologies. Both technologies are considered below.

Distributed Solar PV Systems

A distributed solar alternative would consist of PV panels that would absorb solar radiation and convert it directly to electricity. The PV panels could be installed on residential, commercial, or industrial building rooftops or in other disturbed areas such as parking lots or disturbed areas adjacent to existing substations. To be a viable alternative to the proposed Calico Solar Project, there would have to be sufficient newly-installed panels to generate 850 MW of capacity.

California currently has over 500 MW of distributed solar PV systems which cover over 40 million square feet (CPUC 2009). During 2008, 158 MW of distributed solar PV was installed in California, doubling the amount installed in 2007 (78 MW), and with 78 MW installed through May 2009, installation data suggests that at least the same amount of MW could be installed in 2009 as in 2008 (CPUC 2009).

Rooftop PV systems and parking lot systems exist in small areas throughout California. Larger distributed solar PV installations are becoming more common. Examples of distributed PV systems are:

- Nellis Air Force Base (AFB, Nevada): Over 72,000 solar panels, generating 14 MW of energy, were constructed in 2007, by SunPower Corp. on 140 acres of Nellis AFB land (Whitney 2007). Energy generated is used at the Nellis AFB.
- Southern California Edison (Fontana, CA): SCE has installed over 3 MW of distributed solar energy in two phases on over 1 million square-foot commercial roof using thin film PV technology provided by First Solar. This is the beginning of a planned installation of 3.5 million PV panels that would generate 250 MW of capacity (SCE 2009).
- San Diego Gas & Electric (San Diego, CA): SDG&E's Solar Energy Project is
 designed to install up to 80 MW of solar PV, which would include PV installation on
 parking structures and tracking systems on open land (SDG&E 2008).
- Pacific Gas & Electric (San Francisco, CA): PG&E launched a 5-year program to develop 500 MW of solar PV power. The program would consist of 250 MW of utilityowned PV generation and an additional 250 MW to be built and operated by independent developers under a streamlined regulatory process. PG&E's program targets mid-sized projects, between 1 to 20 MWs, mounted on the ground or rooftops within its service area (PG&E 2009).
- City of San Jose (San Jose, CA): The City of San Jose is considering the
 development and implementation of 50 MW of renewable solar energy on city
 facilities and/or land (San Jose 2009). San Jose's Green Vision lays out a goal of
 achieving 100% of the city's electricity from renewable energy by 2020 and plans to
 implement strategies of a 24-month period to increase solar installations in San Jose
 by 15%. The City anticipates that City facilities with appropriate solar access
 including parking lots, garages, lands and landfills would be eligible for solar
 installation and San Jose received ARRA funding for the project.

Like utility-scale PV systems, the acreage of rooftops or other infrastructure required per MW of electricity produced is wide ranging. As stated above, California has approximately 40 million square feet (approximately 920 acres) of distributed solar PV

accounting for 500 MW installed (CPUC 2009). However, based on SCE's use of 600,000-square-feet for 2 MW of energy, 250 million square feet (approximately 5,700 acres) would be required for 850 MW.

Most rooftop PV systems in California are crystalline systems, and result in approximately 15% of sunlight converted to energy (SB 2009). The newer technology is thin film, which converts approximately 5 to 10% of sunlight to energy.

San Bernardino County is estimated to have the technical potential for over 2,000 MW of distributed solar PV (CEC, 2007b). However, the location of the distributed solar PV would impact the capacity factor of the distributed solar PV. The capacity factor depends on a number of factors including the insolation of the site. Because a distributed solar PV alternative would be located throughout the state, the insolation at some of these locations may be less than in the Mojave Desert. The Renewable Energy Transmission Initiative (RETI) assumed a capacity factor of approximately 30% for solar thermal technologies and tracking solar PV and approximately 20% capacity factor for rooftop solar PV which is assumed to be non-tracking, , for viable solar generation project locations (B&V 2008; CEC 2009). Tracking distributed solar PV would have a higher capacity factor as well.

Distributed Solar Thermal Systems

Solar thermal technology, specifically Concentrated Solar Power (CSP) technology, has also been adapted for use at distributed locations. In August 2009, eSolar began operations of a new distributed solar power tower technology. This technology uses small, flat mirrors which track the sun and reflect the heat to tower-mounted receivers that boil water to create superheated steam (eSolar 2009). An example of the eSolar system is the Sierra SunTower, located in Lancaster, CA, which will produce 5 MW of energy for SCE on 20 acres of land (eSolar 2009). Each eSolar module locates one tower, one thermal receiver, and 12,000 mirrors on 10 acres of land and produces 2.5 MW of power. Additionally, eSolar has developed a larger module, a 46 MW CSP plant that would include sixteen towers, a turbine generator set, and a steam condenser which would be located on approximately 160 acres (eSolar 2009).

Another solar thermal technology, the solar trough technology, could also be used as distributed technology. The Andasol 1 power plant in Spain generates 50 MW of power on approximately 127 acres (not including ancillary facilities) and went online in November 2008 (Solar Millenium 2008). The Andasol plant includes thermal storage systems which absorb a portion of the heat produced in the solar field during the day and can run the turbines for approximately 7.5 hours at full load, regardless of the solar conditions at the time (Solar Millenium 2008).

Both the solar thermal technologies have been implemented recently and are described here as an example of the evolving distributed solar technologies.

¹ The capacity factor of a power plant is a percentage that tells how much of a power plant's capacity is used over time (CEC 2008a)

² Insolation is the total amount of solar radiation striking a surface exposed to the sky (CEC 2008a).

Environmental Assessment. Installations of 850 MW distributed solar PV would require up to 255 million square feet (approximately 5,700 acres). Distributed solar PV is assumed to be located on already existing structures or disturbed areas so little to no new ground disturbance would be required and there would be few associated biological and cultural resources impacts.

Minimal grading or new access roads would be required and relatively minimal maintenance and washing of the solar panels would be required. As such, it is unlikely that the rooftop solar PV alternative would create erosion impacts. Relatively large amounts of water would be required to wash the solar panels, especially with larger commercial rooftop solar installations; however, the commercial facilities would likely already be equipped with drainage systems. Therefore, the wash water would not contribute to runoff or to erosion.

Because most PV panels are black to absorb sun, rather than mirrored to reflect it, glare would be lessened. Additionally, the distributed solar PV alternative would not require the additional operational components, such as dry-cooling towers, substations, transmission interconnection, and maintenance and operation facilities with corresponding visual impacts. Solar PV panels would be visible to passing residents and may be viewed by a larger number of people.

Consideration of CEQA Criteria

Reduction of Impacts. Distributed solar technology is assumed to be located on already existing structures or disturbed areas so little to no new ground disturbance would be required; there would be few associated impacts to biological and cultural resources. Additionally, impacts to soils and waters as well as visual resources would be reduced.

Meet Most Project Objectives. A distributed solar technology alternative, if constructed at 850 MW, would meet the CEC project objectives to operate 850 MW of renewable power in California capable of selling competitively priced renewable energy. The solar technology would not necessarily meet the objective to locate the facility in areas of high solarity, because the distributed technology could be located throughout the State.

Feasibility. The rate of PV manufacturing and installation is expected to continue to grow very quickly. However, given that there are currently only about 500 MW of distributed solar PV in California, the addition of an additional 850 MW to eliminate the need for the Calico Solar Project cannot be guaranteed. This would require an even more aggressive deployment of PV at more than double the historic rate of solar PV than the California Solar Initiative program currently employs. Challenges to an accelerated implementation of distributed solar PV are discussed below.

RETI Consideration of Subsidies, Tariffs, Cost, and Manufacturing. The RETI Discussion Draft Paper California's Renewable Energy Goals – Assessing the Need for Additional Transmission Facilities published with the RETI Final Phase 2A Report (September 2009), addresses the likelihood of a scenario of sufficient distributed solar PV to remove the need for utility scale renewable development. This discussion paper identified the factors likely to influence the pace of large scale

- deployment of distributed solar PV: subsidies, feed-in tariffs, manufacturing and installation cost, and manufacturing scale-up.
- Cost. The 2009 IEPR states that solar PV technology has shown dramatic cost reductions since 2007, and is expected to show the most improvement of all the technologies evaluated in the 2009 IEPR model, bringing its capital cost within range of that of natural gas–fired combined cycle units. However, the CPUC 33% Renewables Portfolio Standard Implementation Analysis Preliminary Results considered a number of cases to achieve a 33% RPS standard. The results of this study state that the cost of a high distributed generation case is significantly higher than the other 33% RPS alternative cases. The study explains that this is due to the heavy reliance on solar PV resources which are more expensive than wind and central station solar.
- Tariffs. Additionally, the IEPR discusses the need to adjust feed-in tariffs to keep downward pressure on costs. Feed-in tariffs should be developed based on the size and type of renewable resources, given that the cost of generating energy from a 100 MW wind farm is less than the cost of generating to ensure a good mix of new renewable energy projects. According to the report, differentiating feed-in tariffs by type and size can ensure a good mix of new renewable energy projects and avoid paying too much for some technologies and too little for others.
- Limited Installations. Examples of large scale distributed solar projects are still
 limited. In the spring of 2008, SCE proposed 250 to 500 MW of rooftop solar PV to
 be installed in 5 years. As of January 2010, SCE had installed only 3 MW. As the
 2009 IEPR points out, the potential for distributed resources remains largely
 untapped and integrating large amounts of distributed renewable generation on
 distribution systems throughout the State presents challenges.
- Electric Distribution System. The State's electric distribution systems are not designed to easily accommodate large quantities of randomly installed distributed generation resources at customer sites. Accomplishing this objective efficiently and cost-effectively will require the development of a new transparent distribution planning framework.

The 2009 IEPR makes a number of recommendations to support the integration of distributed generation into the California grid, expand feed-in tariffs, and support the efforts to achieve the RPS goals as a whole. It also recommends supporting new renewable facilities and the necessary transmission corridors and lines to access the facilities.

In testimony filed by the Center for Biological Diversity in the Ivanpah Solar Electric Generating System (ISEGS) proceeding [Docket No. 07-AFC-5], Bill Powers stated his disagreement with the conclusions of the ISEGS Alternatives SA/DEIS section addressing distributed solar PV. Powers believed that the technology and manufacturing capacity would be adequate to develop 400 MW of distributed PV, and that the distribution system would be able to accommodate the additional distributed generation. He presents numerous examples of California utility programs that have committed to development of hundreds of megawatts of additional distributed solar PV.

The conclusion of this section is that, while it will very likely be possible to achieve 850 MW of distributed solar energy over the coming years, the very limited numbers of

existing facilities make it difficult to conclude with confidence that it will happen within the timeframe required for the Calico Solar Project. As a result, this technology is eliminated from detailed analysis in this SA/EIS.

B.2.8.3 ALTERNATIVE RENEWABLE TECHNOLOGIES

Non-solar renewable generation technologies were considered as potential alternatives to the proposed Calico Solar Project. The following renewable generation technologies were considered in this analysis:

- wind energy
- geothermal energy
- biomass energy
- tidal energy
- wave energy

The non-solar renewable technologies alternatives (wind, geothermal, biomass, tidal, wave) would either be infeasible for meeting key project objectives at the scale of the proposed Calico Solar Project, or would not eliminate significant impacts caused by the project without creating significant impacts in other locations. Specifically, wind and geothermal energy that would be viable at some locations in San Bernardino County could create significant impacts to biological, visual, cultural, and water and soils resources.

None of these non-solar renewable technologies would meet the BLM's purpose and need, which is to approve, modify, or deny the applicant's request for a right-of-way. These technologies would be too great a departure from the application to be considered a modification of the applicant's proposal.

Wind Energy

Wind carries kinetic energy that can be used to spin the blades of a wind turbine rotor and an electrical generator, which then feed alternating current (AC) into the utility grid. Most state-of-the-art wind turbines operating today convert 35 to 40% of the wind's kinetic energy into electricity. A single 1.5-MW turbine operating at a 40% capacity factor generates 2,100 MWh annually. Modern wind turbines represent viable renewable alternatives to solar energy projects in the region as exemplified by the number of wind projects applications pending at the BLM in both California and Nevada. The BLM has received over 90 applications for wind projects in California as of September 2009, for use of over 790,000 acres of land (BLM 2009b).

Wind turbines currently being manufactured have power ratings ranging from 250 watts to 5 MW, and units larger than 7 MW in capacity are now under development (AWEA 2008). The average capacity of wind turbines installed in the United States in 2007 was 1.65 MW (EERE 2008). The perception of wind as an emerging energy source reached a peak in the early 1980s, when wind turbine generators to convert wind power into electricity were being installed in California at a rate of nearly 2,000 per year. Progress slowed a few years later, however, as start-up tax subsidies disappeared and experience demonstrated some deficiencies in design. At the present time, technological progress

has caught up, contributing lower cost, greater reliability, and reason for genuine optimism for this renewable energy source in the future.

This technology is now well developed and can be used to generate substantial amounts of power. There are now approximately 2,490 MW of wind-generated power being produced in California (AWEA 2008).

Modern wind turbines represent viable renewable alternatives to solar energy projects in the region as exemplified by the number of wind projects applications pending at the BLM in both California and Nevada. The BLM has received approximately 64 applications for wind projects in the California Desert District as of August 2009, for use of over 457,769 acres of land (BLM 2009b). Several of these projects are proposed in locations near to the Calico Solar Project site.

Environmental Assessment. Wind turbines can create adverse environmental impacts, as summarized below (AWEA 2008):

- Wind energy requires between 5 and 17 acres per MW of energy created. As such a nominal 850 MW power plant would require between 4,250 and 14,450 acres. However, wind turbine footprints typically use only 5% of the total area.
- Erosion can be a concern in certain habitats such as the desert or mountain ridgelines. Standard engineering practices can be used to reduce erosion potential.
- Birds collide with wind turbines. Avian deaths, particularly raptors, are a substantial concern depending on raptor use of the area.
- Wind energy can negatively impact birds and other wildlife by fragmenting habitat, both through installation and operation of wind turbines themselves and through the roads and power lines that are required to support the turbines.
- Bats collide with wind turbines. The extent of bat mortality depends on turbine placement and bat flight patterns.
- Visual impacts of wind turbines can be significant, and installation in scenic and high traffic areas can result in strong local opposition. Other impressions of wind turbines are that they are attractive and represent clean energy.

Summary of Impacts. Approximately 4,250 and 14,450 acres of land would be required for a 850 MW wind electricity power plant. While wind plants would not necessarily impact the same types of wildlife and vegetation as the proposed Calico Solar Project plant, the significant acreage necessary for an 850 MW wind plant would still cause significant habitat loss in addition to potentially significant impacts from habitat fragmentation and bird and bat mortality.

Wind turbines are often over 400 feet high for 2-MW turbines. As such, any wind energy project would be highly visible, which is of special concern in scenic areas.

Rationale for Elimination

While wind electricity generation is a viable and important renewable technology in California, it would not reduce the large-scale ground disturbance and visual impacts associated with the Calico Solar Project. Therefore wind generation was eliminated from

further consideration in this SA/DEIS. Furthermore, wind is part of a renewable energy supply mix along with solar thermal, which staff believes will be needed to meet SCE and statewide RPS requirements.

Geothermal Energy

Geothermal technologies use steam or high-temperature water obtained from naturally occurring geothermal reservoirs to drive steam turbine/generators. There are vapor dominated resources (dry, super-heated steam) and liquid-dominated resources where various techniques are used to extract energy from the high-temperature water.

Geothermal plants account for approximately 5% of California's power and range in size from under 1 MW to 200 MW. California is the largest geothermal power producer in the United States, with about 1,800 MW installed capacity; in 2007, 13,000 gigawatt hours of electricity were produced in California (CEC 2008). Geothermal plants provide highly reliable baseload power, with capacity factors from 90 to 98%.

Geothermal plants must be built near geothermal reservoir sites because steam and hot water cannot be transported long distances without substantial thermal energy loss. Geothermal power plants are currently operating in the following California counties: Lake, Sonoma, Imperial, Inyo, Mono, and Lassen. The RETI Phase 1A Report (2008) estimated an incremental capacity of approximately 2,400 MW for the entire State by 2018.

Geothermal Alternative Scenario. There is no single 850 MW geothermal project that would be viable as an alternative to the Calico Solar Project. Approximately 10-15 smaller projects would be required to achieve 850 MW of geothermal energy. The amount of land required for a geothermal facility varies greatly. Eight hundred and fifty MW of geothermal energy could require the use of many thousands of acres of land. However, the amount of ground disturbance on that area would be less than 10%. Additionally, while components of the power plant, cooling towers and brine ponds would likely be fenced, there would not likely be fencing required for the wells and well pads. In that 10-15 geothermal facilities would be required for provision of 850 MW, depending on the locations of the new facilities, more transmission lines and switchyards with corresponding potential impacts (i.e., biological, cultural, soil & water, land use, visual) may be required for grid interconnection, when compared to the proposed Calico Solar Project.

Environmental Assessment. Concerns regarding geothermal power plants include air quality, hazardous materials, and geology. Benefits from geothermal power plants include an increased reliability and less ground disturbance than some renewable resources, including solar.

Air Quality. Toxic air contaminants and odors would be emitted as a result of fuel combustion in construction-related equipment and vehicles and as a result of geothermal steam released during well testing. Hydrogen sulfide (H₂S) in geothermal steam is a toxic air contaminant and a colorless, flammable, poisonous compound with a characteristic rotten-egg odor. Ammonia also occurs in geothermal steam and is a toxic air contaminant with a pungent, penetrating odor. Ammonia is also a precursor pollutant to particulate matter in the ambient air. Releasing geothermal steam during well testing

and development would cause substantial emissions of these toxic air contaminants and odors over the construction phase. Aside from closely managing the well testing schedule, few mitigation options are available, and the impact of toxic air contaminants and odors during construction would be significant and unavoidable.

Extracting power from geothermal steam equipment can cause emissions of ammonia and H₂S, which are odors and toxic air contaminants present in the geothermal brine. Ammonia emissions also react with ambient air to form inhalable PM10, and H₂S in the atmosphere will oxidize to SO₂ and sulfuric acid. Without proper control, emissions of these contaminants would cause increased health risks, create objectionable odors, and cause or substantially contribute to violations of H₂S and/or PM10 ambient air quality standards. These contaminants would be emitted during any short-term commissioning activities or uncontrolled releases of geothermal steam, but these impacts would be less than significant because they would be short-term and managed in accordance with permitting requirements.

Ammonia and H₂S emissions could be avoided with sulfur control systems and use of an air-cooling system to reduce cooling tower drift. Commonly, water cooling causes the geothermal fluid entering the cooling tower to be emitted to the atmosphere as water vapor, which results in high levels of ammonia and H₂S in the vapor from the cooling tower. However, a binary cycle plant emits only fresh water vapor from the cooling tower. Cool geothermal brine is injected into the ground after the energy is extracted.

Hazardous Materials. Geothermal plants can also produce waste and byproducts that can have significant impacts. The most potentially harmful gas generally encountered in geothermal systems is H_2S , which at concentrations higher than 30 parts per million (ppm) is toxic (CEC 2003). It can cause a variety of problems including dizziness, vomiting, and eventually death if one is exposed for long periods of time. In concentrations above 100 ppm, H_2S can be fatal. H_2S is heavier than air and can accumulate in low-lying areas (equipment pits, ravines, and other depressions) and become concentrated over time.

H₂S releases could potentially be of concern during drilling, well testing, and plant start-up and shut-down operations, although recent technology improvements in atmospheric separators can significantly decrease emissions and noise during these operations. H₂S is now often abated at geothermal power plants, resulting in a conversion of close to 100% of the H₂S into elemental sulfur (GEA 2007). Since 1976, H₂S emissions have decreased from 1,900 pounds per hour to 200 pounds per hour despite an increase in geothermal power production from 500 MW to 2,000 MW (GEA 2007).

One additional concern regarding hazardous materials present in geothermal facilities includes the possibility for bacterial growth to occur in the cooling tower, including Legionella. Legionella is a type of bacteria that grows in water and causes Legionellosis, otherwise known as Legionnaires' disease. Untreated or inadequately treated cooling systems in the United States have been correlated with outbreaks of Legionellosis. These outbreaks are usually associated with building heating, ventilating, and air conditioning (HVAC) systems but it is possible for growth to occur in industrial cooling towers. In order to ensure that Legionella growth is kept to a minimum, mitigation would require the project owner to prepare and implement a biocide and anti-

biofilm agent monitoring program to ensure that proper levels of biocide and other agents are maintained within the cooling tower water at all times, that periodic measurements of Legionella levels are conducted, and that periodic cleaning is conducted to remove bio-film buildup. With the use of an aggressive antibacterial program coupled with routine monitoring and biofilm removal, the chances of Legionella growing and dispersing would be reduced to insignificance.

Geology, Paleontology, and Minerals. Active seismicity and subsidence generally occur in areas with high levels of tectonic activity (e.g., volcanic regions, fault zones), which are the same areas in which geothermal resources occur; therefore, it is difficult to discern between power plant-induced and naturally occurring seismicity and subsidence. Drilling deep into the earth's crust to access high-temperature geothermal resources and subsequent re-injection of fluid into the geothermal reservoir may result in microearthquakes, which are generally below magnitude 2-3 on the Richter scale. These microearthquakes are typically centered on the injection site and are too low to be noticed by humans (Kagel 2007).

Land Use. Geothermal power projects require less ground disturbance than almost any other energy source, typically from about 0.2 to 0.5 acres per MW; however, geothermal plants must be built where the resource is since the steam cannot be piped long distances without significant heat loss. This results in a highly secure and predictable fuel supply and some inflexibility in siting. It may also result in a long interconnection requirement to reach a transmission system.

Because of the minimal ground disturbance required, impacts to biological resources and cultural resources would likely be minimized compared to the Calico Solar.

Reliability. Geothermal facilities may achieve a 95% or higher availability (CEC 2003). Because the geothermal steam is available throughout the day, geothermal facilities provide an adequate level of reliability throughout the entire day.

Rationale for Elimination

Geothermal generation is a commercially available technology and is important for California's renewable energy future because it provides baseload power that is available 24 hours a day. It also can be developed with substantially less ground disturbance than that needed for the Calico Solar Project, so impacts related to biological and cultural resources, water and soils resources, and traffic/transportation would reduced. However, despite the encouragement provided by Renewable Portfolio Standard targets and ARRA funding, few new projects have been proposed and no geothermal projects are included on the Renewable Energy Action Team list of projects requesting ARRA funds. Therefore, while the technology is clearly feasible and additional development is expected, the technology is not retained for detailed analysis in this SA/DEIS

Biomass Energy

Electricity can be generated by burning organic fuels in a boiler to produce steam, which then turns a turbine; this is biomass generation. Biomass can also be converted into a fuel gas such as methane and burned to generate power. Wood is the most commonly

used biomass for power generation. Major biomass fuels include forestry and mill wastes, agricultural field crop and food processing wastes, and construction and urban wood wastes. Several techniques are used to convert these fuels to electricity, including direct combustion, gasification, and anaerobic fermentation. Biomass facilities do not require the extensive amount of land required by the other renewable energy sources discussed, but they generate much smaller amounts of electricity.

Currently, nearly 19% of the state's renewable electricity derives from biomass and waste-to-energy sources (CEC 2007). Most biomass plant capacities are in the 3- to 10-MW range and typically operate as baseload capacity. The average size of a sales generation biomass plant is 21 MW (CBEA 2008). Unlike other renewable sources, the locational flexibility of biomass facilities would reduce the need for substantial transmission investments. Solid fuel biomass (555 MW) makes up about 1.75% of the state's electricity, and landfill methane gas generation (260 MW) makes up about 0.75%. Existing landfills not now producing electricity from gas could add a maximum of about 170 MW of new generation capacity (CBEA 2008).

Environmental Assessment. Generally, small amounts of land are required for biomass power facilities; however, a biomass facility should be sited near a relatively large source of biomass to minimize the cost of bringing the biomass waste to the facility.

Operational noise impacts may be a concern, originating from truck engines as a result hauling operations coming from and going to the facility repeatedly on a daily basis. Other operations of the biomass facilities, while internal to the main structure, can result in increased noise due to the material grinding equipment.

The emissions due to biomass fuel-fired power plant operation are generally unavoidable. Direct impacts of criteria pollutants could cause or contribute to a violation of the ambient air quality standards. Significant impacts can potentially occur for PM10 and ozone because emissions of particulate matter and precursors and ozone precursors could contribute to existing violations of the standards for those criteria pollutants. Biomass/biogas facility emissions could also adversely affect visibility and vegetation in federal Class I areas or state wilderness areas as a result of significantly deteriorating air quality related values in the wilderness areas. Toxic air contaminants from routine operation would also cause health risks that could locally adversely affect sensitive receptors.

Rationale for Elimination

Most biomass facilities produce only small amounts of electricity (in the range of 3 to 10 MW) and so could not meet the project objectives. Biomass facilities also generate significant air emissions and require numerous truck deliveries to supply the plants with the biomass waste materials. Also, in waste-to-energy facilities, there is some concern regarding the emission of toxic chemicals, such as dioxin, and the disposal of the toxic ash that results from biomass burning. Therefore, this technology is not analyzed in detail in this SA/DEIS as an alternative to the Calico Solar Project.

Tidal Energy

The oldest technology to harness tidal power for the generation of electricity involves building a dam, known as a *barrage*, across a bay or estuary that has large differences in elevation between high and low tides. Water retained behind a dam at high tide generates a power head sufficient to generate electricity as the tide ebbs and water released from within the dam turns conventional turbines.

Certain coastal regions experience higher tides than others. This is a result of the amplification of tides caused by local geographical features such as bays and inlets. In order to produce practical amounts of power for tidal barrages, a difference between high and low tides of at least 5 meters is required. There are about 40 sites around the world with this magnitude of tidal range. The higher the tides, the more electricity can be generated from a given site and the lower the cost of electricity produced. Worldwide, existing power plants include a 240-MW plant in France, a 20-MW plant in Nova Scotia, and a 0.5-MW plant in Russia (EPRI 2006).

Tidal Fences

Tidal fences are effectively barrages that completely block a channel. If deployed across the mouth of an estuary, they can be very environmentally destructive. However, in the 1990s, their deployment in channels between small islands or in straights between the mainland and islands has increasingly been considered a viable option for generation of large amounts of electricity.

The advantage of a tidal fence is that all the electrical equipment (generators and transformers) can be kept high above the water. Also, by decreasing the cross-section of the channel, current velocity through the turbines is significantly increased.

The United Kingdom is currently considering the feasibility of tidal energy across the Bristol Channel. The feasibility study began with the consideration of the Severn tidal barrage. The barrage would work similarly to a dam which generates hydro electric power by holding water back before it is allowed to flow at speed through a pipe at the base of the dam to drive the turbines (BBC 2007). Since then, alternative tidal projects have been proposed, including a tidal fence that would allow shipping to move freely and keep ports at Cardiff and Bristol open (BBC 2008). The results of the feasibility study are expected to be published in 2010; however, preliminary results from the Sustainable Development Commission confirmed the potential of the huge Severn tidal range to generate approximately 5% of United Kingdom's electricity (BIS 2009).

Tidal Turbines

Tidal turbines are the chief competition to the tidal fence. Looking like an underwater wind turbine, they offer a number of advantages over the tidal fence. They are less disruptive to wildlife, allow small boats to continue to use the area, and have much lower material requirements than the fence.

Tidal turbines function well where coastal currents run at 2 to 2.5 meters per second (slower currents tend to be uneconomic while larger ones stress the equipment). Such currents provide an energy density four times greater than air, meaning that a 15-meter-

diameter turbine will generate as much energy as a 60-meter-diameter windmill. In addition, tidal currents are both predictable and reliable, a feature which gives them an advantage over both wind and solar systems. The tidal turbine also offers significant environmental advantages over wind and solar systems; the majority of the assembly is hidden below the waterline, and all cabling is along the sea bed.

There are many sites around the world where tidal turbines could be effectively installed. The ideal site is close to shore (within 1 kilometer) in water depths of about 20 to 30 meters. In April 2007, the first major tidal-power project was installed in the United States off New York City's Roosevelt Island (Fairley 2007). The Roosevelt Island Tidal Energy (RITE) project completed the Phase 2 Demonstration at the end of 2008. This phase included operating six full-scale turbines and resulted in 70 MW hours of energy delivered to two end users (Verdant 2009). Phase 3 of the RITE project is currently underway, and Verdant Power applied to the Federal Energy Regulatory Commission for a pilot license in November 2008. If granted, this license would allow Verdant Power to build out the RITE Project in the east channel of the East River to a 30-turbine 1 MW pilot project and to commercially deliver the energy generated by the field (Verdant 2009).

Turbines such as those used in New York City use in-flow turbines, thereby lessening the environmental impacts. A study conducted in 2006, *System Level Design*, *Performance, Cost and Economic Assessment – San Francisco Tidal In-Stream Power Plant*, concluded that a tidal plant located under the Golden Gate Bridge could create approximately 35 MW of power with no significant impacts to the environment and recommended further research and development into both ocean energy technology and a pilot project in San Francisco (EPRI 2006a).

Environmental Assessment. Tidal technologies, especially tidal fences, have the potential to cause significant biological impacts, especially to marine species and habitats. Fish could be caught in the unit's fins by the sudden drop in pressure near the unit. The passageways, more than 15 feet high and probably sitting on a bay floor, could squeeze out marine life that lives there or alter the tidal flow, sediment build-up, and the ecosystem in general. Even the in-flow turbines can have adverse impacts on marine systems. The in-flow turbines off New York City must undergo environmental monitoring for 18 months to ensure the turbines will not create adverse impacts to the river's marine wildlife. Also, depending on the location of the tidal technology, commercial shipping could be disrupted during construction.

The reduced tidal range (difference between high and low water levels) resulting from tidal energy generation can destroy inter-tidal habitat used by wading birds. Sediment trapped behind the barrage could also reduce the volume of the estuary over time.

Rationale for Elimination

Tidal fence technology is a commercially available technology in Europe, although limited to areas that are adjacent to a body of water with a large difference between high and low tides, and it creates significant environmental impacts to ocean ecosystems. In-flow tidal turbines are a relatively new technology and are not considered an alternative to the Calico Solar Project because they are an unproven technology at the scale that would be required to replace the proposed project.

Additionally, the environmental impacts of tidal turbines are still under review, as demonstrated by the pilot project under continued environmental monitoring in New York. Therefore, this technology is not analyzed in detail in this SA/DEIS as an alternative to the Calico Solar Project.

Wave Energy

Wave power technologies have used for nearly 30 years. Setbacks and a general lack of confidence have contributed to slow progress towards proven devices that would have a good probability of becoming commercial sources of electrical power.

The highest energy waves are concentrated off the western coasts in the 40° to 60° latitude range north and south. The power in the wave fronts varies in these areas between 30 and 70 kilowatts per meter (kW/m) with peaks to 100 kW/m in the Atlantic southwest of Ireland, the Southern Ocean and off Cape Horn. Many wave energy devices are still in the research and development stage and would require large amounts of capital to get started. Additional costs from permitting and environmental assessments also make wave energy problematic (WEC 2007). Nonetheless, wave energy is likely to increase in use within the next 5 to 10 years.

The total power of waves breaking on the world's coastlines is estimated at 2 to 3 million MW. In favorable locations, wave energy density can average 65 MW per mile of coastline. Three approaches to capturing wave energy are:

- **Floats or Pitching Devices.** These devices generate electricity from the bobbing or pitching action of a floating object. The object can be mounted to a floating raft or to a device fixed on the ocean floor.
- Oscillating Water Columns. These devices generate electricity from the wavedriven rise and fall of water in a cylindrical shaft. The rising and falling water column drives air into and out of the top of the shaft, powering an air-driven turbine.
- **Wave Surge or Focusing Devices.** These shoreline devices, also called tapered channel or tapchan systems, rely on a shore-mounted structure to channel and concentrate the waves, driving them into an elevated reservoir. Water flow out of this reservoir is used to generate electricity, using standard hydropower technologies.

In December 2007, PG&E signed a power purchase agreement with Finavera Renewables, which had planned to operate a wave farm approximately 2.5 miles off the coast of Eureka, California. The agreement was for 2 MW of power beginning in 2012. On October 16, 2008, the California Public Utilities Commission rejected PG&E's request for approval of a renewable resource procurement contract with Finavera Renewables because, among other reasons, the CPUC concluded the project had not been shown to be viable. As stated in that decision, there is significant uncertainty surrounding wave technology and the wave energy industry is at a beginning stage (CPUC 2008). The CPUC did authorize up to \$4.8 million for PG&E to undertake its WaveConnect project in Decision D.09-01-036. WaveConnect is designed to document the feasibility of a facility that converts wave energy into electricity by using wave energy conversion (WEC) devices in the open ocean adjacent to PG&E's service territory.

In January 2010, the California State Lands Commission and the Federal Energy Regulatory Commission issued a Request for Statements of Interest to prepare an environmental document for the PG&E WaveConnect project discussed above. PG&E has selected a wave energy project siting area that is between 2.5 and 3.0 nautical miles (nm) from the shore in Humboldt County. WaveConnect consists of: (1) wave energy converters (WECs) including multi-point catenary moorings and anchors; (2) marker buoys, navigation lights, and environmental monitoring instruments; (3) subsea electrical cables extending on-shore to (4) land-based power conditioning equipment; (5) an above-ground transmission line and interconnection to the electrical grid; (6) data acquisition and telemetry equipment; and (7) security and safety equipment.

Environmental Assessment. The environmental impacts of wave power have yet to be fully analyzed. A recent study published by the U.S. Department of Commerce and National Oceanic and Atmospheric Administration listed a number of potentially significant environmental impacts created by wave power (Boehlert 2008). These include (Boehlert 2008):

- Significant reduction to waves with possible effects to beaches (e.g. changes to sediment transport processes).
- The use of buoys may have positive effects on forage fish species, which in turn could attract larger predators. Structures need to be designed to reduce the potential entanglement of larger predators, especially marine turtle species.
- Modifications to water circulation and currents may result in changes to larval distribution and sediment transport.
- Wave energy development may affect community structures for fish and fisheries.
- Lighting and above-water structures may result in marine bird attraction and collisions and may alter food webs and beach processes.
- A diversity of concerns would arise regarding marine mammals including entanglement issues.
- Energy-absorbing structures may affect numerous receptors and should avoid sensitive habitats.
- Chemicals used in the process must be addressed both for spills and for a continuous release such as in fouling paints.
- New hard structures and lighting may break loose and increase debris accumulation.
- Impacts on fish and marine mammals caused by noise coming from the buoys should be understood and mitigated.
- Electromagnetic effects may affect feeding or orientation and should be better understood.
- Impact thresholds need to be established. As projects scale up in location or implementation, new risks may become evident.

Rationale for Elimination

Wave energy is new and may not be technologically feasible; as stated above, PG&E is proposing to sponsor a project to test the feasibility of harnessing wave energy. Additionally, wave power must be located where waves are consistently strong; even then, the production of power depends on the size of waves, which result in large differences in the amount of energy produced. Wave technology is not considered an alternative to the Calico Solar Project because is an unproven technology at the scale that would be required to replace the proposed project and because it may also result in substantial adverse environmental impacts. Therefore, this technology is not analyzed in detail in this SA/DEIS as an alternative to the Calico Solar Project.

B.2.8.4 ALTERNATIVE METHODS OF GENERATING OR CONSERVING ELECTRICITY

Nonrenewable generation technologies that require use of natural gas, coal, or nuclear energy would not achieve the key project objective for the proposed Calico Solar Project to provide clean, renewable, solar-powered electricity and to assist Southern California Edison in meeting its obligations under California's Renewable Portfolio Standard Program.

While these generation technologies would not achieve this key objective, they are described briefly in this section to present this information to the public and decision makers. Conservation and demand-side management are also briefly addressed in this section.

The following topics were considered in this analysis:

- natural gas
- coal
- nuclear energy
- conservation and demand-side management

Of the three nonrenewable generation alternatives (natural gas, coal, and nuclear), only natural gas-fired power plants would be viable alternatives within California. However, gas-fired plants would fail to meet a major project objective to construct and operate a renewable power generating facility in California capable of selling competitively priced renewable energy consistent with the needs of California utilities and would therefore not achieve the purpose and need of the project. Because these alternatives would not support renewable power generation within California, and could have significant environmental impacts of their own, they were eliminated from further consideration.

None of these non-renewable energy technologies would meet the BLM's purpose and need, which is to approve, modify, or deny the applicant's request for a right-of-way. These technologies would be too great a departure from the application to be considered a modification of the applicant's proposal

Natural Gas Generation

Natural gas power generation accounts for approximately 22% of all the energy used in the United States and comprises 40% of the power generated in California (CEC 2007). Natural gas power plants typically consist of combustion turbine generators, heat recovery steam generators, a steam turbine generator, wet or dry cooling towers, and associated support equipment. An interconnection with a natural gas pipeline, a water supply, and electric transmission are also required.

A gas-fired power plant generating 850 MW would generally require less than 90 acres of land.

Environmental Assessment. Natural gas power plants may result in numerous adverse environmental impacts such as the following.

- Overall air quality impacts would increase because natural gas-fired power plants
 can contribute to local violations of the PM10 and ozone air quality standards, and
 operational emissions could result in toxic air contaminants that could adversely
 affect sensitive receptors. Net increases in greenhouse gas emissions due to natural
 gas-firing in the conventional power plants would also be substantial.
- Environmental justice may be a concern. Gas-fired power plants tend to be located in developed urban areas that are zoned for heavy industry. In some instances, lowincome and minority populations are also located in such areas.
- To avoid adverse land use impacts, natural gas-fired power plants must be consistent with local jurisdictions' zoning.
- Several hazardous materials, including regulated substances (aqueous ammonia, hydrogen, and sulfuric acid), would be stored at a natural gas power plant during operation. Aqueous ammonia would be stored in amounts above the threshold quantity during the final stages of construction, initial start-up, and operations phases. Transport of hazardous materials during power plant operation includes delivery of aqueous ammonia and removal of wastes. During operation, the aqueous ammonia transporter would be required to obtain a Hazardous Material Transportation License in accordance with California Vehicle Code Section 32105 and would be required to follow appropriate safety procedures and routes.
- Cultural impacts can be severe depending on the power plant siting; however, because natural gas power plants require substantially fewer acres per MW of power generated, impacts to cultural resources would be expected to be fewer than with solar facilities.
- Power plant siting may result in the permanent conversion of designated farmland to non-agricultural uses. However, because natural gas power plants require substantially fewer acres per MW of power generated, impacts to designated farmlands would be expected to be less than with solar facilities.
- Visual impacts may occur with natural gas power plants because they introduce large structures with industrial character. The most prominent structures are frequently the cooling towers, which may reach 100 feet tall, and the power plant stacks, which may reach over 100 feet tall. Visible plumes from the cooling tower would also potentially occur.

Rationale for Elimination

Although natural gas generation is clearly a viable technology, it is not a renewable technology, so it would not attain the objective of generating renewable power meeting California's renewable energy needs. The air quality impacts of gas-fired plants include greenhouse gases and are one major reason that California's Renewable Portfolio Standard was developed. Therefore, this alternative is not considered in detail as an alternative to the Calico Solar Project and is not analyzed further in this SA/EIS.

Coal Generation

Coal-fired electric generating plants are the cornerstone of America's electric power generation system. Traditional coal-fired plants generate large amounts of greenhouse gases. New clean coal technology includes a variety of energy processes that reduce air emissions and other pollutants from coal-burning power plants. The Clean Coal Power Initiative is providing government co-financing for new coal technologies that help utilities meet the Clear Skies Initiative to cut sulfur, nitrogen, and mercury pollutants by nearly 70% by 2018. The Clean Coal Power Initiative is now focusing on developing projects that use carbon sequestration technologies and/or beneficial reuse of carbon dioxide (DOE 2008). In 2009, Hydrogen Energy California received a DOE grant to advance a full-scale demonstration project. However, these technologies are not yet in use.

In 2006, approximately 15.7% of the energy used in California came from coal fired sources; 38% of this was generated in state, and 62% was imported (CEC 2007). The in-state coal-fired generation includes electricity generated from out-of-state, coal-fired power plants owned by and reported by California utilities (CEC 2007). In 2006, California enacted Senate Bill 1368 (Perata, Chapter 598, Statutes of 2006), which prohibits utilities from making long-term commitments for electricity generated from plants that create more carbon dioxide (CO₂) than clean-burning natural gas plants (CEC 2007).

Environmental Assessment. Coal-fired power plants may also result in numerous adverse environmental impacts such as the following.

- Overall, air quality impacts would increase because coal-fired power plants contribute carbon dioxide, sulfur dioxide, nitrogen oxides, mercury, and fly ash (USEPA 2008a). Mining, cleaning, and transporting coal to the power plants generates additional emissions. Average per megawatt hour emissions of a coal-fired power plant are 2,249 pounds of carbon dioxide, 13 pounds of sulfur dioxide and 6 pounds of nitrogen oxides (EPA 2008a). Net increases in greenhouse gas emissions due to coal-firing in conventional power plants would be significant.
- Health risks associated with power plants have also been documented, including
 problems associated with exposure to fine particle pollution or soot, an increase in
 asthma, and an increase in non-fatal heart attacks.
- Large quantities of water are generally required to produce steam and for cooling. When coal-fired power plants use water from a lake or river, fish or other aquatic life can be adversely impacted (EPA 2008).

Rationale for Elimination

Although coal generation is a viable technology, it is not a renewable technology, so it would not attain the objective of generating renewable power meeting California's renewable energy needs. Existing technology for coal-fired plants results in high greenhouse gas emissions. Therefore, coal generation was eliminated from detailed analysis.

Nuclear Energy

Due to environmental and safety concerns, California law currently prohibits the construction of new nuclear power plants in the state until the California Energy Commission finds that the federal government has approved and there exists a demonstrated technology for the permanent disposal of spent fuel from these facilities (CEC 2006). In June 1976, California enacted legislation directing the Energy Commission to perform an independent investigation of the nuclear fuel cycle. This investigation was to assess whether the technology to reprocess nuclear fuel rods or to permanently dispose of high-level nuclear waste had been demonstrated and approved and was operational (Public Resources Code 25524.1 (a) (1), 25524.1 (b), and 25524.2 (a)). After extensive public hearings, the Energy Commission determined that it could not make the requisite affirmative findings concerning either reprocessing of nuclear fuel or disposal of high-level waste as documented in the *Status of Nuclear Fuel Reprocessing, Spent Fuel Storage and High-level Waste Disposal*, Energy Commission publication P102-78-001 (January 1978.) As a result, the development of new nuclear energy facilities in California was prohibited by law.

It has been more than 25 years since the last comprehensive Energy Commission assessment of nuclear power issues. The *Nuclear Power in California: 2007 Status Report* (October 2007) provides a detailed description of the current nuclear waste issues and their implications for California. This was prepared as part of the development of the Energy Commission's *2007 Integrated Energy Policy Report* (CEC 2007a).

Rationale for Elimination

The permitting of new nuclear facilities in California is currently illegal, so this technology is infeasible and is not considered further in this PSA/EIS.

Conservation and Demand-Side Management

Conservation and demand-side management consist of a variety of approaches to reduction of electricity use, including energy efficiency and conservation, building and appliance standards, and load management and fuel substitution. In 2005 the Energy Commission and CPUC's Energy Action Plan II declared cost effective energy efficiency as the resource of first choice for meeting California's energy needs. The Energy Commission noted that energy efficiency has helped flatten the state's per capita electricity use and saved consumers more than \$56 billion since 1978 (CPUC 2008). The investor-owned utilities' 2006-2008 efficiency portfolio marks the single-largest energy efficiency campaign in U.S. history, with a \$2 billion investment by California's energy ratepayers (CPUC 2008). However, with population growth, increasing demand

for energy, and the need to reduce greenhouse gases, there is a greater need for energy efficiency.

The CPUC, with support from the Governor's Office, the Energy Commission, and the California Air Resources Board, among others, adopted the *California Long-Term Energy Efficiency Strategy Plan for 2009 to 2020* (CPUC September 2008). The plan is a framework for all sectors in California including industry, agriculture, large and small businesses, and households. Major goals of the plan include:

- All new residential construction will be zero net energy by 2020;
- All new commercial construction will be zero net energy by 2030;
- Heating, ventilation, and air conditioning industries will be re-shaped to deliver maximum performance systems;
- Eligible low-income customers will be able to participate in the Low Income Energy Efficiency program and will be provided with cost-effective energy efficiency measures in their residences by 2020.

In addition to the concept of zero net energy, California is discussing the importance of net zero peak energy use, meaning buildings do not use more energy during peak energy use times and net zero carbon meaning the building generates more zerocarbon energy onsite than it uses in an average year.

Rationale for Elimination

Conservation and demand-side management are important for California's energy future and cost effective energy efficiency is considered as the resource of first choice for meeting California's energy needs. However, with population growth and increasing demand for energy, conservation and demand-management alone are not sufficient to address all of California's energy needs. Additionally, it will not provide the renewable energy required to meet the California Renewable Portfolio Standard requirements, so technologies, like solar thermal generation, would be required. Therefore, they are not analyzed in detail in this SA/EIS as an alternative to the Solar One project.

B.2.9 CONCLUSIONS OF ALTERNATIVES ANALYSIS

In this analysis of the Calico Solar Project, 24 alternatives to the proposed Calico Solar Project were developed and evaluated. These include six alternative sites, solar and renewable technologies, generation technologies using different fuels, conservation/demand-side management, and a Reduced Acreage Alternative and an Avoidance of Donated and Acquired Lands Alternative. Of the 24 alternatives, two alternatives were determined to be feasible by the Bureau of Land Management (BLM) and the Energy Commission and have the potential to result in reduced impacts in comparison with the proposed project: the Reduced Acreage Alternative and the Avoidance of Donated and Acquired Land Alternative. Additionally the BLM and Energy Commission considered the No Project/No Action alternative.

One site alternatives are evaluated in detail by the Energy Commission and evaluated in this SA/DEIS under the California Environmental Quality Act (CEQA) only: the Private Lands Alternative site. While the impacts of this site would be similar to those of the

proposed site in many resource elements, the alternative site is likely to have less severe cultural impacts, visual impacts, and would also have reduced impacts to biological resources.

All site alternatives are considered unreasonable by the BLM because they would not meet BLM's Purpose and Need which is to respond to the applicant's request for a right-of-way by granting, granting a modified, or not granting the right of way, or are otherwise unreasonable alternatives under NEPA as discussed above.

Alternative solar thermal technologies (solar trough, solar power tower, utility scale solar photovoltaics, and linear Fresnel) were also evaluated. As compared with the proposed Calico Solar Project, these technologies would not substantially change the severity of visual, biological resources and cultural resources impacts, although the land requirements vary among the technologies. Rooftop solar PV facilities would require extensive acreage although it would minimize the need for undisturbed or vacant land. However, increased deployment of rooftop solar PV faces challenges in manufacturing capacity, cost, and policy implementation. These alternatives also do not meet the BLM's purpose and need because they would be too great a departure from the application to be considered a modification of the application.

Other generation technologies (wind, geothermal, biomass, tidal, wave, natural gas, and nuclear) were also examined as possible alternatives to the proposed Calico Solar Project. These technologies would either be infeasible at the scale of the Calico Solar Project, or would not eliminate substantial adverse impacts caused by the Calico Solar Project without creating their own substantial adverse impacts in other locations. These alternatives also do not meet the BLM's purpose and need because they would be too great a departure from the application to be considered a modification of the application. A natural gas plant would contribute to greenhouse gas emissions and would not meet the project's renewable generation objective. Construction of new nuclear power plants is currently prohibited under California law.

Conservation and demand side management programs would likely not meet the state's growing electricity needs that could be served by the Calico Solar Project. In addition, these programs would not provide the renewable energy required to meet the California Renewable Portfolio Standard requirements.

CEC Staff also concludes that the No Project/No Action alternative is not superior to the proposed project. This alternative would likely delay development of renewable resources or shift renewable development to other similar areas, and would lead to increased operation of existing power plants that use non-renewable technologies.

The Reduced Acreage Alternative and Avoidance of Donated and Acquired Lands Alternative would substantially reduce impacts in comparison to the proposed project. These alternatives would meet the project objectives, but because they would reduce the generation capacity, may not attain the purpose and need for the project.

B.2.10 REFERENCES

- AWEA 2008—American Wind Energy Association. 2004. http://www.awea.org Accessed November, 2008.
- BLM 1998—Bureau of Land Management. 1998. Surface Management Status Desert Access Guide. California Desert District: Borrego Valley.
- BLM 1998a—Bureau of Land Management. 1998. Surface Management Status Desert Access Guide. California Desert District: El Centro.
- BLM 1999—Bureau of Land Management. 1999. The California Desert Conservation Area Plan 1980 as amended. http://www.blm.gov/ca/st/en/prog/planning.1.html Accessed November, 2008.
- BLM 2002—Bureau of Land Management. 2002. California Desert Conservation Area Plan Amendment for the Western Colorado Desert Route of Travel Designation Environmental Assessment.
 http://www.blm.gov/ca/news/pdfs/weco_2002/weco2002.pdf Accessed December 11, 2008.
- BLM 2005a—Bureau of Land Management. 2005. Final Programmatic Environmental Impact Statement on Wind Energy Development on BLM-Administered Lands in the Western United States. June.
- BLM 2008—Bureau of Land Management. 2008. Imperial Sand Dunes Recreation Area Management Plan Scoping Report.
 http://www.blm.gov/pgdata/etc/medialib/blm/ca/pdf/elcentro/planning/2008/isdra.
 Par.97215.File.dat/ISDRA_Scoping_Report.pdf> Accessed September 2009.
- BLM 2009—Bureau of Land Management. 2009. Geocommunicator. http://www.geocommunicator.gov/blmMap/Map.jsp?MAP=Energy Accessed January 29, 2009.
- BLM 2009b—Bureau of Land Management. 2009. California Renewable Energy Summary Statistics as of August 2009. http://www.blm.gov/ca/st/en/prog/energy/solar.html Accessed September 2009.
- BLM 2009c—Bureau of Land Management. 2009. Solar Energy Application CDD Updated 02/09.
- BLM 2009d—Bureau of Land Management. 2009. Solar Energy Development Programmatic EIS Solar Energy Study Area Maps. http://www.solareis.anl.gov/news/index.cfm#SESAMaps Accessed September 2009.
- BLM 2009e—Bureau of Land Management. 2009. Barstow Field Office Off-Highway Vehicle Riding. http://www.blm.gov/ca/st/en/fo/barstow/ohvinfo.html Accessed November 2009.

- Boehlert, G.W, G.R. McMurray, and C.E. Tortorini (editors). 2008. Ecological effects of wave energy in the Pacific Northwest. U.S. Dept. Commerce, NOAA Tech. Memo. NMFS-F/SPO-92.
- Caltrans 2002—2002 Imperial County Transportation Plan Highway Element. http://www.dot.ca.gov/dist11/departments/planning/pdfs/02_IC_TransportationPlan.PDF Accessed September, 2009.
- Cannon 2008—Cannon Solar Partners, LLC. 2008. Solar Energy Plan of Development. 10/2/2008.
- Carrizo 2007—Carrizo Energy, 2007. Application for Certification (07-AFC-8) for the Carrizo Energy Solar Farm. Submitted to the California Energy Commission 10/25/07.
- CBEA 2006—California Biomass Energy Alliance. 2006. Bioenergy Plan for California. http://www.calbiomass.org/technical.htm Accessed April 2008.
- CDFG 2009—California Department of Fish and Game. BIOS Public Viewer. http://imaps.dfg.ca.gov/viewers/biospublic/app.asp Accessed November 2009.
- CEC 2003—California Energy Commission. 2004. Final Staff Assessment Salton Sea Geothermal Unit #6 Power Project (02-AFC-2).
- CEC 2005—California Energy Commission. 2005. California Geothermal Resources. CEC-500-2005-070. http://www.energy.ca.gov/2005publications/CEC-500-2005-070/CEC-500-2005-070.PDF> Accessed April, 2008.
- CEC 2006—California Energy Commission. 2006. Nuclear Energy in California. http://www.energy.ca.gov/nuclear/california.html Accessed April, 2008.
- CEC 2007—California Energy Commission. 2007. 2007 Integrated Energy Report. CEC-100-2007-008-CTF.
- CEC 2007a—California Energy Commission. 2007. Nuclear Power in California: 2007 Status Report.
- CEC 2008—California Energy Commission. 2008. Geothermal Energy in California. http://www.energy.ca.gov/geothermal/> Accessed November, 2008.
- CEC 2008a—California Energy Commission. 2008. California Concentrating Solar Power Prospects. http://www.energy.ca.gov/maps/Solar_Resource_Potential.pdf Accessed July, 2009.
- CEQ Forty Questions, 1A. 2008. Accessed at: http://www.nepa.gov/nepa/regs/40/1-10.HTM#1 November.

- CEQANET 2009—CEQAnet Database. http://www.ceqanet.ca.gov/ProjDocList.asp?ProjectPK=595797 Accessed March 19, 2009.
- CERES 2009—California Environmental The Colorado Desert An Overview. http://www.ceres.ca.gov/geo_area/bioregions/Colorado_Desert/about.html Accessed July 2009.
- CPUC 2007—California Public Utilities Commission. 2007. San Diego Gas & Electric Company's Sunrise Powerlink Project Public Scoping Report, Part 2. Section D-2 Part 7, Castle Eurasia Corporation/Zen Media Corporation. http://www.cpuc.ca.gov/environment/info/aspen/sunrise/toc-scoping2.htm Accessed July 2009.
- CPUC 2008—California Public Utilities Commission. 2008. Energy Division Resolution E-4196. http://docs.cpuc.ca.gov/Published/Comment_resolution/90830.htm Accessed November, 2008.
- CPUC 2008a—California Public Utilities Commission. 2008. California Long Term Energy Efficiency Strategy Plan. http://www.californiaenergyefficiency.com/docs/EEStrategicPlan.pdf Accessed November, 2008.
- CPUC 2008b—California Public Utilities Commission. 2008. Final Environmental Impact Report/Environmental Impact Statement and Proposed Land Use Amendment Sunrise Powerlink Project. http://www.cpuc.ca.gov/environment/info/aspen/sunrise/toc-feir.htm Accessed July, 2009.
- CPUC 2009—California Public Utilities Commission. 2009. California Solar Initiative Annual Program Assessment to the Legislature June 2009. http://www.cpuc.ca.gov/PUC/energy/Solar/apa09.htm Accessed September 2009.
- DFG 2009—Department of Fish and Game. 2009. Camp Cady Wildlife Area San Bernardino County. < http://www.dfg.ca.gov/lands/wa/region6/campcady.html> Accessed May, 2009.
- DOC 2006—Department of Conservation. 2006. Division of Land Resource Protection. San Bernardino County Important Farmland Data Availability. PDF Map, 2006. http://redirect.conservation.ca.gov/DLRP/fmmp/county_info_results.asp Accessed July, 2009.
- DOC 2008—Department of Conservation. 2008. Division of Land Resource Protection. San Bernardino County Important Farmland Data Availability. PDF Map of Subvention2008Desert. < ftp://ftp.consrv.ca.gov/pub/dlrp/WA/Map%20and%20PDF/San%20Bernardino/>

Accessed November, 2009.

- DOE 2008—Department of Energy. 2008. Clean Coal Technology & the President's Clean Coal Power Initiative.
 http://fossil.energy.gov/programs/powersystems/cleancoal/ Accessed November, 2008.
- EERE 2008—Energy Efficiency and Renewable Energy. 2008. Annual Report on U.S. Wind Power Installation, Cost, and Performance Trends: 2008.
- Envirostor 2009—Department of Toxic Substances Control Envirostor Database. http://www.envirostor.dtsc.ca.gov/public/map.asp?global_id=&x=-119.13574218 75&y=37.82280243352756&zl=5&ms=640,480&mt=m&findaddress=True&city=E L%20CENTRO&zip=&county=IMPERIAL&federal_superfund=true&state_respon se=true&voluntary_cleanup=true&school_cleanup=true&corrective_action=true& permit site=true&permit and ca site=true> Accessed August 2009.
- EPRI 2006—Electric Power Research Institute. 2006. North America Tidal In-Stream Energy Conversion Technology Feasibility Study. EPRI TP-008-NA http://oceanenergy.epri.com/attachments/streamenergy/reports/008_Summary_Tidal_Report_06-10-06.pdf Accessed April, 2008.
- EPRI 2006a—Electric Power Research Institute. 2006. System Level Design,
 Performance, Cost and Economic Assessment San Francisco Tidal In-Stream
 Power Plant.
- Fairley, Peter. 2007. Tidal Turbines Help Light Up Manhattan. http://www.technologyreview.com/energy/18567/page2/. Accessed November, 2008.
- FEMA 2009—Federal Emergency Management Agency. Flood Map Viewer. https://hazards.fema.gov/ Accessed November 2009.
- FPS 2009—Florida Power & Light. 2009. DeSoto Next Generation Solar Energy Center FAQs. http://www.fpl.com/environment/solar/desoto_faq.shtml Accessed November 2009.
- FS 2008—US Forest Service. 2008. BLM Imperial Sand Dunes Recreation Area Non-Commercial, Individual, Special Permit Adjustment Proposal. http://www.fs.fed.us/r5/passes/rrac/meetings/january2008/blm4.php Accessed September 2009.
- GEA 2007—Geothermal Energy Association. 2007. A Guide to Geothermal Energy and the Environment. http://www.geo-energy.org/publications/reports/Environmental%20Guide.pdf Accessed November, 2008.
- IID 2008—Imperial Irrigation District. 2008. Surplus Land Sale and Border Property Ranch Detail 072208. http://www.iid.com/Operations/SurplusLandSale Accessed January 29, 2009.

- IID 2009b—Imperial Irrigation District. 2009. All American Canal Lining Project. http://www.iid.com/Water_Index.php?pid=64 Accessed September, 2009.
- IID 2009c—Imperial Irrigation District. 2009. http://www.iid.com/About/GeneralHistory Accessed September, 2009.
- Imperial County 1993. General Plan EIR. < http://www.icpds.com/?pid=829> Accessed September 209.
- Imperial County 2009. Agriculture Commission 2008 Annual Agriculture Crop and Livestock Report for Imperial County Agriculture. < http://imperialcounty.net/ag/Crop%20&%20Livestock%20Reports/Crop%20&%20Livestock%20Report%202008.pdf> Accessed August 2009.
- Imperial County 2009a. Joint Resolution of the Imperial Irrigation District and County of Imperial for the Creation of an Imperial Valley Renewable Energy Development Program. < http://www.co.imperial.ca.us/supervisors-agendas/2009/RESOLUTIONS/029%20CEO.pdf> Accessed August 2009.
- Nevada SolarOne. 2008. http://www.nevadasolarone.net/the-plant Accessed November 11, 2008.
- NPS 2009—National Park Service Land & Water Conservation Fund Compliance Responsibilities and Legal Protection.
 http://www.nps.gov/ncrc/programs/lwcf/protect.html. Accessed November 2009.
- NRDC 2008a—Natural Resources Defense Council. 2008. Energy Facts: Solar Trough. http://www.energy.ca.gov/reti/steering/2008-06-18_meeting/SOLAR_FS-Solar_Trough.pdf Accessed: September, 2008.
- NRDC 2008b—Natural Resources Defense Council. 2008. Energy Facts: Compact Linear Fresnel Reflector.
 http://www.energy.ca.gov/reti/steering/2008-06-18_meeting/SOLAR_FS-Compact_Linear_Fresnel_Reflector.pdf Accessed September, 2008.
- NRDC 2008c—Natural Resources Defense Council. 2008. Energy Facts: Utility-Scale Photovoltaic (PV). http://www.energy.ca.gov/reti/steering/2008-06-18_meeting/SOLAR_FS-Utility-Scale Photovoltaic.pdf> Accessed October, 2008.

- Osborne, Peter 2000. Electricity from the Sea. Originally published in September 1998, web version updated in July 2000. http://www.fujitaresearch.com/reports/tidalpower.html Accessed November, 2008.
- Powers 2007. San Diego Smart Energy 2020: The 21st Century Alternative. Prepared by: E-Tech International, Santa Fe, New Mexico. October 2007.
- RETI 2008—Renewable Energy Transmission Initiative. 2008. RETI Phase 1B Resource Maps: CREZ Map. http://www.energy.ca.gov/reti/documents/phase1B/maps/CREZ_Map.pdf Accessed January 29, 2009.
- SCE 2009—Second Rooftop in Southern California Edison's Massive Solar Panel Installation Program Now Generating Power in Chino. http://www.edison.com/pressroom/pr.asp?id=7286>
- Sempra 2008—Nevada officials help dedicate Sempra Energy's first solar power installation.
 http://public.sempra.com/newsreleases/viewPR.cfm?PR_ID=2330&Co_Short_Nm=SE Accessed January 28, 2009.
- SES 2008—Stirling Energy Systems. 2008. http://www.stirlingenergy.com/technology/default.asp Accessed October, 2008.
- SES 2008a—Stirling Energy Systems. 2008. Application for CertificationSolarSolar 2, LLC. Submitted to California Energy Commission 6/30/2008.
- SF Gate 2009—San Francisco Chronicle. 2009. Renewable power decisions create a tangled web. http://www.sfgate.com/cgi-bin/article.cgi?f=/c/a/2009/09/20/BU1S19PACH.DTL Accessed September, 2009.
- Solel 2008. http://www.solel.com/products/pgeneration/ls2/kramerjunction/ Accessed November 11, 2008.
- USBR 2007—United States Bureau of Reclamation. 2007. Lower Colorado River Drop 2 Storage Reservoir Project Final Environmental Assessment. http://www.usbr.gov/lc/region/programs/drop2/envdocs/index.html Accessed September 2009.
- USDA 2009—United States Department of Agriculture. 2009. Natural Resources Conservation Service Web Soil Survey. http://websoilsurvey.nrcs.usda.gov/app/WebSoilSurvey.aspx Accessed July 2009.

- USDOE 2008—United States Department of Energy. 2008. United States Department of Energy and United States Department of the Interior. Notice of Intent to Prepare a Programmatic Environmental Impact Statement (PEIS) to Evaluate Solar Energy Development, Develop and Implement Agency-Specific Programs, Conduct Public Scoping Meetings, Amend Relevant Agency Land Use Plans, and Provide Notice of Proposed Planning Criteria. Dated on 5/23/2008.
- USEPA 2008—United States Environmental Protection Agency. 2008. Region 9: Air Programs. http://www.epa.gov/region09/air/maps/r9_co.html Accessed November, 2008.
- USEPA 2008a—United States Environmental Protection Agency. 2008. Clean Energy Water Resource Use and Air emissions http://www.epa.gov/cleanenergy/energy-and-you/affect/water-resource.html Accessed November, 2008.
- USGS 2008—United States Geologic Survey. 2008. National Geologic Map Database. http://ngmdb.usgs.gov/ngm-bin/ILView.pl?sid=454_1.sid&vtype=b Accessed July, 2008.
- Walsh, Bryan 2009. Catching the Currents. http://www.time.com/time/specials/packages/article/0,28804,1872110_1872133 1872147,00.html> Accessed March 19, 2009.
- WEC 2001—World Energy Council. 2001. WEC Survey of Energy Resources 2007 Wave Energy.
 http://www.worldenergy.org/publications/survey_of_energy_resources_2007/wave_energy/761.asp Accessed April, 2008.
- WTE 2009—Wave & Tidal Energy. 2009. Study on the effects of turbines on sea life launched. http://www.wave-tidal-energy.com/home/news-archive/36-research/167-study-on-the-effects-of-turbines-on-sea-life-launched-Accessed March 19, 2009.

Alternatives Appendix A Sensitive Species Potentially Occurring in the Vicinity of the Calico Solar Project Alternative

			Potential to Occur/Status on Site	
Species	Sensitivity Status	Habitat	Proposed Project Site ¹	Daggett Agriculture Alternative
		PLANT	rs	
Androstephium breviflorum small- flowered androstephium	Federal – None State – None CNPS List – 2	Occurs in Mojave desert scrub (bajadas), blooms March-April	Present. Habitat throughout the survey area. Observed in 2008, but not in 2007.	Low.
Arctomecon merriamii white bearpoppy	Federal – None State – None CNPS List – 2	Chenopod scrub, Mojave desert scrub, blooms April- May.	Moderate. Not observed in 2007 or 2008 survey area.	Low.
Calochortus plummerae Plummer's mariposa lily	Federal – None State – None CNPS List – 1B	Chaparral, cismontane woodland, coastal scrub, lower montane coniferous forest, valley and foothill grassland, blooms May-July.	None. Not observed in 2007 or 2008 survey area.	None.
Calochortus striatus Alkali mariposa lily	Federal – None State – None CNPS List – 1B	Chaparral, chenopod scrub, Mojave desert scrub, meadows and seeps at north base of San Bernardino Mts., blooms April-June.	None. Not observed in 2007 or 2008 survey area.	None. Suitable habitat not present.
Cammisoniaw boothii var. boothii Booth's evening primrose	Federal – None State – None CNPS List – 2	Joshua tree woodland, pinion and juniper woodland, blooms April-September.	None. Not observed in 2007 or 2008 survey area.	None. Suitable habitat not present.
Castela emoryi Crucifixion thorn	Federal – None State – None CNPS List – 2.3	Occurs in Sonoran desert scrub, playas, and on gravelly soils; 90-670 m. Deciduous shrub that blooms April through July.	Present. Observed in 2008, but not in 2007.	Low. CNDDB record approximately 1 mile west of the site.

		Potential to Occur/Status on Site		ır/Status on Site
Species	Sensitivity Status	Habitat	Proposed Project Site ¹	Daggett Agriculture Alternative
Chorizanthe xanti var. leucotheca white- bracted spineflower	Federal – None State – None CNPS List – 1B	Mojave desert scrub, pinion and juniper woodland, blooms April-June.	Moderate. Not observed in 2007 or 2008 survey area.	Low.
Funastrum [Chynanchum] utahense Utah vine milkweed	Federal – None State – None CNPS List – 4.3	Mojave desert scrub, blooms April-June.	Present. Observed in 2008, but not in 2007.	Moderate.
Deinandra mohavensis Mojave tarplant	Federal – None State – SE CNPS List – 1B	Chaparral, coastal scrub, riparian scrub, blooms June-October.	Low. Not observed in 2007 or 2008 survey area.	None. Suitable habitat not present.
Dodecahema leptoceras Slender- horned sunflower	Federal – CE State – None CNPS List – 1B	Chaparral, cismontane wood- land, coastal scrub (alluvial fan), blooms April-June.	None. Not observed in 2007 or 2008 survey area.	None. Suitable habitat not present.
Eriophyllum mohavense Barstow woolly sunflower	Federal – None State – None CNPS List – 1B	Chenopod scrub, Mojave desert scrub, playas, bloom April-May.	Low. Not observed in 2007 or 2008 survey area	Low. CNDDB record approximately 2 to 3 miles northwest of the site.
Escobaria vivapara var. rosea	Federal – None State – None CNPS List – 2	Mojave desert scrub, pinyon and juniper woodland, blooms May-June.	Low. Not observed in 2007 or 2008 survey area	Low.
Loeflingia squarrosa var. artemisiarum sagebrush	Federal – None State – None CNPS List – 2	Desert dunes, Great Basin scrub, Sonoran desert scrub, blooms April-May.	Low. Not observed in 2007 or 2008 survey area.	Low.
Mentzelia tridentata Creamy blazing star	Federal – None State – None CNPS List – 1B	Mojave desert scrub, bloom March-May.	Moderate. Not observed in 2007 or 2008 survey area.	Moderate. CNDDB record approximately 1 mile south of the site and 1 mile west of the site.
Mimulus mohavensis Mojave monkey flower	Federal – None State – None CNPS List – 1B	Joshua tree woodland, Mojave desert scrub, blooms April-June.	Low. Not observed in 2007 or 2008 survey area.	Low. CNDDB record approximately 1 mile southwest of the site.

			Potential to Occur/Status on Site	
Species	Sensitivity Status	Habitat	Proposed Project Site ¹	Daggett Agriculture Alternative
Opuntia basilaris var. brachyclada Short- joint beavertail cactus	Federal – None State – None CNPS List – 1B	Chaparral, Joshua tree wood- land, Mojave desert scrub, pinion and juniper woodland, blooms April-June.	Low. Not observed in 2007 or 2008 survey area.	Low.
Penstemon albomarginatus White-margined beardtongue	Federal – None State – None CNPS List – 1B	Mojave desert scrub, blooms March-May.	Present. Observed in 2008, but not in 2007.	Low.
Phacelia coerulea Sky-blue phacelia	Federal – None State – None CNPS List – 2	Mojave desert scrub, pinyon and juniper woodland, blooms April-May.	Moderate. Not observed in 2007 or 2008 survey area.	Low.
Phacelia parishii Parish's phacelia	Federal – None State – None CNPS List – 1B	Mojave desert scrub, blooms April-May.	Moderate. Not observed in 2007 or 2008 survey area.	Low. CNDDB record approximately 2 miles northwest of the site.
Plagiobothrys parishii	Federal – None State – None CNPS List – 1B	Desert scrub, Joshua tree woodland, blooms March-June.	Low. Not observed in 2007 or 2008 survey area.	Low.
Polygala acanthoclada desert milkwort	Federal – None State – None CNPS List – 2	Chenopod scrub, Joshua tree woodland, pinyon and juniper woodland, blooms May-August.	Low. Not observed in 2007 or 2008 survey area.	Low.
Sphaeralcea rusbyi var. eremicola Rusby's desert mallow	Federal – None State – None CNPS List – 1B	Joshua tree woodland, Mojave desert scrub, blooms May-June.	Moderate. Not observed in 2007 or 2008 survey area.	Low.
Viola aurea golden violet	Federal – None State – None CNPS List – 2	Sandy slopes, blooms April- June.	Low. Not observed in 2007 or 2008 survey area.	Low.

			Potential to Occur/Status on Site		
Species	Sensitivity Status	Habitat	Proposed Project Site ¹	Daggett Agriculture Alternative	
		REPTIL	ES		
Gopherus agassizii Desert tortoise	Federal – FT State – ST BLM – S	River washes, rocky hillsides, and flat desert having sandy or gravelly soil with creosote bush, burro bush, saltbush, Joshua tree, Mojave yucca, cacti, other shrubs, grasses, and wildflowers.	Present. Observed during 2007 and 2008 surveys.	Very low. No potential burrows observed. CNDDB records approximately 2 miles northwest of the site and approximately 0.75 mile southwest of the site.	
Actinemys marmorata western pond turtle ²	Federal – None State – SSC BLM – S	Ponds, lakes, rivers, streams, and irrigation ditches.	None.	Very low. CNDDB record approximately 1 mile north of the site.	
Lichanura trivirgata rosy boa	Federal – None State – None	Arid scrublands, semi-arid shrublands, rocky deserts, desert oases, canyons, and rocky areas.	Moderate. Not observed in 2007 or 2008 survey area.	Moderate.	
Sauromalus obesus Chuckwalla	Federal – SC State – None	Desert rock outcrops surrounded by creosote brush scrub	High potential. Numerous rocky outcrops in eastern portion of survey area. Not observed in 2007 or 2008 survey area.	None. No rock outcrops observed on site.	
Uma scoparia Mojave fringe-toed lizard	Federal – SC State – SC BLM – S	Areas of aeolian sands including dunes, flats with sandy hummocks, washes and banks of rivers.	Present. Observed in 2008 but not in 2007.	Low.	
	BIRDS				
Aquila chrysaetos golden eagle ²	Federal – None State – Fully Protected	Nesting occurs on cliff ledges or in trees on steep slopes, with foraging occurring primarily in grassland and sage scrub.	Present. Flyover observed in 2007 and 2008 surveys.	Moderate (for foraging), but no nesting potential.	

			Potential to Occur/Status on Site	
Species	Sensitivity Status	Habitat	Proposed Project Site ¹	Daggett Agriculture Alternative
Athene cunicularia burrowing owl	Federal – None State – SC BLM – S	Found in open grasslands and agricultural areas with suitable fossorial mammal burrows for nesting.	Present. Observed in 2008 but not in 2007.	Moderate. No potential burrows observed.
Buteo swainsoni Swainson's Hawk	Federal – SC State – T	Found in grasslands, prairies, and other wide-open ranges with minimal tree cover.	Present. Observed in 2008 but not in 2007.	Moderate (in migration).
Eremophila alpestris California horned lark	Federal – None State – SSC	Generally occurs in open scrub grasslands and agricultural fields	Present. Observed during 2007 and 2008 surveys.	High.
Falco mexicanus prairie falcon	Federal – None State – SC	Generally occurs in barren mountains, dry plains, and prairies.	Moderate. Not observed in 2007 or 2008 survey area.	Present. Observed in 2009 in northwestern portion of site. CNDDB record on site in the southeastern corner of the site.
Icteria virens Yellow-breasted chat ²	Federal – None State-SSC	Occurs in mature, riparian woodland.	None.	None, but CNDDB record approximately 1 mile north of the site.
Lanius ludovicianus Loggerhead shrike	Federal – SC State – None	Desert, farmland; nests in cholla and thorny bushes.	Present. Observed in 2008 but not in 2007.	Present.
Polioptila melanura Black-tailed gnatcatcher	Federal – None State – SC	Occurs in dry washes in low desert and arid country.	Moderate. Not observed in 2007 or 2008 survey area.	Moderate.
Vermilion flycatcher (Pyrocephalus rubinus)	Federal – None State – SSC	Desert riparian habitat.	None.	None, but CNDDB record approximately 2 to 3 miles northeast of the site.
Toxostoma bendirei Bendire's thrasher	Federal – None State – SC BLM – S	Desert wash vegetation.	Present. Observed in 2008 but not in 2007.	Low.

			Potential to Occur/Status on Site	
Species	Sensitivity Status	Habitat	Proposed Project Site ¹	Daggett Agriculture Alternative
Toxostoma lecontei Le Conte's thrasher	Federal – None State – SSC	Desert flats with sparse bushes; preferred nest sites are in large shrubs along washes.	Moderate. Not observed in 2007 or 2008 survey area.	High. Suitable habitat occurs on site. CNDDB records approximately 1 mile north of the site and 1.5 miles southeast of the site.
	•	MAMMA	ALS	
Antrozous pallidus Pallid bat	Federal – SC State – SC BLM – S	Crevices of canyon walls or deep caves where temperatures are cool and constant.	Moderate. Not observed in 2007 or 2008 survey area.	None. Suitable habitat not present. CNDDB record approximately 3 miles northeast of the site.
Euderma maculatum Spotted bat	Federal – SC State – None BLM – S	Associated with patchy vegetation with prominent rocky features, pinyon juniper and riparian forests.	Low. Not observed in 2007 or 2008 survey area.	None. Suitable habitat not present.
Eumops perotis Western mastiff bat	Federal – None State – None BLM – S	Rocky areas and cliff faces, roosts in cliff crevices, buildings.	High for foraging individuals. Not observed in 2007 or 2008 survey area.	None. Suitable habitat not present.
Ovis canadensis nelsoni desert bighorn sheep	Federal – Endangered State – Threatened BLM – S	Habitats used include alpine dwarf-shrub, low sage, sagebrush, bitterbrush, pinyon juniper, palm oasis, desert riparian, desert succulent shrub, desert scrub, subalpine conifer, perennial grassland, montane chaparral, and montane riparian.	High. Not observed in 2007 or 2008 survey area. Known to occur in area directly north of site.	Very low. Usually prefers higher elevations with rocky substrates. CNDDB record approximately 1 to 2 miles south of the site.
Spermophilus mohavensis Mojave ground squirrel	Federal –SC State – ST BLM – S	Mojave desert scrub west of Barstow.	Low. Not observed in 2007 or 2008 survey area. Known to occur in area directly north of site. East of known distribution.	Moderate. CNDDB record less than 0.5 miles south of the site.

			Potential to Occur/Status on Site	
Species	Sensitivity Status	Habitat	Proposed Project Site ¹	Daggett Agriculture Alternative
Plecotus townsendii Townsend's big-eared bat	Federal – None State – None BLM – S	Desert scrub and coniferous forests, roosts in caves, abandoned mines, and buildings.	High potential for foraging individuals. Observed in Project area in 2008 but not in 2007.	Low. CNDDB record approximately 2 to 3 miles northwest of the site.
Taxidea taxus American badger	Federal – None State – SSC	Grasslands, savannas, and mountain meadows near timberline are preferred, but also occur in desert scrub areas.	Present. Observed in Project area in 2008 but not in 2007.	Low.

^{1 -} Except where noted, data taken from URS Biological Technical Report for the Project Site (2008)

STATUS CODES:

FE - Federally listed endangered: species in danger of extinction throughout a significant portion of its range

FT - Federally listed threatened: species likely to become endangered within the foreseeable future

State SE - State listed endangered

ST = State listed threatened

SSC = Species of special concern

California Native Plant Society

List 1B - Rare, threatened, or endangered in California and elsewhere

List 2 - Rare, threatened, or endangered in California but more common elsewhere

List 3 - Plants which need more information

List 4 - Limited distribution - a watch list

0.1 - Seriously threatened in California (high degree/immediacy of threat)

0.2 - Fairly threatened in California (moderate degree/immediacy of threat)

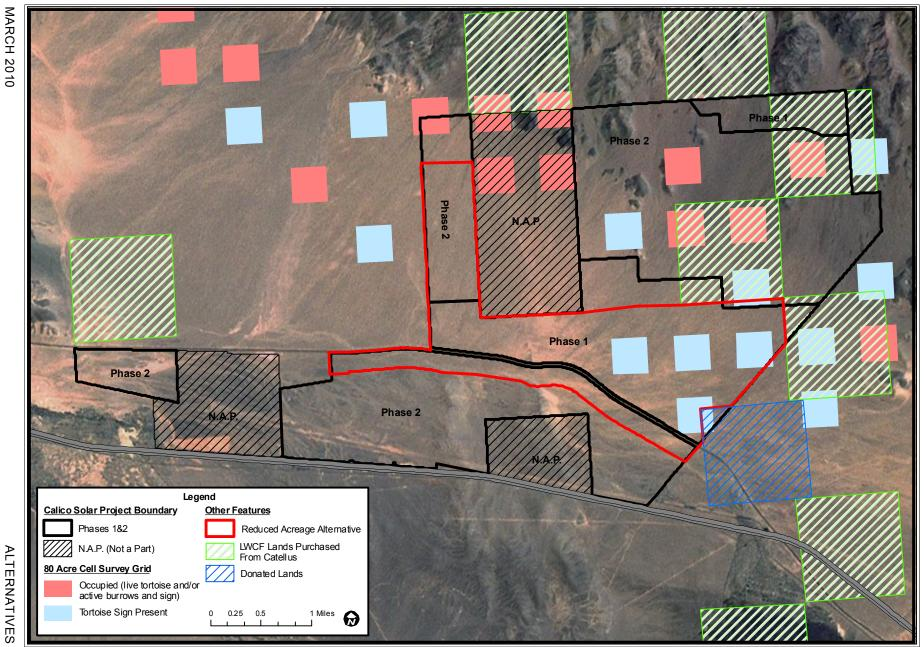
0.3 - Not very threatened in California (low degree/immediacy of threats or no current threats known)

BLM S = Sensitive

BLM Manual § 6840 defines sensitive species as "...those species that are (1) under status review by the FWS/NMFS; or (2) whose numbers are declining so rapidly that federal listing may become necessary, or (3) with typically small and widely dispersed populations; or (4) those inhabiting ecological refugia or other specialized or unique habitats." www.blm.gov/ca/pdfs/pa_pdfs/biology_pdfs/SensitiveAnimals.pdf

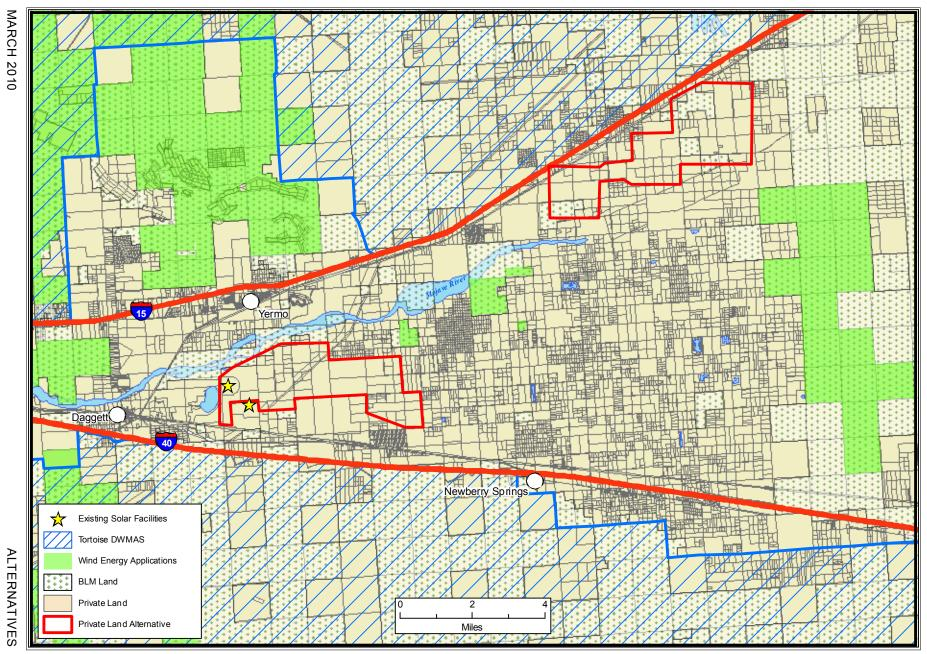
^{2 -} Species not covered in URS report

ALTERNATIVES - FIGURE 1 Calico Solar Project- Reduced Acreage Alternative



ALTERNATIVES - FIGURE 3

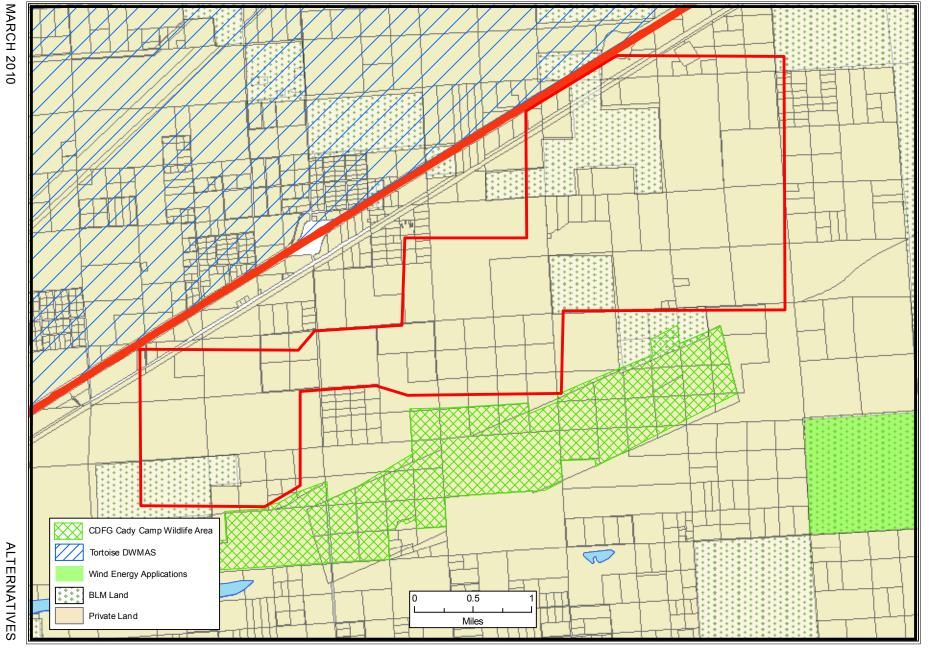
Calico Solar Project - Private Land Alternative



U.S. BUREAU OF LAND MANAGEMENT and CALIFORNIA ENERGY COMMISSION - SITING, TRANSMISSION AND ENVIRONMENTAL PROTECTION DIVISION, MARCH 2010 SOURCE: California Energy Commission - Tele Atlas Data - San Bernardino County

ALTERNATIVES - FIGURE 3A

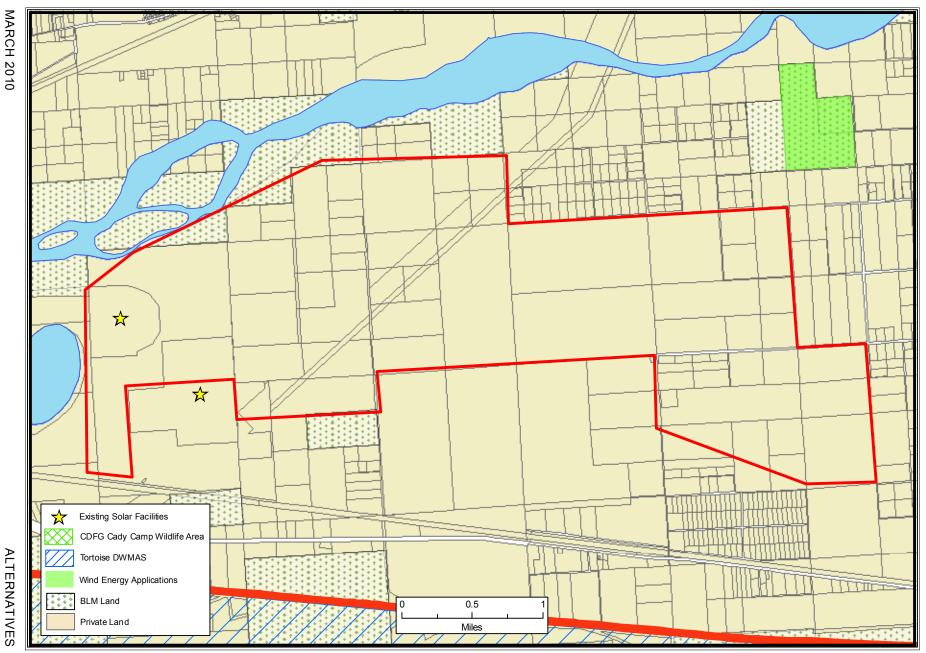
Calico Solar Project - Private Land Alternative Northern Section



U.S. BUREAU OF LAND MANAGEMENT and CALIFORNIA ENERGY COMMISSION - SITING, TRANSMISSION AND ENVIRONMENTAL PROTECTION DIVISION, MARCH 2010 SOURCE: California Energy Commission - Tele Atlas Data - San Bernardino County

ALTERNATIVES - FIGURE 3B

Calico Solar Project - Private Land Alternative Southern Section



U.S. BUREAU OF LAND MANAGEMENT and CALIFORNIA ENERGY COMMISSION - SITING, TRANSMISSION AND ENVIRONMENTAL PROTECTION DIVISION, MARCH 2010 SOURCE: California Energy Commission - Tele Atlas Data - San Bernardino County

BLM Wilderness Study A 7,722 *Open* OHV Area
Existing SCE Transmission Li 115 kV 230 kV 500 kV Railroad Calico Solar Project - Alternatives Considered but not Evaluated in Further Detail Twentynine Palms Marine Corps Base **ALTERNATIVES - FIGURE 4** Calico Solar Project Site

CALIFORNIA ENERGY COMMISSION - SITING, TRANSMISSION AND ENVIRONMENTAL PROTECTION DIVISION, MARCH 2010 SOURCE: SES ALT 1

MARCH 2010 ALTERNATIVES