DOCKETED	
Docket Number:	17-MISC-01
Project Title:	California Offshore Renewable Energy
TN #:	231753
Document Title:	Presentation by Conservation Biology Institute 1-28-2020
Description:	N/A
Filer:	Misa Werner
Organization:	California Energy Commission
Submitter Role:	Commission Staff
Submission Date:	1/27/2020 11:48:50 AM
Docketed Date:	1/27/2020

Supporting Sustainable Offshore Wind Energy Development for the State of California



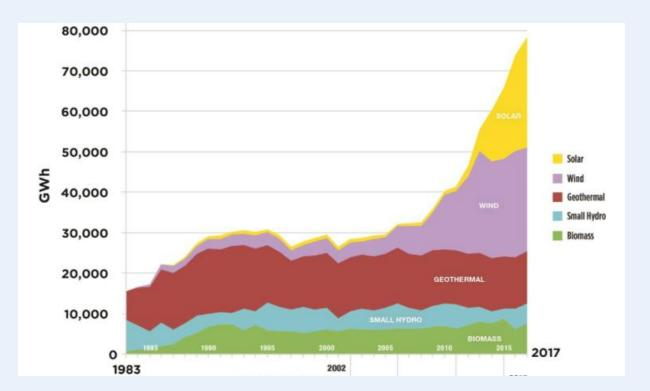


The State of CA is addressing climate change

- Investment in sustainably-sound renewable energy planning
- Use of science-driven tools to inform decision-making

Examples (in partnership with CBI):

- 1. California Climate Console, http://climateconsole.org/
- 2. California Energy Infrastructure Planning Analyst (CEIPA)
- 3. DataBasin.org "Gateways", to support public review and sharing of data





powered by DATA BASIN

Community Get Started Explore Create Workspace

CA OFFSHORE WIND ENERGY | BOEM / CALIFORNIA INTERGOVERNMENTAL RENEWABLE ENERGY TASK FORCE

BOEM / California Intergovernmental Renewable Energy Task Force



What is the BOEM/California Intergovernmental Renewable Energy Task Force?

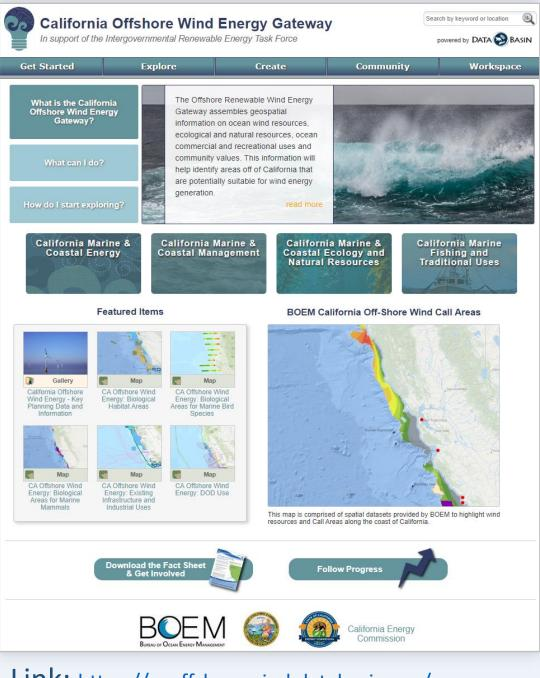
The BOEM/California Intergovernmental Renewable Energy Task Force ("Task Force") is a partnership of members of state, local and tribal governments and federal agencies created in 2016 that provide critical information to the decision-making process for planning future offshore renewable energy development opportunities in federal waters offshore California. The Task Force is seeking to identify potential areas in federal waters that may be suitable to lease for offshore renewable energy development. It serves as a forum to:

- Discuss stakeholder issues and concerns;
- · Exchange data and information about biological and physical resources, ocean uses and priorities; and
- Facilitate early and continual dialogue and collaboration opportunities.

Get more information and Join the Offshore Renewable Energy List Serve on the California Energy Commission website at: http://energy.ca.gov/renewables/offshore_energy/

Track Task Force progress on the BOEM website at: https://www.boem.gov/California/





Link: https://caoffshorewind.databasin.org/

- Authoritative place for spatial data supporting the Task Force in identifying areas suitable for wind energy generation
- Archive of geospatial information on ocean wind resources, ecological and natural resources, commercial and recreational uses, and community values
- Data was collected via participatory process w/ stakeholders & experts.
- 4. Curated "Galleries" hold collections of thematic data, organized in folders.
- 5. CBI's <u>Data Basin platform</u> allows stakeholders to access, view, map, and contribute data.
- Data Basin supports collaboration (public and private groups/data) and integration with decision-support tools.



As renewable energy development increases, it's crucial to synthesize scientific and geospatial information to minimize environmental impacts and conflict with existing human uses.



An Accessible Solution

In consultation with other scientists, regulatory agencies, and representatives of NGOs and industries, we will compile data into meaningful information to enable the State to assess potential tradeoffs and benefits of renewable ocean energy.





Implementation

- Identify critical data from the wealth of information available
- Develop science-driven decision-support models
- Provide a transparent analysis framework
- Share results online to allow for interactive exploration of maps
- Deliver comprehensible outputs to decision makers



CBI's Analysis Overview:

- 1. Acquire updated key data sets & document data gaps.
- Synthesize available data to identify areas that maximize energy generation potential while preserving existing ocean uses and protecting the marine and coastal environments.
- 3. Perform EEMS modeling to highlight potential conflicts & planning considerations across waters off the coast of CA (in and outside of existing call areas).



CBI's Analysis Outcomes:

- Highlight areas with maximum energy production benefit and least impact on established ocean uses & biodiversity.
- 2. Make results accessible by integrating them into transparent decision-support tools, e.g. the CA OSW Gateway, California Energy Infrastructure Planning Analyst (CEIPA), EEMS Online.
- 3. Allow stakeholders, decision-makers, and the public to examine features of interest in online interactive maps.







Analysis Themes & Input Data:

Environmental Considerations

Marine Mammals

Airborne Species

Other Species

Add. Elements

Potential Data Inputs

Cetaceans

- Whales
- Dolphins

Pinnipeds

- Seals
- Sea Lions

Mustelids

Sea Otters

- Seabirds
- Shore Birds
- Bats
- Collision and Displacement Vulnerability

- Turtles
- Sharks
- Other Fish
- Invertebrates

- **Benthic Habitat**
- Prey Base
- Migration
- Estuaries







Analysis Themes & Input Data:

Renewable Energy Implementation

InfrastructureConsiderations

Ocean Use **Cultural** Resources **Physical** Constraints

Potential Data Inputs

Marine:

- Underwater
 Cables
- Oil and Gas
 Pipelines
- Artificial Reefs, Buoys, and Other Structures
- Navigational Hazards

Coastal:

- Energy Demand
- Power Plants
- Power Grid

- Ship Traffic
- Ports
- Fishing Industry
- Aquaculture
- MPAs
- Federal, State, and Local Agencies

- Tribal Resources
- Shipwrecks
- Historic Resources
- Recreation
- Community
 Values

Prevailing Winds:

 Speed and Direction

Ocean Floor:

- Depth
- Contour
- Substrate

Natural Hazards:

- Seismic Activity
- Tsunami Risk



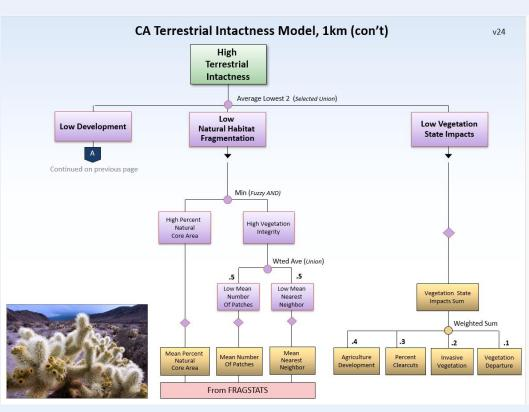


CBI EEMS Modeling Background

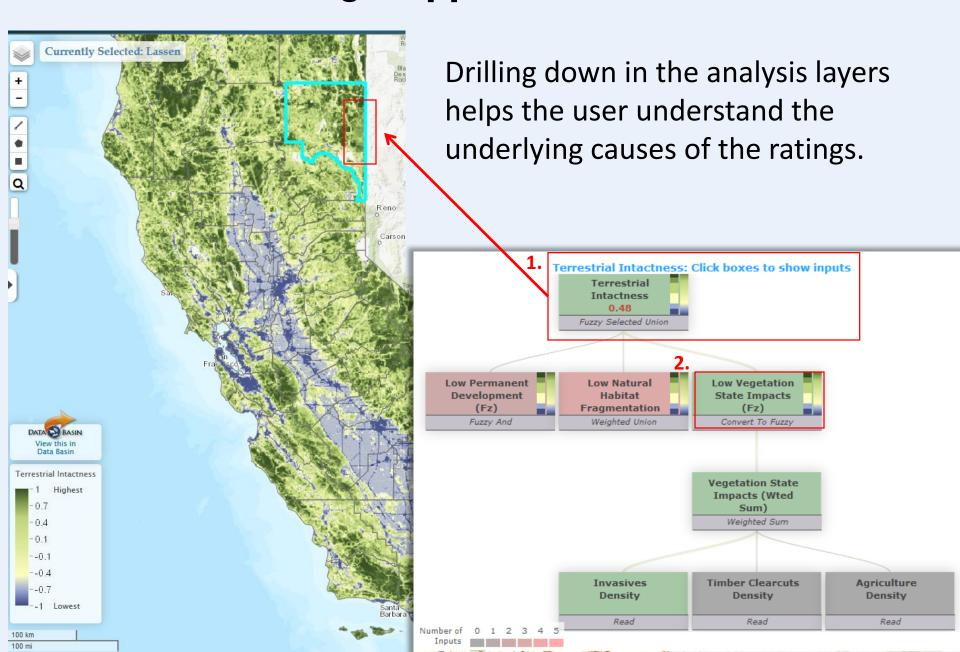
Environmental Evaluation Modeling System (EEMS) allows different types of data to be combined to answer complex questions and create a transparent decision-making system.

- **EEMS logic modeling** facilitates scientifically-sound decision-making.
- Allows integration of diverse types of data into a transparent decision-support tool.
- Online interactive map will show considerations of interest to OSW development & their combination.

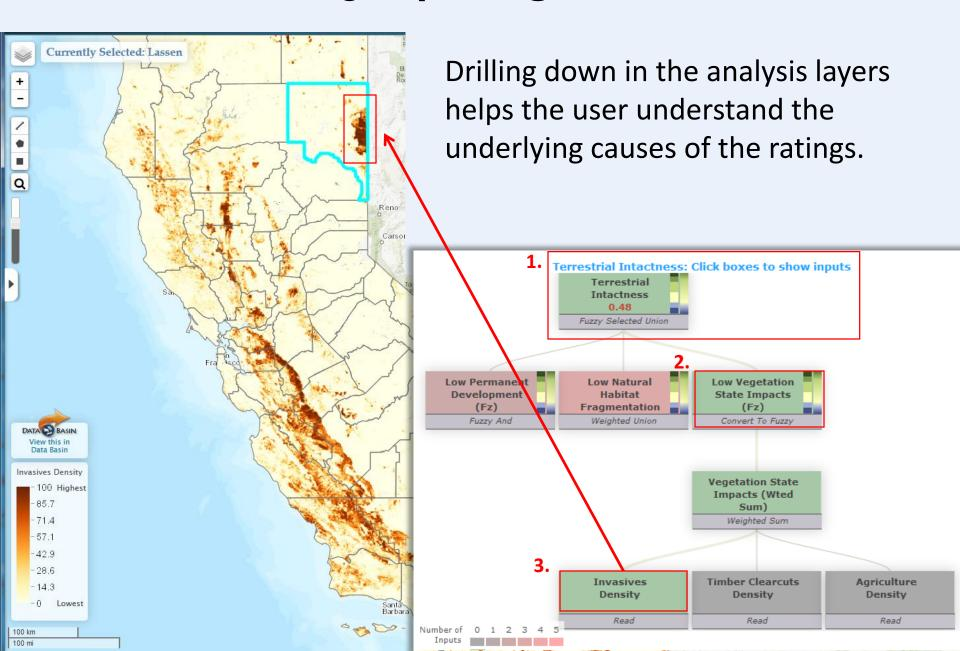




CBI EEMS Modeling Mapped Visualization



CBI EEMS Modeling Exploring Influences



Complementary work yields robust results

- Given the data gaps and uncertainties that exist for available marine data to be used in the planning process, having multiple approaches and multiple lines of scientific evidence is critical to robust decision making.
- 2. Point Blue's optimization model results can be used as inputs to CBI's EEMS models, a means of calibrating our models, or an avenue for assessing outcomes.







Prepare Data: Synthesize and summarize to reporting units



Create Model:
Structure, logic
operators, weighting



Examine Output: Modify based on expert & user input

Summary of CBI's Project Goals



- Serve credible and useful information to a diverse group of stakeholders.
- 2. Support the State's work in identifying target areas for development, monitoring, protection, mitigation.
- 3. Allow stakeholders to explore analysis results in combination with useful contextual data, already online or uploaded by users, e.g. examine characteristics of a potential development footprint (Industry) or conservation area of interest (NGO).
- 4. Compile spatial data to facilitate scientifically-sound decision making.






The Path Forward

The Conservation Biology Institute's flexible analysis approach provides a baseline that sets the stage for robust planning by the State:

- 1. Analysis and composite maps of environmental considerations can be used by the Ocean Protection Council for non-offshore wind marine planning applications, too.
- 2. Work acts as a foundation for additional analysis.
 - Future stages could be tailored particular species concerns, regulations, or regional perspectives.
 - Climate change considerations could be added, e.g. to highlight areas that may act as climate refugia for marine species.





Learn More & Participate

- Mik Mik
- Check out the California Offshore Wind Energy Gateway: https://caoffshorewind.databasin.org/
- Visit DataBasin.org & create an account The Conservation Biology Institute's web-based, scientific mapping & analysis platform
- Join the CEC's working group!

Thanks so much to our funders



