DOCKETI	ED
Docket Number:	17-IEPR-09
<b>Project Title:</b>	Climate Adaptation and Resiliency
TN #:	220881-2
Document Title:	Unveiling Cal-Adapt 2.0 Facilitating Energy Sector Resilience and Providing Foundational Scenarios for California's Fourth Clim
Description:	8.29.17: Presentation by Susan Wilhelm of CEC
Filer:	Raquel Kravitz
Organization:	California Energy Commission
Submitter Role:	Commission Staff
Submission Date:	8/25/2017 10:11:58 AM
Docketed Date:	8/25/2017



**Unveiling Cal-Adapt 2.0**: Facilitating Energy Sector Resilience and Providing Foundational Scenarios for California's Fourth Climate Change Assessment

Susan Wilhelm Energy Generation Research Office Energy Research and Development Division

IEPR Workshop on Adaptation and Resilience for the Energy System Sacramento, California August 29, 2017



# Today's Talk

- 1. What is Cal-Adapt?
- 2. How is Cal-Adapt being used by energy sector stakeholders and researchers?
- 3. How is Cal-Adapt evolving to respond to energy sector needs?
- 4. Live tour: Explore visualizations, see "new" features on Cal-Adapt 2.0.



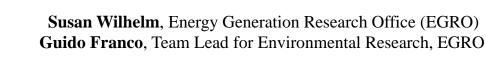
### Acknowledgements



**Developed by UC Berkeley's Geospatial Innovation Facility** 

Nancy Thomas, Executive Director Shruti Mukhytar, Lead Developer

**Development Supported by the California Energy Commission** with oversight and guidance from:



Our **Technical Advisory Committees** (past and present) **Melissa Deas**, former (2014) intern and Masters student of MIT's Urban Studies and Planning **Stockholm Environmental Institute** (prototype) **Amy Luers**, then of google.org, key early collaborator










### Cal-Adapt: A Tool for Energy Sector Resilience and Research

Cal-Adapt provides a scientific basis for exploring climate-related risks and resilience options for energy sector planning and adaptation.

- Convey local climate risks based on peer-reviewed science; new data!
- Climate change projections presented in **easy-to-understand format** with plain English descriptions *and* scientific rigor;
- **Interactive maps and charts** provide a variety of approaches to explore different aspects of climate change; expanded options, analyses
- Access to primary climate change data for further analysis and research;
- Enable **development of custom tools** designed to manipulate climate change projections to support decision-making. **new for Cal-Adapt 2.0!**



Cal-Adapt offers a variety of tools for exploring high-resolution projections of climate, including temperatures, precipitation, snowpack, sea level rise, and wildfire.



## Cal-Adapt 2.0: Supporting Climate Resilience Partnership, Supporting Resilience Action

California Investor-Owned Utilities participating in the U.S. Department of Energy's Resilience Partnership used Cal-Adapt to support vulnerability assessments:

- **PG&E**: used Cal-Adapt's extreme heat tool to explore intensity and duration of projected mid-century heat waves
- **SoCalEdison**: used Cal-Adapt in conjunction with spatial overlays of infrastructure and as a basis for exploring uncertainty.

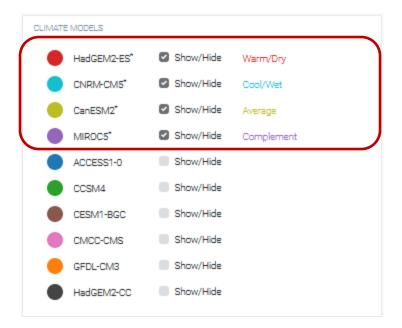
... and SDG&E has used Cal-Adapt to support on-the-ground resilience efforts.



### Cal-Adapt 2.0: Providing Scenarios Approved by State for Energy Sector Planning

IOUs requested set of common standards, timeframes, and scenarios to rely on for planning.

- These scenarios were articulated in the 2016 Integrated Energy Policy Report (IEPR) Update.
- **Recommended scenarios available via Cal-Adapt**, which defaults to the four "priority" models chosen to represent a range of possible futures.
- These scenarios are the **basis for California's Fourth Climate Change Assessment**.
- OPR's forthcoming guidance to state agencies will rely on these scenarios, too.





### How Are Energy Resilience Researchers Using Cal-Adapt?

A few examples from California's Fourth Climate Change Assessment. Stay tuned for results in 2018!

- Research investigating **wildfire impacts on transmission and distribution:** implications of <u>projected</u> <u>wildfire risk</u> on reliability, cost, resilience options. Localized analyses using data on Cal-Adapt enable investigation of development frontier, important transfer paths, and isolated load areas/load sources.
- Research investigating **vulnerability California's transportation fuel system** is using <u>precipitation</u> <u>projections</u> coupled with hydrological models to identify places where may be vulnerable to inland (as well as coastal) flooding events in an changing climate.
- <u>Precipitation data</u> showcased on Cal-Adapt is being used to generate future projected curves portraying how intensity, duration, and frequency of precipitation is projected to change, with **high spatial resolution**, to **inform infrastructure risk analysis**.

*Figure*: Cal-Adapt shows electricity sector infrastructure, including transmission lines. Fourth Assessment research team's preliminary historical analysis shows at least 17 fires within 0.25 miles of these transmission paths 25 and 66, 2000-2016 timeframe.



AGGREGATE DATA	BY BOUNDARY
Select Bounda	ry:
Counties	
Upload Bound	
	No file selected.
	s - Shapefile, GeoJSON, KML, WKT (zip files before file has multiple polygons, the union of all polygon
is used for aggreg	

7



# Cal-Adapt Embraced by Variety of Resilience Efforts

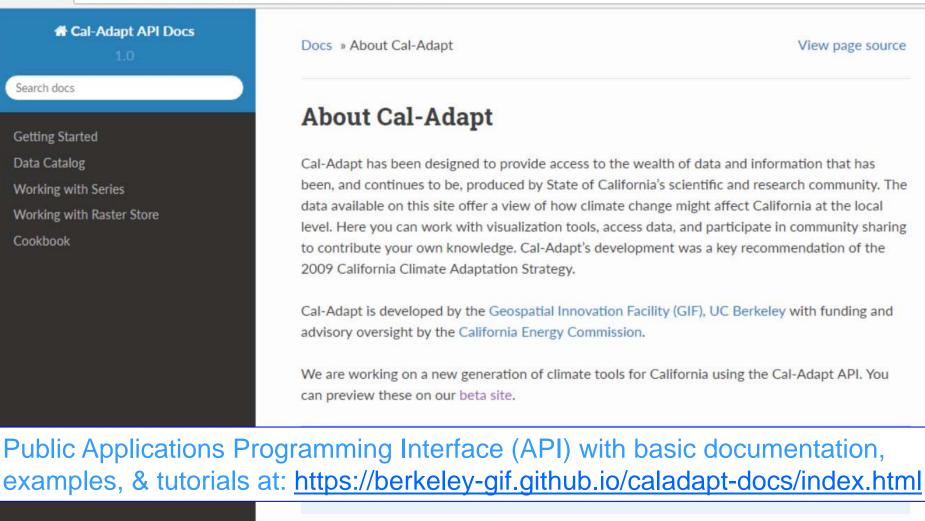
Cal-Adapt is publicly available and has been adopted by a variety of adaptation initiatives:

- General Planning Guidelines (2017 update), §65302(g)(4), direct local governments to Cal-Adapt as resource to support assessment of climate-related vulnerabilities and development of adaptation policies;
- The Governor's Office of Planning and Research (OPR) is interested in supporting General Planning through custom Cal-Adapt tools designed to fulfil statutory requirements related to climate change adaptation;
- Forthcoming Adaptation Guidance from the Technical Advisory Group established by **OPR directs state agencies to Cal-Adapt as a source for peer-reviewed, state-sanctioned data depicting** projected climate risks and for map overlays to facilitate planning and investment;
- In March 2017, the State Water Resources Control Board (SWRCB) Approved a Resolution (no. 2017-0012) on "Comprehensive Response to Climate Change" directing staff to consult "the most current data available through Cal-Adapt";
- Caltrans' Transportation Adaptation Planning Grant Program, to distribute \$20M to local and regional agencies for adaptation planning, points to Cal-Adapt as a tool to support applicants;



# Cal-Adapt Embraced by a Variety of Efforts, continued

- The California Department of Public Health used climate risks portrayed by Cal-Adapt as the foundation of work to "Build Resistance Against Climate Effects" (BRACE) by preparing local and county-level public health departments for projected risks;
- The California Government Operations Agency (GovOps) leveraged Cal-Adapt's publicly available Applications Programming Interface (API) to develop an automated tool supporting incorporation of adaptation into Sustainability Roadmaps;
- The **United States Forest Service** (USFS) has already used Cal-Adapt for planning at least one **fuel treatment** (Tatham Ridge Project) **with future climate conditions in mind**;
- Cal-Adapt is named as a resource by landmark legislation (SB 379) that requires integration of climate-related risks in local hazard mitigation plans;
- *Safeguarding California* (2017 update) notes that Cal-Adapt "is at the forefront of resources for specific communities to understand how climate change will raise temperatures and exacerbate extreme heat events, drought, snowpack loss, wildfire, and coastal flooding";
- OPR's Adaptation Clearinghouse (a.k.a. **ICARP**, or Integrated Climate Adaptation and Resiliency Program), development of which was mandated by SB 246, **refers users to Cal-Adapt for exploration of local climate risks** through high resolution climate projections.



#### Cal-Adapt API

Cal-Adapt API (Application Programming Interface) provides programmatic access to climate data hosted on Cal-Adapt. In general, an API is like a cog that allows two systems to interact with each other, e.g. a web browser on your computer and the Cal-Adapt server.

View page source



# Cal-Adapt 2.0: User Needs Assessment Workshop

As part of an ongoing EPIC grant, UC Berkeley's Geospatial Innovation Facility will hold a User Needs Assessment Workshop on September 12 in Sacramento (Energy Commission).

Workshop Goals:

- Offer a tour of the new features and capabilities of Cal-Adapt 2.0
- Elicit feedback on **how Cal-Adapt 2.0**, with its vastly expanded functionality and power, <u>can serve electricity stakeholder needs through custom tools</u>, visualizations, or other features.

More information at this link:

http://beta.cal-adapt.org/blog/2017/cal-adapt-user-needs-assessment-workshop/



# Future Plans for Cal-Adapt

### Cal-Adapt will continue to evolve to reflect new research and understandings relevant to energy sector resilience.

- Provide visualizations and data access for additional parameters of interest to energy sector, e.g., stream flows, wind, solar irradiation, relative humidity.
- Data and tools developed by energy sector research contributing to California's Fourth Climate Change Assessment.
- Development of new tools and visualizations in response to feedback, workshop findings, and Advisory Committee guidance.

### Please send us your feedback and suggestions!



### Contact Us

Cal-Adapt

Can't find what you're looking for? Email us at support@cal-adapt.org.

#### **User Stories**

We would like to feature how people around California are using Cal-Adapt for planning, assessment, research, teaching, and more. If you want to share your experiences, we would love to hear from you! Email us your story at support@cal-adapt.org with the heading User Story.

#### Tools Data Resources Blog About



#### Climate Tools

Explore projected changes in temperature, precipitation, snowpack and sea level rise in California over this century with our interactive climate data visualizations.



#### Download Data

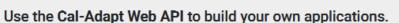
Download high resolution downscaled daily, annual and monthly climate projections for your project area in NetCDF or GeoTiff formats.



#### **Find Resources**

EXPLORE

Search State of California's Research Catalog, explore peer-reviewed publica understand how to use climate projections.



Integrate climate projections for California with your own tools and workflows. Based on accepted standards for REST, JSON and HTTP. For more information about the using the Cal-Adapt API, check out the API documentation or contact us for more information.

Get updates on new Climate Tools, Data and Resources on Cal-Adapt.

SUBSRIBE TO THE CAL-ADAPT NEWSLETTER

Cal-Adapt synthesizes volumes of downscaled climate change projections and climate impact research from California's scientific community.











### New Features: Cal-Adapt 2.0

#### **Enhanced Visualizations**

- **Boundary choices for aggregation & visualization of data:** 1/16° grid (~6 km × 6 km), counties, census tracts (with CalEnviroScreen scores), congressional districts, incorporated and census-designated places, watersheds, electric utility service territories, integrated regional water management regions, climate zones, load zones (SWITCH-WECC model), state of California.
- Enable use of "custom" boundaries (shape file) for aggregation & visualization.
- **Quick stats**: slider tools coupled with build-in analyses for common queries.
- **Print visuals** to file
- **Easy-to-understand text** to describe what visualizations are showing

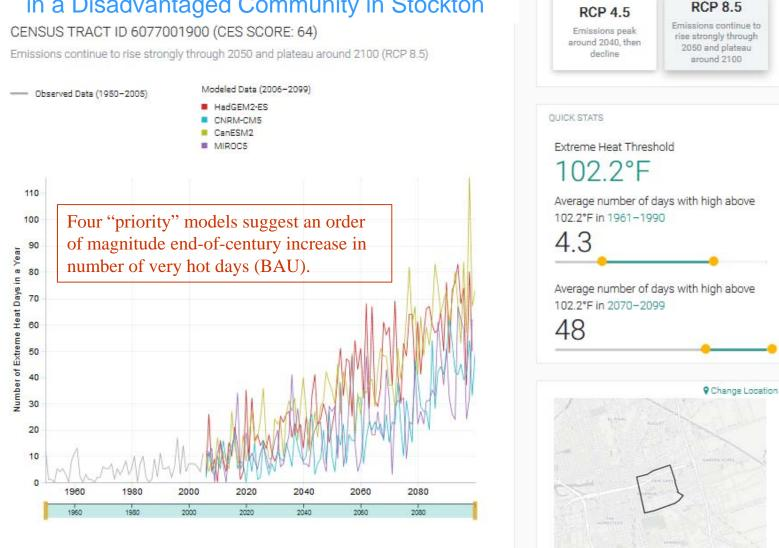
**Improved Access to Data**: download data directly from charts (text or excel), as netCDF or GeoTIFF for advanced users, through Applications Programming Interface (API) for custom tool development.

**New Climate Projections**: high-resolution, peer-reviewed climate projections developed at Scripps Institution of Oceanography (UCSD) to address prior limitations in representing temperature extremes and spatial distribution of precipitation. <u>These improvements are critical: extremes</u> <u>associated with temperature and precipitation drive many economic and health-related impacts</u>.



SCENARIOS

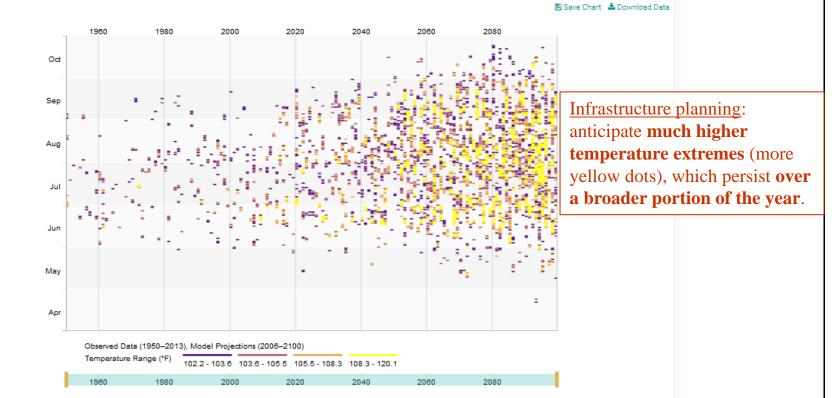
# Projected annual number of extreme heat days in a Disadvantaged Community in Stockton





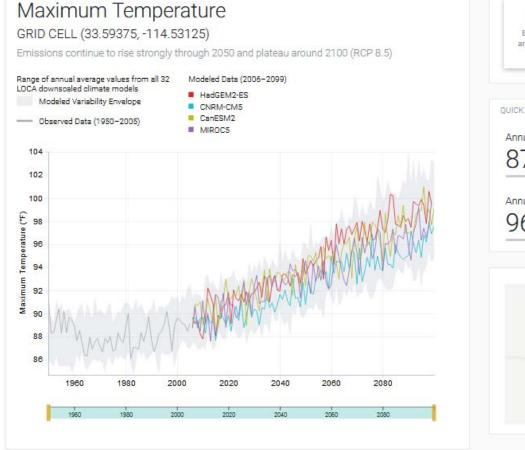
### Timing, Magnitude of Stockton's Extreme Heat Migrating Beyond Historical Bounds

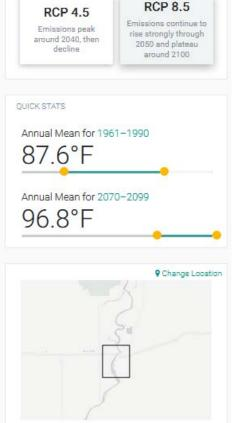






### Average Daily Maximum Temperatures in Blythe: Migrating Beyond Envelope of Historical Variability (*observed and modeled*)

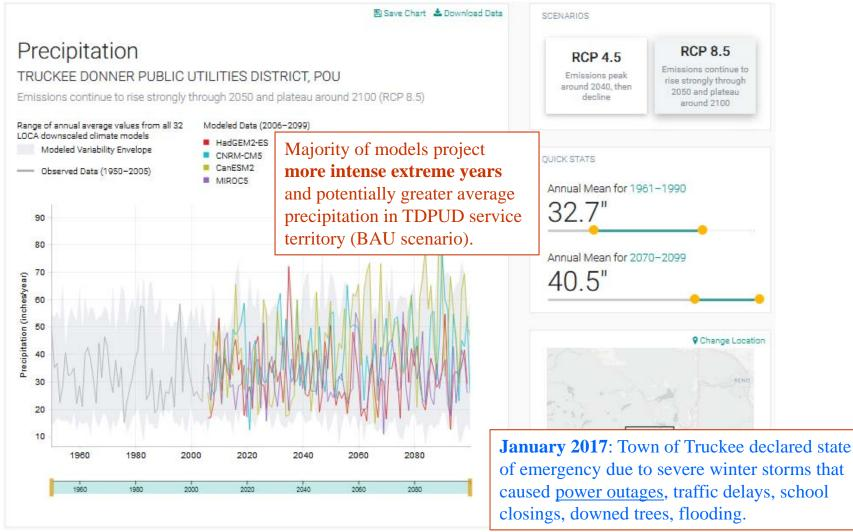




http://beta.cal-adapt.org/tools/annual-averages/#climatevar=tasmax&scenario=rcp85&lat=33.59375&lng=-114.53125&boundary=locagrid&units=fahrenheit

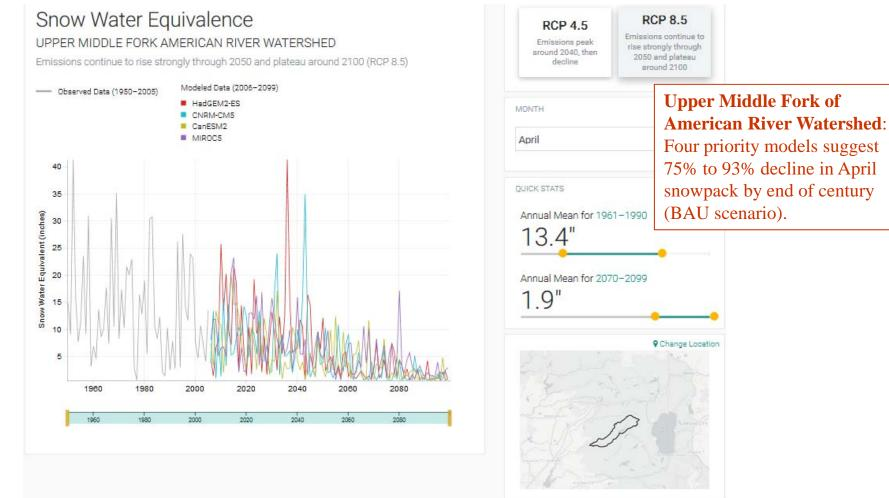


### Projected Precipitation in Truckee Donner Public Utility District(TDPUD)



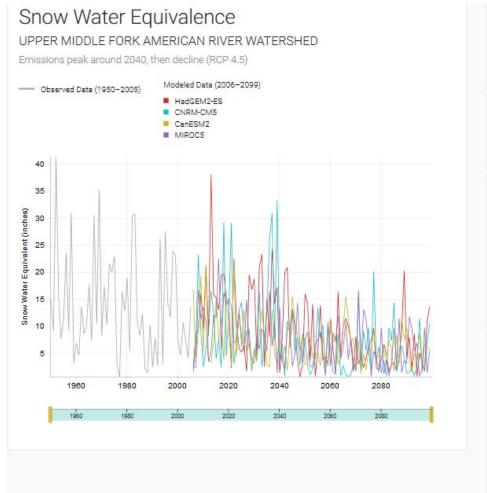


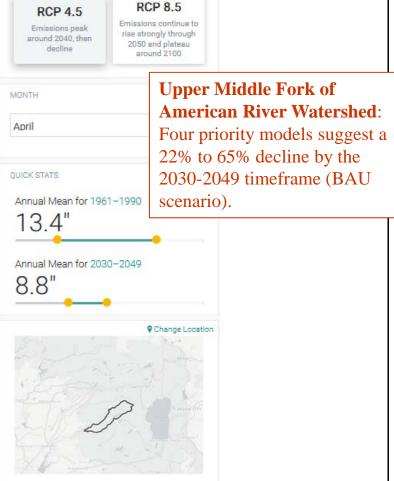
### Upper Middle Fork of American River: **Substantial** Decline in **End-of Century** Snowpack





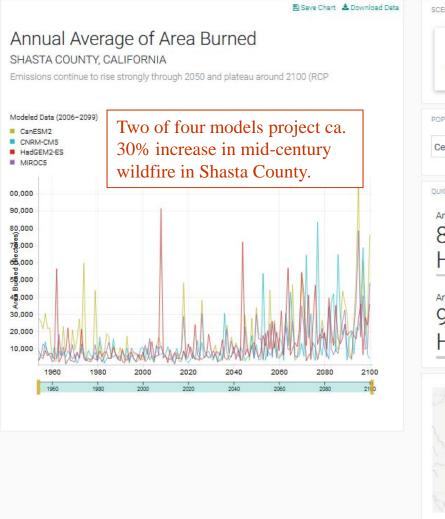
### Upper Middle Fork of American River: Substantial Decline in Mid-Century Snowpack







### Wildfire in Shasta County

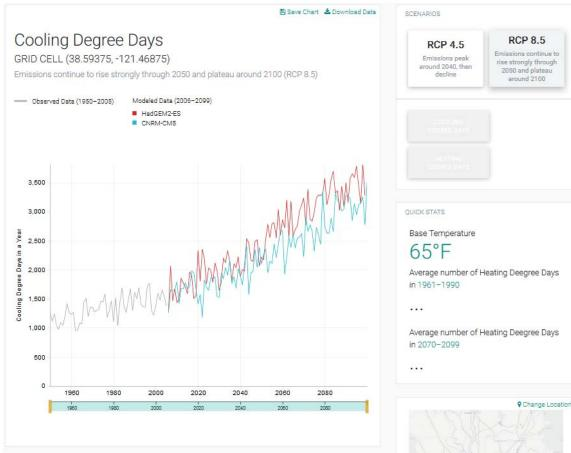


SCENARIOS **RCP 8.5 RCP 4.5** Emissions continue Emissions peak to rise strongly around 2040, then through 2050 and decline plateau around 2100 POPULATION SCENARIO • Central QUICK STATS Annual Mean for 1961-1990 8,243.6 Hectares Annual Mean for 2030-2049 9,443.4 Hectares Change Locatio

Use of wildfire projections in **California's Fourth Climate Change Assessment** supporting analysis in this region and other locations vulnerable to wildfire.

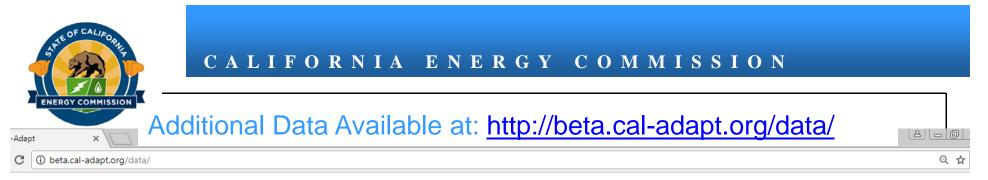


### Heating Degree Days, Cooling Degree Days



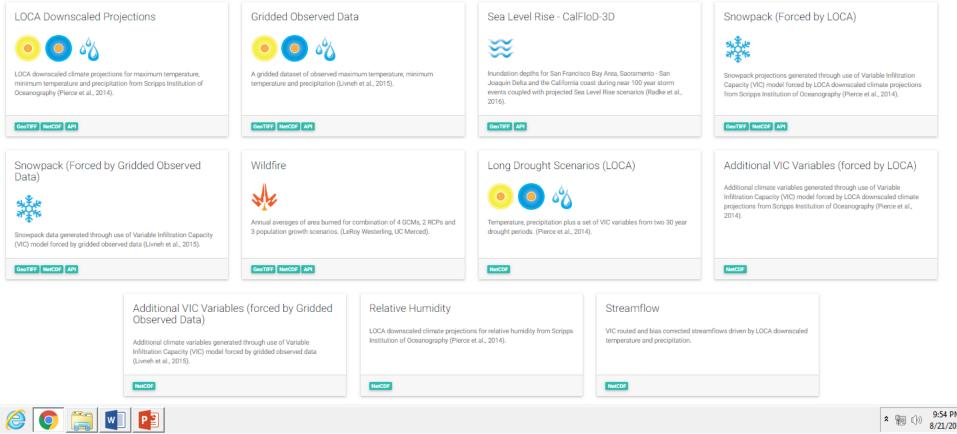
A new tool enables calculation of heating degree days and cooling degree days– both used as proxies of demand for heating and cooling buildings– based on userspecified parameters.

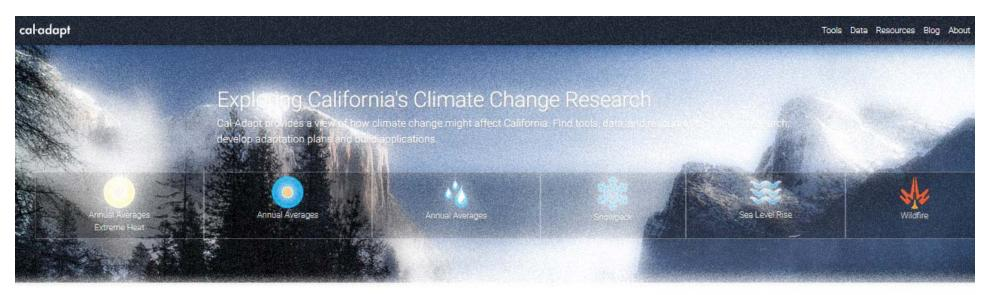
This is important because we can no longer use historical climate as a legitimate proxy for future demand!



### Download Data

Discover and download climate data from California's scientific and research community in NetCDF or GeoTIFF formats. Many datasets are also available through the public Cal-Adapt API.





#### Climate Teols

3. So in the residue of the result of the second s second se second sec second sec





#### und Presnances

Lots Logic and the state through the state of the protocol bulk and through the st





그만 다 않는 것 수 여러 있는 것 같은 아무 아님은 것 나라 하고?

www.cal-adapt.org

Constants synthesised with method in second classics changes represented and encode tripler second of the solid and a constitution return of a





