DOCKETED					
Docket Number:	09-AFC-06C				
Project Title:	Blythe Solar Power Project - Compliance				
TN #:	211339				
Document Title: Blythe Solar Power Project - January 2016 Monthly Compliand					
Description:	N/A				
Filer:	Mary Dyas				
Organization:	California Energy Commission				
Submitter Role:	Commission Staff				
Submission Date:	5/3/2016 7:02:29 AM				
Docketed Date:	5/3/2016				

Blythe Solar Power Project (BSPP), Eastern Riverside County, California MONTHLY COMPLIANCE REPORT #13 (COC COM-6) 09-AFC-6C

Prepared for:

California Energy Commission Siting, Transmission and Environmental Protection (STEP) Division

1516 Ninth Street, MS-2000 Sacramento, California 95814 Attn: Mary Dyas

U.S. Department of the Interior Bureau of Land Management Palm Springs South Coast Field Office

1201 Bird Center Drive
Palm Springs, California 92262
Attn: Frank McMenimen

Prepared by:

DUDEK

40-004 Cook Street, Suite 4
Palm Desert, California 92211
Contact: David Hochart

JANUARY 2016



TABLE OF CONTENTS

<u>Sect</u>	<u>ion</u>			<u>Page No.</u>
1	INTR	ODUC	ΓΙΟΝ	1
2	CONS	TRUC'	TION STATUS	3
	2.1		us Reporting Period	
	2.2		t Reporting Period	
3	CONI	OITION	IS OF CERTIFICATION	5
	3.1	Compl	iance and Closure	5
		3.1.1	COM-5 Compliance Matrix	5
		3.1.2	COM-6 Monthly Compliance Reports and Key Events List	5
	3.2	Engine	ering	
		3.2.1	GEN-2	6
		3.2.2	GEN-3	6
		3.2.3	GEN-6	6
		3.2.4	GEN-7	6
		3.2.5	GEN-8	7
		3.2.6	CIVIL-1	7
		3.2.7	CIVIL-3	7
		3.2.8	CIVIL-4	7
		3.2.9	STRUC-1	8
		3.2.10	STRUC-3	8
		3.2.11	STRUC-4	8
		3.2.12	MECH-1	8
		3.2.13	ELEC-1	8
		3.2.14	TSE-1	9
		3.2.15	TSE-4	9
		3.2.16	WORKER SAFETY-3	9
		3.2.17	WORKER SAFETY-7	10
		3.2.18	WORKER SAFETY-9	11
		3.2.19	WORKER SAFETY-10	11
	3.3	Enviro	nmental	11
		3.3.1	AQ-SC-3: Construction Fugitive Dust Control (AQCMM Mo	nthly
			Reporting)	
		3.3.2	AQ-SC-4: Dust Plume Response Requirement	
		3.3.3	AQ-SC-5: Diesel-Fueled Engine Control	
		3.3.4	BIO-2: Designated Biologist Duties	
		3.3.5	BIO-4: Biological Monitor Duties	

i

TABLE OF CONTENTS (CONTINUED)

<u>Section</u>		<u>Page</u>	<u> No.</u>
	3.3.6	BIO-6, CUL-15, PAL-4: Worker Environmental Awareness Program	n
		(WEAP)	13
	3.3.7	BIO-7: Biological Resources Mitigation Implementation and Monitor	ring
		Plan	14
	3.3.8	BIO-8: Impact Avoidance and Minimization Measures	15
	3.3.9	BIO-9 Desert Tortoise Clearance Surveys and Fencing	16
	3.3.10	BIO-11 Desert Tortoise Compliance Verification	16
	3.3.11	BIO-13 Raven Management and Control Plan	17
	3.3.12	BIO-14 Weed Management Plan	18
	3.3.13	BIO-17 American Badger and Desert Kit Fox Impact Avoidance and	
		Minimization Measures	18
	3.3.14	BIO-18 Burrowing Owl Impact Avoidance, Minimization, and	
		Compensation Measures	19
	3.3.15	BIO-19 Special-Status Plant Impact Avoidance, Minimization, and	
		Compensation	20
	3.3.16	SOIL AND WATER-1	20
	3.3.17	SOIL AND WATER-4	20
	3.3.18	CUL-16 Construction Monitoring Program	21
	3.3.19	PAL-5	21
	3.3.20	WASTE-1 UXO Identification, Training and Reporting Plan	21
		WASTE-5 Hazardous Waste Generator Identification Number	
3.4	Local l	Impacts	22
	3.4.1	TRANS-3 Limitations on Vehicle Size and Weight	22
	3.4.2	TRANS-4 Encroachment into Public Rights of Way	22
	3.4.3	TRANS-6 Securing Permits/Licenses to Transport Hazardous Materia	als 22
3.5	Project	t Incidents and Corrective Actions	22

TABLE OF CONTENTS (CONTINUED)

Page No.

APPENDICES

A

4 5

A	BSPP Compliance Matrix
В	General Submittals
C	Air Quality Requirements
	C-1 Air Quality Monitoring Forms (AQ-SC3)
	C-2 Equipment Owner Letters and List (AQ-SC5)
	C-3 Heavy Equipment Used on the BSPP (AQ-SC5)
D	Biological Requirements
	D-1 WEAP Sign-In Sheets (BIO-6)
	D-2 Special-Status Species – Wildlife (Map)
Е	Monthly Report for Cultural Resources
F	Monthly Summary of Monitoring and Mitigation for Paleontological Resources
G	UXO Monitoring Forms
Н	Worker Safety-3
TAE	LES
1	Key Events List5
2	Fugitive Dust Response
3	Wildlife Mortalities

Project Incidents and Corrective Actions23

INTENTIONALLY LEFT BLANK



1 INTRODUCTION

The California Energy Commission (CEC), having the state statutory responsibility for licensing thermal power plants 50 megawatts (MW) and larger, as well as related facilities, approved the Blythe Solar Power Project (BSPP) Application for Certification (09-AFC-06) on September 15, 2010 and began the compliance proceeding under 09-AFC-6C. Eleven Monthly Compliance Reports (MCRs) were submitted to the CEC in 2010 and 2011 pursuant to Conditions of Certification (COCs) in the CEC Decision. Since that time, the BSPP has undergone a Petition to Amend (to photovoltaic technology), an environmental analysis of the proposed changes to the project pursuant to the California Energy Quality Act (CEQA), and change of ownership from Palo Verde Solar I, LLC, (Solar Millennium, LLC) to NextEra Energy Resources, LLC. The CEC Presiding Member's Proposed Decision (PMPD) for the modified project, which contained revised findings and COCs, was approved by the Commission on January 15, 2014. COC COM-6 in the PMPD requires NextEra Energy Resources, LLC to submit an MCR to the CEC Compliance Project Manager (CPM) on a monthly basis throughout construction. Additionally, certain COCs require monthly reporting and/or development of a mitigation plan, which often contain monthly reporting requirements.

The Bureau of Land Management (BLM), as the federal agency responsible for management of public lands on which the project is sited, approved the modified BSPP in a Record of Decision (ROD) for the project on August 1, 2014, and authorized the construction of the project in a Right-of-Way (ROW) Grant (serialized as CACA-048811) on August 12, 2014. Appendix 5, Adopted Mitigation Measures, of the BLM ROD, contains all ROW grant holder-proposed Design Features (DF) and Mitigation Measures for the project. Design Features in the ROD incorporate CEC COCs, some of which require monthly reporting.

INTENTIONALLY LEFT BLANK

2 CONSTRUCTION STATUS

2.1 Previous Reporting Period

The following construction activities occurred in December 2015, in accordance with the Limited Notice to Proceed (LNTP), issued by the CEC on January 16, 2015, and issued by the BLM on January 17, 2015, and the Full Notice to Proceed (FNTP) issued by the CEC and BLM on March 19, 2015:

Unit 1:

- Installed end of row piles and production piles
- DC Backfill
- Combiner Box Install & Terminating
- Tracker Install
- Torque Tubes Install
- Inverter Skids Install
- Inverter Skid Terminations
- Install PV Modules
- Install Motors
- SCADA Trenching & Backfill
- SCADA Cat 5 wiring

Substation:

- Capacitor bank termination
- Punch list

Unit 2:

- Trenching
- Pile Driving
- Pre-Drilling

Overhead Collection Line:

- Sagging and clipping
- Switchgear riser



2.2 Current Reporting Period

The following construction activities occurred in January 2016, in accordance with the Limited Notice to Proceed (LNTP), issued by the CEC on January 16, 2015, and issued by the BLM on January 17, 2015, and the Full Notice to Proceed (FNTP) issued by the CEC and BLM on March 19, 2015:

Unit 1:

- Installed end of row piles and production piles
- Apply Dust Palliative
- DC Backfill
- Combiner Box Install & Terminating
- Tracker Install
- Inverter Skids Install
- Inverter Skid Terminations
- Install PV Modules
- Install Motors
- SCADA Trenching, Wiring & Backfill
- Wire Management
- Punch List
- SCADA Cat 5 wiring
- Pre Commissioning/Commissioning

Unit 2:

- Install production piles
- AC Trenching
- AC Cable Install
- DC Trench
- DC Cable Install
- Fiber optic install
- Inverter Conduit/Ground Install
- Combiner Box Install
- PV Wire and Weatherheads Install
- DC Backfill



3 CONDITIONS OF CERTIFICATION

Compliance with CEC Conditions of Certification (COCs) (BSPP DFs) are categorized into the following sections, consistent with the CEC PMPD structures: Compliance and Closure (Section 3.1), Engineering (Section 3.2), Public Health and Safety (Section 3.3), Environmental (Section 3.4), and Local Impacts (Section 3.5).

3.1 Compliance and Closure

3.1.1 COM-5 Compliance Matrix

The project owner is required to submit a compliance matrix (in a spreadsheet format) with each monthly and Annual Compliance Report, which includes the status of all Compliance Conditions of Certification. The Compliance Matrix is provided in **Appendix A**.

3.1.2 COM-6 Monthly Compliance Reports and Key Events List

During construction, the project owner is required to submit Monthly Compliance Reports (MCRs) which include specific information, including an initial list of dates for each of the events identified on the Key Events List. This MCR is being submitted in accordance with COC COM-6. The Key Events List is provided in Table 1.

Table 1 Key Events List

Project Activity	Approximate Duration	Start Date	Status
Cacti Removal Unit 1	2 days	Jan 19, 2014	Complete
Cacti Removal Unit 2	2 days	Jul 20, 2015	Complete
Mowing Unit 1 (solar array)	2 weeks	Jan 21, 2014	Complete
Mowing Unit 2 (fence line)	3 days	Jan 21, 2014	Complete
Mowing Unit 2 (solar array)	10 days	Aug 3, 2015	Complete
Perimeter Fence Installation	3 Months	Feb 09, 2015	Complete
Gen-Tie Construction	3 +Months	Mar 2, 2015	Complete
Substation	10 Months	May 15, 2015	Complete
Unit 1 – Site Preparation	3 Months	Apr 15, 2015	Complete
Unit 2 – Site Preparation	3 Months	Aug 3, 2015	Complete
Unit 1 – Module Construction	12 Months	Jun 11, 2015	Ongoing
Unit 2 – Module Construction	12 Months	Oct 7, 2015	Ongoing

3.2 Engineering

3.2.1 GEN-2

Requirement: 60 days prior to the start of rough grading, the project owner shall submit

to the CBO and to the CPM the schedule, the master drawing and master specifications lists of documents to be submitted to the CBO for review and approval. These documents shall be the pertinent design documents for the major structures and equipment listed in Facility Design Table 2. Major structures and equipment shall be added to or deleted from the table only with CPM approval. The project owner shall provide schedule

updates in the monthly compliance report.

There are no schedule updates to provide. No schedule changes were made during this reporting period.

3.2.2 GEN-3

Requirement: Provide a copy of the CBO's receipt of payment to the CPM indicating

that applicable fees have been paid.

A copy of the Purchase Order (PO) executed between NextEra Energy Resources and WC³ for the purposes of performing full CBO services for the BSPP was provided to CEC on February 9, 2014 in order to demonstrate retention and funding of Safety Monitor services in accordance with WORKER SAFETY-4.

3.2.3 GEN-6

Requirement: Submit to the CPM a copy of the CBO's approval of the qualifications of

all special inspectors.

The special Inspector (MTGL) was approved on April 30, 2015. Work began in May 2015, primarily on civil-related items including compaction tests, etc.

3.2.4 GEN-7

Requirement: Submit a copy of the CBO's approval of any corrective action taken to

resolve a discrepancy to the CPM. If any corrective action is disapproved, the project owner shall advise the CPM, within five days, of the reason for disapproval and the revised corrective action to obtain CBO's approval.

On January 20, 2016 the CBO issued comments on the pile retrofit design. A copy of the comments is included in **Appendix B**.

3.2.5 GEN-8

Requirement: Within 15 days of the completion of any work, the project owner shall

submit to the CBO, with a copy to the CPM, in the next monthly compliance report, (a) a written notice that the completed work is ready for final inspection, and (b) a signed statement that the work conforms to

the final approved plans.

The overhead collection line is complete and letters from the engineer have been received. Notice will be submitted when Unit 1 is complete.

3.2.6 CIVIL-1

Requirement: Submit a copy of CBO approval of project design, erosion and

sedimentation control plan, signed and stamped (by responsible civil engineer) calculations and specifications, and soils/geotechnical/

foundation investigation reports.

The Drainage, Erosion, and Sediment Control Plan (DESCP) was submitted to the CBO in February 2015 and was approved in March 2015. The site-specific follow-up to the DESCP was issued on May 6, 2015. The CBO has elected not to review it, and it was posted on the CBO website for information purposes only in March 2015. The Site Grading plans were submitted to the CBO on April 28, 2015, and comments were issued on May 21, 2015. Responses to the comments were issued on May 27, 2015. The site grading plan was accepted on October 27, 2015. The Substation Grading Design was submitted on May 21, 2015.

3.2.7 CIVIL-3

Requirement: Submit a list of non-conformance reports (NCR) for the reporting month.

Nothing to report. Site grading activities began in May 2015, and there have been no non-compliance reports.

3.2.8 CIVIL-4

Requirement: Submit a copy of CBO approval of the final grading plans (including final

changes) and the responsible civil engineer's signed statement that the installation of the facilities and all erosion control measures were completed in accordance with the final approved combined grading plans,

and that the facilities are adequate for their intended purposes, along with a copy of the transmittal letter to the CPM.

Site grading was completed in December 2015. A copy of the final CBO approval is in progress and it is anticipated that it will be submitted when construction is complete.

3.2.9 STRUC-1

Requirement: Submit a copy of a statement from the CBO that the proposed structural

plans, specifications, and calculations have been approved and comply

with the requirements set forth in applicable engineering LORS.

Nothing to report. No proposed structural changes occurred during this reporting period.

3.2.10 STRUC-3

Requirement: Provide notification to the CPM that the CBO has approved design changes.

No requests for design changes were submitted this reporting period.

3.2.11 STRUC-4

Requirement: Provide copies of the CBO approvals of plan checks to the CPM and

provide a copy of the CBO's inspection approvals to the CPM following

completion of any inspection.

Nothing to report. There were no structural inspections or approvals made during this reporting period.

3.2.12 MECH-1

Requirement: Provide a copy of the transmittal letter conveying the CBO's inspection

approvals final plans, specifications, and calculations, including a copy of the signed and stamped statement from the responsible mechanical

engineer certifying compliance with applicable LORS.

Nothing to report. There were no mechanical submittals during this reporting period.

3.2.13 ELEC-1

Requirement: Provide a copy of the transmittal letter, including a signed and stamped

statement from the responsible electrical engineer attesting compliance

with applicable LORS.

Requirement:

Report: 1. Receipt or delay of major electrical equipment; 2. Testing or energization of major electrical equipment; and 3. A signed statement by the registered electrical engineer certifying that the proposed final design plans and specifications conform to requirements set forth in the Energy Commission decision.

Nothing to report. All ELEC-1 submittals have been accepted and provided in previous monthly compliance reports.

3.2.14 TSE-1

Requirement:

Prior to the start of construction of transmission facilities, provide a schedule of transmission facility design submittals, a master drawing list, a master specifications list, and a major equipment and structure list and any schedule updates in the monthly report.

Nothing to report during this reporting period.

Note: The master drawing list for the transmission line was previously submitted to the CBO and accepted. The approvals are filed under condition GEN-02-03 on WC3's portal established for CEC's use.

3.2.15 TSE-4

Requirement:

Prior to the start of each increment of construction, submit to the CBO for review and approval the final design plans, specifications, and calculations for equipment and systems of the power plant switchyard, outlet line, and termination, and provide a copy of the signed and stamped statement from the responsible electrical engineer verifying compliance with all applicable LORS. Provide a copy of the transmittal letter in the next Monthly Compliance Report.

Nothing to report. No new submittals were made during this reporting period.

3.2.16 WORKER SAFETY-3

Requirement:

Provide monthly safety inspection report from the Construction Safety Supervisor (CSS), to include: 1) Record of all employees trained for that month (all records shall be kept on site for the duration of the project); 2) a summary report of safety management actions and safety-related incidents that occurred during the month; 3) Report of any continuing or unresolved

situations and incidents that may pose danger to life or health; and a report of accidents and injuries that occurred during the month.

Jeff Barry has been designated as the CSS and was approved by the agencies on January 15, 2015. The information below provides a summary of training at the BSPP this reporting period:

- All personnel on site were required to undergo safety training, which was held in conjunction with the Worker's Environmental Awareness Training Program (WEAP). A record of personnel having received WEAP training is kept on site and is included in Appendix D of this report. A total of 36 employees new to the project site were WEAP-trained this reporting period.
- The safety management team conducted orientations for subcontractor groups as well as new Blattner Employees during this reporting period. JHA meetings are observed and participated in by Blattner Energy management. The safety management team observed all work throughout the day to help with any compliance issues. Temperatures were consistently under 80 degrees but hydration continued to be a training topic. Blattner conducted monthly audits and tool inspections. In addition, Blattner's C.A.T.S. process has been implemented and behavior-based safety observations are being completed. Blattner management also conducted a weekly safety drive through and held an American Red Cross First Aid/CPR/AED training for 24 Blattner team members.
- At this time there are no unresolved safety situations, and there were six incidents on site during this reporting period. The incidents included the following: (1) An employee experienced pain while placing PV Panels; (2) a front-end loader was damaged during an impact with another front-end loader; (3) a front-end loader window was damaged; (4) a loader came in contact with pallets; (5) a door closed on an employee's hand; and (6) a spreader bar was bent on a fork-carriage assembly. All incidents were addressed immediately by the construction management team and corrective actions were implemented to address each incident. Details about each of the safety incidents are included in **Appendix H**.

3.2.17 WORKER SAFETY-7

Requirement: Not less than fifteen (15) days after the start of site mobilization, provide documentation of first annual payment to RCFD.

The first annual payment was made on January 21, 2015, and documentation was provided in the March 2015 MCR.

3.2.18 **WORKER SAFETY-9**

Requirement: Include any and all comments received from the RCFD on fire detection

and suppression systems and proof that the required plan review and

inspection fees have been paid to the fire department.

Nothing to report. No comments were received from the RCFD and no inspection fees were paid during this reporting period.

WORKER SAFETY-10 3.2.19

Requirement: Include reports of heat-related and Valley Fever incidences.

Nothing to report. No heat-related or Valley Fever incidences were documented this reporting period.

3.3 **Environmental**

3.3.1 **AQ-SC-3: Construction Fugitive Dust Control (AQCMM Monthly Reporting)**

Requirement: Submit AQCMM compliance documentation.

In accordance with COC AQ-SC1, an authorized Air Quality Construction Mitigation Manager (AQCMM) has been assigned to this project. As per AQ-SC2, an Air Quality Construction Mitigation Plan (AQCMP) has been submitted and approved by the CEC.

Under the direction of the AQCMM and as per the AQCMP the following measures have been taken to maintain compliance:

- All workers have been instructed in fugitive dust prevention as part of their Workers **Environmental Awareness Program training**
- Unpaved roads and soil piles are stabilized as required
- Fugitive dust control mitigation measures are a topic at contractor daily tailboard meetings, depending upon weather conditions
- No vehicle exceeds 10 miles per hour on unpayed areas within the construction site, with the exception that vehicles may travel up to 25 miles per hour on stabilized unpaved roads as long as such speeds do not create visible dust emissions
- Speed limit signs are posted at the access roads for the full length of the project

- Track out prevention controls including the use and maintenance of rumble strips and pavement sweeping are in place and utilized daily
- All roads have had water applied to them regularly to reduce dust plumes from moving vehicles
- No diesel equipment has been allowed to idle in excess of 10 minutes.

On January 7, 2016, NextEra Energy Resources, LLC, submitted a letter to the CEC requesting approval for an additional AQCMM (Note: this person was previously approved as an AQCMM delegate), as well as an additional three (3) AQCMM delegates. The request was approved by the CEC on February 2, 2016.

The AQCMM daily monitoring forms are included in **Appendix C**.

3.3.2 AQ-SC-4: Dust Plume Response Requirement

Requirement: Submit information on dust plume observations, response, and list of equipment on site.

As per AQ-SC4, a policy of fugitive dust monitoring has been established for the BSPP. All slowdowns or work stoppages due to air quality concerns, as well as responses are documented in Table 2.

Table 2
Fugitive Dust Response

Date	Project Activity	Response	Duration/Notes
01/25/16	High Winds	Dust was subsided with increased watering.	Crews were observed adhering to speed restrictions and watering access roads to help
			reduce dust emissions.

3.3.3 AQ-SC-5: Diesel-Fueled Engine Control

Requirement: Submit compliance documentation for diesel emissions.

Letters from equipment rental facilities attesting to proper maintenance of their vehicles are provided in **Appendix C**.

A table including all heavy equipment used on the BSPP during this reporting period is also included in **Appendix C.**



3.3.4 BIO-2: Designated Biologist Duties

Requirement: Provide copies of all written reports and summaries that document

biological resources compliance activities.

The Designated Biologist (DB) oversaw biological monitoring activity this reporting period and served as the lead biological contact for the project owner and the agencies. The DB provided updates during daily morning tailboards regarding sensitive species buffer requirements, biological monitoring efforts and requirements per activity, and reminders of general project mitigation requirements (i.e., maintaining speed limits, checking under vehicles for wildlife prior to movement, etc.). Oversight and monitoring activities are more thoroughly described in the sections below.

3.3.5 BIO-4: Biological Monitor Duties

Requirement: Submit copies of all written reports and summaries that document

biological resources compliance activities, including those conducted by

Biological Monitors.

Biological monitors were present during all activities occurring on the ROW this reporting period. Biologist performed wildlife sweeps and provided clearances ahead of all construction activity and ensured that Environmentally Sensitive Area (ESA)-designated wildlife buffers were avoided by all crews. Biological monitors ensured that crews were working within designated work areas, checking for wildlife under parked vehicles, ensured that wildlife entrapment preventative measures (e.g., excavation sloping, covering excavation or equipment openings) were installed, and communicated with crews on trash collection and containment procedures. Refueling was observed taking place outside of jurisdictional waterway buffers in accordance with HAZ-13 and all equipment staged within designated areas had a containment bin or drip pan in place underneath to prevent soil contamination.

3.3.6 BIO-6, CUL-15, PAL-4: Worker Environmental Awareness Program (WEAP)

Requirement: Submit training records for the reporting period.

Personnel are required to undergo WEAP training prior to work at the BSPP. This is to ensure all project personnel are made aware of the environmental, natural, and cultural resources that exist or may exist at the BSPP, requirements for implementing work practices designed to protect those resources, and penalties associated with violating those requirements. All personnel receiving WEAP training are required to sign in at the beginning of training and receive hardhat stickers to verify that they have received training prior to work on the BSPP. WEAP attendees

8370 January 2016

are also required to provide weed wash certificates for personal vehicles and are provided with a sticker to place on their vehicle as a reminder to look under the vehicle before moving.

In January 2016, 36 people participated in the WEAP training, which brings the total number of people trained to date up to 946 people since construction began in January 2015. Training rosters are maintained at the project environmental office. Attendee sign-in sheets for project personnel who received WEAP training during this reporting period are included as **Appendix D**. In addition, a summary of the subcontractors receiving WEAP training is provided in section 3.2.16, WORKER SAFETY-3, above.

3.3.7 BIO-7: Biological Resources Mitigation Implementation and Monitoring Plan

Requirement:

Implementation of BRMIMP measures (for example, construction activities that were monitored, species observed) shall be reported in the Monthly Compliance Reports by the Designated Biologist.

The Designated Biologist and Biological Monitors have overseen all construction activities to ensure compliance with the BRMIMP. Implementation of measures specific to each mitigation plan (e.g., the Desert Tortoise Plan) is included within each section. During this reporting period, implementation of BRMIMP procedures included:

- Advising the Project Owner and Contractors on the implementation of the Biological Resource COCs;
- Scheduling and deploying the appropriate number of qualified biological monitors for the given activity;
- Supervising or conducting monitoring, and other biological resources compliance efforts particularly in areas requiring avoidance or containing sensitive biological resources and special status species;
- Conducting preconstruction biological clearance surveys;
- Informing the Project Owner and Contractors of any remedial measures, incidents or problem areas as necessary;
- Monitoring construction activities in specific areas for biological resource issues;
- Maintaining a daily log of monitoring events;
- Inspecting areas of active construction at beginning and end of day for trapped animals;
- Inspecting areas of high traffic activity for animals in harm's way; and
- Evaluating new temporary use areas for biological resources.

3.3.8 BIO-8: Impact Avoidance and Minimization Measures.

The following provides a summary on how minimization measures were implemented at the BSPP for biological resources:

Avoid Use of Toxic Substances. Toxic soil binders were not used on the project site. An approved palliative was applied to the main project road for soil stabilization in order to reduce potential for fugitive dust.

Monitor During Construction. Designated Biologists and Biological Monitors were present during all applicable construction activities. Environmental monitors were assigned to work with crews at the morning tailboard and each required construction crew had an archaeologist, Tribal Cultural Consultants (TCC), paleontologist, UXO monitor, and/or biologist, if appropriate.

Minimize Lighting Impacts. The construction contractor verified lights were pointed downwards at designated work areas and spillover onto adjacent native habitat was minimized.

Avoid Vehicle Impacts to Desert Tortoise. Signage has been placed along the ROW to notify motorists of the speed limit restrictions. In addition, stickers have been placed on all project vehicles reminding personnel to look under their vehicle for desert tortoise before moving their vehicle. Daily reminders to check under vehicles, and overall desert tortoise awareness, are provided at the morning tailboards by the Designated Biologist.

Minimize Standing Water. Water trucks are routinely being utilized to minimize fugitive dust emissions associated with construction activities. Water truck operators were reminded of the standing water requirements on a regular basis and no issues/concerns were reported.

Dispose of Road-Killed Animals. Three wildlife mortalities were reported this month (see Table 3 below).

Minimize Spills of Hazardous Materials. Construction crews have been observed placing drip pans beneath construction equipment at the completion of daily construction activities. In addition, spill kits are being maintained on construction equipment and at the laydown yards to clean up any spills that might result during construction activities. The construction contractor reports all spills to the environmental team, and the environmental monitors verify that spills are cleaned up in accordance with project requirements. In addition, when leaking equipment is identified, environmental monitors report that to the construction contractors, to ensure timely repairs minimizing the potential for continued leaks.

Worker Guidelines. During morning tailboards, construction crews were reminded of food waste and disposal protocols.

DUDEK

Avoid Spread of Noxious Weeds. See BIO-14

Nesting Bird Monitoring and Management Plan (NBMMP) Implementation. No active or potentially active nests were observed during this reporting period.

3.3.9 BIO-9 Desert Tortoise Clearance Surveys and Fencing

Requirement: Submit compliance documentation for all survey and fencing activity and

submit results of tortoise inspections.

In Unit 1 and 2, desert tortoise fencing is complete. Inspections of desert fence integrity were conducted throughout the reporting period.

3.3.10 BIO-11 Desert Tortoise Compliance Verification

Requirement: Beginning with the first month after clearing, grubbing, and grading are

completed and continuing every month until construction is complete, the project owner shall submit a report describing their results of the monthly

compliance inspections

Monthly Compliance Inspections Summary

The Designated Biologist and Biological Monitors remained on site on a daily basis while ground disturbance construction activities were taking place. Compliance with all impact avoidance and minimization measures were documented on daily observation forms and any concerns or issues were reported to the project owner.

Desert Tortoise exclusion fencing inspections were completed during this reporting period and will continue to be conducted on a monthly basis and after rainfall events, per the Desert Tortoise Translocation Plan. In general, the tortoise exclusion fencing was in good condition and no areas were reported as not being flush with the ground.

Environmental monitors implement desert tortoise awareness with all construction personnel to ensure adherence to the posted speed limit, looking under equipment and vehicles prior to moving, and ensuring a biological monitor is present when performing activities.

No observations of living, injured, or fatalities associated with Desert Tortoise were documented this reporting period.

3.3.11 BIO-13 Raven Management and Control Plan

Requirement: Conduct and submit monthly raven point count surveys of the Project

Disturbance Area (area to be disturbed during construction) during spring

(March – May) and fall (September – November).

In accordance with the Raven Management and Control Plan (September 2014), monthly point count surveys were not conducted during this reporting period, as they are only required from March–May and September–November. General raven observations, however, were made and recorded throughout the month. During the month of January, 26 raven observations were documented during routine construction monitoring.

Avian and Wildlife Carcass Removal

In accordance with the Biological Opinion and the Special Purpose Utility Permit (SPUT) wildlife mortalities are reported on a monthly basis. All avian mortalities are collected, bagged, labeled, and kept in the on-site freezer. Table 3, Wildlife Mortalities, includes a complete summary of mortalities this month. No mortalities resulted in incidental take under the USFWS BO, SPUT, or CDFW ITP.

Table 3
Wildlife Mortalities

Date	Number of Mortalities	Species	Location
01/14/16	1	Zebra-tailed Lizard	Unit 2
01/20/16	1	Merriam's Kangaroo Rat	Unit 1
01/27/16	1	Desert Iguana	Unit 2

Impact Avoidance Measures

Measures being implemented by the construction contractors and overseen by the environmental monitors included minimizing ponding water, managing waste, and removing carcasses (wildlife attractants). Particular attention is paid to the water truck fill stations or "J" towers to ensure ponding water does not occur, and raking/grading is conducted as needed to aid in prevention of ponding water. Water truck drivers were also asked to avoid overfilling their trucks and wait for the appropriate interval of time to allow water from the towers to drain into the truck after the valves are turned off before leaving the tower. Additionally, riprap, or large stones, were installed underneath the Unit 1 J towers to help minimize standing water.

Throughout the reporting period, environmental monitors verified that construction crews disposed of refuse and waste appropriately. All waste debris was placed in sealed containers and

removed items to identified receptacles. If construction crews were observed leaving waste out for any extended period of time, they were immediately instructed to collect debris and place them in the sealed containers. Furthermore, monitors frequently reminded crews at the morning tailboards of the importance of collecting and disposing of waste daily. All dumpsters were labeled to alert project personnel of appropriate containers to dispose refuse in, e.g., construction waste, cardboard, trash, etc.

3.3.12 BIO-14 Weed Management Plan

Requirement: During the construction phase, weed management activities will be

documented as part of the Monthly Compliance Report (Section 7.1 of

the Plan)

As part of the MCR submittals, the Weed Management Plan requires the following information to be included on a monthly basis:

- Findings on location, type, extent, and density of invasive weeds observed at the Project site
- Management efforts, including date, location, type of treatment implemented, and results.
 Ongoing evaluation of success of treatment
- Information on implementation and success of preventative measures, including summary data of use and data on the WEAP, including participants

All vehicles and off-road construction equipment are required to be free of invasive debris prior to arriving on the ROW. Environmental monitors collect weed wash certificates from all personnel prior to arriving on site and inspect off-road equipment for invasive debris. Weed wash certificates are on file at the BSPP project site. Upon completion of inspections of off-road equipment, a weed inspection certification sticker is placed on the construction equipment, if required, verifying that the equipment is clean of invasive debris prior to being used along the ROW.

WEAP training was administered to all new personnel on the project site (see BIO-6) and included information regarding preventative measures for the spread of invasive weeds. Invasive weeds were not observed at the BSPP this reporting period.

3.3.13 BIO-17 American Badger and Desert Kit Fox Impact Avoidance and Minimization Measures

Requirement: Submit American Badger and Desert Kit Fox mitigation compliance documentation.

Table 4, American Badger and Desert Kit Fox Activity, summarizes activity on the site for the month of December (see **Appendix D** for a map of the den locations).

Table 4
American Badger and Desert Kit Fox Activity

Location	Species	ID	Buffer	Status	Management Status		
	Kit Fox Dens						
Unit 1	Kit Fox	DKF 1319	50 feet	Active	Den remained active and was routinely spot- checked daily by biological monitors. The den is considered to likely be a natal denning site; and therefore, the buffer is expected to be expanded to 500ft pending further agency direction.		
Unit 1	Kit Fox	Den 1436	50 feet	Inactive	01/23/16: A new potentially active kit fox den was observed in J1 of Unit 1. 01/28/16: Following CDFW approval, the den was successfully excavated and collapsed.		

Impact Avoidance Measures: In accordance with the DKFABMMP the following protection measures were implemented daily:

Speed Limits. All construction personnel attended a WEAP training prior to working on site, which included details regarding standard project speed limits and possible reduced speed limits around active dens. Signage has been placed along the ROW notifying construction personnel of the standard or reduced speed limits crews are also reminded at each morning tailboard of speed limit reductions. Additional road signs defining nighttime speed restrictions as defined in the American Badger and Desert Kit Fox Plan were also installed. Environmental monitors did not observe any issues/concerns with adherence to the speed limit provisions during this reporting period.

No-Disturbance Buffers: See Table 4 for details.

Excavations: One excavation took place during this reporting period. See Table 4 for details.

3.3.14 BIO-18 Burrowing Owl Impact Avoidance, Minimization, and Compensation Measures

Requirement: Submit burrowing owl mitigation compliance documentation.

No pre-construction surveys for burrowing owl were completed during this reporting period.

3.3.15 BIO-19 Special-Status Plant Impact Avoidance, Minimization, and Compensation

Requirement: Submit compliance documentation of special-status plant avoidance and

minimization measures.

As documented in the Plan, Abrams' spurge (*Euphorbia* [*Chamaesyce*] *abramsiana*) a California Native Plant Society Rare Plant Rank 2B.2 and California Natural Diversity Database (CNDDB) Rank G4/S2) was observed in 2012 along the east-west alignment of the access road shared with the McCoy Solar Energy Project, as well as in Unit 4 of the BSPP.

In accordance with the Special-status Plant Protection Plan (September 2014), the WEAP administered in accordance with BIO-6, CUL-15, and PAL-4 included training components specific to protection of Abrams' spurge.

Per BIO-19 Section C, avoidance on the linear facilities is required; however, avoidance is not required on the solar plant site. If CNPS CRPR 1 or Abrams' spurge plants are detected along the access road during construction, the avoidance and minimization measures per the Plan will be implemented.

3.3.16 **SOIL AND WATER-1**

Requirement: Submit documentation regarding compliance with DESCP.

A revised Drainage Report was provided to the CBO as part of SOIL&WATER-11 on March 19, 2015. Best Management Practice (BMP) installation began for Unit 2 during the week of March 30. In addition, SWPPP inspections are performed weekly, before and after rain events, and at 24-hour intervals during extended rain events, in accordance with the DESCP.

3.3.17 SOIL AND WATER-4

Requirement: Beginning six months after the start of construction, the project owner

shall prepare a semi-annual summary of amount of water used for construction purposes. The summary shall include the monthly range and

monthly average of daily water usage in gallons per day.

Water for construction is currently being pumped from BSPP Well-1. Well measurements will be taken concurrent with transponder installation and a monitoring report will be issued under separate cover. Groundwater monitoring is currently occurring on a quarterly basis at the BSPP.

3.3.18 CUL-16 Construction Monitoring Program

Requirement: Provide a copy of the monthly summary report of cultural resources-

related monitoring prepared by the Cultural Resources Specialist (CRS) and attach any new DPR 523A forms completed for finds treated

prescriptively, as specified in the CRMMP.

A monthly summary report, which will include any new DPR 523A forms has been prepared by the CRS in accordance with this requirement and is submitted to the agencies under separate confidential cover. A copy of this summary report, with confidential information redacted, is included in **Appendix E**.

3.3.19 PAL-5

Requirement: Summary of monitoring and paleontological activities (to be submitted by

the PRS).

The Paleontological Resources Monitoring and Mitigation Plan (PRMMP) for the BSPP (June 2014), prepared in accordance with PAL-3, includes a discussion regarding what locations and activities require paleontological monitoring at the BSPP. Paleontological monitoring is required (1) where construction activities will disturb previously undisturbed sediment that is determined to have a high paleontological resource potential (paleontological sensitivity), and (2) in areas where the depth of prior disturbance is determined to be shallower than the planned depth of excavation. Areas where sediment will be buried but not otherwise disturbed, if any, will not be monitored. In general, monitoring duration (full-time or part-time) varies by sensitivity of resources and excavation depths.

No construction-related grading, excavation, trenching, or augering in areas where potential fossil-bearing materials have been identified took place during this period. Consequently, no paleontological monitoring took place, per the terms of Condition of Certification PAL-5. A non-confidential monthly project memo is included in **Appendix F**.

No fossils were collected. No significant fossil resources were impacted by construction activity, and no concerns regarding paleontological resources were identified during paleontological monitoring.

3.3.20 WASTE-1 UXO Identification, Training and Reporting Plan

Requirement: Submit Monthly Progress Reports and MEC/UXO work in progress

(identified in Plan).

A UXO technician was available to respond to a MEC or UXO discovery during all intrusive and ground disturbing activities. No UXO were discovered during this reporting period. The report describing UXO monitoring activities is included in **Appendix G**.

3.3.21 WASTE-5 Hazardous Waste Generator Identification Number

Requirement: Submit identification number following receipt from EPA or a new

number or modification of an existing number prior to generating

hazardous waste at the project site.

Documentation of the Hazardous Waste Generator Identification Number from the EPA was provided in the March 2015 MCR.

3.4 Local Impacts

3.4.1 TRANS-3 Limitations on Vehicle Size and Weight

Requirement: Report permits received from Caltrans and/or County for overweight or

oversized vehicles and any other necessary transportation permits to the CPM.

No new transportation permits for overweight or oversized vehicles were received for the project during this reporting period.

3.4.2 TRANS-4 Encroachment into Public Rights of Way

Requirement: Report encroachment permits received from Caltrans and/or County to

the CPM.

No new permits from Caltrans or the County were received this reporting period.

3.4.3 TRANS-6 Securing Permits/Licenses to Transport Hazardous Materials

Requirement: Report hazardous material transport permits received to the CPM.

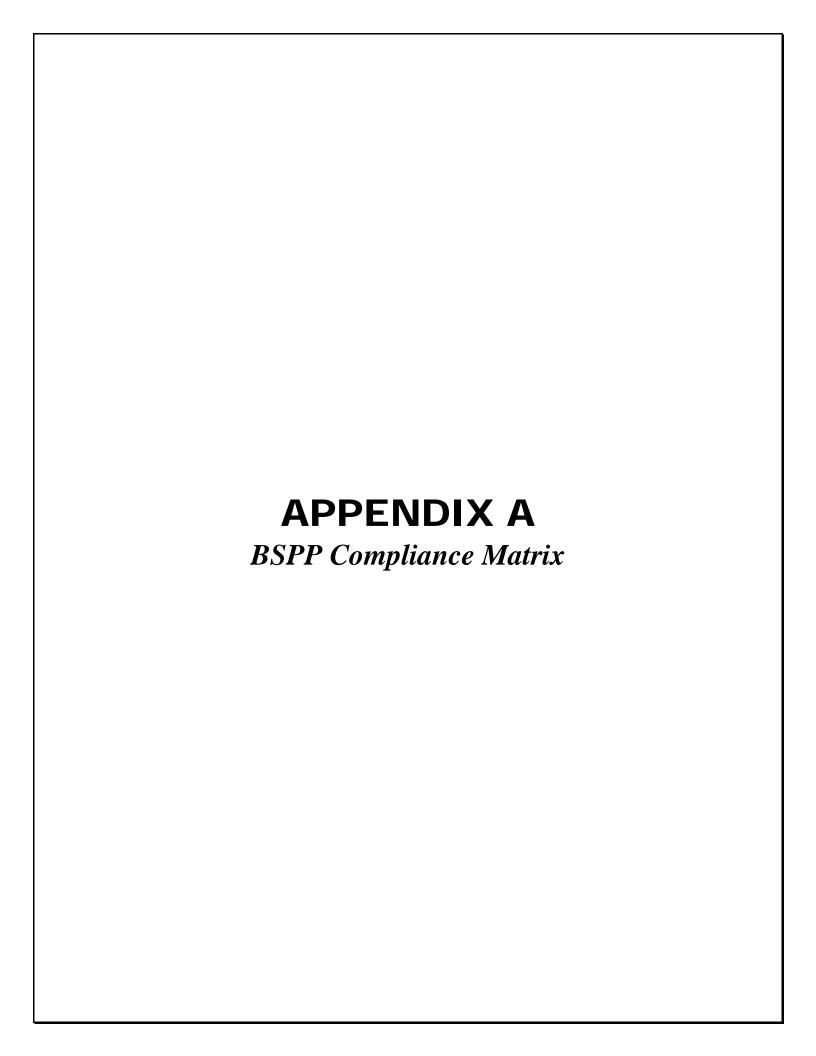
No permits/licenses were acquired by the project owner and/or subcontractors concerning the transport of hazardous substances this reporting period.

3.5 Project Incidents and Corrective Actions

No non-compliance incidents were issued during this reporting period; however, project incidents and corrective actions were identified and will be tracked as part of monthly compliance reporting, as presented in Table 5, Project Incidents and Corrective Actions.

Table 5
Project Incidents and Corrective Actions

Incident Number	Date of Incident	Description of Incident	Description of Corrective Action
1	01/05/16; 01/18/16- 01/21/16; 01/25/16- 01/29/16	Trash: Trash was observed at various locations on site.	Contractor was notified of trash in buggies, wind-blown trash, and trash cans with missing lids. Trash was cleaned up and missing lids were placed on open cans. Trash disposal protocol was reiterated at morning tailboards. Responsible individuals re-took WEAP training.
2	01/08/16-01/15/16; 01/25/16	Pooling Water: The J-tower was observed leaking; causing pooling water. In addition, 1-2 inches of water was observed in the septic tank holding area and standing liquid was noted with cement debris in washout kiddie pool.	Contractor was notified and ponded water at J-tower was dispersed and more gravel was added to the area and the leak was fixed. The water in the septic tank holding area was pumped out. The standing liquid in the washout kiddie pool was discussed at foremen tailboard and the water was removed



Blythe Solar Power Project Units 1 and 2 Construction Compliance Matrix

Updated: 2/1/16

Status Legend	Start of Construction (FNTP)	1/5/15	
Complete	Start of Substation Work	2/1/15	
On Track	Commercial Operation Date Unit 1 1	5/1/16	
Submittal and/or Notification Required	First Sync To Grid	12/15/2015	
Overdue	Commercial Operation Date Unit 2		
No Action Unless Event Occur			

Item #	Activity Description	Technical Area	Cond. #	Status	Submittal Date	Agency Approval
1	Unrestricted Access. The project owner shall take all steps necessary to ensure that the CPM, responsible Energy Commission staff, and delegate agencies or consultants have unrestricted access to the facility site, related facilities, project-related staff, and the records maintained on-site to facilitate audits, surveys, inspections, and general or closure-related site visits.	Compliance	COM-1	Information Only		
2	Compliance Record. The project owner shall maintain electronic copies of all project files and submittals on-site, or at an alternative site approved by the CPM, for the operational life and closure of the project.	Compliance	COM-2	Ongoing		
3	Energy Commission staff and delegate agencies shall, upon request to the project owner, be given unrestricted access to the files maintained pursuant to this condition.	Compliance	COM-2	Ongoing		
4	Compliance Verification Submittals. Verification lead times associated with the start of construction or closure may require the project owner to file submittals during the AFC process, particularly if construction is planned to commence shortly after certification. The verification procedures, unlike the conditions, may be modified as necessary by the CPM.	Compliance	COM-3	Ongoing		
5	A cover letter from the project owner or an authorized agent is required for all compliance submittals and correspondence pertaining to compliance matters.	Compliance	COM-3	Ongoing		
6	All reports and plans required by the project's conditions of certification shall be submitted in a searchable electronic format (.pdf, MS Word or Excel, etc.) and include standard formatting elements such as a table of contents, identifying by title and page number, each section, table, graphic, exhibit, or addendum.	Plans	COM-3	Ongoing		
7	The project owner is responsible for the content and delivery of all verification submittals to the CPM, whether the actions required by the verification were satisfied by the project owner or an agent of the project owner. All submittals shall be accompanied by an electronic copy on an electronic storage medium, or by e-mail, as agreed upon by the CPM.	Compliance	COM-3	Ongoing		
	Prior to start of construction, the project owner will submit to the CPM a compliance matrix including only those conditions that must be fulfilled before the start of construction.	Compliance	COM-4	Complete	11/5/2014	

Item #	Activity Description	Technical Area	Cond. #	Status	Submittal Date	Agency Approval
9	Site mobilization and construction activities will not start until all of the following occur: submittal of the pre-construction matrix and compliance verifications pertaining to all pre-construction conditions of certification, and the CPM has issued an authorization to construct letter to the project owner.	Matrix	COM-4	Complete		
10	Compliance Matrix. The project owner shall submit a compliance matrix to the CPM with each MCR and ACR. The compliance matrix provides the CPM with the status of all conditions of certification in a spreadsheet format.	Matrix	COM-5	MCR		
11	Monthly Compliance Reports and Key Events List. The first MCR is due one (1) month following the docketing of the project's Decision, unless otherwise agreed to by the CPM.	Compliance	COM-6	MCR		
12	During project pre-construction, construction, or closure, the project owner or authorized agent shall submit an electronic searchable version of the MCR within ten (10) business days after the end of each reporting month, unless otherwise specified by the CPM. MCRs shall be clearly identified for the month being reported. The searchable electronic copy may be filed on an electronic storage medium or by email, subject to CPM approval.	Compliance	COM-6	MCR		
13	Annual Compliance Reports. After construction is complete, the project owner shall submit searchable electronic ACRs instead of MCRs. ACRs shall be completed for each year of commercial operation, may be required for a specified period after decommissioning to monitor closure compliance, as specified by the CPM, and are due each year on a date agreed to by the CPM.	Compliance	COM-7	ACR		
14	Confidential Information. Any information that the project owner designates as confidential shall be submitted to the Energy Commission's Executive Director with an application for confidentiality, pursuant to Title 20, California Code of Regulations, section 2505 (a).	General	COM-8	Ongoing		
15	Annual Energy Facility Compliance Fee. Pursuant to the provisions of section 25806 (b) of the Public Resources Code, the project owner is required to pay an annually adjusted compliance fee.	Compliance	COM-9	Ongoing	1-Jul-16	
16	Amendments, Staff-Approved Project Modifications, Ownership Changes, and Verification Changes. The project owner shall petition the Energy Commission, pursuant to Title 20, California Code of Regulations, section 1769, to modify the design, operation, or performance requirements of the project or linear facilities, or to transfer ownership or operational control of the facility.	General	COM-10	Ongoing		

Item #	Activity Description	Technical Area	Cond. #	Status	Submittal Date	Agency Approval
17	Reporting of Complaints, Notices, and Citations. Prior to the start of construction or decommissioning, the project owner shall send a letter to property owners within one (1) mile of the project, notifying them of a telephone number to contact project representatives with questions, complaints, or concerns. If the telephone is not staffed twenty-four (24) hours per day, it shall include automatic answering with a date and time stamp recording.	Compliance	COM-11	Complete	12/4/2014	
18	The project owner shall respond to all recorded complaints within twenty-four (24) hours or the next business day. The project site shall post the telephone number on-site and make it easily visible to passersby during construction, operation, and closure. The project owner shall provide the contact information to the CPM who will post it on the Energy Commission's web page at http://www.energy.ca.gov/sitingcases/blythe_solar/. The project owner shall report any disruption to the contact system or telephone number change to the CPM promptly, to allow the CPM to update the Energy Commission's facility webpage accordingly.	Compliance	COM-11	Ongoing		
19	In addition to including all complaints, notices, and citations included with the MCRs and ACRs, within ten (10) days of receipt, the project owner shall report, and provide copies to the CPM, of all complaints.	Compliance	COM-11	Ongoing		
20	Emergency Response Site Contingency Plan. No less than sixty (60) days prior to the start of commercial operation, or other date agreed to by the CPM, the project owner shall submit for CPM review and approval, an Emergency Response Site Contingency Plan (Contingency Plan).	Plans	COM-12	Ongoing	3/2/16	
21	Within one (1) hour, the project owner shall notify the CPM or Compliance Office Manager, by telephone and e-mail, of any incident at the power plant or appurtenant facilities that results or could result in any of the following: 1. reduction in the facility's ability to respond to dispatch (excluding forced outages caused by protective equipment or other typically encountered shutdown events); 2. health and safety impacts on the surrounding population; 3. property damage off-site; 4. response by off-site emergency response agencies; 5. serious on-site injury; 6. serious environmental damage; or 7. emergency reporting to any federal, state, or local agency. The notice shall describe the circumstances, status, and expected duration of the incident.	Incident	COM-13	Ongoing		

2/10/2016 BlytheMCRMatrix020116.xlsx

INTERNAL WORKING DOCUMENT

Item #	Activity Description	Technical Area	Cond. #	Status	Submittal Date	Agency Approval
22	Within one (1) week of the incident, the project owner shall submit to the CPM a detailed incident report, which shall include, as appropriate, the following information: 1. a brief description of the incident, including its date, time, and location; 2. a description of the cause of the incident, or likely causes if it is still under investigation; 3. the location of any off-site impacts; 4. description of any resultant impacts; 5. a description of emergency response actions associated with the incident; 6. identification of responding agencies; 7. identification of emergency notifications made to other federal, state, and/or local agencies; 8. identification of any hazardous materials released and an estimate of the quantity released; 9. a description of any injuries, fatalities, or property damage that occurred as a result of the incident; 10. fines or violations assessed or being processed by other agencies; 11. name, phone number, and e-mail address of the appropriate facility contact person having knowledge of the event; and 12. corrective actions to prevent a recurrence of the incident.	Incident	COM-13	Ongoing		
23	The project owner shall maintain all incident report records for the life of the project, including closure. After the submittal of the initial report for any incident, the project owner shall submit to the CPM copies of incident reports within twenty-four (24) hours of a request	Incident	COM-13	Ongoing		
24	Non-Operation. If the facility ceases operation temporarily, either planned or unplanned, for longer than one (1) week (or other CPM- approved date), but less than three (3) months (or other CPM- approved date), the project owner shall notify the CPM, interested agencies, and nearby property owners. Notice of planned non- operation shall be given at least two (2) weeks prior to the scheduled date. Notice of unplanned non-operation shall be provided no later than one (1) week after non-operation begins.	Non-Operation	COM-14	Ongoing		
25	Written updates to the CPM for non-operational periods, until operation resumes, shall include: 1. progress relative to the schedule; 2. developments that delayed or advanced progress or that may delay or advance future progress; 3. any public, agency, or media comments or complaints; and 4. projected date for the resumption of operation.		COM-14	Ongoing		
26	During non-operation, all applicable conditions of certification and reporting requirements remain in effect. If, after one (1) year from the date of the project owner's last report of productive Repair/Restoration Plan work, the facility does not resume operation or does not provide a plan to resume operation, the Executive Director may assign suspended status to the facility and recommend commencement of permanent closure activities. 1. If the facility has a closure plan, the project owner shall update it and submit it for Energy Commission review and approval. 2. If the facility does not have a closure plan, the project owner shall develop one consistent with the requirements in this Compliance Plan and submit it for Energy Commission review and approval.		COM-14	Ongoing		

Item #	Activity Description	Technical Area	Cond. #	Status	Submittal Date	Agency Approval
27	To assure satisfactory long-term site maintenance and adequate closure for "the whole of a project," the project owner shall submit a Provisional Closure Plan and Cost Estimate for CPM review and approval within sixty (60) days after the start of commercial operation. The project owner shall include an updated Provisional Closure Plan and Cost Estimate in every fifth-year ACR for CPM review and approval. The Provisional Closure Plan and Cost Estimate shall consider applicable final closure plan requirements, including interim and long-term, post-closure site maintenance costs, and reflect:	Plans	COM-15	Ongoing	6/30/16	
28	At least three (3) years prior to initiating a permanent facility closure, the project owner shall submit for Energy Commission review and approval, a Final Closure Plan and Cost Estimate, which includes any long-term, post-closure site maintenance and monitoring.	Deconstruction	COM-15	Ongoing		
29	If an Energy Commission-approved Final Closure Plan and Cost Estimate is not implemented within one (1) year of its approval date, it shall be updated and re-submitted to the Commission for supplementary review and approval.		COM-15	Ongoing		
30	Air Quality Construction Mitigation Manager (AQCMM): The project owner shall designate and retain an on-site AQCMM who shall be responsible for directing and documenting compliance with Conditions of Certification AQ-SC3, AQ-SC4 and AQ-SC5 for the entire project site and linear facility construction. The on-site AQCMM may delegate responsibilities to one or more AQCMM Delegates. The AQCMM and AQCMM Delegates shall have full access to all areas of construction on the project site and linear facilities, and shall have the authority to stop any or all construction activities as warranted by applicable construction mitigation Conditions. The AQCMM and AQCMM Delegates may have other responsibilities in addition to those described in this Condition. The AQCMM shall not be terminated without written consent of the Compliance Project Manager (CPM).	Ground	AQ-SC-1	Complete	11/5/2014	12/10/2014
31	At least 30 days prior to the start of ground disturbance, the project owner shall submit to the CPM for approval, the name, resume, qualifications, and contact information for the on-site AQCMM and all AQCMM Delegates.	Ground	AQ-SC-1	Complete	11/5/2014	12/10/2014
32	At least 30 days prior to the start of any ground disturbance, the project owner shall submit the Air Quality Construction Mitigation Plan AQCMP to the CPM for approval. The AQCMP shall include effectiveness and environmental data for the proposed soil stabilizer. The CPM will notify the project owner of any necessary modifications to the plan within 15 days from the date of receipt.	Ground	AQ-SC-2	Complete	9/12/2014	
33	The main access roads through the facility to the power block areas will be either paved or stabilized using soil binders, or equivalent methods, to provide a stabilized surface that is similar for thepurposes of dust control to paving, that may or may not include a crushed rock (gravel or similar material with fines removed) top layer, prior to initiating construction in the main power block area, and delivery areas for operations materials (chemicals, replacement parts, etc.) will be paved or treated prior to taking initial deliveries	Dust	AQ-SC-3	Complete		

						TERNAL WOR
Item #	Activity Description	Technical Area	Cond. #	Status	Submittal Date	Agency Approval
34	All unpaved construction roads and unpaved operation and maintenance site roads, as they are being constructed, shall be stabilized with a non-toxic soil stabilizer or soil weighting agent that can be determined to be both as efficient or more efficient for fugitive dust control as ARB approved soil stabilizers, and shall not increase any other environmental impacts including loss of vegetation to areas beyond where the soil stabilizers are being applied for dust control. All other disturbed areas in the project and linear construction sites shall be watered as frequently as necessary during grading (consistent with Biology Conditions of Certification that address the minimization of standing water); and after active construction activities shall be stabilized with a non- toxic soil stabilizer or soil weighting agent, or alternative approved soil stabilizing methods, in order to comply with the dust mitigation objectives of Condition of Certification AQ-SC4. The frequency of watering can be reduced or eliminated during periods of precipitation.	Dust	AQ-SC-3	Ongoing	Date	Approval
35	No vehicle shall exceed 10 miles per hour on unpaved areas within the construction site, with the exception that vehicles may travel up to 25 miles per hour on stabilized unpaved roads as long as such speeds do not create visible dust emissions.	Roads	AQ-SC-3	Ongoing		
36	Visible speed limit signs shall be posted at the construction site entrances.	Signs	AQ-SC-3	Complete		
37	All construction equipment vehicle tires shall be inspected and washed as necessary to be cleaned free of dirt prior to entering paved roadways.	Dust	AQ-SC-3	Ongoing		
38	Gravel ramps of at least 20 feet in length must be provided at the tire washing/cleaning station.	Ramps	AQ-SC-3	Complete		
39	All unpaved exits from the construction site shall be graveled or treated to prevent track-out to public roadways.	Roads	AQ-SC-3	Complete		
40	All construction vehicles shall enter the construction site through the treated entrance roadways, unless an alternative route has been submitted to and approved by the CPM.	Roads	AQ-SC-3	Ongoing		
41	Construction areas adjacent to any paved roadway below the grade of the surrounding construction area or otherwise directly impacted by sediment from site drainage shall be provided with sandbags or other equivalently effective measures to prevent run-off to roadways, or other similar run-off control measures as specified in the Storm Water Pollution Prevention Plan (SWPPP), only when such SWPPP measures are necessary so that this Condition does not conflict with the requirements of the SWPPP.	Stormwater	AQ-SC-3	Complete		
42	All paved roads within the construction site shall be swept daily or as needed (less during periods of precipitation) on days when construction activity occurs to prevent the accumulation of dirt and debris.	Roads	AQ-SC-3	Ongoing		

Item #	Activity Description	Technical Area	Cond. #	Status	Submittal Date	Agency Approva
43	At least the first 500 feet of any paved public roadway exiting the construction site or exiting other unpaved roads en route from the construction site or construction staging areas shall be swept as needed (less during periods of precipitation) on days when construction activity occurs or on any other day when dirt or runoff resulting from the construction site activities is visible on the public paved roadways.	Roads	AQ-SC-3	Ongoing		
44	All vehicles that are used to transport solid bulk material on public roadways and that have potential to cause visible emissions shall be provided with a cover, or the materials shall be sufficiently wetted and loaded onto the trucks in a manner to provide at least one foot of freeboard.	Transportation	AÇ-SC-S	Ongoing		
45	Wind erosion control techniques (such as windbreaks, water, chemical dust suppressants, and/or vegetation) shall be used on all construction areas that may be disturbed. Any windbreaks installed to comply with this Condition shall remain in place until the soil is stabilized or permanently covered with vegetation.	Erosion and Sediment Control	AQ-SC-3	Ongoing		
			AQ-SC-3	Ongoing		
46	The AQCMM shall provide the CPM in the Monthly Compliance Report to include the following to demonstrate control of fugitive dust emissions: A. A summary of all actions taken to maintain compliance with this Condition; B. Copies of any complaints filed with the District in relation to project construction; and C. Any other documentation deemed necessary by the CPM or AQCMM to verify compliance with this Condition. Such information may be provided via electronic format or disk at the project owner's discretion.	Dust	AQ-SC-3	MCR		
47	Dust Plume Response Requirement: The AQCMM or an AQCMM Delegate shall monitor all construction activities for visible dust plumes. Observations of visible dust plumes that have the potential to be transported (A) off the project site and within 400 feet upwind of any regularly occupied structures not owned by the project owner or (B) 200 feet beyond the centerline of the construction of linear facilities indicate that existing mitigation measures are not resulting in effective mitigation. The AQCMP shall include a section detailing how the additional mitigation measures will be accomplished within the time limits specified. The AQCMM or Delegate shall implement the following procedures for additional mitigation measures in the event that such visible dust plumes are observed.	Dust				
48	The AQCMM shall provide the CPM a Monthly Compliance Report to include: A. A summary of all actions taken to maintain compliance with this Condition; B. Copies of any complaints filed with the District in relation to project construction; and C. Any other documentation deemed necessary by the CPM or AQCMM to verify compliance with this Condition. Such information may be provided via electronic format or disk at the project owner's discretion.	Compliance	AQ-SC-4	Ongoing		

Item #	Activity Description	Technical Area	Cond. #	Status	Submittal	Agency
iteiii #		Technical Area	Cond. #	Status	Date	Approval
49	Diesel-Fueled Engine Control: The AQCMM shall submit to the CPM, in the Monthly Compliance Report, a construction mitigation report that demonstrates compliance with the AQCMP mitigation measures for purposes of controlling diesel construction-related emissions. The following off-road diesel construction equipment mitigation measures shall be included in the Air Quality Construction Mitigation Plan (AQCMP) required by AQ-SC2, and any deviation from the AQCMP mitigation measures shall require prior and CPM notification and approval.	Compliance	AQ-SC-5	MCR		
50	 a. All diesel-fueled engines used in the construction of the facility shall have clearly visible tags issued by the on-site AQCM showing that the engine meets the Conditions set forth herein. b. All construction diesel engines with a rating of 50 hp or higher shall meet, at a minimum, the Tier 3 California Emission Standards for Off-Road Compression-Ignition Engines, as specified in California Code of Regulations, Title 13, section 2423(b)(1), unless a good faith effort to the satisfaction of the CPM that is certified by the on-site AQCMM demonstrates that such engine is not available for a particular item of equipment. 	Equipment	AQ-SC-5	Ongoing		
51	 d. All heavy earth-moving equipment and heavy duty construction- related trucks with engines meeting the requirements of (b) above shall be properly maintained and the engines tuned to the engine manufacturer's specifications. e. All diesel heavy construction equipment shall not idle for more than ten minutes. Vehicles that need to idle as part of their normal operation (such as concrete trucks) are exempted from this requirement. f. Construction equipment will employ electric motors when feasible. 	Equipment	AQ-SC-5	Ongoing		
52	The AQCMM shall include in the Monthly Compliance Report the following to demonstrate control of diesel construction-related emissions: A. A summary of all actions taken to control diesel construction related emissions; B. A list of all heavy equipment used on site during that month, including the owner of that equipment and a letter from each owner indicating that equipment has been properly maintained; and C. Any other documentation deemed necessary by the CPM or AQCMM to verify compliance with this Condition. Such information may be provided via electronic format or disk at the project owner's	Compliance	AQ-SC-5	MCR		
53	The project owner, when obtaining dedicated on-road or off-road vehicles for panel washing activities and other facility maintenance activities, shall only obtain vehicles that meet California on-road vehicle emission standards or appropriate U.S.EPA/California off-road engine emission standards for the latest model year available when obtained.	Equipment	AQ-SC-6	Ongoing		
54	At least 30 days prior to the start commercial operation, the project owner shall submit to the CPM a copy of the plan that identifies the size and type of the on-site vehicle and equipment fleet and the vehicle and equipment purchase orders and contracts and/or purchase schedule. The plan shall be updated every other year and submitted in the Annual Compliance Report.	Equipment	AQ-SC-6	Ongoing	4/1/16	
55	The Site Operations Fugitive Dust Control Plan shall include the use of durable non-toxic soil stabilizers on all regularly used unpaved roads and disturbed off-road areas, or alternative methods for stabilizing disturbed off-road areas, within the project boundaries, and shall include the inspection and maintenance procedures that will be undertaken to ensure that the unpaved roads remain stabilized.	Dust	AQ-SC-7	Ongoing		

14 a va 44	Activity Description	Taskwisel Avec	Cond #	Chahua	Submittal	Agency
Item #		Technical Area	Cond. #	Status	Date	Approval
56	At least 30 days prior to start of commercial operation, the project owner shall submit to the CPM for review and approval a copy of the Site Operations Dust Control Plan that identifies the dust and erosion control procedures, including effectiveness and environmental data for the proposed soil stabilizer, that will be used during operation of the project and that identifies all locations of the speed limit signs.	Dust	AQ-SC-7	Ongoing	4/1/16	
57	Within 60 days after commercial operation, the project owner shall provide to the CPM a report identifying the locations of all speed limit signs, and a copy of the project employee and contractor training manual that clearly identifies that project employees and contractors are required to comply with the dust and erosion control procedures and on-site speed limits.			Ongoing	6/30/16	
58	The project owner shall not use any hazardous materials not listed in Appendix A, below, or in greater quantities or strengths than those identified by chemical name in Appendix A, below, unless approved in advance by the Compliance Project Manager (CPM).	Haz Material	HAZ-1	Ongoing		
59	The project owner shall provide to the CPM, in the Annual Compliance Report, a list of hazardous materials contained at the facility.	Haz Material	HAZ-1	ACR		
60	At least 60 days prior to receiving any hazardous material on the site for commissioning or operations, the project owner shall provide a copy of a final Hazardous Materials Business Plan, a Spill Prevention, Control, and Countermeasure Plan, and a Process Safety Management Plan to the CPM for approval.	Plans	HAZ-2	Submitted	5/27/2015	6/18/2015
61	The project owner shall concurrently provide a Hazardous Materials Business Plan (HMBP), and a Spill Prevention, Control, and Countermeasure Plan (SPCC) to the Riverside County Environmental Health Department (RCEHD), the Riverside County Fire Department (RCFD), and the CPM for review. After receiving comments from the RCEHD, the RCFD, and the CPM, the project owner shall reflect all recommendations in the final documents. Copies of the final HMBP shall then be provided to the RCEHD for information and to the CPM for approval.		HAZ-2	Complete		
62	At least 60 days prior to the delivery of any liquid hazardous material to the facility, the project owner shall provide a Safety Management Plan as described above to the CPM for review and approval.	Haz Material	HAZ-3	Complete		
	At least 30 days prior to commencing construction, the project owner shall notify the CPM that a site-specific Construction Security Plan is available for review and approval.			·		
63		Safety				
			HAZ-5	Complete	9/12/2014	

Item #	Activity Description	Technical Area	Cond. #	Status	Submittal Date	Agency Approval
64	The project owner shall also prepare a site-specific security plan for the commissioning and operational phases that will be available to the CPM for review and approval. The project owner shall implement site security measures that address physical site security and hazardous materials storage.	Safety	HAZ-6	Ongoing		
65	The project owner shall fully implement the security plans and obtain CPM approval of any substantive modifications to those security plans.	Safety	HAZ-6	Ongoing		
66	At least 30 days prior to the initial receipt of operations-related hazardous materials on site, the project owner shall notify the CPM that a site- specific operations site security plan is available for review and approval. In the annual compliance report, the project owner shall include a statement that all current project employee and appropriate contractor background investigations have been performed, and that updated certification statements have been appended to the operations security plan. In the annual compliance report, the project owner shall include a statement that the operations security plan includes all current hazardous materials transport vendor certifications for security plans and employee background investigations.	Safety	HAZ-6	Ongoing	4/1/16	
67	The project owner shall submit to the Compliance Project Manager (CPM) at least 30 days prior to start of construction a copy of the Project Construction Safety and Health Program containing the following: • A Construction Personal Protective Equipment Program; • A Construction Exposure Monitoring Program; • A Construction Injury and Illness Prevention Program; • A Construction heat stress protection plan that implements and expands on existing Cal OSHA regulations as found in 8 CCR 3395; • A Construction Emergency Action Plan; • A Construction Flood Safety Plan; and • A Construction Fire Prevention Plan.	Safety	WORKERS SAFETY-1		9/12/2014	
68	The Personal Protective Equipment Program, the Exposure Monitoring Program, the Injury and Illness Prevention Program, the Construction Flood Safety Plan, and the Heat Stress Protection Plan shall be submitted to the CPM for review and approval concerning compliance of the program with all applicable safety orders. The Construction Emergency Action Plan and the Fire Prevention Plan shall be submitted to the Riverside County Fire Department for review and comment prior to submittal to the CPM for approval.	Safety	WORKERS SAFETY-1	Complete		

Item #	Activity Description	Technical Area	Cond. #	Status	Submittal Date	Agency Approval
69	At least 30 days prior to the start of first-fire or commissioning, the project owner shall submit to the CPM for review and approval the Project Operations and Maintenance Safety and Health Program containing the following: • An Operation Injury and Illness Prevention Plan; • An Operation heat stress protection plan that implements and expands on existing Cal OSHA regulations (8 CCR 3395); • A Best Management Practices (BMP) for the storage and application of herbicides; • An Emergency Action Plan that includes safety measures, engineering controls, and BMPs to address potential electrical shock hazards No Action Unless Event Occurs fire; • Hazardous Materials Management Program; • Fire Prevention Plan • An Operations Flood Safety Plan; and • Personal Protective Equipment Program (8 Cal Code Regs, §§ 3401-3411).	Safety	WODKEDS SAEETY 2	Ongoing	11/15/2015	
70	At least 30 days prior to the start of first-fire or commissioning, the project owner shall submit to the	Safety	WORKERS SAFETY-2		11/15/2015	
71	CPM for approval a copy of the Project Operations and Maintenance Safety and Health Program. The project owner shall provide a site Construction Safety Supervisor (CSS) who, by way of training and/or experience, is knowledgeable of power plant construction activities and relevant laws, ordinances, regulations, and standards; is capable of identifying workplace hazards relating to the construction activities; and has authority to take appropriate action to assure compliance and mitigate hazards.	Safety	WORKERS SAFETY-2 WORKERS SAFETY-3	5 5	11/13/2013	
72	The CSS shall submit in the Monthly Compliance Report a monthly safety inspection report			MCR		
73	At least 60 days prior to the start of site mobilization, the project owner shall submit to the CPM the name and contact information for the Construction Safety Supervisor (CSS). The contact information of any replacement CSS shall be submitted to the CPM within one business day.	Safety	WORKERS SAFETY-3			
74	The project owner shall make payments to the Chief Building Official (CBO) for the services of a Safety Monitor based upon a reasonable fee schedule to be negotiated between the project owner and the CBO. Those services shall be in addition to other work performed by the CBO. The Safety Monitor shall be selected by and report directly to the CBO and will be responsible for verifying that the Construction Safety Supervisor, as required in Condition of Certification Worker Safety-3, implements all appropriate Cal/OSHA and Energy Commission safety requirements. The Safety Monitor shall conduct on-site (including linear facilities) safety inspections at intervals necessary to fulfill those responsibilities	Safety	WORKERS SAFETY-4	Ongoing		
75	At least 60 days prior to the start of construction, the project owner shall provide proof of its agreement to fund the Safety Monitor services to the CPM for review and approval.	Safety	WORKERS SAFETY-4		2/9/2015	18-Feb

Item #	Activity Description	Technical Area	Cond. #	Status	Submittal Date	Agency Approval
76	The project owner shall ensure that a portable automatic external defibrillator (AED) is located on site during construction and operations and shall implement a program to ensure that workers are properly trained in its use and that the equipment is properly maintained and functioning at all times.	Safety	WORKERS SAFETY-5	Complete		
77	At least 60 days prior to the start of site mobilization, the project owner shall submit to the CPM proof that a portable automatic external defibrillator (AED) exists on site and a copy of the training and maintenance program for review and approval.	Safety	WORKERS SAFETY-5			
78	The project owner shall: a. Provide a second access gate for emergency personnel to enter the site. This secondary access gate shall be at least one-quarter mile from the main gate. b. Maintain the main access road and provide a plan for implementation.	Roads	WORKERS SAFETY-6	·		
79	At least sixty (60) days prior to the start of site mobilization, the project owner shall submit to the Riverside County Fire Department and the CPM preliminary plans showing the location of a second access gate to the site, a description of how the gate will be opened by the fire department, and a description and map showing the location, dimensions, and composition of the main road. At least thirty (30) days prior to the start of site mobilization, the project owner shall submit final plans plus the road maintenance plan to the CPM review and approval. The final plan submittal shall also include a letter containing comments from the Riverside County Fire Department or a statement that no comments were received	Roads	WORKERS SAFETY-6	Complete	2/2/2015	2/18/2015
80	The project owner shall fund its share of capital costs in the amount of \$250,000 and provide an annual payment of \$100,000 to the RCFD for the support of construction, operations and maintenance commencing with the start of site mobilization and continuing annually thereafter. All annual payments after the initial payment shall be subject to an annual escalator of 2 percent on the anniversary until the final date of power plant non-operation and facility closure.	Fee	WORKERS SAFETY-7	·	Dec-15	2,10,2013
81	Not less than fifteen (15) days after the start of site mobilization, the project owner shall provide to the CPM documentation that the amount of \$250,000 has been paid to the RCFD, documentation that the first annual payment of \$100,000 has been paid to the RCFD, and shall also provide evidence in each January Monthly Compliance Report during construction and the Annual Compliance Report during operation that subsequent annual payments plus the annual escalator have been made.	Fee	WORKERS SAFETY-7	J J	1/21/2015	2/3/2015
82	The project owner shall develop and implement an enhanced Dust Control Plan that includes the requirements described in AQ-SC3 and additionally requires: i. Site worker use of dust masks (NIOSH N-95 or better) whenever visible dust is present; ii. Implementation of enhanced dust control methods (increased frequency of watering, use of dust suppression chemicals, etc. consistent with AQ- SC4) immediately whenever visible dust comes from or onto the site.	Dust	WORKERS SAFETY-8	Ongoing		
83	At least 60 days prior to the commencement of site mobilization, the enhanced Dust Control Plan shall be provided to the CPM for review and approval	Dust	WORKERS SAFETY-8	Complete	7/17/2014	

It	em#	Activity Description	Technical Area	Cond. #	Status	Submittal Date	Agency Approval
	84	The project owner shall submit to the Riverside County Fire Department (RCFD) all plans and schematic diagrams that show the details of all fire detection and suppression systems and shall pay the RCFD its usual and customary fee for the review of those plans and inspection of the site to ensure compliance with those plans. The project owner shall provide proof to the CPM that the plans have been submitted to the RCFD on a timely basis and a copy of the comments received from the RCFD.	Safety	WORKERS SAFETY-9	Complete		
	85	In each Monthly Compliance Report during construction, the project owner shall include any and all comments received from the RCFD on fire detection and suppression systems and proof that the required plan review and inspection fees have been paid to the fire department.	Fee	WORKERS SAFETY-9	·		
	86	During operation, the project owner shall provide proof in the Annual Compliance Report that the required inspection fees have been paid to the fire department.	Compliance	WORKERS SAFETY-9	ACR		
	87	The project owner shall report to the CPM within 24 hours of any incidence of heat illness (heat stress, exhaustion, stroke, or prostration) occurring in any worker on-site and shall report to the CPM the incidence of any confirmed case of Valley Fever in any worker on the site within 24 hours of receipt of medical diagnosis.	Safety	WORKERS SAFETY-10	Ongoing		
	88	The project owner shall provide reports of heat-related and Valley Fever incidences in any worker on the site via telephone call or e-mail to the CPM within 24 hours of a heat-related occurrence or confirmed diagnosis of a case of Valley Fever, and shall include such reports in the Monthly Compliance Report during construction and the Annual Compliance Report during operation.	Safety	WORKERS SAFETY-10	Ongoing		
	89	At least 60 days prior to site mobilization or construction-related ground disturbance, the project owner shall submit the names and resumes of the Designated Biologist (s) along with completed USFWS Desert Tortoise Authorized Biologist Request Form (www.fws.gov/ventura/speciesinfo/protocols_guidelines) to the USFWS and the CPM in consultation with the CDFW for review and final approval.	Biology	BIO-1	Complete		
	90	No site mobilization or construction-related ground disturbance, grading, boring, or trenching shall commence until an approved Designated Biologist is available to be on site.	Grading	BIO-1	Complete		
	91	If a Designated Biologist needs to be replaced, the specified information of the proposed replacement must be submitted to the CPM at least 10 working days prior to the termination or release of the preceding Designated Biologist. In an emergency, the project owner shall immediately notify the CPM to discuss the qualifications and approval of a short-term replacement while a permanent Designated Biologist is proposed to the CPM and for consideration.	Biology	BIO-1	Ongoing		
	92	The Designated Biologist shall provide copies of all written reports, email communications and summaries that document biological resources compliance activities in the Monthly Compliance Reports submitted to the CPM. During project operation, the Designated Biologist shall submit record summaries in the Annual Compliance Report unless his or her duties cease, as approved by the CPM.		BIO-2	MCR		

Item #	Activity Description	Technical Area	Cond. #	Status	Submittal Date	Agency Approval	KING DOCUMEN ⁻
93	The project owner's approved Designated Biologist shall submit the resume, at least three references, and contact information of the proposed Biological Monitors to the CPM. The resume shall demonstrate, to the satisfaction of the CPM, the appropriate education and experience to accomplish the assigned biological resource tasks. The Biological Monitor is the equivalent of the USFWS designated Desert Tortoise Monitor (USFWS 2008). The project owner shall submit the specified information to the CPM for approval at least 45 days prior to the start of any site mobilization or construction activities.	Biologist	BIO-3	Complete			
0.4	Biological Monitor(s) training by the Designated Biologist shall include familiarity with the Conditions of Certification, BRMIMP, WEAP, and USFWS guidelines on desert tortoise surveys and handling procedures <www.fws.gov protocols_guidelines="" speciesinfo="" ventura="">.</www.fws.gov>	Biologist	BIO-3	Ongoing			
95	The Designated Biologist shall submit a written statement to the CPM confirming that individual Biological Monitor(s) has been trained including the date when training was completed.	Biologist	BIO-3	Ongoing			
96	The Designated Biologist shall submit in the Monthly Compliance Report to the CPM and copies of all written reports and summaries that document biological resources compliance activities, including those conducted by Biological Monitors. If actions may affect biological resources during operation a Biological Monitor, under the supervision of the Designated Biologist, shall be available for monitoring and reporting.	Biology	BIO-4	MCR			
	During project operation, the Designated Biologist shall submit record summaries in the Annual Compliance Report unless their duties cease, as approved by the CPM.	Biology	BIO-4	ACR			
98	The project owner's construction/operation manager shall act on the advice of the Designated Biologist, Biological Monitor(s), and CPM to ensure conformance with the Biological Resources Conditions of Certification. The project owner shall provide Energy Commission staff with reasonable access to the project site under the control of the project owner and shall otherwise fully cooperate with the Energy Commission's efforts to verify the project owner's compliance with, or the effectiveness of, mitigation measures set forth in the Conditions of Certification. During operations, or when the Designated Biologist and/or Biological Monitors are not onsite, the following provisions are the project owner's responsibility The Designated Biologist shall:	Biology					
99	The Designated Biologist shall have the authority to immediately stop any activity that is not in compliance with these conditions and/or order any reasonable measure to avoid take of an individual of a listed species. If required by the Designated Biologist the project owner's construction/operation manager shall halt all site mobilization, and construction, including ground disturbance, site preparation, or permanent installation activities, including installation of desert tortoise exclusion	Biology	BIO-5 BIO-5	Ongoing Ongoing			

Item #	Activity Description	Technical Area	Cond. #	Status	Submittal Date	Agency Approval
	If the Designated Biologist is unavailable for direct consultation, the Biological Monitor shall act on behalf of the Designated Biologist.	Biology	BIO-5	Ongoing		
101	The project owner shall ensure that the Designated Biologist or Biological Monitor notifies the CPM and BLM immediately (and no later than the morning following the incident, or Monday morning in the case of a weekend) of any non-compliance or a halt of any site mobilization, ground disturbance, grading, construction, and operation activities, via phone and email. If the non-compliance or halt to construction or operation relates to desert tortoise or any other federal or state-listed species, the project owner shall notify the Palm Springs Office of USFWS and Ontario Office of CDFW at the same time. The project owner shall notify the CPM of the circumstances and actions being taken to resolve the problem.	Biology	BIO-5	Ongoing		
102	Whenever corrective action is taken by the project owner, a determination of success or failure would be made by the CPM in consultation with BLM, USFWS and CDFW, within 5 working days after receipt of notice that corrective action is completed, or the project owner would be notified by the CPM that coordination with other agencies would require additional time before a determination can be made.	Biology	BIO-5	Ongoing		
103	The project owner shall develop and implement a Blythe Project-specific Worker Environmental Awareness Program (WEAP) and shall secure approval for the WEAP from the CPM. The project owner shall also provide the, USFWS and CDFW a copy of all portions of the WEAP relating to desert tortoise and any other federal or state-listed species for review and comment. The WEAP shall be administered to all onsite personnel. The specific program can be administered by a competent individual(s) acceptable to the Designated Biologist	Training	BIO-6	Complete		
104	At least 45 days prior to site mobilization and construction the project owner shall provide to the CPM for review and approval and to BLM, USFWS, and CDFW a copy of the final WEAP and all supporting written materials and electronic media prepared or reviewed by the Designated Biologist and a resume of the person(s) administering the program.	Training	BIO-6	Complete	9/12/2014	
105	The project owner shall provide in the Monthly Compliance Report the number of persons who have completed the training in the prior month and a running total of all persons who have completed the training to date. At least 10 days prior to site mobilization and construction the project owner shall submit two copies of the final WEAP and implement the training for all workers.	Training	BIO-6	MCR		
106	Training acknowledgement forms signed during construction shall be kept on file by the project owner for at least 6 months after the start of commercial operation.	Training	BIO-6	Ongoing		

Item#	Activity Description	Technical Area	Cond. #	Status	Submittal Date	Agency Approval
	Throughout the life of the project, the WEAP shall be repeated annually for permanent employees, and shall be routinely administered within one week of arrival to any new construction personnel, foremen, contractors, subcontractors, and other personnel potentially working within the project area. Upon completion of the orientation, employees shall sign a form stating that they attended the program and understand all protection measures. These forms shall be maintained by the project owner and shall be made available to the CPM, BLM, USFWS, and CDFW and upon request. Workers shall receive and be required to visibly display a hardhat sticker or certificate that they have completed the training.	Training	BIO-6	Ongoing		
108	During project operation, signed statements for operational personnel shall be kept on file for six months following the termination of an individual's employment.	General	BIO-6	Ongoing		
	The project owner shall develop a Biological Resources Mitigation Implementation and Monitoring			- 00		
109	Plan (BRMIMP), and shall submit two copies of the proposed BRMIMP to the CPM for review and approval. The project owner shall submit the draft BRMIMP to the CPM at least 60 days prior to start of any site mobilization and construction-related ground disturbance, grading, boring, and trenching. At the same time, the project owner shall provide to BLM, CDFW, and USFWS a copy of all portions of the draft BRMIMP relating to desert tortoise and any other federal or state-listed species. The project owner shall provide the final BRMIMP to the CPM, BLM, CDFW, and USFWS at least 30 days prior to the start of any site mobilization and construction, grading, boring, or trenching. The BRMIMP shall contain all of the required measures included in all biological conditions of certification. No site mobilization or-construction-related ground disturbance, grading, boring or trenching may occur prior to approval of the final BRMIMP by the CPM.	Biology	BIO-7	Complete		
110	If any permits have not yet been received when the final BRMIMP is submitted, these permits shall be submitted to the CPM within 5 days of their receipt, and the BRMIMP shall be revised or supplemented to reflect the permit condition(s). The project owner shall submit to the CPM the revised or supplemented BRMIMP within 10 days following the project owner's receipt of any additional permits. Under no circumstances shall ground disturbance proceed without implementation of all permit conditions.	Biology	BIO-7	Complete		
111	To verify that the extent of construction disturbance does not exceed that described in these conditions, the project owner shall submit aerial photographs, at an approved scale, taken before and after construction to the CPM, BLM, USFWS, and CDFW. The first set of aerial photographs shall reflect site conditions prior to any preconstruction site mobilization and construction-related ground disturbance, grading, boring, and trenching, and shall be submitted prior to initiation of such activities.	A - dal Dhara	BIO-7	Complete		
112	The second set of aerial photographs shall be taken subsequent to completion of construction, and shall be submitted to the CPM, BLM, USFWS, and CDFW no later than 90 days after completion of construction.		DIC 7	Ongoing	7/30/16	
113	The project owner shall also provide a final accounting in whole acres of vegetation communities/cover types present before and after construction. Construction acreages shall be rounded to the nearest acre.			Ongoing	7/30/16	
114	Any changes to the approved BRMIMP must be approved by the CPM in consultation with BLM, CDFW, and USFWS.	Biology	BIO-7	Ongoing		

Item#	Activity Description	Technical Area	Cond. #	Status	Submittal Date	Agency Approval
115	Implementation of BRMIMP measures (for example, construction activities that were monitored, species observed) shall be reported in the Monthly Compliance Reports by the Designated Biologist.	Biology	BIO-7	MCR		
116	Within 30 days after completion of project construction, the project owner shall provide to the CPM, for review and approval, a written construction termination report identifying which items of the BRMIMP have been completed, a summary of all modifications to mitigation measures made during the project's site mobilization and construction activities, and which mitigation and monitoring items are still outstanding.	Biology	BIO-7	Ongoing	5/31/16	
117	1. <u>Limit Disturbance Areas</u> . Equipment maintenance and refueling shall not be conducted with 100 feet of any sensitive resource (for example, waters of the state, creosote bush–big galleta association, desert dry wash woodland, unvegetated ephemeral dry wash, dune habitats, and rare plant populations). The boundaries of all areas to be disturbed (including staging areas, access roads, and sites for temporary placement of spoils) shall be delineated with stakes and flagging prior to site mobilization and construction activities in consultation with the Designated Biologist. Spoils and topsoil shall be stockpiled in disturbed areas lacking native vegetation and which do not provide habitat for special-status species. Parking areas, staging and disposal site locations shall similarly be located in areas without native vegetation or special-status species habitat. 2. Minimize Road Impacts. New and existing roads that are planned for construction, widening, or other improvements shall not extend beyond the flagged impact area as described above. All vehicles passing or turning around would do so within the planned impact area or in previously disturbed areas. Where new access is required outside of existing roads or the construction zone, the route shall be clearly marked (i.e., flagged and/or staked) prior to the onset of construction.	Biology	BIO-7	Ongoing	3,31,10	
118	3. Minimize Traffic Impacts. Vehicular traffic during project construction and operation shall be confined to existing routes of travel to and from the project site, and cross country vehicle and equipment use outside designated work areas shall be prohibited. The speed limit shall not exceed 25 miles per hour within the project area, on dirt maintenance roads for linear facilities, or on dirt access roads to the project site. Private paved roads shall not exceed 45 mph; speed limits will be lowered during the tortoise's most active period (April through May and September through October [USFWS 2010]) to 35 miles per hour. The speed limit within 3 miles of the Colorado River Substation will be posted at 10 mph. Speed limit signs shall be posted on new access roads to the site.	Biology	BIO-8	Ongoing		

Item #	Activity Description	Technical Area	Cond. #	Status	Submittal Date	Agency Approval
119	 Salvage or Relocate Wildlife during Ground Disturbance Activities. The Designated Biologist or Biological Monitor shall salvage or relocate sensitive wildlife during ground disturbance activities including clearing, grubbing, and grading operations when feasible to off-site habitat or out of harm's way. The species shall be salvaged or relocated when conditions will not jeopardize the health and safety of the monitor. Monitor During Construction. In areas that have not been fenced with desert tortoise exclusion fencing and cleared, the Designated Biologist shall be present at the construction site during all project activities that have potential to disturb soil, vegetation, and wildlife. Upon completion of desert tortoise fencing installation and clearing the Designated Biologist or Biological Monitor shall be present at the construction site during all Project activities that have potential to disturb soil, vegetation, and wildlife. The Designated Biologist or Biological Monitor shall clear ahead of equipment during brushing and grading activities. If desert tortoise are found during construction monitoring, procedures outlined in BIO-9 shall be implemented. 	Biology	BIO-8	Ongoing		7,661
120	6. Minimize Impacts of Transmission/Pipeline Alignments, Roads, and Staging Areas. Staging areas for construction on the plant site shall be within the area that has been fenced with desert tortoise exclusion fencing and cleared. For construction activities outside of the plant site (transmission line, pipeline alignments) access roads, pulling sites, and storage and parking areas shall be designed, installed, and maintained with the goal of minimizing impacts to native plant communities and sensitive biological resources.	Biology	BIO-8	Complete		
121	 Avoid Use of Toxic Substances. Soil bonding and weighting agents used on unpaved surfaces shall be non-toxic to wildlife and plants. Minimize Lighting Impacts. Facility lighting shall be designed, installed, and maintained to prevent side casting of light towards wildlife habitat. 	Biology	BIO-8	Ongoing		
122	9. Minimize Noise Impacts. Loud construction activities (e.g., hydraulic ram, or other) shall be avoided from February 15 to April 15 when it would result in noise levels over 65 dBA in nesting habitat (excluding noise from passing vehicles). Loud construction activities may be permitted from February 15 to April 15 only if: a. the Designated Biologist provides documentation (i.e., nesting bird data collected using methods described in BIO-15 and maps depicting location of the nest survey area in relation to noisy construction) to the CPM indicating that no active nests would be subject to 65 dBA noise, OR b. the Designated Biologist or Biological Monitor monitors active nests within the range of construction-related noise exceeding 65 dBA.	Biology	BIO-8	Ongoing		
123	10. Avoid Vehicle Impacts to Desert Tortoise. Parking and storage shall occur within the area enclosed by desert tortoise exclusion fencing to the extent feasible. No vehicles or construction equipment parked outside the fenced area shall be moved prior to an inspection of the ground beneath the vehicle for the presence of desert tortoise. If a desert tortoise is observed outside the areas permanently fenced with desert tortoise exclusion fencing, it shall be left to move on its own. If it does not move within 15 minutes, a Designated Biologist or Biological Monitor under the Designated Biologist's direct supervision may move it out of harm's way as described in the USFWS Desert Tortoise Field Manual (USFWS 2009)	Biology	BIO-8	Ongoing		

Item #	Activity Description	Technical Area	Cond. #	Status	Submittal Date	Agency Approval
124	11. Avoid Wildlife Pitfalls. To avoid trapping desert tortoise and other wildlife in trenches, pipes or culverts, the following measures shall be implemented: a. Backfill Trenches. At the end of each work day, the Designated Biologist or Biological Monitor shall ensure that all potential wildlife pitfalls (trenches, bores, and other excavations) outside the area fenced with desert tortoise exclusion fencing have been backfilled. If backfilling is not feasible, all trenches, bores, and other excavations shall be sloped at a 3:1 ratio at the ends to provide wildlife escape ramps, or covered completely to prevent wildlife access, or fully enclosed with desert tortoise-exclusion fencing. All trenches, bores, and other excavations outside the areas permanently fenced with desert tortoise exclusion fencing shall be inspected periodically throughout the day, at the end of each workday and at the beginning of each day by the Designated Biologist or a Biological Monitor. Should a tortoise or other wildlife become trapped, the Designated Biologist or Biological Monitor move it out of harm's way as described in the most recent USFWS Desert Tortoise Field Manual (currently USFWS 2009). Any other wildlife encountered during the course of construction shall be allowed to leave the construction area unharmed. b. Avoid Entrapment of Desert Tortoise. Any construction pipe, culvert, or similar structure with a diameter greater than 3 inches, stored less than 8 inches aboveground and within desert tortoise habitat (i.e., outside the permanently fenced area) for one or more nights, shall be inspected for tortoises before the material is moved, buried or capped. As an alternative, all such structures may be capped before being stored outside the fenced area, or placed on elevated pipe racks. These materials would not need to be inspected or capped if they are stored within the permanently fenced area after the clearance surveys have been completed.	Biology	BIO-8	Ongoing		
	12. Minimize Standing Water. Water applied to dirt roads and construction areas (trenches or spoil piles) for dust abatement shall use the minimal amount needed to meet safety and air quality standards in an effort to prevent the formation of puddles, which could attract desert tortoises and common ravens to construction sites. 13. Dispose of Road-killed Animals. Road killed animals or other carcasses detected by personnel on roads associated with the project area shall be reported immediately to a Designated Biologist, Biological Monitor or Project Environmental Compliance Manager who will promptly remove the roadkill for disposal (i.e. removal to a landfill or disposal at the BSPP facility). For special-status species roadkill, the Biological Monitor shall contact the CPM, CDFW and USFWS within 1 working day of detection (within 8 hours in the case of a desert kit fox) of the carcass for guidance on disposal or storage of the carcass; all other roadkill shall be disposed of promptly, or as directed by the USFWS or CDFW. Handling of desert kit fox carcasses shall follow handling requirements included in the BIO-17 American Badger and Kit Fox Management Plan. The Biological Monitor shall provide the special-status species record as described in BIO-11 below.	Biology				

Activity Description	Technical Area	Cond. #	Status	Submittal Date	Agency Approval
Minimize Spills of Hazardous Materials. All vehicles and equipment shall be maintained in proper orking condition to minimize the potential for fugitive emissions of motor oil, antifreeze, hydraulic aid, grease, or other hazardous materials. The Designated Biologist shall be informed of any hazardous bills immediately as directed in the Project Hazardous Materials Plan. Hazardous spills shall be inmediately cleaned up and the contaminated soil properly disposed of at a licensed facility. Pervicing of construction equipment shall take place only at a designated area. Service/maintenance chicles shall carry a bucket and pads to absorb leaks or spills. Worker Guidelines. During construction all trash and food-related waste shall be placed in self-osing containers and removed daily from the site. Workers shall not feed wildlife or bring pets to the roject site. Except for law enforcement personnel, no workers or visitors to the site shall bring firearms reweapons.	Biology	BIO-8	Ongoing		
6. Avoid Spread of Noxious Weeds. The project owner shall implement the following Best lanagement Practices during construction and operation, and all other measures as required in the final oproved Weed Management Plan (BIO-14) to prevent the spread and propagation of noxious weeds and other invasive plants:					
For work outside the project facility fence line limit the size of any vegetation and/or ground sturbance and limit ingress and egress to defined routes; Prevent spread of non-native plants via vehicular sources by implementing Trackclean TM or other ethods of vehicle cleaning for vehicles getting into and out of the construction sites. Earth-moving quipment shall be cleaned prior to transport to the construction site; and Use only weed-free straw, hay bales, and seed for erosion control and sediment barrier installations.	Biology				
		BIO-8	Ongoing		
Implement Erosion Control Measures. Standard erosion control measures shall be implemented or all phases of construction and operation where sediment run-off from exposed slopes threatens enter "Waters of the State". Sediment and other flow-restricting materials shall be moved to a cation where they shall not be washed back into the stream. All disturbed soils and roads within the roject site shall be stabilized to reduce erosion potential, both during and following construction. Areas disturbed soils (access and staging areas) which slope toward drainages shall be stabilized to reduce osion potential. B. Monitor Ground Disturbing Activities Prior to Pre-Construction Site Mobilization. If pre-instruction site mobilization requires ground- disturbing activities such as for geotechnical borings or interaction state evaluations, a Designated Biologist or Biological Monitor shall be present to monitor may actions that could disturb soil, vegetation, or wildlife. D. Implement Erosion Control Measures. All disturbed soils and roads within the Project site shall estabilized to reduce erosion potential, both during and following construction. All areas subject to imporary disturbance shall be restored to pre-project grade and stabilized to prevent erosion and romote natural revegetation. Temporarily disturbed areas within the Project area include, but are not mitted to: linear facilities, temporary access roads, temporary lay-down and staging areas. If osion control measures include the use of seed, only locally native plant species from a local seed ource shall be used. Local seed includes seeds from plants within the Chuckwalla Valley or Colorado iver Hydrologic Units.	Biology	RI∩-8			
comote na mited to: cosion cor ource shal	atural revegetation. Temporarily disturbed areas within the Project area include, but are not linear facilities, temporary access roads, temporary lay-down and staging areas. If atrol measures include the use of seed, only locally native plant species from a local seed l be used. Local seed includes seeds from plants within the Chuckwalla Valley or Colorado	tural revegetation. Temporarily disturbed areas within the Project area include, but are not linear facilities, temporary access roads, temporary lay-down and staging areas. If atrol measures include the use of seed, only locally native plant species from a local seed l be used. Local seed includes seeds from plants within the Chuckwalla Valley or Colorado	atural revegetation. Temporarily disturbed areas within the Project area include, but are not linear facilities, temporary access roads, temporary lay-down and staging areas. If atrol measures include the use of seed, only locally native plant species from a local seed l be used. Local seed includes seeds from plants within the Chuckwalla Valley or Colorado	atural revegetation. Temporarily disturbed areas within the Project area include, but are not linear facilities, temporary access roads, temporary lay-down and staging areas. If atrol measures include the use of seed, only locally native plant species from a local seed libe used. Local seed includes seeds from plants within the Chuckwalla Valley or Colorado relacio Units	atural revegetation. Temporarily disturbed areas within the Project area include, but are not linear facilities, temporary access roads, temporary lay-down and staging areas. If antrol measures include the use of seed, only locally native plant species from a local seed libe used. Local seed includes seeds from plants within the Chuckwalla Valley or Colorado project area include, but are not libraries.

Item #	Activity Description	Technical Area	Cond. #	Status	Submittal Date	Agency Approval
129	20. Avoid Spreading Weeds. Prior to the start of site mobilization and construction, flag and avoid dense populations of highly invasive noxious weeds. If these areas cannot be avoided, they shall be pretreated by the methods described in BIO-14 (Weed Management Plan). Noxious weeds and other invasive non-native plants in the temporarily disturbed areas shall be managed according to the requirements in BIO-14. 21. Salvage Topsoil. Topsoil from native desert areas to be temporarily disturbed (other than existing roads that have already been disturbed from previous construction activities) shall be salvaged, preserved and re-used for restoration of temporarily disturbed areas, except where lessinvasive methods are used to maintain soil seed banks, functioning and root crowns (e.g., drive over/crush method). Salvaged topsoil shall be collected, stored and applied in a way that maintains the viability of seed and soil crusts. The project owner shall excavate and collect the upper soil layer (the top 1 to 2 inches that includes the seed bank and biotic soil crust) as well as the lower soil layer in accordance with the Project's Revegetation Plan. The upper and lower soil layers shall be stockpiled separately in areas that will not be impacted by other grading, flooding, erosion, or pollutants. If the soil is to be stored more than 2 weeks it shall be spread out to a depth of no more than approximately 6 inches to maintain the seed and soil crust viability, unless that storage would create increase disturbance to undisturbed surfaces. As needed, the project owner shall install temporary construction fencing around stockpiled topsoil, and signage that indicates whether the pile is the upper layer seed bank, or the lower layer, and clearly indicates that the piles are for use only in erosion control. After construction, the project owner shall replace the topsoil in the temporarily disturbed areas in the reverse order of stockpiling, subsoil, and then the seed-containing upper layer of topsoil.	Biology	BIO-8	Ongoing		
130	22. Revegetation of Temporarily Disturbed Areas. The project owner shall prepare and implement a Revegetation Plan to restore all areas subject to temporary disturbance to pre-project grade and conditions. Temporarily disturbed areas within the project area include, but are not limited to: all proposed locations for linear facilities, temporary access roads, construction work temporary lay-down areas, and construction equipment staging areas. The Revegetation Plan shall include a description of topsoil salvage and seeding techniques and a monitoring and reporting plan, and the following performance standards by the end of monitoring year 2: a. at least 80 percent of the species observed within the temporarily disturbed areas shall be native species that naturally occur in desert scrub habitats; and b. relative cover and density of plant species within the temporarily disturbed areas shall equal at least 60 percent.	Biology	BIO-8	Ongoing		
131	23. Decommission Temporary Access Roads with Vertical Mulching. Discourage ORV use of temporary construction roads by installing vertical mulching at the head of the road to a distance necessary to obscure the road from view, when the road is no longer in use for construction. Construction roads that are used infrequently will be blocked by barricades that can be easily removed for access by construction personnel, until they are no longer used. Boulder barricades and gates shall not be used for permanent vertical mulch unless the remainder of the site is fenced to prevent driving around the gate or barricade. Designated ORV routes and roads shall not be closed.	Biology	BIO-8	Complete		

Item #	Activity Description	Technical Area	Cond. #	Status	Submittal Date	Agency Approval
	As part of the Annual Compliance Report each year following construction, the Designated Biologist shall provide a report to the CPM that describes compliance with avoidance and minimization measures to be implemented during construction, operation, and maintenance (for example a summary of the incidence of road-killed animals during the year, implementation of measures to avoid toxic spills, erosion and sedimentation, efforts to enforce worker guidelines, etc.).	Biology	BIO-8	ACR		
133	No less than 30 days prior to site mobilization and construction, the project owner shall submit to the CPM, BLM, and CDFW a final agency-approved Revegetation Plan that has been reviewed and approved by the CPM in consultation with BLM. All modifications to the Revegetation Plan shall be made only after approval from the CPM.	Biology	BIO-8	Complete	10/1/2014	
134	Within 30 days after completion of project construction, the project owner shall provide to the CPM for review and approval, a written report identifying which items of the Revegetation Plan have been completed, a summary of all modifications to mitigation measures made during the project's construction phase, and which items are still outstanding.	Biology	BIO-8	Ongoing	5/31/16	
135	As part of the Annual Compliance Report, each year following construction until the completion of the revegetation monitoring specified in the Revegetation Plan, the Designated Biologist or project owner shall provide a report to the CPM that includes: a summary of revegetation activities for the year, a discussion of whether revegetation performance standards for the year were met; and recommendations for revegetation remedial action, if warranted, are planned for the upcoming year.	Biology	BIO-8	ACR		
136	If loud construction activities are proposed between February 15 and April 15 which would result in noise levels over 65 dBA in nesting habitat, the project owner shall submit nest survey results (as described in 8a) to the CPM no more than 7 days before initiating such construction. If an active nest is detected within this survey area the project owner shall submit a Nesting Bird Monitoring and Management Plan to the CPM for review and approval no more than 7 days before initiating noisy construction.	Biology	BIO-8	Ongoing		
137	1. Desert Tortoise Exclusion Fence Installation. To avoid impacts to desert tortoises, permanent exclusion fencing shall be installed along the permanent perimeter security fence (boundaries) as phases are constructed. Temporary fencing shall be installed along any subset of the plant site phasing that does not correspond to permanent perimeter fencing. Temporary fencing shall be installed along linear features unless a Biological Monitor is present in the immediate vicinity of construction activities for the linear facility.	Biology	BIO-9	Complete		
138	Desert tortoise located within the utility ROW alignments shall be moved out of harm's way in accordance with the current USFWS Desert Tortoise Field Manual. Any desert tortoise detected during clearance surveys for fencing within the project site and along the perimeter fence alignment shall be translocated and monitored in accordance with the Desert Tortoise Relocation/Translocation Plan (BIO-10). Tortoise shall be handled by the Designated Biologist(s) in accordance with the current USFWS Desert Tortoise Field Manual.	Biology	BIO-9	Ongoing		

Item #	Activity Description	Technical Area	Cond. #	Status	Submittal Date	Agency Approval
139	 a. Timing, Supervision of Fence Installation. The exclusion fencing shall be installed in any area subject to disturbance prior to the onset of site clearing and grubbing in that area. The fence installation shall be supervised by the Designated Biologist and monitored by the Biological Monitors to ensure the safety of any tortoise present. b. Fence Material and Installation. All desert tortoise exclusionary fencing shall be constructed in accordance with the current USFWS' Desert Tortoise Field Manual or the most recent agency guidance with the approval of the CPM. c. Security Gates. Security gates shall be designed with minimal ground clearance to deter ingress by tortoises. The gates may be electronically activated to open and close immediately after the vehicle(s) have entered or exited to prevent the gates from being kept open for long periods of time. 	Biology	BIO-9	Ongoing		
	d. Fence Inspections. Following installation of the desert tortoise exclusion fencing for both the permanent site fencing and temporary fencing in the utility corridors, the fencing shall be regularly inspected. If tortoise were moved out of harm's way during fence construction, permanent and temporary fencing shall be inspected at least two times a day for the first 7 days to ensure a recently moved tortoise has not been trapped within the fence. Thereafter, permanent fencing shall be inspected monthly and during and within 24 hours following all major rainfall events. A major rainfall event is defined as one for which flow is detectable within the fenced drainage. Any damage to the fencing shall be temporarily repaired immediately to keep tortoises out of the site, and permanently repaired within 48 hours of observing damage. Inspections of permanent site fencing shall occur for the life of the project. Temporary fencing shall be inspected weekly and, where drainages intersect the fencing, during and within 24 hours following major rainfall events. All temporary fencing shall be repaired immediately upon discovery and, if the fence may have permitted tortoise entry while damaged, the Designated Biologist shall inspect the area for tortoise.	Biology	BIO-9	Ongoing		
141	2. Desert Tortoise Clearance Surveys within the Plant Site. Clearance surveys shall be conducted in accordance with the current USFWS Desert Tortoise Field Manual and shall consist of two surveys covering 100 percent the project area by walking transects no more than 15-feet apart.	Biology	BIO-9	Complete		
	a. Burrow Searches. During clearance surveys all desert tortoise burrows, and burrows constructed by other species that might be used by desert tortoises, shall be examined by the Designated Biologist, who may be assisted by the Biological Monitors, to assess occupancy of each burrow by desert tortoises and handled in accordance with the current USFWS Desert Tortoise Field Manual. b. Burrow Excavation/Handling. All potential desert tortoise burrows located during clearance surveys would be excavated by hand, tortoises removed, and collapsed or blocked to prevent occupation by desert tortoises in accordance with the Desert Tortoise Relocation/Translocation Plan.	Biology	BIO-9	Complete		

	Activity Description				Submittal	Agency
Item #	Activity Description	Technical Area	Cond. #	Status	Date	Approval
143	3. Monitoring Following Clearing. Following the desert tortoise clearance and removal from the power plant site and utility corridors, workers and heavy equipment shall be allowed to enter the project site to perform clearing, grubbing, leveling, and trenching activities. A Designated Biologist or Biological Monitor shall be onsite for clearing and grading activities to move tortoises missed during the initial tortoise clearance survey. Should a tortoise be discovered, it shall be relocated or translocated as described in the Desert Tortoise Relocation/Translocation Plan. 4. Reporting. The Designated Biologist shall record information for any desert tortoises handled:	Biology	BIO-9	Ongoing		
144	Within 30 days after completion of desert tortoise clearance surveys the Designated Biologist shall submit a report to BLM, the CPM, USFWS, and CDFW describing implementation of each of the mitigation measures listed above.	Biology	BIO-9	Complete		
145	The project owner shall develop and implement a final Desert Tortoise Relocation/Translocation Plan (Plan) that is consistent with current USFWS approved guidelines, and meets the approval of the CPM.	Biology	BIO-10	Complete		
146	At least 60 days prior to site mobilization and construction the project owner shall provide the CPM with the final version of a Desert Tortoise Relocation/Translocation Plan that has been reviewed and approved by the CPM in consultation with BLM, USFWS and CDFW. All modifications to the approved Plan shall be made only after approval by the CPM, in consultation with BLM, USFWS and CDFW.		BIO-10	Complete	10/10/2014	
147	Within 30 days after initiation of relocation and/or translocation activities, the Designated Biologist shall provide to the CPM for review and approval, a written report identifying which items of the Plan have been completed, and a summary of all modifications to measures made during implementation of the Plan.	Biology	BIO-10	Complete		
148	The project owner shall provide Energy Commission, CDFW, and USFWS and BLM staff with reasonable access to the project site and compensation lands under the control of the project owner and shall otherwise fully cooperate with the Energy Commission's and BLM's efforts to verify the project owner's compliance with, or the effectiveness of, mitigation measures set forth in the Conditions of Certification.	Biology	BIO-11	Ongoing		
149	1. Notification. Notify the CPM at least 14 calendar days before initiating site mobilization and construction activities; immediately notify the CPM in writing if the project owner is not in compliance with any conditions of certification, including but not limited to any actual or anticipated failure to implement mitigation measures within the time periods specified in the Conditions of Certification; 2. Monitoring During Grubbing and Grading. Remain onsite daily while vegetation salvage, grubbing, grading and other ground-disturbance construction activities are taking place to avoid or minimize take of listed species and verify personally or use Biological Monitors, to check for compliance with all impact avoidance and minimization measures, including checking all exclusion zones to ensure that signs, stakes, and fencing are intact and that human activities are restricted in these protective zones.	Biology		Ongoing		
150	3. Monthly Compliance Inspections. Conduct compliance inspections at a minimum of once per month after ground disturbance activities including clearing, grubbing, and grading are completed and submit a monthly compliance report to the BLM, CPM, USFWS and CDFW during construction.	Biology	BIO-11	MCR		

Item#	Activity Description	Technical Area	Cond. #	Status	Submittal Date	Agency Approval
151	4. Notification of Injured, Dead, or Relocated Listed Species. If an injured or dead listed or special status species is detected within or near the Project Disturbance area, the CPM, the Ontario Office of CDFW, and Palm Springs Office of USFWS shall be notified immediately by phone and email, or as otherwise directed by the CPM or, in the case of avian species, controlling permits as issued by the USFWS. Notification shall occur no later than noon on the business day following the event if it occurs outside normal business hours so that the agencies can determine if further actions are required to protect listed species (within 8 hours in the case of desert kit fox). Written follow-up notification via FAX or electronic communication shall be submitted to these agencies within two calendar days of the incident and include the following information as relevant:	Biology	BIO-11	Ongoing		
152	a. Injured Desert Tortoise. If a desert tortoise is injured as a result of project-related activities during construction, the Designated Biologist or approved Biological Monitor shall immediately take it to a CDFW- approved wildlife rehabilitation and/or veterinarian clinic. Any veterinarian bills for such injured animals shall be paid by the project owner. Following phone notification as required above, the CPM, CDFW, and USFWS shall determine the final disposition of the injured animal, if it recovers. Written notification shall include, at a minimum, the date, time, location, circumstances of the incident, and the name of the facility where the animal was taken. b. Desert Tortoise Fatality. If a desert tortoise is killed by project-related activities during construction or operation, submit a written report with the same information as an injury report to the CPM, BLM, the Ontario Office of CDFW, and the Palm Springs Office of USFWS. These desert tortoises shall be salvaged according to guidelines described in Salvaging Injured, Recently Dead, Ill, and Dying Wild, Free-Roaming Desert Tortoise (Berry 2001) or most recent guidelines approved by the CPM. The project owner shall pay to have the desert tortoises transported and necropsied. The report shall include the date and time of the finding or incident. c. Avian or bat injury or fatality. Notifications of injured or dead avian and bat species found onsite must include relevant scientific data such as GPS locations, photographs, observations and other reasonably available information.	Biology	BIO-11	Ongoing		
153	5. Final Listed Species Report. The Designated Biologist or project owner shall provide the CPM and BLM a Final Listed Species Mitigation Report that includes, at a minimum: 1) a copy of the table in the BRMIMP with notes showing when each of the mitigation measures was implemented; 2) all available information about Project-related incidental take of listed species; 3) information about other Project impacts on the listed species; 4) construction dates; 5) an assessment of the effectiveness of conditions of certification in minimizing and compensating for Project impacts; 6) recommendations on how mitigation measures might be changed to more effectively minimize and mitigate the impacts of future Projects on the listed species; and 7) any other pertinent information, including the level of take of the listed species associated with the Project	Biology	BIO-11	Ongoing	5/1/16	
154	6. Stop Work Order. The CPM may issue the project owner a written stop work order to suspend any activity related to the construction or operation of the project to prevent or remedy a violation of one or more Conditions of Certification (including but not limited to failure to comply with reporting, monitoring, or habitat acquisition obligations) or to prevent the illegal take of an endangered, threatened, or candidate species. The project owner shall comply with the stop work order immediately upon receipt thereof.	Biology		Ongoing		

Item #	Activity Description	Technical Area	Cond. #	Status	Submittal Date	Agency Approval
155	No later than 2 days following the above required notification of a sighting, kill, or relocation of a listed species, the project owner shall deliver to the CPM, BLM, CDFW, and USFWS via FAX or electronic communication the written report from the Designated Biologist describing all reported incidents of injury, kill, or relocation of a listed species, identifying who was notified, and explaining when the incidents occurred. In the case of a sighting in an active construction area, the project owner shall, at the same time, submit a map (e.g., using Geographic Information Systems) depicting both the limits of construction and sighting location to the CPM, BLM, CDFW and USFWS.	Biology				
156	No later than 45 days after initiation of project operation the Designated Biologist shall provide the	Biology	BIO-11	Ongoing		
150	CPM a Final Listed Species Mitigation Report.	ыоюду	BIO-11	Ongoing	6/15/16	
157	Beginning with the first month after clearing, grubbing, and grading are completed and continuing every month until construction is complete, the project owner shall submit a report describing their results of the Monthly Compliance Inspections to the CPM, BLM, USFWS, and CDFW.	Biology				
	To fully mitigate for helitet loss and notantial take of descrit tortains, the musical example the maxide		BIO-11	MCR		
158	To fully mitigate for habitat loss and potential take of desert tortoise, the project owner shall provide compensatory mitigation at a 1:1 ratio for impacts to 3,975 acres, per BIO-28 – Table 1, adjusted to reflect the final project footprint. In lieu of acquiring lands itself, the project owner may satisfy the requirements of this Condition by depositing funds into the Renewable Energy Action Team (REAT) Account established with the National Fish and Wildlife Foundation (NFWF), as provided below in section 3.i. of this Condition.	Biology	BIO-12	Complete		
159	Within 90 days after completion of all project related ground disturbance, the project owner shall provide to the CPM, CDFW, BLM and USFWS an analysis, based on aerial photography, with the final accounting of the amount of habitat disturbed during project construction. This shall be the basis for the final number of acres required to be acquired.		BIO-12	Ongoing		
160	The project owner shall implement a Raven Monitoring, Management, and Control Plan (Raven Plan) that is consistent with the most current USFWS- approved raven management guidelines, and which meets the approval of the CMP, in consultation with BLM, USFWS and CDFW. The draft Raven Plan submitted by the project owner (AECOM 2010a, Attachment DR-BIO-49) shall provide the basis for the revised draft and final Raven Plan, subject to review, revisions and approval from BLM, the CPM, CDFW and USFWS.	Raven	BIO-13	Ongoing		
	USFWS Regional Raven Management Program. The project owner shall submit a per phase payment to the project sub-account of the REAT Account held by the National Fish and Wildlife Foundation (NFWF) to support the USFWS Regional Raven Management Program.			J J		
161		Raven				
			BIO-13	Complete		

Item #	Activity Description	Technical Area	Cond. #	Status	Submittal Date	Agency Approval
162	At least 45 days prior to any project-related ground disturbance activities, the project owner shall submit the revised draft Raven Plan to the CPM for review and approval and CDFW and USFWS for review and comment. No less than 10 days prior to the start of any project-related ground disturbance activities, including pre- construction site mobilization, the project owner shall provide the CPM, USFWS, and CDFW with the final version of a Raven Plan. The CPM would determine the plan's acceptability within 15 days of receipt of the final plan. All modifications to the approved Raven Plan shall be made only with approval of CPM in consultation with USFWS and CDFW.	Raven	BIO-13	Complete		
163	Within 30 days after completion of project construction, the project owner shall provide to the CPM for review and approval, a written report identifying which items of the Raven Plan have been completed, a summary of all modifications to mitigation measures made during the project's construction phase, and which items are still outstanding.	Raven	BIO-13	Ongoing	5/31/16	
164	As part of the annual compliance report, each year following construction the Designated Biologist shall provide a report to the CPM that includes: a summary of the results of raven management and control activities for the year; a discussion of whether raven control and management goals for the year were met; and recommendations for raven management activities for the upcoming year.	Raven	BIO-13	ACR		
165	The project owner shall implement a Weed Management Plan (Plan) that meets the approval of the CPM. The objective of the Plan shall be to prevent the introduction of any new weeds and the spread of existing weeds as a result of project site mobilization, construction, operation, and closure.	Weed Management	BIO-14	Ongoing		
166	No less than 10 days prior to start of any project-related ground disturbance activities including site mobilization and construction, the project owner shall provide the CPM with the final version of a Weed Management Plan that has been reviewed by BLM, and Energy Commission staff, USFWS, and CDFW and approved by CPM. Modifications to the approved Weed Control Plan shall be made only with approval from the CPM in consultation with BLM, USFWS, and CDFW.	Weed Management	BIO-14	Complete		
167	Within 30 days after completion of project construction, the project owner shall provide to the CPM for review and approval, a written report identifying which items of the Weed Management Plan have been completed, a summary of all modifications to mitigation measures made during the project's construction phase, and which items are still outstanding.	Weed Management	BIO-14	Ongoing	5/31/16	
168	As part of the annual compliance report, each year following construction the Designated Biologist shall provide a report to the CPM that includes: a summary of the results of noxious weeds surveys and management activities for the year; a discussion of whether weed management goals for the year were met; and recommendations for weed management activities for the upcoming year.	Weed Management	BIO-14	ACR		
169	The project owner shall prepare a Bird and Bat Conservation Strategy (BBCS) and submit it to the CPM for review and approval, in consultation with BLM, CDFW, and USFWS for review and comment.	Bird and Bat	BIO-15	Ongoing		

ltem #	Activity Description	Technical Area	Cond. #	Status	Submittal Date	Agency Approval
170	Prior to the start of construction, a draft BBCS shall be submitted to the CPM for review and comment in consultation with CDFW, BLM, and USFWS. A final BBCS shall be submitted to the CPM within 60 days of construction commencement. The project owner shall provide the CPM with copies of any written or electronic transmittal from the USFWS, BLM, or CDFW related to the BBCS within 30 days of receiving any such transmittal.	Bird and Bat	BIO-15	Ongoing		
171	Reporting Protocol: Verification of Survey Results (including preconstruction bird and bat use, mortality monitoring, and golden eagle monitoring): All survey results and complete reports, including raw data, shall be submitted to the CPM after each survey season and in an annual summary report throughout the course of the study period, or as otherwise directed by the CPM. The results of onsite injury and mortality monitoring will be reported monthly or more frequently, if requested by the CPM. Post-construction monitoring studies included in the BBCS shall be for at least two years following commencement of commercial operation of each individual unit.	Bird and Bat	BIO-15	Ongoing		
72	The reports shall also assess any adaptive management measure implemented during the prior year as approved by the CPM. After the second year of the monitoring program, the CPM shall meet and confer with the TAC and shall use the criteria contained in the BBCS to determine if subsequent monitoring periods are warranted	Bird and Bat	BIO-15	Ongoing		
73	If a carcass or injured special status species is found at any time by the monitoring study or project operations staff, the project owner, Designated Biologist, or other qualified biologist that may be identified by the Designated Biologist shall contact the CPM, CDFW and USFWS by email, fax or other electronic means within one working day of any such detection. Verification of other injuries or mortalities shall be within 48 hours, or as otherwise directed by the CPM.	Bird and Bat	BIO-15	Ongoing		
74	Pre-construction nest surveys shall be conducted if site mobilization and construction, mowing, trimming, or any vegetation maintenance activities would occur from February 1 through July 31. The Designated Biologist or Biological Monitor conducting the surveys shall be experienced bird surveyors familiar with standard nest-locating techniques such as those described in Martin and Guepel (1993).	Bird and Bat				
			BIO-16	Ongoing		
.75	3. During operations and maintenance prior to mowing and any other vegetation maintenance during the nesting season, (February 1 through July 31) a single survey shall be conducted within 7 days of construction or maintenance activity to determine whether birds are nesting in the vegetation on site;	Bird and Bat	BIO-16	Ongoing		
	At least 10 days after surveys are completed, the project owner shall provide the CPM a letter-report describing the findings of the pre-construction nest surveys, including the time, date, and duration of the		DIO-10	Ongoing		
176	survey; identity and qualifications of the surveyor (s); and a list of species observed. If active or suspected active nests are detected during the survey, the report shall include a map or aerial photo identifying the location of the nest or suspected nest location and shall depict the boundaries of the nodisturbance buffer zone around the nest(s) that would be avoided during project construction.	Bird and Bat	BIO-16	Ongoing		
177	Each year during construction as part of the annual compliance report a follow-up report shall be provided to the CPM, BLM, CDFW, and USFWS describing the success of the buffer zones in preventing disturbance to nesting activity and a brief description of the outcome of the nesting effort (for example, whether young were successfully fledged from the nest or if the nest failed).			3-110		
			BIO-16	ACR		

Item #	Activity Description	Technical Area	Cond. #	Status	Submittal Date	Agency Approval
178	The project owner shall contract a qualified biologist to conduct a baseline pre-construction desert kit fox and American badger survey and develop and implement an American Badger and Desert Kit Fox Mitigation and Monitoring Plan (Plan). The survey data will be used to revise the final Plan, as necessary, with the most recent species data from the project site.		BIO-17	Complete		
179	b. Reporting: The project owner shall provide a draft Summary Report of the Baseline American Badger and Desert Kit Fox Survey to the CPM and BLM for review in consultation with CDFW. The project owner and the project owner's Designated Biologist shall consult with the CPM and BLM on any changes to the final Plan that would result from the baseline pre-construction survey data provided in the Summary Report. The project owner shall not implement the American Badger and Desert Kit Fox Mitigation and Monitoring Plan (below) until receiving the CPM and BLM's written approval of the final Plan.	Fox and Badger	BIO-17	Complete		
180	iii. Active natal/pupping dens. If an active natal den (a den with pups) is detected on the site, the project owner shall proceed to implement the approved Plan and shall also notify the BLM, CPM, and CDFW within 24 hours. A 500- foot no-disturbance buffer shall be maintained around all active dens.	Fox and Badger	BIO-17	Ongoing		
	c. Exception for American badger. In the event that passive relocation techniques fail for badgers, outside the denning season, or during the denning season if individual badgers can be verified to not have a litter, then live-trapping by a CDFW and CPM approved trapper is an option that may be employed to safely perform active removal as a last resort.	Fox and Badger				
	Notify the CPM, BLM and CDFW if injured, sick, or dead American badger and desert kit fox are found. If an injured, sick, or dead animal is detected on any area associated with the solar project site or associated linear facilities, the CPM, BLM Palm Springs/ South Coast Field Office and the Ontario CDFW Office as well as the CDFW Wildlife Investigation Lab (WIL) shall be notified immediately by phone (8 hours in the case of a fatality). Written follow-up notification via FAX or electronic communication shall be submitted to the CPM, BLM and CDFW within 24 hours of the incident and shall include the following information as appropriate:	Fox and Badger	BIO-17	Ongoing		
183	 5. Additional protection measures to be included in the Plan and implemented: a. All pipes within the project disturbance area outside the solar plant site, or inside the solar plant site if foxes are still on the site, must be fenced, capped and/or covered every evening or when not in use to prevent desert kit foxes or other animals from accessing the pipes and/or monitored. b. All project-related water sources shall be covered and secured when not in use to prevent drowning. 		BIO-17	Ongoing		

				_	IN	TEDNAL WOE
Item #	Activity Description	Technical Area	Cond. #	Status	Submittal Date	Agency Approval
184	f. In order to reduce the likelihood of distemper transmission: i. No pets shall be allowed on the site prior to or during site mobilization and construction, operation, and non-operation and closure, with the possible exception of vaccinated kit fox scat detection dogs during preconstruction surveys, and then only with prior CPM and CDFW approval; ii. Any hazing activities that include the use of chemical or other repellents (e.g. ultrasonic noise makers, or non-animal-based chemical repellents) must be cleared through the CPM and CDFW prior to use. The use of animal tissue or excretion based repellents (e.g. coyote urine, anal gland products) is not permitted. iii. Any sick or diseased kit fox, or documented kit fox mortality shall be reported to the CPM, CDFW, and the BLM immediately upon identification (within 8 hours for mortality). If a dead kit fox is observed, it shall be collected and stored according to established protocols distributed by CDFW WIL, and the WIL shall be contacted to determine carcass suitability for necropsy.	Fox and Badger				
	, , , ,		BIO-17	Ongoing		
185	No fewer than 90 days prior to the start of any, site mobilization and construction the project owner shall provide the CPM, BLM, and CDFW with a draft American Badger and Desert Kit Fox Mitigation and Monitoring Plan for review and comment.	Fox and Badger	BIO-17	Complete		
186	Approximately 30 to 60 days prior to initiation of site mobilization and construction activities, not including perimeter/desert tortoise fencing, a qualified biologist with demonstrated mammal experience shall complete a baseline study of American badger and desert kit fox populations on the project site and the anticipated dispersal areas for passive relocation. Approximately 30 to 60 days prior to installation of perimeter/desert tortoise fencing, a pre-construction survey for kit foxes shall be	Fox and Badger				
	conducted along the fenceline route.		BIO-17	Complete		
187	The project owner shall submit a summary report to the CPM, BLM and CDFW within 7 days of completion of any badger and kit fox surveys. The report shall describe survey methods and results of the surveys. The project owner and the Designated Biologist shall consult with the CPM and BLM upon submitting the summary report regarding any changes to the final Plan.	Fox and Badger	BIO-17	Complete		
188	No fewer than 15 days prior to start of any site mobilization and construction, the project owner shall provide an electronic copy of the CPM-approved final Plan to the CPM, BLM and CDFW and implement the Plan.	Fox and Badger	BIO-17	Complete		
189	No later than 24 hours following a phone notification of an injured, sick, or dead American badger or desert kit fox, the project owner shall provide to the CPM, BLM and CDFW, via FAX or electronic communication, a written report from the Designated Biologist describing the incident of sickness, injury, or death of an American badger or desert kit fox, when the incident occurred, and who else was notified.	Fox and Badger	BIO-17	Ongoing		
190	Beginning with the first month after start of construction and continuing every month until construction is completed, the Designated Biologist shall include a summary of events regarding the American badger and desert kit fox in each Monthly Compliance Reports (MCR). The impact avoidance and minimization measure(s) implemented and the results of implementation of those measures shall be reported in each MCR.	Fox and Badger	BIO-17	MCR		
191	No later than 45 days after initiation of project operation, the Designated Biologist shall provide the CPM and BLM a final American Badger and Desert Kit Fox Mitigation and Monitoring Plan Report that includes: 1) a discussion of all mitigation measures that were and currently are being implemented; 2) all information about project-related kit fox and badger injuries and/or deaths; 3) all information regarding sick kit fox and badger found within the project site and along related linear facilities; and 4) recommendations on how mitigation measures might be changed to more effectively minimize and mitigate the impacts of future projects on the American badger and desert kit fox.	Fox and Badger	BIO-17	Ongoing	6/15/16	

Item #	Activity Description	Technical Area	Cond. #	Status	Submittal Date	Agency Approval
102	Within 30 days of participation in the CDFW led fee based Monitoring and Mitigation Program during site mobilization and construction or operation the project owner will submit a revised Plan that includes the program information related to the project and confirmation that all fees are paid	Fox and Badger	BIO-17	Ongoing		
193	The project owner shall implement the following measures to avoid, minimize and offset impacts to burrowing owls: 1. Pre-Construction Surveys. The Designated Biologist or Biological Monitor shall conduct preconstruction surveys for burrowing owls no more than 30 days prior to initiation of site mobilization and construction activities in accordance with CDFW guidelines (CDFW 2012). Surveys shall be focused exclusively on detecting burrowing owls, and shall be conducted from two hours before sunset to 1 hour after or from 1 hour before to 2 hours after sunrise. The survey area shall include the Project Disturbance Area and surrounding 500 foot survey buffer for each phase of construction in accordance with BIO-28 (phasing).	Burrowing Owl	BIO-18	Complete		
194	2. Implement Burrowing Owl Mitigation Plan. The project owner shall implement measures described in the final Burrowing Owl Mitigation Plan. The final Burrowing Owl Mitigation Plan shall be approved by the CPM, in consultation with BLM, USFWS and CDFW	Burrowing Owl	BIO-18	Ongoing		
	Implement Avoidance Measures. If an active burrowing owl burrow is detected within 500 feet from the Project Disturbance Area, avoidance and minimization measures shall be implemented:	Burrowing Owl	BIO-18	Ongoing		
196	4. Acquire 39 Acres of Burrowing Owl Habitat.	Burrowing Owl	BIO-18	Ongoing		
197	If pre-construction surveys detect burrowing owls within the Project Disturbance Area and relocation of the owls is required, within 30 days of completion of the burrowing owl pre-construction surveys the project owner shall submit to the CPM, BLM, CDFW, and USFWS a Burrowing Owl Mitigation Plan. The Burrowing Owl Mitigation Plan shall identify suitable areas for construction of burrows and the other passive relocation as described above. As part of the Annual Compliance Report each year following construction for a period of five years, the Designated Biologist shall provide a report to the CPM, BLM, USFWS and CDFW that describes the results of monitoring and management of the burrowing owl burrow creation or enhancement area(s).	Burrowing Owl	BIO-18	Ongoing		
198	If pre-construction surveys detect burrowing owls within 500 feet of proposed construction activities, at least 10 days prior to the start of any project-related site disturbance activities the Designated Biologist shall provide to the CPM, BLM, CDFW, and USFWS documentation indicating that non-disturbance buffer fencing has been installed as described above. The project owner shall report monthly to BLM, the CPM, CDFW and USFWS for the duration of construction on the implementation of burrowing owl avoidance and minimization measures.	Burrowing Owl	BIO-18	Ongoing		
199	The project owner shall report monthly to BLM, the CPM, CDFW and USFWS for the duration of construction on the implementation of burrowing owl avoidance and minimization measures.	Burrowing Owl	BIO-18	MCR		

Item #	Activity Description	Technical Area	Cond. #	Status	Submittal Date	Agency Approval
200	Within 30 days after completion of construction the project owner shall provide to the CDFW and CPM a written report identifying how mitigation measures described in the plan have been completed.	Burrowing Owl	BIO-18	Ongoing	5/31/16	
201	No less than 30 days prior to the start of site mobilization and construction activities the project owner shall provide the CPM with an approved form of Security in accordance with this condition of certification. Actual Security for acquisition of 39 acres of burrowing owl habitat shall be provided no later than 7 days prior to the beginning of site mobilization and construction activities.	Burrowing Owl	BIO-18	Complete	3/31/10	
202	Designated Botanist. An experienced botanist who meets the qualifications described in Section B-2 below shall oversee compliance with all special-status plant avoidance, minimization, and compensation measures described in this Condition throughout construction and closure. The Designated Botanist shall oversee and train all other Biological Monitors tasked with conducting botanical survey and monitoring work. During operation of the project, the Designated Biologist shall be responsible for protecting special-status plant occurrences within 100 feet of the project boundaries.	Vegetation	BIO-19A	Ongoing		
203	Special-Status Plant Impact Avoidance and Minimization Measures. The project owner shall incorporate all measures for protecting special-status plants in close proximity to the site into the BRMIMP (BIO-7). These measures shall include the following elements: Site design modifications, establish environmentally sensitive areas (ESAs), Special-status plant worker environmental awareness program (WEAP), hebicide and soil stabilizer drift control measures, erosion and sediment control measures, erosiona nd sediment conrol measures, avoid special-status plant occurrences and monitoring and reporting requirements.	Vegetation	BIO-19A	Ongoing		
204	a. Site Design Modifications: Incorporate site design modifications to minimize impacts to special-status plants along the project linears: limiting the width of the work area; adjusting the location of staging areas, lay downs, spur roads and poles or towers; driving and crushing vegetation as an alternative to blading temporary roads to preserve the seed bank, and minor adjustments to the alignment of the roads and pipelines within the constraints of the ROW. Design the engineered channel discharge points to maintain the natural surface drainage patterns between the engineered channel and the outlet of the natural washes that flow toward the south and east, downstream of the project These modifications shall be clearly depicted on the grading and construction plans, and on report-sized maps in the BRMIMP.	Vegetation	DIO 101	Ou series		
205	b. Establish Environmentally Sensitive Areas (ESAs). Prior to the start of any ground- or vegetation-disturbing activities, the Designated Botanist shall establish ESAs to protect avoided special-status plants that occur outside of the Project Disturbance Areas and within 100 feet of Project Disturbance Areas. This includes plant occurrences identified during the spring 2009-2010 surveys and the late season 2010 surveys. The locations of ESAs shall be clearly depicted on construction drawings, which shall also include all avoidance and minimization measures on the margins of the construction plans. The boundaries of the ESAs shall be placed a minimum of 20 feet from the uphill side of the occurrence and 10 feet from the downhill side. Where this is not possible due to construction constraints, other protection measures, such as silt-fencing and sediment controls, may be employed to protect the occurrences. Equipment and vehicle maintenance areas, and wash areas, shall be located 100 feet from the uphill side of any ESAs. ESAs shall be clearly delineated in the field with temporary construction fencing and signs prohibiting movement of the fencing or sediment controls under penalty of work stoppages and additional compensatory mitigation. ESAs shall also be clearly identified (with signage or by mapping on site plans) to ensure that avoided plants are not inadvertently harmed during	Vegetation	BIO-19A	Ongoing		

Item #	Activity Description	Technical Area	Cond. #	Status	Submittal Date	Agency Approval
206	c. Special-Status Plant Worker Environmental Awareness Program (WEAP). The WEAP (BIO-6) shall include training components specific to protection of special-status plants as outlined in this Condition. d. Herbicide and Soil Stabilizer Drift Control Measures. Special-status plant occurrences within 100 feet of the Project Disturbance Area shall be protected from herbicide and soil stabilizer drift. The Weed Control Program (BIO-14) shall include measures to avoid chemical drift or residual toxicity to special-status plants consistent with guidelines such as those provided by the Nature Conservancy's The Global Invasive Species Team11, the U.S. Environmental Protection Agency, and the Pesticide Action Network Database12. e. Erosion and Sediment Control Measures. Erosion and sediment control measures shall not inadvertently impact special-status plants (e.g., by using invasive or non-native plants in seed mixes, introducing pest plants through contaminated seed or straw, etc.). These measures shall be incorporated in the Drainage, Erosion, and Sedimentation Control Plan required under SOIL&WATER-1.	Vegetation	BIO-19A	Ongoing		
	f. Avoid Special-Status Plant Occurrences. Areas for spoils, equipment, vehicles, and materials storage areas; parking; equipment and vehicle maintenance areas, and wash areas shall be placed at least 100 feet from any ESAs. g. Monitoring and Reporting Requirements. The Designated Botanist shall conduct weekly monitoring of the ESAs that protect special-status plant occurrences during construction and decommissioning activities.	Vegetation	BIO-19A	Ongoing		
208	The project owner shall conduct late-summer/fall botanical surveys for late- season special-status plants prior to start of construction or by the end of 2010, as described below: 1. Survey Timing. Surveys shall be timed to detect: a) summer annuals triggered to germinate by the warm, tropical summer storms (which may occur any time between June and October). Fall-blooming perennials that respond to the cooler, later season storms (typically beginning in September or October) shall only be required if blooms and seeds are necessary for identification or the species are summer-deciduous and require leaves for identification. The surveys shall not be timed to coincide with the statistical peak bloom period of the target species but shall instead be based on plant phenology and the timing of a significant storm event (i.e., a 10mm or greater rain or multiple storm events of sufficient volume to trigger germination, as measured at or within one mile of the project site). Surveys shall occur at the appropriate time to capture the characteristics necessary to identify the taxon.	Vegetation	BIO-19B	Complete		

Item #	Activity Description	Technical Area	Cond. #	Status	Submittal Date	Agency Approval	KING DOCU
209	2. Surveyor Qualifications and Training. Surveys shall be conducted by a qualified botanist knowledgeable in the complex biology of the local flora, and consistent with CDFW protocols (CDFW 2009). Each surveyor shall be equipped with a GPS unit and record a complete tracklog; these data shall be compiled and submitted along with the Summer-Fall Survey Botanical Report (described below). Prior to the start of surveys, all crew members shall, at a minimum, visit reference sites (where available) and/or review herbarium specimens of all BLM Sensitive plants, CNPS List 1B or 2 (Nature Serve rank S1 and S2) or proposed List 1B or 2 taxa, and any new reported or documented taxa, to obtain a search image. Because the potential for range extensions is unknown, the list of potentially occurring special-status plants shall include all special-status taxa known to occur within the Sonoran Desert region and the eastern portion of the Mojave in California. The list shall also include taxa with bloom seasons that begin in fall and extend into the early spring as many of these are reported to be easier to detect in fall, following the start of the fall rains.	Vegetation	BIO-19B	Complete			
210	3. Survey Coverage. The survey coverage or intensity shall be in accordance with BLM Survey Protocols (issued July 2009)13, which specify that intuitive controlled surveys shall only be accomplished by botanists familiar with the habitats and species that may reasonably be expected to occur in the project area. 4. Documenting Occurrences. If a special-status plant is detected, the full extent of the population onsite shall be recorded using GPS in accordance with BLM survey protocols. Additionally, the extent of the population within one mile of project boundaries shall be assessed at least qualitatively to facilitate an accurate estimation of the proportion of the population affected by the project. For populations that are very dense or very large, the population size may be estimated by simple sampling techniques. When populations are very extensive or locally abundant, the surveyor must provide some basis for this assertion and roughly map the extent on a topographic map. All but the smallest populations (e.g., a population occupying less than 100 square feet) shall be recorded as area polygons; the smallest populations may be recorded as point features. All GPS- recorded occurrences shall include: the number of plants, phenology, observed threats (e.g., OHV or invasive exotics), and habitat or community type. The map of occurrences submitted with the final botanical report shall be prepared to ensure consistency with definition of an occurrence by CNDDB, i.e., occurrences found within 0.25 miles of another occurrence of the same taxon, and not separated by significant habitat discontinuities, shall be combined into a single 'occurrence'. The project owner shall also submit the raw GPS shape files and metadata, and completed CNDDB forms for each 'occurrence' (as defined by CNDDB).	Vegetation	BIO-19B	Complete			
211	5. Reporting. Raw GPS data, metadata, and CNDDB field forms shall be provided to the CPM within two weeks of the completion of each survey. If surveys are split into two or more periods (e.g., a late summer survey and a fall survey), then a summary letter shall be submitted following each survey period. The Final Summer-Fall Botanical Survey Report shall be prepared consistent with CDFW guidelines (CDFW 2009), and BLM 2009 guidelines	Vegetation					

Item #	Activity Description	Technical Area	Cond. #	Status	Submittal Date	Agency Approval
212	The project owner shall apply the following avoidance standards to late blooming special-status plants that might be detected during late summer/fall season surveys. Avoidance and/or the mitigation measures described in Section D below would reduce impacts to these special-status plant species to less than significant levels. 1. Mitigation for CNDDB Rank 1 Plants (Critically Imperiled) - Avoidance Required: If late blooming species with a CNDDB rank of 1 are detected within the Project Disturbance Area the project owner shall prepare and implement a Special-Status Plant Mitigation Plan (Plan). The goal of the Plan shall be to retain at least 75 percent of the local population of the affected species. Compensatory mitigation, as described in Section D of this Condition, and at a mitigation ratio of 3:1, shall be required for the 25 percent or portion that is not avoided.	Vegetation	BIO-19C	Complete		
213	2. Mitigation for CNDDB Rank 2 Plants (Imperiled) –Avoidance on Linears Required: If species with a CNDDB rank of 2 are detected within the Project Disturbance Area, the project owner shall prepare and implement a Special-Status Plant Mitigation Plan (Plan) that describes measures to achieve complete avoidance of occurrences on the project linears and construction laydown areas, unless such avoidance would create greater environmental impacts in other resource areas (e.g. Cultural Resource Sites) or other restrictions (e.g., FAA or other restrictions for placement of transmission poles). The project owner shall provide compensatory mitigation, at a ratio of 2:1, as described below in Section D for impacts to Rank 2 plants that could not be avoided. The content of the Plan and definitions shall be as described above in subsection C.1.	Vegetation	BIO-19C	Ongoing		
214	3. Mitigation for CNDDB Rank 3 Plants – No On-Site Avoidance Required Unless Local or Regional Significance: If species with a CNDDB rank of 3are detected within the Project Disturbance Area, no onsite avoidance or compensatory mitigation shall be required unless the occurrence has local or regional significance, in which case the plant occurrence shall be treated as a CNDDB rank 2 plant species. A plant occurrence would be considered to have local or regional significance if: a. It occurs at the outermost periphery of its range in California; b. It occurs in an atypical habitat, region, or elevation for the taxon that suggests that the occurrence may have genetic significance (e.g., that may increase its ability to survive future threats), or; c. It exhibits any unusual morphology that is not clearly attributable to environmental factors that may indicate a potential new variety or sub- species.	Vegetation	BIO-19C	Ongoing		
215	4. Pre-Construction Notification for State- or Federal-Listed Species, or BLM Sensitive Species. If a state or federal-listed species or BLM Sensitive species is detected, the project owner shall immediately notify the CDFW, USFWS, BLM, and the CPM.	Vegetation	BIO-19C	Ongoing		

Item #	Activity Description	Technical Area	Cond. #	Status	Submittal Date	Agency Approval
	5. Preservation of the Germplasm of Affected Special-Status Plants. For all significant impacts to special-status plants, regardless of whether compensatory mitigation—is required, mitigation—shall include—seed collection from—the—affected—special-status—plants—on-site—prior—to construction to conserve the germplasm and provide a seed source for restoration efforts. The seed shall be collected under the supervision or guidance of a reputable seed storage facility such as the Rancho Santa Ana Botanical Garden Seed Conservation Program, San Diego Natural History Museum, or the Missouri Botanical Garden. The costs associated with the long-term storage of the seed shall be the responsibility of the project owner. Any efforts to propagate and reintroduce special-status plants from seeds in the wild shall be carried out under the direct supervision of specialists such as those listed above and as part of a Habitat Restoration/Enhancement Plan approved by the CPM.	Vegetation	BIO-19C	Complete		
	Where compensatory mitigation is required under the terms of Section C, above, the project owner shall mitigate project impacts to special-status plant occurrences with compensatory mitigation. Compensatory mitigation shall consist of acquisition of habitat supporting the target species, or restoration/enhancement of populations of the target species, and shall meet the performance standards for mitigation described below.	Vegetation	BIO-19DI	Complete		
218	In the event that no opportunities for acquisition or restoration/enhancement exist, the project owner can fund a species distribution study designed to promote the future preservation, protection or recovery of the species. Compensatory mitigation shall be at a ratio of 3:1 for Rank 1 plants, with three acres of habitat acquired or restored/enhanced for every acre of habitat occupied by the special status plant that will be disturbed by the Project Disturbance Area (for example if the area occupied by the special status plant collectively measured is one-fourth acre than the compensatory mitigation will be three-fourths of an acre). The mitigation ratio for Rank 2 plants shall be 2:1. So, for the example above, the mitigation ratio would be one-half acre for the Rank 2 plants.	Vegetation		Ongoing		
219	The project owner shall provide funding for the acquisition and/or restoration/enhancement, initial improvement, and long-term maintenance and management of the acquired or restored lands.	Vegetation	BIO-19DI	Ongoing		
220	The Special-Status Plant Impact Avoidance and Minimization Measures shall be incorporated into the BRMIMP as required under Condition of Certification BIO-7.	Vegetation	BIO-19	Complete		

Item #	Activity Description	Technical Area	Cond. #	Status	Submittal Date	Agency Approval
221	Raw GPS data, metadata, and CNDDB field forms shall be submitted to the CPM within two weeks of the completion of each survey. A preliminary summary of results for the late summer/fall botanical surveys shall also be submitted to the CPM and BLM's State Botanist within two weeks following the completion of the surveys. If surveys are split into more than one period, then a summary letter shall be submitted following each survey period. The Final Summer-Fall Botanical Survey Report, GIS shape files and metadata shall be submitted to the BLM State Botanist and the CPM no less than 30 days prior to the start of ground-disturbing activities. The Final Report shall include a detailed accounting of the acreage of project impacts to special-status plant occurrences.	Vegetation	BIO-19	Complete		
222	The draft conceptual Special-Status Plant Mitigation Plan shall be submitted to the CPM for review and approval no less than 30 days prior to the start of ground-disturbing activities.	Vegetation	BIO-19	Complete		
223	The project owner shall immediately provide written notification to the CPM, CDFW, USFWS, and BLM if it detects a State- or Federal-Listed Species, or BLM Sensitive Species at any time during its late summer/fall botanical surveys or at any time thereafter through the life of the project, including conclusion of project decommissioning.	Vegetation	BIO-19	Ongoing		
224	No fewer than 30 days prior to the start of ground-disturbing activities the project owner shall submit grading plans and construction drawings to the CPM which depict the location of Environmentally Sensitive Areas and the Avoidance and Minimization Measures contained in Section A of this Condition.	Vegetation	BIO-19	Complete		
	If compensatory mitigation is required, no less than 30 days prior to the start of ground-disturbing activities, the project owner shall submit to the CPM the form of Security adequate to acquire compensatory mitigation lands and/or undertake habitat enhancement or restoration activities, as described in this Condition. Actual Security shall be provided seven days prior to start of ground-disturbing activities.	Vegetation	BIO-19	Ongoing		
226	Implementation of the special-status plant impact avoidance and minimization measures shall be reported in the Monthly Compliance Reports prepared by the Designated Botanist.	Vegetation	BIO-19	MCR		
227	To mitigate for habitat loss and direct impacts to Mojave fringe-toed lizards the project owner shall provide compensatory mitigation at a 3:1 ratio, which may include compensation lands purchased in fee or in easement in whole or in part, for impacts to stabilized or partially stabilized desert dune habitat (25.3 acres or the acreage of sand dune/partially stabilized sand dune habitat impacted by the final project footprint from the project interconnection to the Colorado River Substation). If compensation lands are acquired, the project owner shall provide funding for the acquisition in fee title or in easement, initial habitat improvements and long-term maintenance and management of the compensation lands	MFTL	BIO-20	Complete		
228	The project owner shall implement the following measures to avoid, minimize and mitigate for direct and indirect impacts to waters of the state and to satisfy requirements of California Fish and Game Code sections 1600 and 1607.	Water	BIO-22	Ongoing		

Item #	Activity Description	Technical Area	Cond. #	Status	Submittal Date	Agency Approval
229	1. Acquire Off-Site State Waters: The project owner shall acquire, in fee or in easement, a parcel or parcels of land that includes at least 412 acres of state jurisdictional waters, or the area of state waters directly or indirectly impacted by the final project footprint. The project footprint means all lands disturbed by construction and operation of the Blythe Project, including all linears. The parcel or parcels comprising the 412 acres of ephemeral washes shall include at least 66 acres of desert dry wash woodland or the acreage of desert dry wash woodland impacted by the final project footprint at a 3:1 ratio. The terms and conditions of this acquisition or easement shall be as described in Condition of Certification BIO-12 and the timing associated with BIO-28 (phasing). Mitigation for impacts to state waters shall be within the Chuckwalla Valley or Colorado River Hydrological Units (HUs), as close to the project site as practicable.	Water	BIO-22	Complete		
230	4. Code of Regulations: The project owner shall provide a copy of this Condition (Condition of Certification BIO-22) from the Energy Commission Decision to all contractors, subcontractors, and the project owner's project supervisors. Copies shall be readily available at work sites at all times during periods of active work and must be presented to any CDFW personnel upon demand. The CPM reserves the right to issue a stop work order or allow CDFW to issue a stop work order after giving notice to the project owner, the CPM, if the CPM in consultation with CDFW, determines that the project owner has breached any of the terms or Conditions or for other reasons, including but not limited to the following: a. The information provided by the project owner regarding streambed alteration is incomplete or inaccurate; b. New information becomes available that was not known to it in preparing the terms and Conditions; or c. The project or project activities as described in the Staff Assessment have changed.	Water	BIO-22	Ongoing		
231	 5. Best Management Practices: The project owner shall also comply with the following Conditions to protect drainages near the Project Disturbance Area: a. The project owner shall minimize road building, construction activities and vegetation clearing within ephemeral drainages to the extent feasible. b. The project owner shall not allow water containing mud, silt, or other pollutants from grading, aggregate washing, or other activities to enter ephemeral drainages or be placed in locations that may be subjected to high storm flows. c. The project owner shall comply with all litter and pollution laws. All contractors, subcontractors, and employees shall also obey these laws, and it shall be the responsibility of the project owner to ensure compliance. d. Spoil sites shall not be located at least 30 feet from the boundaries and drainages or in locations that may be subjected to high storm flows, where spoils might be washed back into drainages. 	Water	BIO-22	Ongoing		

CONFIDENTIAL	. "	Activity Description		0 1 "	0.1	Submittal	TERNAL WOR Agency
	Item #		Technical Area	Cond. #	Status	Date	Approval
	232	e. Raw cement/concrete or washings thereof, asphalt, paint or other coating material, oil or other petroleum products, or any other substances that could be hazardous to vegetation or wildlife resources, resulting from project-related activities, shall be prevented from contaminating the soil and/or entering waters of the state. These materials, placed within or where they may enter a drainage by the project owner or any party working under contract or with the permission of the project owner, shall be removed immediately. f. No broken concrete, debris, soil, silt, sand, bark, slash, sawdust, rubbish, cement or concrete or washings thereof, oil or petroleum products or other organic or earthen material from any construction or associated activity of whatever nature shall be allowed to enter into, or placed where it may be washed by rainfall or runoff into, waters of the state. g. When operations are completed, any excess materials or debris shall be removed from the work area. No rubbish shall be deposited within 150 feet of the high water mark of any drainage. h. No equipment maintenance shall occur within 150 feet of any ephemeral drainage where petroleum products or other pollutants from the equipment may enter these areas under any flow.	Water				
				BIO-22	Ongoing		
	233	No less than 30 days prior to the start of construction-related ground disturbance activities potentially affecting waters of the state, the project owner shall provide written verification (i.e., through incorporation into the BRMIMP) to the CPM that the above best management practices will be implemented. The project owner shall also provide a discussion of work in waters of the state in Compliance Reports for the duration of the project.	Water	BIO-22	Complete		
	234	No less than 30 days prior to beginning site mobilization and construction activities, the project owner shall provide the form of Security in accordance with this Condition of Certification. No later than seven days prior to beginning project site mobilization and construction activities, the project owner shall provide written verification of the actual Security. The project owner, or an approved third party, shall complete and provide written verification of the proposed compensation lands acquisition within 18 months of the start of project ground-disturbing activities.	Water	BIO-22	Complete		
	235	Within 90 days after completion of project construction, the project owner shall provide to the CPM and CDFW an analysis with the final accounting of the amount of jurisdictional state waters disturbed during project construction.	Water	BIO-22	Ongoing	7/30/16	
	236	The project owner shall notify the CPM and CDFW, in writing, at least five days prior to initiation of project activities in jurisdictional state waters and at least five days prior to completion of project activities in jurisdictional areas. The project owner shall notify the CPM and CDFW of any change of conditions to the project, impacts to state waters, or the mitigation efforts. The notifying report shall be provided to the CPM and CDFW no later than seven days after the change of conditions is identified. As used here, change of condition refers to the process, procedures, and methods of operation of a project; the biological and physical characteristics of a project area; or the laws or regulations pertinent to the project as defined below. A copy of the notifying change of conditions report shall be included in the annual reports or until it is deemed unnecessary by the CPM and CDFW.	Water	BIO-22	Ongoing	4/26/16	
	237	Upon project closure the project owner shall implement a final Decommissioning and Reclamation Plan. The Decommissioning and Reclamation Plan shall include a cost estimate for implementing the proposed decommissioning and reclamation activities, and shall be consistent with the guidelines in BLM's 43 CFR 3809.550 et seq.	Decommissioning	BIO-23	Ongoing		

Item#	Activity Description	Technical Area	Cond. #	Status	Submittal Date	Agency Approval
	No fewer than 30 days prior to the start of site mobilization and construction activities the project owner shall provide to the CPM (for review) and BLM's Authorized Officer (for review and approval) a draft Decommissioning and Reclamation Plan. The plan shall be finalized prior to the start of commercial operation and reviewed every five years thereafter and submitted to the CPM for review and to the BLM's Authorized Officer for approval. Modifications to the approved Decommissioning and Reclamation Plan shall be made only after approval from BLM's Authorized Officer. The project owner shall provide a copy of the approved Decommissioning and Reclamation Plan and any BLM approved revisions to the CPM.	Decommissioning	BIO-23	Complete		
239	The project owner shall implement the following measures to avoid or minimize project-related construction impacts to golden eagles. 1. Annual Inventory. For each calendar year during which construction will occur and for up to two years after commercial operation begins an inventory shall be conducted to determine if golden eagle territories occur within one mile of the project boundaries. Survey methods for the inventory shall be as described in the USFWS Land Based Wind Energy Guidelines (2011b) or more current guidance from	Bird and Bat				
	the USFWS or CPM.		BIO-24	Ongoing		
240	3. Monitoring and Adaptive Management Plan: If an occupied nest is detected within one mile of the project boundaries, the project owner shall prepare and implement a Golden Eagle Monitoring and Management Plan for the duration of construction to ensure that project construction activities do not result in injury or disturbance to golden eagles.	Bird and Bat	BIO-24	Onceine		
241	No fewer than 30 days from completion of the golden eagle inventory the project owner shall submit a report to the CPM, CDFW, and USFWS documenting the results of the inventory.	Bird and Bat	BIO-24	Ongoing Ongoing		
242	If an occupied nest is detected within one mile of the project boundary during the inventory the project owner shall contact staff at the USFWS Palm Springs Office and CDFW within one working day of detection of the nest for interim guidance on monitoring and nest protection. The project owner shall provide the CPM, CDFW, and USFWS with the final version of the Golden Eagle Monitoring and Management Plan within 30 days after detection of the nest. This final Plan shall have been reviewed and approved by the CPM in consultation with USFWS and CDFW.	Bird and Bat	BIO-24	Ongoing		
243	The project owner shall prepare and implement a Couch's Spadefoot Toad Protection and Mitigation Plan (Protection and Mitigation Plan) to avoid, minimize or mitigate impacts to Couch's spadefoot toads and their breeding habitat during construction and operation of the project. No less than 30 days prior to any project-related ground disturbance, the project owner shall submit to the CPM and CDFW, a final Protection and Mitigation Plan. The Protection and Mitigation Plan shall be approved by the CPM in consultation with CDFW, and shall be incorporated into the project's BRMIMP and implemented. It is expected that as currently proposed, the project would impact three potential	CST	BIO-26	Complete		

					INI	TERMAL WOL
Item #	Activity Description	Technical Area	Cond. #	Status	Submittal Date	Agency Approval
244	The project owner may choose to satisfy its mitigation obligations by paying an in lieu fee instead of acquiring compensation lands, pursuant to Fish and Game code sections 2069 and 2099. Alternately, the CPM, in conjunction with the BLM, CDFW, and USFWS, may approve the project owner's use of another mitigation program or any other applicable in-lieu fee provision, provided that the Project's inlieu fee proposal or mitigation program is found by the CPM to mitigate the impacts identified herein. If the in-lieu fee proposal or mitigation program is found by the CPM, in coordination with the BLM, CDFW, and USFWS to be in compliance, and the Project Owner chooses to satisfy its mitigation obligations through the in-lieu fee or mitigation program, the Project Owner shall provide proof of the in-lieu fee payment to the CPM prior to construction related ground disturbance.	Wildlife				
			BIO-27	Ongoing		
245	The project owner shall provide compensatory mitigation for the total Project Disturbance Area and may provide such mitigation in four phases as depicted in Figure 2-3 (Project Phasing) in Revised Petition for Amendment dated April 2013, "Project Disturbance Area" encompasses all areas to be temporarily and permanently disturbed by the project including all linear and ancillary facilities, as well as undeveloped areas inside the Project's boundaries that would no longer provide viable long-term habitat.	Wildlife	BIO-28	Ongoing		
246	The estimated disturbance area for each project Phase and resource type is provided in BIO-28 Table 1 below. This table shall be refined prior to the start of each construction phase with the disturbance area adjusted to reflect the final project footprint for each phase. Prior to initiating each phase of construction the project owner shall submit the actual construction schedule, a figure depicting the locations of proposed construction and amount of acres to be disturbed. Mitigation acres are calculated based on the compensation requirements for each resource type as described in the above Conditions of Certification – BIO-12 (Desert Tortoise), BIO-20 (Mojave Fringe-toed Lizard), BIO-18 (Western Burrowing Owl), and BIO-22 (State Waters). Compensatory mitigation for each phase shall be implemented according to the timing required by each condition.	Wildlife				
			BIO-28	Ongoing		
247	The project owner shall not disturb any area outside of the area that has been approved for that phase of construction and for the previously approved phases of construction.	ВІО	BIO-28	Ongoing		
248	No less than 30 days prior to the start of desert tortoise clearance surveys for each phase, the project owner shall submit a description of the proposed construction activities for that phase to CDFW, USFWS and BLM for review and to the CPM for review and approval. The description for each phase shall include the proposed construction schedule, a figure depicting the locations of proposed construction and amount of acres of each habitat type to be disturbed.	DT	BIO-28	Ongoing		
249	No less than 30 days prior to beginning Project ground-disturbing activities for each phase, the project owner shall provide the form of Security in accordance with this Condition of Certification in the amounts described in BIO-28 Table 1. No later than 7 days prior to beginning Project ground-disturbing activities for each phase, the project owner shall provide written verification of the actual Security. The project owner, or an approved third party, shall complete and provide written verification of the proposed compensation lands acquisition within 18 months of the start of project ground-disturbing activities for each phase.	DT	BIO-28	Complete		

Item #	Activity Description	Technical Area	Cond. #	Status	Submittal Date	Agency Approval
250	Prior to site mobilization, the project owner shall obtain the Compliance Project Manager (CPM) approval of the Drainage Erosion and Sedimentation Control Plan (DESCP) for managing stormwater during project construction and operations as normally administered by the County of Riverside.	Water	SOIL & WATER-1	Complete		
251	No later than 30 days prior to start of site mobilization, the project owner shall submit a copy of the final DESCP to the CPM for review and comment and to the County of Riverside and the CRBWQCB if required. The CPM shall consider comments if received by the county and CRBRWQCB before approval of the DESCP.	Water	SOIL & WATER-1	Complete		
252	The project owner shall provide in the monthly compliance report a narrative on the effectiveness of the drainage, erosion, and sediment-control measures and the results of monitoring and maintenance activities.	Water	SOIL & WATER-1	MCR		
253	Once operational, the project owner shall update and maintain the DESCP for the life of the project and shall provide in the annual compliance report information on the results of monitoring and maintenance activities.		SOIL & WATER-1	ACR		
254	To mitigate the impact from project pumping, the project owner shall identify and implement offset measures to mitigate the increase in discharge from surface water to groundwater that affects recharge from the Palo Verde Valley Groundwater Basin (USGS) to the Palo Verde Mesa Groundwater Basin (USGS). The project owner shall implement SOIL&WATER-16 to evaluate the change in recharge over the life of the project including any latency effects from project pumping. The offset measures shall consider water conservation projects such as payment for irrigation improvements in Palo Verde Irrigation District, land fallowing, and/or BLM's Tamarisk Removal Program or other proposed mitigation activities acceptable to the CPM	Water	SOIL & WATER-2	Ongoing		
255	The project owner shall submit a Water Supply Plan to the CPM for review and approval 30 days before the start of extraction of groundwater for construction or operation	Water	SOIL & WATER-2	Complete		
256	The project owner shall implement the activities reviewed and approved in the Water Supply Plan in accordance with the agreed upon schedule in the Water Supply Plan. If agreement with the CPM on identification or implementation of offset activities cannot be achieved the project owner shall immediately halt construction or operation until the agreed upon activities can be identified and implemented.	Water	SOIL & WATER-2	Ongoing		
	The project owner proposes to construct and operate up to three (3) onsite groundwater supply wells that produce water from the Palo Verde Mesa Groundwater Basin (PVMGB). The project owner shall ensure that the wells are completed in accordance with all applicable state and local water well construction permits and requirements. Prior to initiation of well construction activities, the project owner shall submit for review and comment a well construction packet to the County of Riverside and fees normally required for the county's well permit, with copies to the CPM no later than 60 days prior to construction. The project shall not construct a well or extract and use groundwater until an approval has been issued by the CPM to construct and operate the well. Wells permitted and installed as part of pre-construction field investigations that subsequently are planned for use as project water supply wells require CPM approval prior to their use to supply water to the project.	Water	SOIL & WATER-3			
	Post-Well Installation. The project owner shall provide documentation as required under County permit conditions to the CPM that the well has been properly completed no later than 60 days after installation. In accordance with California's Water Code section 13754, the driller of the well shall submit to the DWR a Well Completion Report for each well installed.	Water	SOIL & WATER-3			

Item #	Activity Description	Technical Area	Cond. #	Status	Submittal Date	Agency Approval
259	The project owner shall ensure compliance with all county water well standards and County requirements for the life of the wells and shall provide the CPM with two copies each of all monitoring or other reports required for compliance with the County of Riverside water well standards and operation requirements, as well as any changes made to the operation of the well	Water	SOIL & WATER-2	Complete		
260	No later than 30 days prior to the construction of the onsite groundwater production wells, the project owner shall submit a copy of written concurrence received from the County of Riverside that the proposed well construction activities comply with all county well requirements and meet the requirements established by the county's water well permit program. The CPM shall provide approval to the project owner of the well location and operation within 10 days of receipt of the County of Riverside's concurrence with the proposed well construction activities.	Water	SOIL & WATER-3			
261	The proposed project's use of groundwater during construction shall not exceed 1,200 af during the 48 months of construction and an annual average of 40 afy during operation.	Water	SOIL & WATER-4	Ongoing		
262	Prior to the use of groundwater for construction, the project owner shall install and maintain metering devices as part of the water supply and distribution system to document project water use and to monitor and record, in gallons per day, the total volume(s) of water supplied to the project from this water source. The metering devices shall be operational for the life of the project.	Water	SOIL & WATER-4	Complete		
263	At least 10 days prior to the start of groundwater pumping for construction of the proposed project, the project owner shall submit to the CPM a copy of evidence that metering devices have been installed and are operational.	Water	SOIL & WATER-4			
264	Beginning six months after the start of construction, the project owner shall prepare a semi-annual summary of amount of water used for construction purposes. The summary shall include the monthly range and monthly average of daily water usage in gallons per day.	Water	SOIL & WATER-4	Ongoing		
265	The project owner shall prepare an annual summary, which shall include daily usage, monthly range and monthly average of daily water usage in gallons per day, and total water used on a monthly and annual basis in acre-feet. For years subsequent to the initial year of operation, the annual summary shall also include the yearly range and yearly average water use by source. For calculating the total water use, the term "year" will correspond to the date established for the annual compliance report submittal.	Water	SOIL & WATER-4	Ongoing		
266	The project owner shall submit a Groundwater Level Monitoring, Mitigation, and Reporting Plan to the CPM for review and approval 30 days in advance of using onsite wells to supply groundwater for construction activities.	Water	SOIL & WATER-5	Complete		
267	A well reconnaissance shall be conducted to investigate and document the condition of existing water supply wells as established by the groundwater model and Condition A.2 below, provided that access is granted by the well owners. The reconnaissance shall include sending notices by registered mail to all property owners for wells identified under Condition A.2 below.	Water	SOIL & WATER-5A	Complete		
268	The monitoring network for offsite wells shall be defined by the groundwater model developed for the AFC, using the lower transmissivity value derived from aquifer testing on the site, so as to provide a conservative estimate of the potential impact, and to identify the area predicted to show a water level change of one feet or more at the end of construction and at the end of operation.	Water	SOIL & WATER-5A	Complete		
269	Monitor to establish preconstruction conditions. A site reconnaissance will be performed to identify wells that could be accessible for monitoring. As access to these wells is available, historic water level, water quality, well construction and well performance information shall be obtained for both pumping and non-pumping conditions.	Water	SOIL & WATER-5A	Complete		

Item #	Activity Description	Technical Area	Cond. #	Status	Submittal Date	Agency Approval	KING DOC
270	As access allows, in advance of using onsite wells to supply groundwater for construction activities, groundwater levels will be measured from the off-site and on-site wells within the network and background wells to provide initial groundwater levels for pre-project trend analysis. The installation and monitoring of water levels using pressure transducers shall be done in selected wells to provide an assessment of seasonal trends.	Water	SOIL & WATER-5A	Complete			
271	Construct water level maps within the PVMGB within the area encompassed by all monitoring wells in A.1, 2, 3 and 4 above prior to construction. As data is available, the Project owner shall prepare trend plots, perform statistical analyses using the Mann-Kendall test (or other CEC-approved statistical analysis method) for trend to assess pre-project water level trends.	Water	SOIL & WATER-5A	Complete			
272	Collect water levels on a quarterly basis throughout the construction period and at the end of the construction period. Perform statistical trend analysis for water levels using the Mann-Kendall test (or other CEC-approved statistical analysis method). Assess the significance of an apparent trend and estimate the magnitude of that trend.	Water	SOIL & WATER-5B	Ongoing			
273	On a quarterly basis for the first year of operation and semi-annually thereafter for the following four years, collect water level measurements from any wells identified in the groundwater monitoring program to evaluate operational influence from the project. Quarterly operational parameters (i.e., pumping rate) of the water supply wells shall be monitored as access allows for those wells within the monitoring network. Wells outside the network and their influence on pumping within the network shall be evaluated on a quarterly basis to understand well interference from sources of pumping outside the Project area.	Water	SOIL & WATER-5C				
274	On an annual basis, perform statistical trend analysis for water levels data and comparison to predicted water level declines due to project pumping. Based on the results of the statistical trend analyses and comparison to predicted water level declines due to project pumping, the project owner shall determine the area where the project pumping has induced a drawdown in the water supply at a level of five feet or more below the baseline trend.	Water					
275	If water levels have been lowered more than five feet below pre-site operational trends, and monitoring data provided by the project owner show these water level changes are different from background trends or other groundwater pumping and are caused by project pumping, then the project owner shall provide mitigation to the impacted well owner(s). If groundwater monitoring data indicate project pumping has lowered water levels below the top of the well screen, and the well yield is shown to have decreased by 10 percent or more of the pre- project average seasonal yield, compensation shall be provided for the diagnosis and maintenance to treat and remove encrustation from the well screen If project pumping has lowered water levels to significantly impact well yield so that it can no longer meet its intended purpose, causes the well to go dry, or cause casing collapse, payment or reimbursement of an amount equal to the cost of deepening or replacing the well shall be provided to accommodate these effects. Payment or reimbursement shall be at an amount equal to the customary local cost of deepening the existing well or constructing a new well of comparable design and yield	Water	SOIL & WATER EC				
276	The project owner shall notify any owners of the impacted wells within one month of the CPM approval of the compensation analysis for increased energy costs.	Water	SOIL & WATER-5C SOIL & WATER-5C				BlytheMCRMati

Activity Description	Technical Area	Cond. #	Status	Submittal Date	Agency Approval
If mitigation includes monetary compensation, the project owner shall provide documentation to the CPM that compensation payments have been made by March 31 of each year of project operation. Within 30 days after compensation is paid, the project owner shall submit to the CPM a compliance report describing compensation for increased energy costs necessary to comply with the provisions of this Condition	Water	SOIL & WATER-5C	Ongoing		
During the life of the project, the project owner shall provide to the CPM all monitoring reports, complaints, studies and other relevant data within 10 days of being received by the project owner.	Water	SOIL & WATER-5C	Ongoing		
At least 15 days in advance of using onsite wells to supply groundwater for project construction activities, the project owner shall submit to the CPM, a comprehensive report presenting all the data and information required in item A above. The CPM will provide comments to the plan following submittal. CPM approval of the plan is required prior to operation of the site groundwater supply wells. The project owner shall also submit to the CPM all calculations and assumptions made in development of the report data and interpretations	Water	SOIL & WATER-5	Complete		
During project construction, the project owner shall submit to the CPM quarterly reports presenting all the data and information required in item B above. The quarterly reports shall be provided 30 days following the end of the quarter. The project owner shall also submit to the CPM all calculations and	Water	SOIL & WATER-5	Ongoing		
No later than March 31 of each year of construction or 60 days prior to project operation, the project owner shall provide to the CPM for review and approval, documentation showing that any mitigation to private well owners during project construction was satisfied, based on the requirements of	Water	SOIL & WATER-5	Ongoing	3/2/16	
During project operation, the project owner shall submit to the CPM, applicable quarterly, semi-annual and annual reports presenting all the data and information required in item C above. Quarterly reports shall be submitted to the CPM 30 days following the end of the quarter. The fourth quarter report shall serve as the annual report and will be provided on January 31 in the following year.	Water	COIL & MATER F	On and in a		
The project owner shall submit to the CPM all calculations and assumptions made in development of report data and interpretations, calculations, and assumptions used in development of any reports.	Water				
After the first five year operational and monitoring period, the project owner shall submit a five-year monitoring report to the CPM that includes all monitoring data collected and a summary of the findings. The CPM will determine if the water level measurements and water quality sampling frequencies should	Water				
The project owner shall submit to the CPM for review and approval, no later than 30 days after aproval of drawdown analysis, the documentation showing which well owners must be compensated for increased energy costs and that the proposed amount is sufficient compensation to comply with the	Water		Ç Ç		
Compensation provided on an annual basis shall be calculated prospectively for each year by estimating energy costs that will be incurred to provide the additional lift required as a result of the project. With the permission of the impacted well owner, the project owner shall provide energy meters for each well or well field affected by the project. The impacted well owner to receive compensation	Water				
	CPM that compensation payments have been made by March 31 of each year of project operation. Within 30 days after compensation is paid, the project owner shall submit to the CPM a compliance report describing compensation for increased energy costs necessary to comply with the provisions of this Condition. During the life of the project, the project owner shall provide to the CPM all monitoring reports, complaints, studies and other relevant data within 10 days of being received by the project owner. At least 15 days in advance of using onsite wells to supply groundwater for project construction activities, the project owner shall submit to the CPM, a comprehensive report presenting all the data and information required in item A above. The CPM will provide comments to the plan following submittal. CPM approval of the plan is required prior to operation of the site groundwater supply wells. The project owner shall also submit to the CPM all calculations and assumptions made in development of the report data and interpretations. During project construction, the project owner shall submit to the CPM quarterly reports presenting all the data and information required in item B above. The quarterly reports shall be provided 30 days following the end of the quarter. The project owner shall also submit to the CPM all calculations and assumptions made in development of the report data and interpretations. No later than March 31 of each year of construction or 60 days prior to project operation, the project owner shall provide to the CPM for review and approval, documentation showing that any mitigation to private well owners during project construction was satisfied, based on the requirements of the property owner as determined by the CPM. During project operation, the project owner shall submit to the CPM, applicable quarterly, semi-annual and annual reports presenting all the data and information required in item C above. Quarterly reports shall be submitted to the CPM 30 days following the end of the quarter. The	CPM that compensation payments have been made by March 31 of each year of project operation. Within 30 days after compensation is paid, the project owner shall submit to the CPM a compliance report describing compensation for increased energy costs necessary to comply with the provisions of this Condition During the life of the project, the project owner shall provide to the CPM all monitoring reports, complaints, studies and other relevant data within 10 days of being received by the project owner. At least 15 days in advance of using onsite wells to supply groundwater for project construction activities, the project owner shall submit to the CPM, a comprehensive report presenting all the data and information required in item A above. The CPM will provide comments to the plan following submittal. CPM approval of the plan is required prior to operation of the site groundwater supply wells. The project construction, the project owner shall submit to the CPM all calculations and assumptions made in development of the report data and interpretations. No later than March 31 of each year of construction or 60 days prior to project operation, the project owner shall provide to the CPM for review and approval, documentation showing that any mitigation to private well owners during project construction was satisfied, based on the requirements of the propect operation, the project owner shall submit to the CPM. During project operation, the project owner shall submit to the CPM, applicable quarterly, semi-annual and annual reports and will be provided on January 31 in the following year. Water report shall serve as the annual report and will be provided on January 31 in the following year. The project owner shall submit to the CPM all calculations and assumptions made in development of report data and interpretations, calculations, and assumptions made in development of propensation of the project owner shall submit to the CPM for review and approval, and the propensation of the findings. The CPM will determine i	CPM that compensation payments have been made by March 31 of each year of project operation. Within 30 days after compensation is paid, the project owner shall submit to the CPM at compliance report describing compensation is paid, the project owner shall submit to the CPM all monitoring reports. Complaints, studies and other relevant data within 10 days of being received by the project owner. Complaints, studies and other relevant data within 10 days of being received by the project construction activities, the project owner shall submit to the CPM, a comprehensive report presenting all the data and information required in item A above. The CPM will provide comments to the plan following submittal. CPM approval of the plan is required prior to operation of the site groundwater for project construction activities, the project owner shall submit to the CPM all calculations and assumptions made in development of the project owner shall also submit to the CPM quarterly reports presenting all the data and information required in item B above. The quarterly reports shall be provided 30 days following the end of the quarter. The project owner shall also submit to the CPM all calculations and assumptions made in development of the peron data and interpretations. No later than March 31 of each year of construction or 60 days prior to project operation, the project owner shall also submit to the CPM all calculations and assumptions made in development of the protent owners and electromined by the CPM. During project operation, the project owner shall submit to the CPM, applicable quarterly, semi-annual and annual reports presenting all the data and information required in item C above. Quarterly reports shall be submitted to the CPM 30 days following the end of the quarter. The fourth quarter report shall submit to the CPM all calculations and assumptions made in development of revoewed and and monitoring period, the project owner shall submit five-year monitoring report to the CPM that includes all monitoring data co	CPM that compensation payments have been made by March 31 of each year of project operation. Within 30 days after compensation is paid, the project owner shall submit to the CPM at longiting the life of the project, the project owner shall provide to the CPM all monitoring reports. complaints, studies and other relevant data within 10 days of being received by the project owner. At least 15 days in advance of using onsite wells to supply groundwater for project construction activities, the project owner shall submit to the CPM will provide comments to the plan following submittat. CPM approval of the plan is required prior to operation of the site groundwater for project construction, the project owner shall submit to the CPM will provide comments to the plan following submittat. CPM approval of the plan is required prior to operation of the site groundwater supply wells. The project owner shall submit to the CPM at lactulations and assumptions made in development of the record data and intermetations. During project construction, the project owner shall submit to the CPM all calculations and assumptions made in development of the report data and intermetations. No later than March 31 of each year of construction or 60 days prior to project operation, the project owner shall submit to the CPM applicable quarterly, semi-annual and annual reports presenting all the data and information required in item C above. Quarterly reports shall be submitted to the CPM of the project owner shall submit to the CPM applicable quarterly, semi-annual and annual reports presenting all the data and information required in item C above. Quarterly reports shall be submitted to the CPM of the project owner shall submit to the CPM applicable quarterly, semi-annual and annual reports presenting all the data and information required in item C above. Quarterly reports shall be submitted to the CPM of the project owner shall submit to the CPM applicable quarterly, semi-annual and interpretations, and assumptions used in development of	If mitigation includes monetary compensation, the project owner shall provide documentation to the CPM at large compensation payments have been made by March 31 of each year of project operation. Within 30 days after compensation is paid, the project owner shall should to the CPM at compliance report describing compensation for increased energy costs necessary to comply with the provisions of this Condition. During the life of the project, the project owner shall provide to the CPM all monitoring reports, complaints, studies and other relevant data within 10 days of being received by the project owner. At least 15 days in advance of staing onsite wells to supply groundwater for project construction settities, the project owner shall also submit to the CPM, a compenensive report presenting all the data and information required in item A above. The CPM will provide comments to the plan following submittal. CPM approval of the plan is required prior to operation of the site groundwater supply wells. The project owner shall also submit to the CPM all calculations and assumptions made in development of the remort data all borning to the CPM quarterly reports presenting all the data and information, the project owner shall also submit to the CPM all calculations and susumptions made in development of the report data and interpretations. No later than March 31 or each year of construction or 60 days prior to project operation, the project owner shall submit to the CPM all calculations. No later than March 31 or each year of construction was satisfied, based on the requirements of the project owner shall submit to the CPM all calculations and approval, alcountenation showing that any unitgation to private well owners during project construction was satisfied, based on the requirements of the project owners and all submit to the CPM all calculations and assumptions made in development of the project owners and all submit to the CPM all calculations and assumptions made in development of any reports. The project ow

CONFIDENTIAL

	A adding the D = = = 1 = 1 =				Submittal	Agoney
Item #	Activity Description	Technical Area	Cond. #	Status	Date	Agency Approval
287	The project owner shall submit to the CPM all calculations, along with any letters signed by the well owners indicating agreement with the calculations, and the name and phone numbers of those well owners that do not agree with the calculations. Compensation payments shall be made by March 31 of each year of project operation. Within 30 days after compensation is paid, the project owner shall submit to the CPM a compliance report describing compensation for increased energy costs necessary to comply with the provisions of this Condition.	Water	SOIL & WATER-6	Ongoing		
288	The project owner shall comply with the requirements specified in Appendices B, C, and D. These requirements relate to discharges, or potential discharges, of waste that could affect the quality of waters of the state, and were developed in consultation with staff of the State Water Resources Control Board and/or the applicable California Regional Water Quality Control Board (hereafter "Water Boards"). It is the Commission's intent that these requirements be enforceable by both the Commission and the Water Boards. In furtherance of that objective, the Commission hereby delegates the enforcement of these requirements, and associated monitoring, inspection and annual fee collection authority, to the Water Boards. Accordingly, the Commission and the Water Board shall confer with each other and coordinate, as needed, in the enforcement of the requirements. The project owner shall pay the annual waste discharge permit fee associated with this facility to the Water Boards. In addition, the Water Boards may "prescribe" these requirements as waste discharge requirements pursuant to Water Code Section 13263 solely for the purposes of enforcement, monitoring, inspection, and the assessment of annual fees, consistent with Public Resources Code Section 25531, subdivision (c)	Water				
			SOIL & WATER-7	Ongoing		
289	No later than 60 days prior to any wastewater or storm water discharge, the project owner shall provide documentation to the CPM, with copies to the CRBRWQCB, demonstrating compliance with the WDRs established in Appendices B, C, and D. Any changes to the design, construction, or operation of the evaporation basins or storm water system shall be requested in writing to the CPM, with copies to the CRBRWQCB, and approved by the CPM, in consultation with the CRBRWQCB, prior to initiation of any changes. The project owner shall provide to the CPM, with copies to the CRBRWQCB, all monitoring reports required by the WDRs, and fully explain any violations, exceedances, enforcement actions, or corrective actions related to construction or operation of the evaporation basins, or storm water system.	Water	SOIL & WATER-7	Complete		
290	The project owner shall comply with the requirements of the County of Riverside Ordinance Code Title 8, Chapter 8.124 and the California Plumbing Code (California Code of Regulations Title 24, Part 5) regarding sanitary waste disposal facilities such as septic systems and leach fields. The septic system and leach fields shall be designed, operated, and maintained in a manner that ensures no deleterious impact to groundwater or surface water. Compliance shall include an engineering report on the septic system and leach field design, operation, maintenance, and loading impact to groundwater. If it is determined based on the engineering report that groundwater may be impacted, the project owner shall include a groundwater quality monitoring program. This program can utilize monitoring wells (if appropriate) used as part of groundwater monitoring in Condition of Certification SOIL&WATER-7. The engineering report will specify the proposed groundwater monitoring program (if required),	Water				
	constituents of concern, monitoring frequency and other elements as needed as part of any groundwater monitoring program.					

2/10/2016 BlytheMCRMatrix020116.xlsx

Item#	Activity Description	Technical Area	Cond. #	Status	Submittal Date	Agency Approval
291	The project owner shall submit all necessary information and the appropriate fee to the County of Riverside and the CRBRWQCB to ensure that the project has complied with county and state sanitary waste disposal facilities requirements. Written assessments prepared by the County of Riverside and the CRBRWQCB regarding the project's compliance with these requirements must be submitted to the CPM for review and approval 30 days prior to the start of power plant operation.	Water	SOIL & WATER-8	Ongoing		
292	The project is subject to the requirement of Water Code Sections 4999 et. seq. for reporting of groundwater production in excess of 25 acre feet per year.	Water	SOIL & WATER-9	Ongoing		
293	The project owner shall file an annual "Notice of Extraction and Diversion of Water" with the SWRCB in accordance with Water Code Sections 4999 et. seq. The project Owner shall include a copy of the filing in the annual compliance report.	Water	SOIL & WATER-9	ACR		
294	The project owner will prepare both a Provisional Closure Plan and a Final Closure Plan that will meet the requirements of the BLM. One (1) year after initiating commercial operation, the project owner must submit a Provisional Closure Plan and cost estimate for permanent closure to the CPM for review and	Water	SOIL & WATER-10	Ongoing		
295	Three (3) years prior to closing, the owner must submit a Final Closure Plan to the CPM for review and approval. The project owner shall amend these documents as necessary, with approval from the CPM, should the facility closure scenario change in the future.	Water	SOIL & WATER-10	Ongoing		
296	The project owner shall submit a Revised Project Drainage Report with the 30 percent Grading and Drainage Plans to the CPM for their review and comments sixty (60) days before project mobilization. The project owner will address comments provided by the CPM until approval of the report is issued. All comments and concepts presented in the approved Revised Project Drainage Report with the 30 percent Grading and Drainage Plans will be included in the final Grading and Drainage Plans. The Revised Project Drainage Report and 30 percent Grading and Drainage Plans shall be approved by the CPM.	Water	SOIL & WATER-11		3/16/2015	
297	The project owner shall provide a detailed hydraulic analysis utilizing FLO-2D which models pre- and post-development flood conditions for the 10, 25 and 100-year storm events. The methods and results of the analysis shall be fully documented in a Technical Memorandum or in the revised Project Drainage Report. Graphical output must include depth and velocity mapping as well as mapping which graphically shows the changes in both of these parameters between the pre- and post development conditions. Color shading schemes used for the mapping must be consistent between all maps as well as clear and easily differentiated between designated intervals for hydraulic parameters. Intervals to be used in the mapping are as follows: • Flow Depth: at 0.20 ft intervals up to 1 ft, and 0.40 ft intervals thereafter. • Velocity: 0.5 ft/s intervals Digital input and output files associated with the FLO-2D analysis must be included with all submittals. The results of this analysis will be used for design of the 30 percent project grading and drainage plans.	Water	SOIL & WATER-12			
298	The project owner shall submit a detailed FLO-2D analysis to the CPM for review and comments with the 30 percent plan Grading and Drainage Plans and revised Project Drainage Report required in SOIL&WATER-11. The project owner will address comments provided by the CPM until approval of the analysis is issued.	Water	SOIL & WATER-12	Ongoing		

	Activity Description				Submittal	Agency	KING DOCL
Item #	Activity Description	Technical Area	Cond. #	Status	Date	Approval	
	To further assess the impacts from project pumping, the project owner shall estimate the increase in						
	discharge from surface water to groundwater that affects recharge from the Palo Verde Valley						
	Groundwater Basin (USGS) to the Palo Verde Mesa Groundwater Basin (USGS). This estimate may be	Water					
	used for determining the appropriate offset volume in accordance with SOIL&WATER-2. The project		00W 0 WWTED 46				
	owner shall do the following to provide an estimate for review and approval by the CPM:		SOIL & WATER-16	Ongoing			
	The project owner shall conduct a detailed analysis of the contribution of surface water to the PVMGB						
300	from the project's groundwater extraction activities at the end of the 30 year operational period.	Water					
			SOIL & WATER-16	Ongoing			
	The project owner shall present the results of the conceptual model, numerical model, transient						
	runs and sensitivity analysis in a report for review and approval by the CPM. The report shall	Water					
	include all pertinent information regarding the development of the numerical models.			<u>.</u> .			
			SOIL & WATER-16	Ongoing			
	At least 90 days prior to initiation of groundwater pumping for grading activities, the project owner						
	shall submit to the CPM for their review and approval a report detailing the results of the modeling						
	effort. The report shall include the estimated amount of subsurface water flowing from the surface water	Water					
	due to project pumping. This estimate shall be used for determining the appropriate volume of water for						
	mitigation in accordance with SOIL&WATER-2.		SOIL & WATER-16	Complete	Aug-14		
	The project owner shall reduce impacts caused by large storms by ensuring solar panels, drainage						
303	washes that will have solar panels, and perimeter fencing are designed to accommodate the 100-year	vvalei					
	storm event, establishing ongoing maintenance and inspection of storm water controls, and		COIL 9 MATER 10	Ongoing			
	implementing a response plan to clean up damage and address ongoing issues.		SOIL & WATER 19	Ongoing			
	The project owner shall ensure that the solar panels, drainage washes that will have solar panels are						
	designed and installed to accommodate storm water scour that may occur as a result of a 100-year, 24-						
	hour storm event. The analysis of the storm event and resulting pylon stability shall be provided within						
	a Pylon Insertion Depth and Solar Panel Stability Report to be completed by the project owner. This						
304	analysis shall incorporate results from site-specific geotechnical stability testing, as well as hydrologic						
	and hydraulic storm water modeling performed by the project owner. The modeling shall be completed						
	using methodology and assumptions approved by the CPM.						
			SOIL & WATER 19	Ongoing			
	The project owner shall also develop a Storm Water Damage Monitoring and Response Plan to evaluate						
305	potential impacts from storm water, including damage to drainage washes, perimeter fencing, and solar	Water					
303	panel supports that fail due to storm water flow or otherwise break and scatter panel debris or other	vvater					
	potential pollutants on to the ground surface.		SOIL & WATER 19	Ongoing			
	The basis for determination of pylon embedment depths shall employ a step-by- step process as						
	identified in Soil & Water 19						
	A. Determination of peak storm water flow within each sub-watershed from a 100-year event:						
	B. Determination of potential total pylon scour depth						
300	C. The results of the scour depth calculations and pylon stability testing must be used to determine the	Water					
	minimum necessary pylon embedment depth within the active channels. In the inactive portions of the						
	alluvial fans that are not subject to channel erosion and local scour, the minimum pylon embedment						
	depths must be based on the results of the pylon stability testing.						
			SOIL & WATER 19	Ongoing			
	D. The results of the calculated peak storm water flows and channel erosion and pylon scour analysis		33.2 & WATER 13	2606			
	together with the recommended pylon installation depths shall be submitted to the CPM for review	Water					
	and approval sixty (60) days prior to the start of solar panel installation.		SOIL & WATER 19	Ongoing			

and approval sixty (60) days prior to the start of solar panel installation. BlytheMCRMatrix020116.xlsx 2/10/2016

	Activity Description				Submittal	Agency
tem #	Activity Description	Technical Area	Cond. #	Status	Date	Approval
	The Storm Water Damage Monitoring and Response Plan (SWDMRP) shall be submitted to the CPM					
308	for review and approval at least 60 days prior to commercial operation and shall include all items listed	Water				
	in Soil & Water 19		SOIL & WATER 19	Ongoing	3/2/16	
	Inspection, short-term incident response, and long-term design based response may include activities			<u> </u>		
	both inside and outside of the project boundaries. For activities outside of the project boundaries the					
309	owner shall ensure all appropriate environmental review and approval has been completed	Water				
505	before field activities begin.	vvacer				
			SOIL & WATER 19	Ongoing		
	At least sixty (60) days prior to installation of the first pylon, the project owner shall submit to the CPM		SOIL & WATER 19	Oligoling		
310	a copy of the Pylon Insertion Depth and Solar Panel Stability Report for review and approval prior to	Water				
310		vvatei	SOIL & WATER 19	Ongoing	12/2/2015	
	Construction. The project owner shall retain a copy of SWDMRP plan onsite at all times. The project owner shall		JOIL & WATER 19	Oligoliig	12/2/2013	
	prepare an annual summary of the number of solar panels that fail due to damage, cause and extent of					
	the damage, and cleanup and mitigation performed for each damaged solar panels. The annual summary					
	shall also report on the effectiveness of the modified drainage washes against storms, including					
311	information on the damage and repair work or associated erosion control elements. The project owner	Water				
	shall submit proposed changes or revisions to the Storm Water Damage Monitoring and Response Plan to the CPM for review and approval.					
	to the CI WI for review and approvar.		SOIL & WATER 19	Ongoing		
	The project owner shall contribute to a special fund set up by the Energy Commission and/or BLM to					
312	finance the completion of the PTNCL Documentation and Possible NRHP Nomination program	CUL				
312	presented in the Blythe Solar Power Plant (BSPP) Revised Staff Assessment RSA). The amount of the					
	contribution shall be \$35 per acre that the project encloses or otherwise disturbs.		CUL-1	Complete		
	If a project is not certified, or if a project owner does not build the project, or, if for some other reason					
	deemed acceptable by the CPM, a project owner does not participate in funding the PTNCL					
	documentation and possible NRHP nomination program, the other project owner(s) may consult with					
313	the CPM to adjust the scale of the PTNCL documentation and possible NRHP nomination program	CUL				
	research activities to match available funding. A project owner that funds the PTNCL documentation					
	and possible NRHP nomination program, and then withdraws, will be able to reclaim their monetary					
	contribution, to be refunded on a prorated basis.		CUL-1	Ongoing		
	No later than 10 days after receiving notice of the successful transfer of funds for any installment to the	_				
314	Energy Commission's and/or BLM's special PTNCL fund, the project owner shall submit a copy of the	CUL				
	notice to the Energy Commission's Compliance Project Manager (CPM).		CUL-1	Complete		
	The project owner shall contribute to a special fund set up by the Energy Commission and/or BLM to					
315	finance the completion of the Documentation and Possible NRHP Nomination program presented in the					
	BSPP RSA. The amount of the contribution shall be \$25 per acre that the project encloses or otherwise		CUL-2	Complete		
	disturbs.		COL-2	Complete		
	If a project is not certified, or if a project owner does not build the project, or, if for some other reason					
	deemed acceptable by the CPM, a project owner does not participate in funding the DTCCL					
	documentation and possible NRHP nomination program, the other project owner(s) may consult with					
316	the CPM to adjust the scale of the DTCCL documentation and possible NRHP nomination program	CUL				
	research activities to match available funding. A project owner that funds the DTCCL documentation					
	and possible NRHP nomination program, and then withdraws, will be able to reclaim their monetary					
	contribution, to be refunded on a prorated basis.					
			CUL-2	Ongoing		
]	No later than 10 days after receiving notice of the successful transfer of funds for any installment to the					
			The second secon			
317	Energy Commission's and/or BLM's special DTCCL fund, the project owner shall submit a copy of the notice to the CPM.		CUL-2	Complete		

Item #	Activity Description	Technical Area	Cond. #	Status	Submittal Date	Agency Approval
	Prior to the start of ground disturbance (includes "preconstruction site mobilization", "ground disturbance," and "construction grading, boring, and trenching," as defined in the General Conditions for this project), the project owner shall obtain the services of a Cultural Resources Specialist (CRS), one or more alternate CRSs, if alternates are needed, and the two technical specialists identified below in this Condition.	CUL	CUL-3	Complete		
319	The CRS shall manage all cultural resources mitigation, monitoring, curation, and reporting activities in accordance with the Conditions of Certification (Conditions). The CRS may obtain the services of field crew members and cultural resources monitors (CRMs), if needed, to assist in mitigation, monitoring, and curation activities. No ground disturbance shall occur prior to CPM approval of the CRS and alternates, unless such activities are specifically approved by the CPM. Approval of a CRS may be denied or revoked for reasons including but not limited to noncompliance on this or other Energy Commission projects.	CUL	CUL-3	Ongoing		
320	The resumes for the CRS and alternate(s) shall include information demonstrating to the satisfaction of the CPM that their training and backgrounds conform to the U.S. Secretary of Interior's Professional Qualifications Standards, as published in Title 36, Code of Federal Regulations, part 61.	CUL	CUL-3	Ongoing		
	The project owner shall ensure that the CRS obtains the services of a qualified project prehistoric			Ongoing		
321	archaeologist (PPA) to conduct the research specified in CUL-6 and CUL-7.	CUL	CUL-3	Complete		
322	The project owner shall ensure that the CRS obtains the services of a qualified project historical archaeologist (PHA) to conduct the research specified in CUL-8 through CUL-11.	CUL	CUL-3	Complete		
323	The resumes of the CRS, alternate CRS, the PPA, and the PHA shall include the names and telephone numbers of contacts familiar with the work of these persons on projects referenced in the resumes and demonstrate to the satisfaction of the CPM that these persons have the appropriate training and experience to undertake the required research. The project owner may name and hire the CRS, alternate CRS, the PPA, and the PHA prior to certification.	CUL	CUL-3	Ongoing		
324	The project owner shall ensure that the CRS obtains the services of a specialist backhoe operator to conduct the activities specified in CUL-6, if needed. This backhoe operator shall have a resume that demonstrates previous experience using a backhoe in coordination with an archaeologist. In addition, the operator shall use a machine with a "stripping bucket" that is sensitive enough to remove even and consistent layers of sediment 5 centimeters thick.	CUL	CUL-3	Ongoing		
325	CRMs and field crew members shall have the following qualifications: 1. A B.S. or B.A. degree in anthropology, archaeology, historical archaeology, or a related field, and one year experience monitoring in California; or 2. An A.S. or A.A. degree in anthropology, archaeology, historical archaeology, or a related field, and four years experience monitoring in California; or 3. Enrollment in upper division classes pursuing a degree in the fields of anthropology, archaeology, historical archaeology, or a related field, and two years of monitoring experience in California.	CUL	CUL-3	Ongoing		
	Preferably at least 120 days, but in any event no less than 75 days prior to the start of ground disturbance, the project owner shall submit the resumes for the CRS, the alternate CRS(s) if desired, the PPA, and the PHA to the CPM for review and approval.	CUL	CUL-3	Complete		

Item #	Activity Description	Technical Area	Cond. #	Status	Submittal Date	Agency Approval
327	At least 65 days prior to the start of data recovery on known archaeological sites, the project owner shall confirm in writing to the CPM that the approved CRS, the PPA, and the PHA will be available for onsite work and are prepared to implement the cultural resources Conditions CUL-6 through CUL-11 .	CUL	CUL-3	Complete		
328	At least 10 days prior to a termination or release of the CRS, or within 10 days after the resignation of a CRS, the project owner shall submit the resume of the proposed new CRS to the CPM for review and approval. At the same time, the project owner shall also provide to the proposed new CRS the AFC and all cultural resources documents, field notes, photographs, and other cultural resources materials generated by the project. If no alternate CRS is available to assume the duties of the CRS, a monitor may serve in place of a CRS so that ground disturbance may continue up to a maximum of three days without a CRS. If cultural resources are discovered then ground disturbance will remain halted until there is a CRS or alternate CRS to make a recommendation regarding significance.	CUL	CUL-3	Ongoing		
329	At least 20 days prior to data recovery on known archaeological sites, the CRS shall provide a letter naming anticipated field crew members for the project and attesting that the identified field crew members meet the minimum qualifications required by this Condition.	CUL	CUL-3	Complete		
330	At least 20 days prior to ground disturbance, the CRS shall provide a letter naming anticipated CRMs for the project and attesting that the identified CRMs meet the minimum qualifications for cultural resources monitoring required by this Condition.	CUL	CUL-3	Complete		
331	At least five days prior to additional CRMs beginning on-site duties during the project, the CRS shall provide letters to the CPM identifying the new CRMs and attesting to their qualifications.	CUL	CUL-3	Ongoing		
332	(Preferably at least 115 days, but in any event no less than 60 days) prior to the start of ground disturbance, the project owner shall provide the CRS, the PPA, and the PHA with copies of the AFC, data responses, confidential cultural resources documents, the Revised Staff Assessment (RSA), and the RSA Supplement/Errata, if any, and the 2013 Project Amendment SA for the project. The project owner shall also provide the CRS, the PPA, the PHA, and the CPM with maps and drawings showing the footprints of the power plant, all linear facility routes, all access roads, and all lay down areas. Maps shall include the appropriate USGS quadrangles and maps at an appropriate scale (e.g., 1:2400 or 1" = 200") for plotting cultural features or materials. No ground disturbance shall occur prior to CPM approval of maps and drawings, unless such activities are specifically approved by the CPM. Release of cultural resources information will be pending BLM approval.	CUL	CUL-4	Ongoing		
333	If construction of the project would proceed in phases, maps and drawings not previously provided shall be provided to the CRS, the PPA, the PHA, and the CPM prior to the start of each phase (at least 15 days). Written notice identifying the proposed schedule of each project phase shall be provided to the CRS and CPM.	CUL	CUL-4	Ongoing		
334	Weekly, until ground disturbance is completed, the project construction manager shall provide to the CRS and CPM a schedule of project activities for the following week, including the identification of area(s) where ground disturbance will occur during that week. This can be accomplished via email, letter or fax. The project owner shall notify the CRS and the CPM of any changes to the scheduling of the construction phases.	CUL	CUL-4	Ongoing		
335	At least 15 days prior to the start of ground disturbance, if there are changes to any project-related footprint, the project owner shall provide revised maps and drawings for the changes to the CRS, PPA, PHA, and CPM.	CUL	CUL-4	Ongoing		
336	Within five days of changing the scheduling of phases of a phased project, the project owner shall provide written notice of the changes to the CRS and CPM.	CUL	CUL-4	Ongoing		

Item #	Activity Description	Technical Area	Cond. #	Status	Submittal Date	Agency Approval
337	(Preferably at least 90 days, but in any event no less than 60 days)Prior to the start of ground disturbance, the project owner shall submit to the CPM for review and approval draft and final versions of a Cultural Resources Monitoring and Mitigation Plan (CRMMP), as prepared by or under the direction of the CRS, with the contributions of the PPA, and the PHA. The CPM shall provide each draft of the CRMMP to affiliated Native American tribal entities18 for review and comment. Implementation of the CRMMP shall be the responsibility of the CRS and the project owner. Copies of the CRMMP shall reside with the CRS, alternate CRS, the PPA, and the PHA, each CRM, and the project owner's on-site construction manager. No ground disturbance shall occur prior to CPM approval of the CRMMP, unless such activities are specifically approved by the CPM. Prior to certification, the project owner may have the CRS, alternate CRS, the PPA, and the PHA complete and submit to CEC for review the CRMMP except for the portions to be contributed by the PTNCL and the DTCCL At least 20 days prior to the start of ground disturbance, in a letter to the CPM, the project owner shall agree to pay curation fees for any materials generated or collected as a result of the archaeological	CUL	CUL-5	Complete		
330	investigations (survey, testing, data recovery).	COL	CUL-5	Complete		
339	At least 30 days prior to the initiation of ground disturbance, the project owner shall provide to the CPM a copy of a letter from a curation facility that meets the standards stated in the California State Historical Resources Commission's Guidelines for the Curation of Archaeological Collections, stating the facility's willingness and ability to receive the materials generated by BSPP cultural resources activities and requiring curation. Any agreements concerning curation will be retained and available for audit for the life of the project. Prior to the start of ground disturbance, the project owner shall ensure that the CRMMP includes a PQAD evaluation and data recovery plan, to identify buried additional potential contributors to the		CUL-5	Complete		
340	district by geophysical or mechanical survey, to investigate and establish the relationships among all potential contributors by formulating research questions answerable with data from the contributors, conduct data recovery from a sample of the contributors, and write a report of investigations and possibly CRHR and NRHP nominations as well. The potential contributors include quarry site CA-RIV-3419 and thermal cobble feature SMB-P-434. This site list may be revised only with the agreement of the CRS and the CPM. The CRMMP shall also include a detailed data recovery plan for an isolated potential thermal cobble feature (not included in the PQAD) at multi-component site SMB-M-418.	CUL	CUL-6	Complete		
1 341	The project owner shall ensure that the CRS and the PPA assess the NRHP and CRHR eligibility of the PQAD district. Additionally, if the PQAD is found to be ineligible for both registers, the thermal cobble features' eligibility as a separate archaeological district consisting of a thermal cobble feature cluster must also be considered.	CUL	CUL-6	Ongoing		
	The evaluation and data recovery plan shall also specify in detail the location recordation equipment and methods to be used and describe any anticipated post-processing of the data. The project owner shall then ensure that the CRS, the PPA, the specialist backhoe operator, and archaeological team members implement the plan, with the permission of the BLM. The PQAD evaluation and data recovery plan shall provide, at a minimum, the details described in CUL-6	CUL	CUL-6	Ongoing		
343	The CRS, PPA, and CPM shall derive and agree upon, in consultation, the precise location of an arbitrary provisional PQAD boundary on the surface of the plant site and in the vicinity of the linear facilities corridor.	CUL	CUL-6	Complete		

Item #	Activity Description	Technical Area	Cond. #	Status	Submittal Date	Agency Approval
344	At least 15 days prior to the start of BSPP construction-related ground disturbance in the linear facilities corridor impacting site CA-RIV-3419, the project owner shall notify the CPM that the field recordation of the impacted southwestern portion of the site has ensued.	CUL	CUL-6	Complete		
345	At least 90 days prior to the onset of BSPP construction-related ground disturbance in Unit 1 east of Historic Road SMB-H-601, the project owner shall ensure that the PPA completes the geophysical test and that the CRS and PPA consult with the CPM, via telephone, to arrive at an agreement on the reliability of the use of magnetometry to locate buried PQAD thermal cobble features and how to proceed with the subsurface survey. The approved survey shall be conducted. The project owner shall also submit, for the review and approval of the CPM, the precise geographic coordinates of the provisional boundary of the PQAD and a stratified random sample for a broader magnetometry survey of 10 percent of the PQAD within the project boundaries (maximum two acres) or a stratified random sample for a mechanical subsurface survey of 2.5 percent of the PQAD located inside the project's boundaries.	CUL	CUL-6	Complete		
346	1. At least 60 days prior to the onset of BSPP construction-related ground disturbance in Unit 3 east of Historic Road SMB-H-601, the project owner shall ensure that the PPA completes the preliminary report on the formal inventory of the PQAD prepared by or under the direction of the CRS. The project owner shall ensure that the preliminary report is a concise document that provides descriptions of the schedule and methods of the inventory field effort, a preliminary tally of the numbers and, where feasible, the types of archaeological deposits that were found, a discussion of the potential range of error in that tally, and a map of the locations of the found archaeological deposits that has topographic contours and the project site landform designations as overlays. The results of the formal inventory, as set out in the preliminary report, shall be the basis for the refinement of the provisional district boundary.	CUL	CUL-6	Ongoing		
347	2. At least 30 days prior to the start of BSPP construction-related ground disturbance in Unit 3 east of Historic Road SMB-H-601, the project owner shall notify the CPM that the CRS has initiated the data recovery phases of the data recovery program.	CUL	CUL-6	Ongoing		
348	3. At least 30 days prior to the start of ground disturbance within 30 meters of the site boundaries of the three isolated thermal cobble features, the project owner shall notify the CPM that the CRS has initiated data recovery on the three isolated thermal cobble features.		CUL-6	Complete		
349	4. No longer than 90 days after the end of all construction-related ground disturbance, the project owner shall ensure that the CRS completes the preparation of the National Register of Historic Places and the California Register of Historical Resources nominations for the PQAD and submits the nominations to the State Historic Resources Commission for formal consideration.	CUL	CUL-6	Ongoing	7/30/16	
350	5. No longer than 90 days after the end of all construction-related ground disturbance, the project owner shall ensure that the CRS completes the professional paper and provides the CPM with three copies of the final product of that effort, and prepares, and submits for the approval of the CPM, a public outreach product. Upon the CPM's approval of the latter product, the project owner shall ensure, as appropriate, the product's installation, implementation, or display.		CUL-6	Ongoing	7/30/16	

Item #	Activity Description	Technical Area	Cond. #	Status	Submittal Date	Agency Approval
351	6. No longer than 90 days after the end of all construction-related ground disturbance, the project owner shall ensure that the CRS completes the requisite material analyses and prepares and submits, for the approval of the CPM, the final cultural resources report for the Blythe cultural resources data recovery and monitoring activities. The final report shall provide descriptions of the schedule and methods of the data recovery effort, technical descriptions of excavated archaeological features and buried land surfaces that present the highest resolution of technical data that can be derived from the data recovery field notes, plan and, as appropriate, profile drawings and photographs of excavated archaeological features and buried land surfaces, and technical descriptions and appropriate graphics of the stratigraphic contexts of excavated archaeological features and buried land surfaces.	CUL	CUL-6	Ongoing	7/30/16	
352	The project owner shall ensure the CRMMP includes a data recovery plan for the resource type "small prehistoric sites," consisting of sites SMB-M-214, SMB-H-234, SMB-H-CT-001 and SMB-H-WG-102. This site list may be revised only with the agreement of the CRS and the CPM. The data recovery plan shall include use of the CARIDAP protocol on qualifying sites, how to proceed if features or other buried deposits are encountered, and the materials analyses and laboratory artifact analyses that will be used. The plan shall also specify in detail the location, recordation equipment and methods used and describe any post-processing of the data. Prior to the start of ground disturbance within 30 meters of the sites boundaries of each of these sites, the project owner shall then ensure that the CRS, the PPA, and/or archaeological team members implement the plan, if allowed by the BLM, which, for sites where CARIDAP does not apply, shall include, but is not limited to the following tasks listed in CUL-7	CUL	CUL-7	Complete	7730710	
353	Present the results of the CUL-7 data recovery in a letter report by the PPA or CRS, which shall serve as a preliminary report. Letter reports may address one site, or multiple sites depending on the needs of the CRS. The letter report shall be a concise document the provides description of the schedule and methods used in the field effort, a preliminary tally of the numbers and types of features and deposits that were found, a discussion of the potential range of error for that tally, a map showing the location of excavation units including topographic contours and the site landforms, and a discussion of the CRHR eligibility of each site and the justification for that determination;	CUL				
354	Update the existing Department of Parks and Recreation (DPR) 523 site form for these sites, including new data on seasonal drainages, site boundaries, location of each individual artifact, the boundaries around individual artifact concentrations, the landform, and the eligibility determination; and	CUL	CUL-7	Complete		
355	Present the final results of data recovery at these prehistoric sites in the CRR, as described in CUL-18.	CUL	CUL-7	Ongoing		
356	At least 15 days prior to ground disturbance, the project owner shall notify the CPM that data recovery for small sites has ensued.	CUL	CUL-7	Complete		
357	After the completion of the excavation of the first 1-meter-by-1-meter excavation unit at each of the subject sites, the CRS shall notify the CPM regarding the presence or absence of subsurface deposits and shall make a recommendation on the site's CRHR eligibility	CUL	CUL-7	Complete		

CONFIDENTIAL

Item #	Activity Description	Technical Area	Cond. #	Status	Submittal Date	Agency Approval
358	Within one week of the completion of data recovery at a site, the project owner shall submit a letter report written by the PPA or CRS for review and approval of the CPM. When the CPM approves the letter report, ground disturbance may begin at this site location.	CUL	CUL-7	Complete		
359	The project owner shall ensure the CRMMP includes a data recovery plan for the resource type "historic-period archaeological sites with features," consisting of sites SMB-H-143, SMB-H-411, SMB-H-416, and SMB-H-419. This site list may be revised only with the agreement of the CRS and the CPM. The data recovery plan shall include how to proceed if features or other buried deposits are encountered and the materials analyses and laboratory artifact analyses that will be used. The plan shall also specify in detail the location, recordation equipment and methods to be used and describe any anticipated post processing of the data. Prior to the start of ground disturbance within 30 meters of the sites boundaries of each of these sites, the project owner shall then ensure that the CRS, the PPA, and/or archaeological team members implement the plan, if allowed by the BLM, which shall include, but is not limited to the following tasks outlined in CUL-8	CUL	CIII. O			
360	The project owner shall ensure that the details of what is found at each site shall be presented in a letter report from the CRS or PHA, which shall serve as a preliminary report, that details what was found at each site, as follows:		CUL-8	Ongoing		
361	The project owner shall ensure that the data collected from the field work shall be provided to the DTCCL Historical Archaeologist to assist in the determination of which, if any, of the 12 historic-period sites are contributing elements to the DTCCL.	CUL	CUL-8	Ongoing Ongoing		
362	The project owner shall ensure that the PHA analyzes all recovered data and writes or supervises the writing of a comprehensive final report. This report shall be included in the CRR (CUL-18 Relevant portions of the information gathered shall be included in the possible NRHP nomination for the DTCCL (funded by CUL-2).	CUI	CUL-8	Ongoing		
363	At least 15 days prior to ground disturbance, the project owner shall notify the CPM that mapping and in-field artifact analysis has ensued on historic-period sites with features.	CUL	CUL-8	Complete		
204	Within one week of completing data recovery at a site, the project owner shall submit to the CPM for review and approval a letter report written by the CRS, evidencing that the field portion of data recovery at each site has been completed. When the CPM approves the letter report, ground disturbance may begin at the site location(s) that are the subject of the letter report.	CUL	CUL-8	Complete		

CONFIDENTIAL

Item#	Activity Description	Technical Area	Cond. #	Status	Submittal Date	Agency Approval
365	The project owner shall ensure the CRMMP includes a data recovery plan for the resource type "historic-period archaeological sites with structures," consisting of site SMB-H-404. This site list may be revised only with the agreement of the CRS and the CPM. The data recovery plan shall include how to proceed if features or other buried deposits are encountered and the materials analyses and laboratory artifact analyses that will be used. The plan shall also specify in detail the location, recordation equipment and methods to be used and describe any anticipated post-processing of the data. Prior to the start of ground disturbance within 30 meters of the sites boundaries of each of these sites, the project owner shall then ensure that the CRS, the PPA, and/or archaeological team members implement the plan, if allowed by the BLM, which shall include, but is not limited to the following tasks outlined in CUL-9	CUL	CUL-9	Complete		
366	9. The project owner shall ensure that the details of what is found at each site shall be presented in a letter report from the CRS or PHA ,which shall serve as a preliminary report, that details what was found at each site, as follows:	CUL	CUL-9	Complete		
367	The project owner shall ensure that the data collected from the field work shall be provided to the DTCCL Historical Archaeologist to assist in the determination of which, if any, of the three historic-period sites are contributing elements to the DTCCL.	CUL	CUL-9	Complete		
368	The project owner shall ensure that the PHA analyzes all recovered data and writes or supervises the writing of a comprehensive final report. This report shall be included in the CRR (CUL-18). Relevant portions of the information gathered shall be included in the possible NRHP nomination for the DTCCL (funded by CUL-2).	CUL	CUL-9	Ongoing		
369	At least 15 days prior to ground disturbance, the project owner shall notify the CPM that mapping and in-field artifact analysis has ensued on historic-period sites with structures.	CUL	CUL-9	Complete		
370	Within one week of completing data recovery at a site, the project owner shall submit to the CPM for review and approval a letter report written by the CRS, evidencing that the field portion of data recovery at each site has been completed. When the CPM approves the letter report, ground disturbance may begin at the site location(s) that are the subject of the letter report.	CUL	CUL-9	Complete		
371	The project owner shall ensure the CRMMP includes a data recovery plan for the resource type "historic-period dump sites," consisting of sites SMB-H-171, SMB-H-178, SMB-H- 403, and SMB-H-427 on the proposed plant site and SMB-H-522/525 along the linear facilities corridor if impacts to the latter cannot be avoided by spanning. This site list may be revised only with the agreement of the CRS and the CPM. The data recovery plan shall include how to proceed if features or other buried deposits are encountered, and the materials analyses and laboratory artifact analyses that will be used. The plan shall also specify in detail the location recordation equipment and methods to be used and describe any anticipated post-processing of the data. Prior to the start of ground disturbance within 30 meters of the sites boundaries of each of these sites, the project owner shall then ensure that the CRS, the PPA, and/or archaeological team members implement the plan, if allowed by the BLM, which shall include, but is not limited to the following tasks listed in CUL-10	CUL	CUL-10	Ongoing		

Activity Description	Technical Area	Cond. #	Status	Submittal	Agency Approval
7. The project owner shall ensure that the details of what is found at each site shall be presented in a letter report from the CRS or PHA, which shall serve as a preliminary report, that details what was found at each site, as follows: b. The letter report shall be a concise document the provides a description of the schedule and methods used in the field effort, a preliminary tally of the numbers and types of features and deposits that were found, and a map showing the location of collection and/or excavation units, including topographic contours and the site landforms. c. The letter report for each site shall present preliminary conclusions regarding the period(s) of use of	CUL			Dute	Арргочи
the dump and suggest who the possible users were in each represented period.		CUL-10	Ongoing		
The project owner shall ensure that the data collected from the field work shall be provided to the DTCCL Historical Archaeologist to assist in the determination of which, if any, of the five historic-period dump sites are contributing elements to the DTCCL.	CUL	CIII 40	0		
The project owner shall ensure that the PHA analyzes all recovered data and writes or supervises the writing of a comprehensive final report. This report shall be included in the CRR (CUL-18). Relevant portions of the information gathered shall be included in the possible NRHP nomination for the DTCCL (funded by CUL-2)	CUL	CUL-10			
	CUL	CUL-10			
review and approval a letter report written by the CRS, evidencing that the field portion of data	CUI	CUL-10	Complete		
		CUL-11	Ongoing		
	1. The project owner shall ensure that the details of what is found at each site shall be presented in a letter report from the CRS or PHA, which shall serve as a preliminary report, that details what was found at each site, as follows: b. The letter report shall be a concise document the provides a description of the schedule and methods used in the field effort, a preliminary tally of the numbers and types of features and deposits that were found, and a map showing the location of collection and/or excavation units, including topographic contours and the site landforms. c. The letter report for each site shall present preliminary conclusions regarding the period(s) of use of the dump and suggest who the possible users were in each represented period. The project owner shall ensure that the data collected from the field work shall be provided to the DTCCL. Historical Archaeologist to assist in the determination of which, if any, of the five historic-period dump sites are contributing elements to the DTCCL. The project owner shall ensure that the PHA analyzes all recovered data and writes or supervises the writing of a comprehensive final report. This report shall be included in the CRR (CUL-18). Relevant portions of the information gathered shall be included in the possible NRHP nomination for the DTCCL (funded by CUL-2). At least 15 days prior to ground disturbance, the project owner shall notify the CPM that mapping and in-field artifact analysis has ensued on historic-period dump sites. Within one week of completing data recovery at a site, the project owner shall submit to the CPM for review and approval a letter report written by the CRS, evidencing that the field portion of data recovery at each site has been completed. When the CPM approves the letter report. The project owner shall ensure the CRMMP includes a data recovery plan for the resource type "historic period refuse sites," consisting of sites SMB-H-164, SMB-H-266, SMB-H-287, SMB-H-288, and SMB-H-423. The focus of the recordation upgrade i	The project owner shall ensure that the details of what is found at each site shall be presented in a letter report from the CRS or PHA, which shall serve as a preliminary report, that details what was found at each site, as follows: b. The letter report shall be a concise document the provides a description of the schedule and methods used in the field effort, a preliminary tally of the numbers and types of features and deposits that were found, and a map showing the location of collection and/or excavation units, including topographic contours and the site landforms. c. The letter report for each site shall present preliminary conclusions regarding the period(s) of use of the dump and suggest who the possible users were in each represented period. The project owner shall ensure that the data collected from the field work shall be provided to the DTCCL Historical Archaeologist to assist in the determination of which, if any, of the five historic-period dump sites are contributing elements to the DTCCL. The project owner shall ensure that the PHA analyzes all recovered data and writes or supervises the writing of a comprehensive final report. This report shall be included in the CRR (CUL-18). Relevant portions of the information gathered shall be included in the possible NRHP nomination for the DTCCL (funded by CUL-2). At least 15 days prior to ground disturbance, the project owner shall notify the CPM that mapping and in-field artifact analysis has ensued on historic-period dump sites. Within one week of completing data recovery at a site, the project owner shall submit to the CPM for review and approval a letter report written by the CRS, evidencing that the field portion of data recovery are aceh site has been completed. When the CPM approves the letter report, ground disturbance may begin at the site location(s) that are the subject of the letter report. The project owner shall ensure the CRMMP includes a data recovery plan for the resource type "historic period refuse sites," consisting of sites SMB	7. The project owner shall ensure that the details of what is found at each site shall be presented in a letter report from the CRS or PHA, which shall serve as a preliminary report, that details what was found at each site, as follows: b. The letter report shall be a concise document the provides a description of the schedule and methods used in the field effort, a preliminary tally of the numbers and types of features and deposits that were found, and a map showing the location of collection and/or excavation units, including topographic contours and the site landforms. c. The letter report for each site shall present preliminary conclusions regarding the period(s) of use of the dump and suggest who the possible users were in each represented period. CUL-10 The project owner shall ensure that the data collected from the field work shall be provided to the DTCCL. Historical Archaeologist to assist in the determination of which, if any, of the five historic-period dump sites are contributing elements to the DTCCL. The project owner shall ensure that the PHA analyzes all recovered data and writes or supervises the writing of a comprehensive final report. This report shall be included in the CRR (CUL-18). Relevant portions of the information gathered shall be included in the possible NRHP nomination for the DTCCL (funded by CUL-2). At least 15 days prior to ground disturbance, the project owner shall notify the CPM that mapping and in-field artifact analysis has ensued on historic-period dumps sites. CUL Within one week of completing data recovery at a site, the project owner shall submit to the CPM for review and approval a letter report written by the CRS, evidencing that the field portion of data recovery at each site has been completed. When the CPM approves the letter report, ground disturbance may been at the site locations that are the subject of the letter report. CUL-10 CUL-10 The project owner shall custom the CRMA pin fundeds a data recovery plan for the resource type "historic period refuse	7. The project owner shall ensure that the details of what is found at each site shall be presented in a letter report from the CRS or PHA, which shall serve as a preliminary report, that details what was found at each site, as follows: b. The letter report shall be a concise document the provides a description of the schedule and methods used in the field effort, a preliminary tally of the numbers and types of features and deposits that were found, and a map showing the location of collection and/or excavation units, including topographic contours and the site landforms. c. The letter report for each site shall present preliminary conclusions regarding the period(s) of use of the dump and suggest who the possible users were in each represented period. CUL-10 Ongoing The project owner shall ensure that the data collected from the field work shall be provided to the DTCCL. Historical Archaeologist to assist in the determination of which, if any, of the five historic-period dump sites are contributing elements to the DTCCL. The project owner shall ensure that the PHA analyzes all recovered data and writes or supervises the writing of a comprehensive final report. This report shall be included in the CRR (CUL-18). Relevant portions of the information gathered shall be included in the possible NRHP nomination for the DTCCL (funded by CUL-2). At least 15 days prior to ground disturbance, the project owner shall notify the CPM that mapping and in-field artifact analysis has ensued on historic-period dump sites. CUL-10 Complete CUL-10 Complete	The project owner shall ensure that the details of what is found at each site shall be presented in a letter report from the CRS or PHA, which shall serve as a preliminary report, that details what was found at each site, as follows: On The letter report shall be a concise document the provides a description of the schedule and methods used in the field effort, a preliminary tally of the numbers and types of features and deposits that were found, and a map showing the location of collection and/or excavation units, including topographic concrours and the site landforms. c. The letter report for each site shall present preliminary conclusions regarding the period(s) of use of the dump and suggest who the possible users were in each represented period. CUL-10 Ongoing The project owner shall ensure that the data collected from the field work shall be provided to the DTCCL. Historial Archaeological scassist in the determination of which, if any, of the five historic-period dump sites are contributing elements to the DTCCL. The project owner shall ensure that the PHA analyzes all recovered data and swrites or supervises the writing of a comprehensive final report. This report shall be included in the CRR (CUL-18), Relevant portions of the information gathered shall be included in the possible NRIP nomination for the DTCCL, timeded by CUL-2). At least 15 days prior to ground disturbance, the project owner shall submit to the CPM for exist and approval a client period report written by the CRS, evidencing lata the field portion of data recovery at each site has been completed. When the CPM approves the letter report. Within one week of completing data recovery at a site, the project owner shall submit to the CPM for eview and approval a client period refuse sites," consisting of sites SMB-11-64, SMB-11-66, SMB-11-253, SMB-11-284, and SMB-11-243. The focus of the recordation upgrade is to determine if these sites can be authorited to the CRS and the CPM. The data recovery plan for the resource type "historic per

Item#	Activity Description	Technical Area	Cond. #	Status	Submittal Date	Agency Approval
	6. The project owner shall ensure that the details of what is found at each site shall be presented in a letter report from the CRS or PHA, which shall serve as a preliminary report, that details what was found at each site, as follows:					
	a. Letter reports may address one site, or multiple sites depending on the needs of the CRS; and					
	b. The letter report shall be a concise document the provides a description of the schedule and methods used in the field effort, a preliminary tally of the numbers and types of features and deposits that were found, a discussion of the potential range of error for that tally, and a map showing the location of collection and/or excavation units, including topographic contours and the site landforms.	CUL				
	c. The letter report shall make a recommendation on whether each site is a contributor to the DTTCL.		CIII 11	Ongoing		
	The project owner shall ensure that the data collected from the fieldwork shall be provided to the		CUL-11	Ongoing		
379	DTCCL Historical Archaeologist to assist in the determination of which, if any, of the six historic-period sites are contributing elements to the DTCCL.	CUL	CUL-11	Ongoing		
380	The project owner shall ensure that the PHA analyzes all recovered data and writes or supervises the writing of a comprehensive final report. This report shall be included in the CRR (CUL-18). Relevant portions of the information gathered shall be included in the possible NRHP nomination for the		CIII 44	0		
	DTCCL (funded by CUL-2).		CUL-11	Ongoing		
1 381	At least 15 days prior to ground disturbance, the project owner shall notify the CPM that mapping and upgraded in-field artifact analysis has ensued on six historic-period refuse scatter sites.	CUL	CUL-11	Complete		
302	Within one week of completing data recovery at a site, the project owner shall submit to the CPM for review and approval a letter report written by the CRS, evidencing that the field portion of data recovery at each site has been completed. When the CPM approves the letter report, ground	CUL	CIII 44	Onnaine		
	disturbance may begin at the site location(s) that are the subject of the letter report		CUL-11	Ongoing		
383	The project owner shall ensure that a qualified architectural historian (must meet the U.S. Secretary of the Interior's Professional Qualifications Standards for historian, as published in Title 36, Code of Federal Regulations, part 61) conducts research and writes a report on the age and use of two historic period, unimproved roads (SMB-H-600, SMB-H-601), with particular attention paid to their role during the use of the area by the U.S. Army in World War II training maneuvers (DTC/C-AMA). The project owner shall provide the historian's report to the DTCCL PI Historian for use in the possible DTCCL NRHP nomination. The project owner may undertake this task prior to Energy Commission certification of the project.	CUL				
			CUL-12	Complete		
384	At least 15 days prior to ground disturbance, the project owner shall submit to the PM the historian's report documenting the age and historical use of the two roads.	CUL	CUL-12	Complete		
385	Within 15 days after the CPM approves the report, the project owner shall forward it to the DTCCL PI-Historian.	CUL	CUL-12	Complete		

Item #	Activity Description	Technical Area	Cond. #	Status	Submittal Date	Agency Approval
386	The project owner shall ensure that a qualified architectural historian (must meet the U.S. Secretary of the Interior's Professional Qualifications Standards for historian, as published in Title 36, Code of Federal Regulations, part 61) conducts research to establish the current existence and locations of the water supply pipelines that connect the Blythe Army Air Base Reservoir pipelines to the former Blythe Army Air Base. The project owner shall ensure that the construction of the project's underground facilities that cross these old pipelines avoids impacting them. The project owner shall provide the historian's report to the DTCCL PI Historian for use in the possible DTCCL NRHP nomination. The project owner may undertake this task prior to Energy Commission certification of the project	CUL	CUL-13	Complete		
387	At least 15 days prior to excavating any trenches crossing the old Blythe Army Air Base Reservoir water pipelines, the project owner shall submit to the CPM the historian's report verifying the current presence or absence of the pipelines and, if they are present, a plan indicating how they will be avoided.		CUL-13	Complete		
388	Within 15 days after the CPM approves the report, the project owner shall forward it to the DTCCL PI-Historian.	CUL	CUL-13	Complete		
	The project owner shall ensure that a qualified architectural historian (must meet the U.S. Secretary of the Interior's Professional Qualifications Standards for historian, as published in Title 36, Code of Federal Regulations, part 61) conducts research to evaluate the CRHR eligibility of the radio communications facility, considering all pertinent register criteria, as well as integrity. If the facility is recommended as CRHR-eligible, the project owner shall propose ways to avoid or mitigate, to a less than significant level, the project's impacts to the facility's integrity of setting and integrity of feeling. The project owner may undertake this task prior to Energy Commission certification of the project.	CUL	CUL-14	Complete		
390	At least 45 days prior to construction, the project owner shall submit to the CPM the historian's recommendation, with supporting evidence, on the eligibility of the radio communications facility and, if it is eligible, a plan indicating how the project's impacts to the facility's integrity of setting and integrity of feeling will be avoided or mitigated to a less than significant level.	CUL	CUL-14	Complete		
391	At least 30 days prior to construction, the project owner shall implement those elements of the submitted avoidance/mitigation plan approved by the CRS.	CUL	CUL-14	Complete		
392	Prior to and for the duration of ground disturbance, the project owner shall provide Worker Environmental Awareness Program (WEAP) training to all new workers within their first week of employment at the project site, along the linear facilities routes, and at laydown areas, roads, and other ancillary areas. The training shall be prepared by the CRS, may be conducted by any member of the archaeological team, and may be presented in the form of a video. The CRS shall be available (by telephone or in person) to answer questions posed by employees. The training may be discontinued when ground disturbance is completed or suspended, but must be resumed when ground disturbance, such as landscaping, resumes. The training shall include all items listed in CUL-15	CUL	CUL-15	Ongoing		
393	At least 30 days prior to the beginning of ground disturbance, the CRS shall provide the training program draft text and graphics and the informational brochure to the CPM for review and approval.	CUL	CUL-15	Complete		
394	At least 15 days prior to the beginning of ground disturbance, the CPM will provide to the project owner a WEAP Training Acknowledgement form for each WEAP trained worker to sign.	CUL	CUL-15	Complete		

	Activity Decemention				Submittal	Agency
ltem #	Activity Description	Technical Area	Cond. #	Status	Date	Approval
395	Monthly, until ground disturbance is completed, the project owner shall provide in the Monthly Compliance Report (MCR) the WEAP Training Acknowledgement forms of workers who have completed the training in the prior month and a running total of all persons who have completed training to date.	CIII	CUL-15	MCR		
396	The project owner shall ensure that the CRS, alternate CRS, or CRMs, prevent construction impacts to undiscovered resources and shall further ensure that known resources are not impacted in an unanticipated manner, monitor full time all ground disturbances: 1. associated with construction-related grading and other earthwork; 2. for the trenches for underground communication lines and the natural gas pipeline; 3. for the holes for the transmission line support structures; 4. And for the jack-and-bore tunneling for underground conductor or cable lines or pipelines, that they monitor the excavation of the jack-and-bore entry and exit pits and examine, log, and screen auger backdirt samples, as detailed in the CRMMP.	CUL	CUL-16	Ongoing		
397	Full-time archaeological monitoring for this project shall be the archaeological monitoring of the earth-removing activities in the areas specified in the previous paragraph, for as long as the activities are ongoing. Where excavation equipment is actively removing dirt and hauling the excavated material farther than fifty feet from the location of active excavation, full-time archaeological monitoring shall require at least two monitors per excavation area. In this circumstance, one monitor shall observe the location of active excavation and a second monitor shall inspect the dumped material. For excavation areas where the excavated material is dumped no farther than fifty feet from the location of active excavation, one monitor shall both observe the location of active excavation and inspect the dumped material.	CUL	CIII 16	Ongoing		
398	A Native American monitor shall be obtained to monitor all of the ground disturbance described above. Contact lists of interested Native Americans and guidelines for monitoring shall be obtained from the Native American Heritage Commission. Preference in selecting a monitor shall be given to Native Americans with traditional ties to the area that shall be monitored. If efforts to obtain the services of a qualified Native American monitor are unsuccessful, the project owner shall immediately inform the CPM. The CPM will either identify potential monitors or will allow ground disturbance to proceed without a Native American monitor.	CUL	CUL-16	Ongoing		
399	The research design in the CRMMP shall govern the collection, treatment, retention/disposal, and curation of any archaeological materials encountered.	CUL	CUL-16	Ongoing		
400	On forms provided by the CPM, CRMs shall keep a daily log of any monitoring and other cultural resources activities and any instances of noncompliance with the Conditions and/or applicable LORS. Copies of the daily monitoring logs shall be provided by the CRS to the CPM, if requested by the CPM, and to any affiliated Native American tribal entities that request such logs. From these logs, the CRS shall compile a monthly monitoring summary report to be included in the MCR. If there are no monitoring activities, the summary report shall specify why monitoring has been suspended.	CUL	CUL-16	Ongoing		
401	The CRS, at his or her discretion, or at the request of the CPM, may informally discuss cultural resources monitoring and mitigation activities with Energy Commission technical staff.	CUL	CUL-16	Ongoing		

2/10/2016 Tesources monitoring and intrigation activities with Energy Commission terminal start.

BlytheMCRMatrix020116.xlsx

Item #	Activity Description	Technical Area	Cond. #	Status	Submittal Date	Agency Approval
402	Cultural resources monitoring activities are the responsibility of the CRS. Any interference with monitoring activities, removal of a monitor from duties assigned by the CRS, or direction to a monitor to relocate monitoring activities by anyone other than the CRS shall be considered non-compliance with these Conditions.	CIII	CUL-16	Ongoing		
403	Upon becoming aware of any incidents of non-compliance with the Conditions and/or applicable LORS, the CRS and/or the project owner shall notify the CPM by telephone or e-mail within 24 hours. The CRS shall also recommend corrective action to resolve the problem or achieve compliance with the Conditions. When the issue is resolved, the CRS shall write a report describing the issue, the resolution of the issue, and the effectiveness of the resolution measures. This report shall be provided in the next MCR for the review of the CPM.	CUL	CUL-16	Ongoing		
404	At least 30 days prior to the start of ground disturbance, the CPM will provide to the CRS an electronic copy of a form to be used as a daily monitoring log.	CUL	CUL-16	Complete		
	Monthly, while monitoring is on-going, the project owner shall include in each MCR a copy of the monthly summary report of cultural resources-related monitoring prepared by the CRS and shall attach any new DPR 523A forms completed for finds treated prescriptively, as specified in the CRMMP.		CUL-16	MCR		
406	At least 48 hours prior to implementing a proposed change in monitoring level, the project owner shall submit to the CPM, for review and approval, a letter or e- mail (or some other form of communication acceptable to the CPM) detailing the CRS's justification for changing the monitoring level and concurrently notify affiliated Native American tribal entities.	CIII	CUL-16	Ongoing		
	Daily, as long as no cultural resources are found, the CRS shall provide a statement that "no cultural resources over 50 years of age were discovered" to the CPM as an e-mail or in some other form of communication acceptable to the CPM and to any affiliated Native American tribal entities that request such statements.	CUL	CUL-16	Ongoing		
	Weekly, during jack-and-bore tunneling for the underground transmission line, the project owner shall provide the CPM with copies of the soil and sediment descriptions and auger-backdirt screening logs kept by the CRS, alternate CRS, or CRMs, as detailed in the CRMMP.	CUL	CUL-16	Ongoing		
	At least 24 hours prior to reducing or ending daily reporting, the project owner shall submit to the CPM, for review and approval, a letter or e-mail (or some other form of communication acceptable to the CPM) detailing the CRS's justification for reducing or ending daily reporting.	CUL	CUL-16	Ongoing		
410	No later than 30 days following the discovery of any Native American cultural materials, the project owner shall submit to the CPM copies of the information transmittal letters sent to the Chairpersons of the affiliated Native American tribal entities who requested the information. Additionally, the project owner shall submit to the CPM copies of letters of transmittal for all subsequent responses to Native American requests for notification, consultation, and reports and records.	CUL	CUL-16	Ongoing		
411	Within 15 days of receiving them, the project owner shall submit to the CPM copies of any comments or information provided by Native Americans in response to the project owner's transmittals of information. The project owner shall provide written responses to any such comments or information within five business days of their receipt and copy the CPM with such correspondence.	CUL	CUL-16	Ongoing		

Item #	Activity Description	Technical Area	Cond. #	Status	Submittal Date	Agency Approval
412	The project owner shall grant authority to halt ground disturbance to the CRS, alternate CRS, PPA, PHA, and the CRMs No Action Unless Event Occurs a discovery. Redirection of ground disturbance shall be accomplished under the direction of the construction supervisor in consultation with the CRS. In the event that a cultural resource over 50 years of age is found (or if younger, determined exceptionally significant by the CPM), or impacts to such a resource can be anticipated, ground disturbance shall be halted or redirected in the immediate vicinity of the discovery sufficient to ensure that the resource is protected from further impacts. Monitoring and daily reporting, as provided in other Conditions, shall continue during the project's ground-disturbing activities elsewhere. The halting or redirection of ground disturbance shall remain in effect until the CRS has visited the discovery, and all of the following have occurred:	CUL	CUL-17	Ongoing		
413	 The CRS has notified the project owner, and the CPM has been notified within 24 hours of the discovery, or by Monday morning if the cultural resources discovery occurs between 8:00 AM on Friday and 8:00 AM on Sunday morning If the discovery would be of interest to affiliated Native American tribal entities, the CPM shall ensure the CRS has notified, within 48 hours, all affiliated Native American tribal entities that expressed a desire to be notified No Action Unless Event Occurs such a discovery. The CRS has completed field notes, measurements, and photography for a DPR 523 Primary form. The CRS, the project owner, and the CPM have conferred, and the CPM has concurred with the recommended eligibility of the discovery and approved the CRS's proposed data recovery, if any, including the curation of the artifacts, or other appropriate mitigation; and any necessary data recovery and mitigation have been completed. 	CUL	CUL-17	Ongoing		
414	At least 30 days prior to the start of ground disturbance, the project owner shall provide the CPM and CRS with a letter confirming that the CRS, alternate CRS, PPA, PHA, and CRMs have the authority to halt ground disturbance in the vicinity of a cultural resources discovery, and that the project owner shall ensure that the CRS notifies the CPM within 24 hours of a discovery, or by Monday morning if the cultural resources discovery occurs between 8:00 AM on Friday and 8:00 AM on Sunday morning.	CUL	CUL-17	Complete	1/13/2015	
415	Within 30 days after requesting a suspension of construction activities, the project owner shall submit a draft CRR to the CPM for review and approval.	CUL	CUL-18	Ongoing		
416	Within 180 days after completion of ground disturbance (including landscaping), the project owner shall submit the final CRR to the CPM for review and approval and to the BLM Palm Springs Field Office archaeologist for review and approval. If any reports have previously been sent to the CHRIS, then receipt letters from the CHRIS or other verification: of receipt shall be included in an appendix.	CIII	CUL-18	Ongoing	10/28/16	
417	Within 10 days after the CPM and the BLM Palm Springs Field Office archaeologist approve the CRR, the project owner shall provide documentation to the CPM confirming that copies of the final CRR have been provided to the SHPO, the CHRIS, the curating institution, if archaeological materials were collected, and to the Tribal Chairpersons of any Native American groups requesting copies of project-related reports.	CUL	CUL-18	Ongoing		

Item#	Activity Description	Technical Area	Cond. #	Status	Submittal Date	Agency Approval
	If provisions in the BLM Blythe Solar Power Plant Programmatic Agreement and associated implementation and monitoring programs conflict with or duplicate these Conditions of Certification, the BLM provisions shall take precedence. Provisions in these Conditions that are additional to or exceed BLM provisions and represent requirements under the Energy Commission's CEQA responsibilities shall continue to apply to the project's activities, contingent on BLM's approval.	CUL	CUL-19	Ongoing		
419	The Soils Engineering Report required by Section 1803 of the 2010 CBC should specifically include laboratory test data, associated geotechnical engineering analyses, and a thorough discussion of corrosive soils, hydrocompaction or dynamic compaction; and the presence of expansive clay soils. The report should also include recommendations for ground improvement and/or foundation systems necessary to mitigate these potential geologic hazards, if present.	GEO	GEO-1	Ongoing		
420	The project owner shall include in the application for a grading permit a copy of the Soils Engineering Report which addresses the potential for liquefaction; settlement due to compressible soils, ground water withdrawal, hydrocompaction, or dynamic compaction; and the possible presence of expansive clay soils, and a summary of how the results of the analyses were incorporated into the project foundation and grading plan design for review and comment by the Chief Building Official (CBO). A copy of the Soils Engineering Report, application for grading permit and any comments by the CBO are to be provided to the CPM at least 30 days prior to grading.	GEO	GEO-1	Complete		
421	The project owner shall provide the CPM with the resume and qualifications of its PRS for review and approval at least 60 days prior to start of ground disturbance. If the approved PRS is replaced prior to completion of project mitigation and submittal of the Paleontologic Resources Report, the project owner shall obtain CPM approval of the replacement PRS. The project owner shall keep resumes on file for qualified paleontologic resource monitors (PRMs). If a PRM is replaced, the resume of the replacement PRM shall also be provided to the CPM.	GEO	PAL-1	Complete		
422	The PRS resume shall include the names and phone numbers of references. The resume shall also demonstrate to the satisfaction of the CPM the appropriate education and experience to accomplish the required paleontologic resource tasks. As determined by the CPM, the PRS shall meet the minimum qualifications for a vertebrate paleontologist as described in the Society of Vertebrate Paleontology (SVP) guidelines of 1995. The experience of the PRS shall include those items outlined in PAL-1		PAL-1	Ongoing		
423	The project owner shall ensure that the PRS obtains qualified paleontologic resource monitors to monitor as he or she deems necessary on the project.	PAL	PAL-1	Ongoing		
424	(2) At least 20 days prior to ground disturbance, the PRS or project owner shall provide a letter with resumes naming anticipated monitors for the project, stating that the identified monitors meet the minimum qualifications for paleontologic resource monitoring required by the condition. If additional monitors are obtained during the project, the PRS shall provide additional letters and resumes to the CPM. The letter shall be provided to the CPM no later than one week prior to the monitor's beginning on-site duties.	PAL	PAL-1	Complete		
425	(3) Prior to the termination or release of a PRS, the project owner shall submit the resume of the proposed new PRS to the CPM for review and approval	PAL	PAL-1	Ongoing		
426	The project owner shall provide to the PRS and the CPM, for approval, maps and drawings showing the footprint of the power plant, construction lay-down areas, and all related facilities at least 30 days prior to the start of ground disturbance. Maps shall identify all areas of the project where ground disturbance is anticipated. If the PRS requests enlargements or strip maps for linear facility routes, the project owner shall provide copies to the PRS and CPM.	PAL	PAL-2	Complete		

INTERNAL WORKING DOCUMENT

Item #	Activity Description	Technical Area	Cond. #	Status	Submittal Date	Agency Approval
427	If construction of the project proceeds in phases, maps and drawings may be submitted at least 15 days prior to the start of each phase. A letter identifying the proposed schedule of each project phase shall be provided to the PRS and CPM. Before work commences on affected phases, the project owner shall notify the PRS and CPM of any construction phase scheduling changes.	ΡΔΙ	PAL-2	Ongoing	54.0	трргози.
428	At a minimum, the project owner shall ensure that the PRS or PRM consults weekly with the project superintendent or construction field manager to confirm area(s) to be worked the following week and until ground disturbance is completed.		PAL-2	Ongoing		
429	(3) If there are changes to the scheduling of the construction phases, the project owner shall submit a letter to the CPM within 5 days of identifying the changes.	PAL	PAL-2	Ongoing		
431	The project owner shall ensure that the PRS prepares, and the project owner submits to the CPM for review and approval, a paleontologic resources monitoring and mitigation plan (PRMMP) to identify general and specific measures to minimize potential impacts to significant paleontologic resources. Approval of the PRMMP by the CPM shall occur prior to any ground disturbance. The PRMMP shall function as the formal guide for monitoring, collecting, and sampling activities and may be modified with CPM approval. This document shall be used as the basis of discussion when on-site decisions or changes are proposed. Copies of the PRMMP shall reside with the PRS, each monitor, the project owner's on-site manager, and the CPM. At least 30 days prior to ground disturbance, the project owner shall provide a copy of the PRMMP to the CPM. The PRMMP shall include an affidavit of authorship by the PRS and acceptance of the PRMMP by the project owner evidenced by a signature. Prior to ground disturbance and for the duration of construction activities involving ground disturbance, the project owner and the PRS shall prepare and conduct weekly CPM-approved training for the following workers: project managers, construction supervisors, foremen, and general workers involved with or who operate ground-disturbing equipment or tools. Workers shall not excavate in sensitive units prior to receiving CPM-approved worker training. Worker training shall consist of an initial inperson PRS training or may utilize a CPM-approved video or other presentation format during the project kick off for those mentioned above. Following initial training, a CPM-approved video or other approved training presentation/materials, or in-person training may be used for new employees. The training program may be combined with other training programs prepared for cultural and	PAL	PAL-3	Complete		7/10/2014
	biological resources, hazardous materials, or other areas of interest or concern. No ground disturbance shall occur prior to CPM approval of the Worker Environmental Awareness Program (WEAP), unless specifically approved by the CPM.		PAL-4	Ongoing		
433	(1) At least 30 days prior to ground disturbance, the project owner shall submit the proposed WEAP, including the brochure, with the set of reporting procedures for workers to follow.	PAL	PAL-4	Complete		
434	(2) At least 30 days prior to ground disturbance, the project owner shall submit the training program presentation/materials to the CPM for approval if the project owner is planning to use a presentation format other than an in-person trainer for training.	PAL	PAL-4	Complete		
435	(3) If the owner requests an alternate paleontologic trainer, the resume and qualifications of the trainer shall be submitted to the CPM for review and approval prior to installation of an alternate trainer. Alternate trainers shall not conduct training prior to CPM authorization.	PAL	PAL-4	Ongoing		
436	(4) In the monthly compliance report (MCR), the project owner shall provide copies of the WEAP certification of completion forms with the names of those trained and the trainer or type of training (inperson or other approved format) offered that month. The MCR shall also include a running total of all persons who have completed the training to date.	ΡΔΙ	PAL-4	MCR		

						ITERNAL WOR
Item #	Activity Description	Technical Area	Cond. #	Status	Submittal Date	Agency Approval
437	The project owner shall ensure that the PRS and PRM(s) monitor consistent with the PRMMP all construction-related grading, excavation, trenching, and augering in areas where potential fossil-bearing materials have been identified, both at the site and along any constructed linear facilities associated with the project. In the event that the PRS determines full-time monitoring is not necessary in locations that were identified as potentially fossil bearing in the PRMMP, the project owner shall notify and seek the concurrence of the CPM.	PAL	PAL-5	Ongoing		
438	The project owner shall ensure that the PRS and PRM(s) have the authority to halt or redirect construction if paleontologic resources are encountered. The project owner shall ensure that there is no interference with monitoring activities unless directed by the PRS. Monitoring activities shall be conducted as follows:	PAL	PAL-5	Ongoing		
439	 Any change of monitoring from the accepted schedule in the PRMMP shall be proposed in a letter or email from the PRS and the project owner to the CPM prior to the change in monitoring and will be included in the monthly compliance report. The letter or email shall include the justification for the change in monitoring and be submitted to the CPM for review and approval. The project owner shall ensure that the PRM(s) keep a daily monitoring log of paleontologic resource activities. The PRS may informally discuss paleontologic resource monitoring and mitigation activities with the CPM at any time. The project owner shall ensure that the PRS notifies the CPM within 24 hours of the occurrence of any incidents of non-compliance with any paleontologic resources conditions of certification. The PRS shall recommend corrective action to resolve the issues or achieve compliance with the conditions of certification. For any significant paleontologic resources encountered, either the project owner or the PRS shall notify the CPM within 24 hours, or Monday morning in the case of a weekend event, where construction has been halted because of a paleontologic find. 	PAL				
			PAL-5	Ongoing		
440	The project owner shall ensure that the PRS prepares a summary of monitoring and other paleontologic activities placed in the monthly compliance reports. When feasible, the CPM shall be notified 10 days in advance of any proposed changes in monitoring different from the plan identified in the PRMMP	PAL	PAL-5	MCR		
441	The project owner, through the designated PRS, shall ensure that all components of the PRMMP are adequately performed including collection of fossil materials, preparation of fossil materials for analysis, analysis of fossils, identification and inventory of fossils, the preparation of fossils for curation, and the delivery for curation of all significant paleontologic resource materials encountered and collected during project construction.	PAL	PAL-6	Ongoing		
442	The project owner shall maintain in his/her compliance file copies of signed contracts or agreements with the designated PRS and other qualified research specialists. The project owner shall maintain these files for a period of three years after project completion and approval of the CPM-approved paleontologic resource report (see Condition of Certification PAL-7). The project owner shall be responsible for paying any curation fees charged by the museum for fossils collected and curated as a result of paleontologic mitigation. A copy of the letter of transmittal submitting the fossils to the curating institution shall be provided to the CPM.	PAL	PAL-6	Ongoing		

Item#	Activity Description	Technical Area	Cond. #	Status	Submittal Date	Agency Approval
443	The project owner shall ensure preparation of a Paleontologic Resources Report (PRR) by the designated PRS. The PRR shall be prepared following completion of the ground-disturbing activities. The PRR shall include an analysis of the collected fossil materials and related information and submit it to the CPM for review and approval. Within 90 days after completion of ground-disturbing activities, including landscaping, the project owner shall submit the PRR under confidential cover to the CPM.	PAL	PAL-7	Ongoing	7/30/16	
444	The project owner shall prepare and submit a UXO Identification, Training and Reporting Plan to properly train all site workers in the recognition, avoidance and reporting of military waste debris and ordnance no less than 30 days prior to the initiation of construction activitites at the site. The project owner shall submit the plan to the CPM for review and approval prior to the start of construction.	PAL	WASTE-1	Complete		
445	The project owner shall provide documentation of the plan and provide survey results to the CPM.	PAL	WASTE-1	Complete		
	The project owner shall provide the résumé of an experienced and qualified Professional Engineer or Professional Geologist to the CPM for review and approval at least 30 days prior to the start of site mobilization. The résumé shall show experience in remedial investigation and feasibility studies. This Professional Engineer or Professional Geologist shall be available during site characterization (if needed), excavation, grading, and demolition activities. The Professional Engineer or Professional Geologist shall be given authority by the project owner to oversee any earth-moving activities that have the potential to disturb contaminated soil and impact public health, safety, and the environment.	WASTE	WASTE-2		3/9/2015	
447	If potentially contaminated soil is identified during site characterization, excavation, grading, or demolition at either the proposed site or linear facilities—as evidenced by discoloration, odor, detection by handheld instruments, or other signs—the Professional Engineer or Professional Geologist shall inspect the site; determine the need for sampling to confirm the nature and extent of contamination; and provide a written report to the project owner, representatives of Department of Toxic Substances Control (DTSC) or Regional Water Quality Control Board (RWQCB), the CPM stating the recommended course of action.	WASTE	WASTE-2	Ongoing	3/9/2013	
448	Depending on the nature and extent of contamination, the Professional Engineer or Professional Geologist shall have the authority to temporarily suspend construction activity at that location for the protection of workers or the public. If in the opinion of the Professional Engineer or Professional Geologist significant remediation may be required, the project owner shall contact the CPM, and representatives of the DTSC or RWQCB for guidance and possible oversight.	WASTE	WASTE-3	Ongoing		
449	The project owner shall submit any reports filed by the Professional Engineer or Professional Geologist to the CPM within 5 days of their receipt. The project owner shall notify the CPM within 24 hours of any orders issued to halt construction.	WASTE	WASTE-3	Ongoing		
450	The project owner shall submit a Construction Waste Management Plan to the CPM for review and approval prior to the start of construction (no later than 30 days prior)	WASTE	WASTE-4	Complete		
451	The project owner shall obtain a hazardous waste generator identification number from the United States Environmental Protection Agency (USEPA) prior to generating any hazardous waste during project construction and operations.	WASTE	WASTE-5	Ongoing		

Item#	Activity Description	Technical Area	Cond. #	Status	Submittal Date	Agency Approval
452	The project owner shall keep a copy of the identification number on file at the project site and provide documentation of the hazardous waste generation and notification and receipt of the number to the CPM in the next scheduled Monthly Compliance Report after receipt of the number. Submittal of the notification and issued number documentation to the CPM is only needed once unless there is a change in ownership, operation, waste generation, or waste characteristics that requires a new notification to USEPA. Documentation of any new or revised hazardous waste generation notifications or changes in identification number shall be provided to the CPM in the next scheduled compliance report.	WASTE	WASTE-5	Ongoing		
453	Upon notification of any impending waste management-related enforcement action related to project site activities by any local, state, or federal authority, the project owner shall notify the CPM of any such action taken or proposed against the project itself, or against any waste hauler or disposal facility or treatment operator with which the owner contracts for the project, and describe the owner's response to the impending action or if a violation has been found, how the violation will be corrected.	WASTE	WASTE-6	Ongoing		
454	The project owner shall notify the CPM in writing within 10 days of receiving written notice from authorities of an impending enforcement action. The CPM shall notify the project owner of any changes that will be required in the way project-related wastes are managed as a result of a finalized action against the project.	WΔSTF	WASTE-6	Ongoing		
455	The project owner shall submit the Operation Waste Management Plan to the CPM for review and approval no fewer than 30 days prior to start of operation.	WASTE	WASTE-7	Ongoing	4/1/16	
456	The project owner shall also document in each Annual Compliance Report the actual volume of wastes generated and the waste management methods used during the year, provide a comparison of the actual waste generation and management methods used to those proposed in the original Operation Waste Management Plan, and update the Operation Waste Management Plan as necessary to address current waste generation and management practices.	WASTE	WASTE-7	ACR		
457	The project owner shall ensure that all accidental spills or unauthorized releases of hazardous substances, hazardous materials, and hazardous waste are documented and remediated, and that wastes generated from accidental spills and unauthorized releases are properly managed and disposed of in accordance with all applicable federal, state, and local requirements. For the purpose of this Condition of Certification, "release" shall have the definition in Title 40 of the Code of Federal Regulations, Part 302.3.		WASTE-9	Ongoing		
458	The project owner shall document management of all accidental spills and unauthorized releases of hazardous substances, hazardous materials, and hazardous wastes that occur on the project property or related linear facilities.	WASTE	WASTE-9	Ongoing		
459	A copy of the accidental spill or unauthorized release documentation shall be provided to the CPM within 30 days of the date the release was discovered.	WASTE	WASTE-9	Ongoing		
460	The project owner shall ensure that all non-hazardous, non-recyclable, and non-reusable construction and operation waste is not diverted to Desert Center Landfill or Mecca II Landfill.	WASTE	WASTE-10	Ongoing		
461	The project owner shall document all project-related solid waste disposal actions to the Compliance Project Manager annually.	WASTE	WASTE-10	Ongoing		

Item #	Activity Description	Technical Area	Cond. #	Status	Submittal Date	Agency Approval
462	At least 15 days prior to the start of ground disturbance, the project owner shall notify all residents within one mile of the project site and the linear facilities, by mail or by other effective means, of the commencement of project construction. At the same time, the project owner shall establish a telephone number for use by the public to report any undesirable noise conditions associated with the construction and operation of the project. If the telephone is not staffed 24 hours a day, the project owner shall include an automatic answering feature, with date and time stamp recording, to answer calls when the phone is unattended. This telephone number shall be posted at the project site during construction where it is visible to passersby. This telephone number shall be maintained until the project has been operational for at least one year	NOISE	NOISE-1	Complete		
463	Prior to ground disturbance, the project owner shall transmit to the compliance project manager (CPM) a statement, signed by the project owner's project manager, stating that the above notification has been performed, and describing the method of that notification. This communication shall also verify that the telephone number has been established and posted at the site, and shall provide that telephone number.	NOISE	NOISE-1	Complete		
464	Throughout the construction and operation of the project, the project owner shall document, investigate, evaluate, and attempt to resolve all project-related noise complaints. The project owner or authorized agent shall: • use the Noise Complaint Resolution Form (below), or a functionally equivalent procedure acceptable to the CPM, to document and respond to each noise complaint; • attempt to contact the person(s) making the noise complaint within 24 hours; • conduct an investigation to determine the source of noise in the complaint; • if the noise is project related, take all feasible measures to reduce the source of the noise; and • submit a report documenting the complaint and actions taken. The report shall include: a complaint summary, including the final results of noise reduction efforts and, if obtainable, a signed statement by the complainant stating that the noise problem has been resolved to the complainant's satisfaction.	NOISE	NOISE-2	Ongoing		
465	Within five days of receiving a noise complaint, the project owner shall file a Noise Complaint Resolution Form, shown below, with both the local jurisdiction and the CPM, that documents the resolution of the complaint. If mitigation is required to resolve the complaint, and the complaint is not resolved within a three-day period, the project owner shall submit an updated Noise Complaint Resolution Form when the mitigation is performed and complete.	NOISE	NOISE-2	Ongoing		
466	At least 30 days prior to start of ground disturbance the project owner shall submit to the CPM for review and approval a noise control program. The noise control program shall be used to reduce employee exposure to high (above permissible) noise levels during construction in accordance to the applicable OSHA and Cal- OSHA standards.	NOISE	NOISE-3	Complete		

					Culturalità al	TERMALWAS	KING DOCUM
Item #	Activity Description	Technical Area	Cond. #	Status	Submittal Date	Agency Approval	
467	During project construction, heavy equipment operation and noisy construction work relating to any project features within ¼ mile of an existing residence shall be restricted to the times delineated below, unless a special permit has been issued by the County of Riverside: Mondays through Fridays: June through September: 6 a.m. to 7 p.m. October through May: 6 a.m. to 6 p.m. Saturdays: 9 a.m. to 5 p.m. Sundays and Federal holidays: No Construction Allowed Haul trucks and other engine-powered equipment shall be equipped with adequate mufflers. Haul trucks shall be operated in accordance with posted speed limits. Truck engine exhaust brake use shall be limited to emergencies.	NOISE	NOISE-6	Ongoing			
468	Prior to ground disturbance, the project owner shall transmit to the CPM a statement acknowledging	NOISE	NOISL-0	Ongoing			
400	that the above restrictions will be observed throughout the construction of the project. The project owner shall submit a "No Trespassing" letter to the satisfaction of the Colorado River	NOISE	NOISE-6	Complete	12/19/2014		
469	Station of the Riverside County Sheriff's Department. The "No Trespassing" letter shall remain on file throughout construction and operation of the project.	SOCIO	SOCIO-1	Complete			
	At least 30 days prior to the start of construction, the project owner shall provide a copy of the letter to		30010 1	Complete			
470	the Colorado River Station of the Riverside County Sheriff's Department for review and to the CPM for review and approval.	SOCIO	SOCIO-1	Complete			
471	AT least 60 days prior to start of construction of the BSPP and all related facilities, the project owner shall develop and implement and submit to the County of Riverside, City of Blythe, and BLM Operations Manager for review and approval a parking and staging plan for all phases of project construction to ensure that all project- related parking occurs on-site or in designated off-site parking areas.	TRANS	TRANS-1	Complete			
472	At least 60 calendar days prior to the start of construction of the Blythe Solar Power Project (BSPP) the project owner shall prepare and submit a Traffic Control Plan (TCP) for the Blythe Solar Power Project construction and operation traffic to the County of Riverside and the Department of Transportation (Caltrans) District 8 office for review and comment and to the CPM for review and approval. The project owner shall also provide the CPM with a copy of the transmittal letter to the County of Riverside and the Department of Transportation (Caltrans) District 8 office requesting review and comment. The TCP shall address the movement of workers, vehicles, and materials, including arrival and departure schedules, and designated workforce and delivery routes that will be implemented during construction	TRANS	TRANS-2	Complete			
473	The project owner shall consult with the County of Riverside and the Department of Transportation (Caltrans) District 8 office in the preparation and implementation of the Traffic Control Plan and shall submit the proposed Traffic Control Plan to the County of Riverside and the Department of Transportation (Caltrans) District 8 office in sufficient time for review and comment and to the Energy Commission Compliance Project Manager (CPM) for review and approval prior to the proposed start of construction and implementation of the plan.	TRANS	TRANS-2	Complete			
474	At least 30 calendar days prior to the start of construction the project owner shall provide a copy of any written comments from the County of Riverside and the Department of Transportation (Caltrans) District 8 office and any changes to the Traffic Control Plan to the CPM prior to the proposed start of construction for review and approval.	TRANS	TRANS-2	Complete			

Item#	Activity Description	Technical Area	Cond. #	Status	Submittal Date	Agency Approval
475	LIMITATIONS ON VEHICLE SIZE AND WEIGHT The project owner shall comply with limitations imposed by Caltrans District 8 office and other relevant jurisdictions including County of Riverside and City of Blythe on vehicle sizes and weights.	TRANS	TRANS-3	Complete		
476	The project owner or its contractor shall obtain necessary transportation permits from Caltrans and all relevant jurisdictions for use of roadways. At least 30 calendar days prior to the start of construction, the project owner shall provide copies of permits obtained from either the County of Riverside or the Caltrans District 8 office to the CPM.	TRANS	TRANS-3	Complete		
477	In the Monthly Compliance Reports (MCRs), the project owner shall submit copies of any permits received during that reporting period.	TRANS	TRANS-3	Complete		
478	In addition, the project owner shall retain copies of these permits and supporting documentation in its compliance file for at least six months after the start of commercial operation.	TRANS	TRANS-3	Ongoing	10/28/16	
479	ENCROACHMENT INTO PUBLIC RIGHTS OF WAY The project owner or its contractor shall comply with Caltrans and other relevant jurisdictions' limitations for encroachment into public rights-of-way and shall obtain necessary encroachment permits from Caltrans and all relevant jurisdictions.	TRANS	TRANS-4	Complete		
480	In the monthly compliance reports (MCRs), the project owner shall submit copies of permits received during the reporting period. In addition, the project owner shall retain copies of these permits and supporting documentation in its compliance file for at least six months after the start of commercial operation.	TRANS	TRANS-4	Complete		
481	RESTORATION OF ALL PUBLIC ROADS, EASEMENTS, AND RIGHTS-OF-WAY The project owner shall restore all public roads, easements, and rights-of-way that have been damaged due to project-related construction activities to original or near-original condition in a timely manner, as directed by the CPM, in consultation with the County of Riverside. Repairs and restoration of access roads may be required at any time during the construction phase of the project to assure public safety.	TRANS	TRANS-5	Ongoing		
482	Prior to the start of site mobilization, the project owner shall consult with the County of Riverside and Caltrans District 8 and notify them of the proposed schedule for project construction. The purpose of this notification is to request that the County of Riverside and Caltrans consider postponement of public right-of-way repair or improvement activities in areas affected by project construction until construction is completed and to coordinate with the project owner regarding any concurrent construction-related activities that are planned or in progress and cannot be postponed.	TRANS	TRANS-5	Complete		
483	At least 30 days prior to the start of mobilization, the project owner shall photograph or videotape all affected public roads, easements, and right-of-way segments and/or intersections and shall provide the CPM, the affected local jurisdictions and Caltrans (if applicable) with a copy of these images. The project owner shall rebuild, repair and maintain all public roads, easements, rights-of-way in a usable condition throughout the construction phase of the project.	TRANS	TRANS-5	Complete		
484	Within 60 calendar days after completion of construction, the project owner shall meet with the CPM, the County of Riverside and Caltrans District 8 to identify sections of public right-of-way to be repaired. At that time, the project owner shall establish a schedule to complete the repairs and to receive approval for the action(s). Following completion of any public right-of-way repairs, the project owner shall provide a letter signed by the County of Riverside and Caltrans District 8 stating their satisfaction with the repairs to the CPM.		TRANS-5	Complete		
485	SECURING PERMITS/LICENSES TO TRANSPORT HAZARDOUS MATERIALS The project owner shall ensure that permits and/or licenses are secured from the California Highway Patrol and Caltrans for the transport of hazardous materials.	TRANS	TRANS-6	Complete		

Item #	Activity Description	Technical Area	Cond. #	Status	Submittal	Agency
			301101 11		Date	Approval
486	The project owner shall include in its Monthly Compliance Reports, copies of all permits/licenses acquired by the project owner and/or subcontractors concerning the transport of hazardous substances.	TRANS	TRANS-6	Complete		
487	The project owner shall prepare an Avigation Easement in accordance with Appendix D of the California Airport Land Use Planning Handbook and have it signed by the Bureau of Land Management. At least 60 days prior to the start of construction, the project owner shall submit a BLM-signed avigation easement to the CPM for review and approval. Once approved by the CPM, applicant shall send the Avigation Easement to the Riverside County Land Use Commission staff for review and recording purposes. Once recorded, applicant shall send a copy of the recorded document to the CPM.	TRANS	TRANS-8	Ongoing		
	Throughout the construction and operation of the project, the project owner shall document, investigate, evaluate, and attempt to resolve all project-related glare complaints. The project owner or authorized agent shall: • Use the Complaint Resolution Form (below), or functionally equivalent procedure acceptable to the CPM, to document and respond to each complaint.					
488	 Attempt to contact the person or persons making the complaint within 24 hours. If not contacted within 24hours, attempt to contact the person or persons for a reasonable time period, to be determined by the CPM. Conduct an investigation to determine the source of glare related to the complaint. If the glare is project related, take all feasible measures to reduce the glare at its source. As soon as the complaint has been resolved to the complainant's satisfaction, submit to the CPM a report in which the complaint as well as the actions taken to resolve the complaint are documented. The report shall include (1) a complaint summary, including the name and address of the complainant; (2) final results of glare reduction efforts; and (3) a signed statement by the complainant, if obtainable, in which complainant states that the glare problem is resolved to his or her satisfaction. 					
	. Within five hyginass days of magiving a glore complaint the project armon shall file with the City of		TRANS-10	Ongoing		
489	Within five business days of receiving a glare complaint, the project owner shall file with the City of Blythe Development Services Department, the Riverside County Planning Department, and the CPM a copy of the Glare Complaint Resolution Form, documenting the resolution of the complaint. If mitigation is required to resolve a complaint and the complaint is not resolved within three business days, the project owner shall submit an updated Glare Complaint Resolution Form when the mitigation is implemented.	TRANS	TRANS-10	Ongoing		
490	At least 30 days prior to the start of transmission line mobilization, the project owner shall provide a construction plan for review and approval. The plan shall identify measures to be taken to mark and light the lines and poles beneath runway approaches, typical pattern entry corridors, and typical departure routes pursuant to criteria included in FAAC 70/7460-1K. In addition, the plan shall identify the number and location of poles that are subject to the criteria and the exact measures to be taken to properly mark and light the poles in conformance with FAAC 70/7460.	TRANS	TRANS-11	Complete	1/9/2015	
491	Once the construction plan for the transmission line has been approved and implemented, the project owner shall provide documentation showing completion of the transmission line, including the required marking and lighting measures.	TRANS	TRANS-11	Complete		
492	The project owner shall use textured glass or anti-reflective coating on all photovoltaic (PV) solar panels. At least 30 days prior to construction of PV panels, the project owner shall provide documentation that textured glass or anti-reflective coating will be used on all PV solar panels.	TRANS	TRANS-12	Complete	6/10/2015	

Item #	Activity Description	Technical Area	Cond. #	Status	Submittal Date	Agency Approval
493	The project owner shall construct all exposed PV panel support structures with matte or non-reflective surfaces. At least 30 days prior to installation of PV panel supports, the project owner shall provide documentation showing that matte or non-reflective surfaces will be used on all PV panel support structures.	TRANS	TRANS-13	Complete	6/10/2015	
494	The project owner shall treat the surfaces of all project structures and buildings visible to the public such that: a) their colors minimize visual intrusion and contrast by blending with (matching) the existing characteristic landscape colors; b) their colors and finishes do not create excessive glare; and (c) their colors and finishes are consistent with local policies and ordinances. The transmission line conductors shall be non-specular and non-reflective, and the insulators shall be non-reflective and non-refractive.	VIS	VIS-1	Ongoing		
495	The project owner shall not specify to the vendors the treatment of any buildings or structures treated during manufacture, or perform the final treatment on any buildings or structures treated in the field, until the project owner receives notification of approval of the treatment plan by the CPM. Subsequent modifications to the treatment plan are prohibited without CPM approval.	VIS	VIS-1	Ongoing		
496	At least 90 days prior to specifying to the vendor the colors and finishes of the first structures or buildings that are surface treated during manufacture, and following in-field consultation with the Energy Commission/BLM Visual Resources specialist and other representatives as deemed necessary, the project owner shall submit the proposed treatment plan to the CPM for review and approval and simultaneously to Riverside County for review and comment. If the CPM determines that the plan requires revision, the project owner shall provide to the CPM a plan with the specified revision(s) for review and approval by the CPM before any treatment is applied. The treatment plan shall include those items listed in VIS-1. Any modifications to the treatment plan must be submitted to the CPM for	VIS	VIS-1	Ongoing		
497	Prior to the start of commercial operation, the project owner shall notify the CPM that surface treatment of all listed structures and buildings has been completed and they are ready for inspection and shall submit to each one set of electronic color photographs from the project KOPs. The project owner shall provide a status report regarding surface treatment maintenance in the Annual Compliance Report. The report shall specify a): the condition of the surfaces of all structures and buildings at the end of the reporting year; b) maintenance activities that occurred during the reporting year; and c) the schedule of major maintenance activities for the next year.	VIS	VIS-1	Ongoing		
498	The project owner shall revegetate disturbed soil areas to the greatest practical extent, as described in Condition of Certification BIO-8 . In order to address specifically visual concerns, the required closure, Revegetation and Rehabilitation Plan shall include reclamation of the area of disturbed soils used for laydown, project construction, and siting of the other ancillary operation and support structures.	VIS	VIS-2	Ongoing		
499	To the extent feasible, consistent with safety and security considerations, the project owner shall design and install all permanent exterior lighting and all temporary construction lighting such that a) lamps and reflectors are not visible from beyond the project site, including any off-site security buffer areas; b) lighting does not cause excessive reflected glare; c) direct lighting does not illuminate the nighttime sky, except for required FAA aircraft safety lighting (which should be an on-demand, audio-visual warning system that is triggered by radar technology); d) illumination of the project and its immediate vicinity is minimized, and e) the plan complies with local policies and ordinances. The project owner shall submit to the CPM for review and approval and simultaneously to the County of Riverside for review and comment a lighting mitigation plan that includes the items outlined in VIS-3	VIS	VIS-3	Ongoing		

Item#	Activity Description	Technical Area	Cond. #	Status	Submittal Date	Agency Approval
500	At least 90 days prior to ordering any permanent exterior lighting or temporary construction lighting, the project owner shall contact the CPM to discuss the documentation required in the lighting mitigation plan. At least 60 days prior to ordering any permanent exterior lighting, the project owner shall submit to the CPM for review and approval and simultaneously to the County of Riverside for review and comment a lighting mitigation plan. If the CPM determines that the plan requires revision, the project owner shall provide to the CPM a revised plan for review and approval by the CPM.	VIS	VIS-3	Complete		
501	The project owner shall not order any exterior lighting until receiving CPM approval of the lighting mitigation plan.	VIS	VIS-3	Complete		
502	Prior to commercial operation, the project owner shall notify the CPM that the lighting has been completed and is ready for inspection. If after inspection, the CPM notifies the project owner that modifications to the lighting are needed, within 30 days of receiving that notification the project owner shall implement the modifications and notify the CPM that the modifications have been completed and are ready for inspection.	VIS	VIS-3	Ongoing		
503	Within 48 hours of receiving a lighting complaint, the project owner shall provide the CPM with a complaint resolution form report as specified in the Compliance General Conditions including a proposal to resolve the complaint, and a schedule for implementation. The project owner shall notify the CPM within 48 hours after completing implementation of the proposal. A copy of the complaint resolution form report shall be submitted to the CPM within 30 days.	VIS	VIS-3	Ongoing		
504	To the extent possible, the project owner will use proper design fundamentals to reduce the visual contrast to the characteristic landscape. These include proper siting and location; reduction of visibility; repetition of form, line, color (see VIS-1) and texture of the landscape; and reduction of unnecessary disturbance. Design strategies to address these fundamentals will be based on the following factors:	VIS	VIS-4	Ongoing		
505	Earthwork: Select locations and alignments that fit into the landforms to minimize the size of cuts and fills. Avoid hauling in or hauling out of excess earth cut or fill. Avoid rounding and/or warping slopes. Retain existing rock formations, vegetation, and drainage. Tone down freshly broken rock faces with emulsions or stains. Use retaining walls to reduce the amount and extent of earthwork. Retain existing vegetation by using retaining walls or fill slopes, reducing surface disturbance, and protecting roots from damage during excavations. Avoid soil types that generate strong color contrasts. Reduce dumping or sloughing of excess earth and rock on downhill slopes.	VIS	VIS-4	Ongoing		
506	Vegetation Manipulation: Retain as much of the existing vegetation as possible. Use existing vegetation to screen the development from public viewing. Use scalloped, irregular cleared edges to reduce line contrast. Use irregular clearing shapes to reduce form contrast. Feather and thin the edges of cleared areas and retain a representative mix of plant species and sizes.	VIS	VIS-4	Ongoing		
507	Structures: Minimize the number of structures and combine different activities in one structure. Use natural, self-weathering materials and chemical treatments on surfaces to reduce color contrast. Bury all or part of the structure. Use natural appearing forms to complement the characteristic landscape. Screen the structure from view by using natural land forms and vegetation. Reduce the line contrast created by straight edges.	VIS	VIS-4	Ongoing		
508	Linear Alignments: Use existing topography to hide induced changes associated with roads, lines, and other linear features. Select alignments that follow landscape contours. Avoid fall-line cuts and bisecting ridge tops. Hug vegetation lines and avoid open areas such as valley bottoms. Cross highway corridors at less sharp angles.	VIS	VIS-4	Ongoing		

Item #	Activity Description	Technical Area	Cond. #	Status	Submittal Date	Agency Approval
509	Reclamation and Restoration: Reduce the amount of disturbed area and blend the disturbed areas into the characteristic landscape. Replace soil, brush, rocks, and natural debris over disturbed area. Newly introduced plant species should be of a form, color, and texture that blends with the landscape.	VIS	VIS-4	Ongoing		
510	As early as possible in the site and facility design, the project owner shall meet with BLM's Authorized Office and the CPM to discuss incorporation of these above factors into the design plans. At least 90 days prior to final site and facility design, the project owner shall contact the CPM to review the incorporation of the above factors into the final facility and site design plans. If the CPM determines that the site and facility plans require revision, the project owner shall provide to the CPM a revised plan for review and approval by the CPM.	VIS	VIS-4	Ongoing		
511	The project owner shall submit, for CBO design review and approval, the proposed final design, specifications and calculations for each plant major piping and plumbing system listed in Facility Design Table 2, condition of certification GEN-2, above.	Design	MECH-1	Complete		
512	The responsible mechanical engineer shall stamp and sign all plans, drawings, and calculations for the major piping and plumbing systems, subject to CBO design review and approval, and submit a signed statement to the CBO when the proposed piping and plumbing systems have been designed, fabricated, and installed in accordance with all of the applicable laws, ordinances, regulations and industry standards.	Dlane	МЕСН-2	Complete		
513	The CBO may deputize inspectors to carry out the functions of the code enforcement agency.	Mechanical	Mech-2	Ongoing		
514	At least 30 days (or project owner- and CBO-approved alternative time frame) prior to the start of any increment of major piping or plumbing construction listed in Facility Design Table 2 , condition of certification GEN-2 , above, the project owner shall submit to the CBO for design review and approval the final plans, specifications, and calculations, including a copy of the signed and stamped statement from the responsible mechanical engineer certifying compliance with applicable LORS, and shall send the CPM a copy of the transmittal letter in the next monthly compliance report.	Design	МЕСН-2	Complete		
515	The project owner shall transmit to the CPM, in the monthly compliance report following completion of	Inspection	MECH-3	MCR		
313	any inspection, a copy of the transmittal letter conveying the CBO's inspection approvals.		WILCII-3	IVICIO		
516	The project owner shall submit to the CBO for design review and approval the design plans, specifications, calculations, and quality control procedures for any heating, ventilating, air conditioning (HVAC) or refrigeration system. Packaged HVAC systems, where used, shall be identified with the appropriate manufacturer's data sheets.	Dagian	МЕСН-3	Complete		
517	The project owner shall design and install all HVAC and refrigeration systems within buildings and related structures in accordance with the CBC and other applicable codes. Upon completion of any increment of construction, the project owner shall request the CBO's inspection and approval of that construction.	Machanical	МЕСН-3	Complete		

Item #	Activity Description	Technical Area	Cond. #	Status	Submittal Date	Agency Approval
	At least 30 days (or project owner- and CBO-approved alternative time frame) prior to the start of construction of any HVAC or refrigeration system, the project owner shall submit to the CBO the required HVAC and refrigeration calculations, plans, and specifications, including a copy of the signed and stamped statement from the responsible mechanical engineer certifying compliance with the CBC and other applicable codes, with a copy of the transmittal letter to the CPM.	Refrigeration	МЕСН-3	Complete		
519	Prior to the start of any increment of electrical construction for all electrical equipment and systems over 240 Volts (V) (see a representative list, below), with the exception of underground duct work and any physical layout drawings and drawings not related to code compliance and life safety, the project owner shall submit, for CBO design review and approval, the proposed final design, specifications, and calculations. Upon approval, the above listed plans, together with design changes and design change notices, shall remain on the site or at another accessible location for the operating life of the project. The project owner shall request that the CBO inspect the installation to ensure compliance with the requirements of applicable LORS. All transmission facilities (lines, switchyards, switching stations, and substations) are handled in conditions of certification in the Transmission System Engineering section of this document.	Electrical	ELEC-1	Complete		
520	Final plant design plans shall include: 1. one-line diagrams for the 34.5 kV systems and typical one-line diagrams for all systems under 34.5 kV and over 240 V systems; and 2. system grounding drawings.	Electrical	ELEC-1	Complete		
521	Final plant calculations must establish: 1. short-circuit ratings of plant equipment; 2. ampacity of feeder cables; 3. voltage drop in feeder cables; 4. system grounding requirements; 5. coordination study calculations for fuses, circuit breakers and protective relay settings for all AC systems under 34.5 kV and over 240 V; 6. system grounding requirements; and 7. lighting energy calculations.	Electrical	ELEC-1	Complete		
522	The following activities shall be reported to the CPM in the monthly compliance report: 1. Receipt or delay of major electrical equipment; 2. Testing or energization of major electrical equipment; and 3. A signed statement by the registered electrical engineer certifying that the proposed final design plans and specifications conform to requirements set forth in the Energy Commission decision.	Electrical	ELEC-1	Complete		
522	At least 30 days (or project owner- and CBO-approved alternative time frame) prior to the start of each increment of electrical construction, the project owner shall submit to the CBO for design review and approval the above listed documents. The project owner shall include in this submittal a copy of the signed and stamped statement from the responsible electrical engineer attesting compliance with the applicable LORS, and shall send the CPM a copy of the transmittal letter in the next monthly compliance report.	Electrical	ELEC-1	Complete		

Item #	Activity Description	Technical Area	Cond. #	Status	Submittal Date	Agency Approval
	Prior to the start of construction of transmission facilities, the project owner shall provide the Compliance Project Manager (CPM) and the Chief Building Official (CBO) with a schedule of transmission facility design submittals, a master drawing list, a master specifications list, and a major equipment and structure list. The schedule shall contain both a description and a list of proposed submittal packages for design, calculations, and specifications for major structures and equipment. To facilitate audits by Energy Commission staff, the project owner shall provide designated packages to the CPM when requested.	Transmission	TSE-1	Complete		
525	Before the start of construction, the project owner shall assign to the project an electrical engineer and at least one of each of the following: a. a civil engineer; b. a geotechnical engineer or a civil engineer experienced and knowledgeable in the practice of soils engineering; c. a design engineer who is either a structural engineer or a civil engineer and fully competent and proficient in the design of power plant structures and equipment supports; or d. a mechanical engineer (Business and Professions Code, § 6704 et seq. require state registration to practice as either a civil engineer or a structural engineer in California).	Transmission	TSE-2	Ongoing		
526	The tasks performed by the civil, mechanical, electrical, or design engineers may be divided between two or more engineers as long as each engineer is responsible for a particular segment of the project, e.g., proposed earthwork, civil structures, power plant structures, or equipment support. No segment of the project shall have more than one responsible engineer. The transmission line may be the responsibility of a separate California registered electrical engineer. The civil, geotechnical, or civil and design engineer, assigned as required by Facility Design Condition of Certification GEN-5, may be responsible for design and review of the Transmission System Engineering facilities.	Transmission	TSE-2	Complete		
527	The project owner shall submit to the CBO, for review and approval, the names, qualifications, and registration numbers of all engineers assigned to the project. If any one of the designated engineers is subsequently reassigned or replaced, the project owner shall submit the name, qualifications, and registration number of the newly assigned engineer to the CBO for review and approval. The project owner shall notify the CPM of the CBO's approval of the new engineer. This engineer shall be authorized to halt earth work and require changes if site conditions are unsafe or do not conform with the predicted conditions used as the basis for design of earth work or foundations.	Transmission	TSE-2	Complete		
528	The electrical engineer shall: a. be responsible for the electrical design of the power plant switchyard, outlet, and termination facilities; and b. sign and stamp electrical design drawings, plans, specifications, and calculations.	Transmission	TSE-2	Complete		
529	Prior to the start of rough grading, the project owner shall submit to the CBO for review and approval, the names, qualifications, and registration numbers of all the responsible engineers assigned to the project. The project owner shall notify the CPM of the CBO's approvals of the engineers within five (5) days of the approval.	Transmission	TSE-2	Complete		
530	If the designated responsible engineer is subsequently reassigned or replaced, the project owner has five (5) days in which to submit the name, qualifications, and registration number of the newly assigned engineer to the CBO for review and approval. The project owner shall notify the CPM of the CBO's approval of the new engineer within five (5) days of the approval.	Transmission	TSE-2	Complete		

Item#	Activity Description	Technical Area	Cond. #	Status	Submittal Date	Agency Approval
531	If any discrepancy in design and/or construction is discovered in any engineering work that has undergone CBO design review and approval, the project owner shall document the discrepancy and recommend corrective action (2001 California Building Code, Chapter 1, § 108.4, approval required; Chapter 17, § 1701.3, <i>Duties and Responsibilities of the Special Inspector;</i> Appendix, Chapter 33, § 3317.7, <i>Notification of Noncompliance</i>). The discrepancy documentation shall become a controlled document and shall be submitted to the CBO for review and approval, with reference to this condition of certification.	Transmission	TSE-3	Complete		
532	The project owner shall submit a copy of the CBO's approval or disapproval of any corrective action taken to resolve a discrepancy to the CPM within 15 days of receipt. If disapproved, the project owner shall advise the CPM, within five (5) days, the reason for the disapproval, along with the revised corrective action required to obtain the CBO's approval.	Transmission	TSE-3	Complete		
533	For the power plant switchyard, outlet line, and termination, the project owner shall not begin any construction until plans for that increment of construction have been approved by the CBO. These plans, together with design changes and design change notices, shall remain on the site for one (1) year after completion of construction. The project owner shall request that the CBO inspect the installation to ensure compliance with the requirements of applicable LORS. The following activities shall be reported in the Monthly Compliance Report: a. receipt or delay of major electrical equipment; b. testing or energization of major electrical equipment; and c. the number of electrical drawings approved, submitted for approval, and still to be submitted.	Transmission	TSE-4	MCR		
534	Prior to the start of each increment of construction, the project owner shall submit to the CBO for review and approval the final design plans, specifications, and calculations for equipment and systems of the power plant switchyard, outlet line, and termination, including a copy of the signed and stamped statement from the responsible electrical engineer verifying compliance with all applicable LORS. The project owner shall send the CPM a copy of the transmittal letter in the next Monthly Compliance Report.	Transmission	TSE-4	Complete		
535	The project owner shall ensure that the design, construction, and operation of the proposed transmission facilities will conform to all applicable LORS, and the requirements listed below. The project owner shall submit the required number of copies of the design drawings and calculations, as determined by the CBO.	Transmission	TSE-5	Ongoing		
536	The power plant outlet line shall meet or exceed the electrical, mechanical, civil, and structural requirements of CPUC General Order 95 or National Electric Safety Code (NESC); Title 8 of the California Code and Regulations (Title 8); Articles 35, 36 and 37 of the High Voltage Electric Safety Orders, California ISO standards, National Electric Code (NEC) and related industry standards.		TSE-5	Ongoing		
537	Breakers and busses in the power plant switchyard and other switchyards, where applicable, shall be sized to comply with a short-circuit analysis.	Transmission	TSE-5	Ongoing		
538	Outlet line crossings and line parallels with transmission and distribution facilities shall be coordinated with the transmission line owner and comply with the owner's standards.	Transmission	TSE-5	Ongoing		

Item #	Activity Description	Technical Area	Cond. #	Status	Submittal Date	Agency Approval
539	The project conductors shall be sized to accommodate the full output of the project.	Transmission	TSE-5	Ongoing		
540	Termination facilities shall comply with applicable SCE interconnection standards.	Transmission	TSE-5	Ongoing		
	The project owner shall provide to the CPM: a. The Special Protection System (SPS) sequencing and timing if applicable, b. A letter stating that the mitigation measures or projects selected by the transmission owners for each reliability criteria violation, for which the project is responsible, are acceptable, c. The final Phase II Interconnection Study, including a description of facility upgrades, operational mitigation measures, and/or special protection system sequencing and timing if applicable; and d. A copy of the executed LGIA signed by the California ISO and the project owner.	Transmission	TSE-5	Ongoing	1/15/2016	
	Prior to the start of construction of transmission facilities, the project owner shall submit to the CBO for approval:Design drawings, specifications, and calculations conforming with CPUC General Order 95 or National Electric Safety Code (NESC); Title 8 of the California Code and Regulations (Title 8); Articles 35, 36 and 37 of the High Voltage Electric Safety Orders, CA ISO standards, National Electric Code (NEC) and related industry standards, for the poles/towers, foundations, anchor bolts, conductors, grounding systems, and major switchyard equipment;	Transmission	TSE-5	Complete		
543	For each element of the transmission facilities identified above, the submittal package to the CBO shall contain the design criteria, a discussion of the calculation method(s), a sample calculation based on "worst case conditions" and a statement signed and sealed by the registered engineer irresponsible charge, or other acceptable alternative verification, that the transmission element(s) will conform with CPUC General Order 95 or National Electric Safety Code (NESC); Title 8 of the California Code and Regulations (Title 8); Articles 35, 36 and 37 of the High Voltage Electric Safety Orders, California ISO standards, National Electric Code (NEC), and related industry standards	Transmission	TSE-5	Complete		
544	Electrical one-line diagrams signed and sealed by the registered professional electrical engineer in charge, a route map, and an engineering description of the equipment and configurations covered by requirements TSE-5 a) through f), above;		TSE-5	Complete		
545	The project owner shall provide the following notice to the California ISO prior to synchronizing the facility with the California Transmission System: a. At least one (1) week prior to synchronizing the facility with the grid for testing, provide the California ISO a letter stating the proposed date of synchronization; and b. At least one business day prior to synchronizing the facility with the grid for testing, provide telephone notification to the California ISO Outage Coordination Department.		TSE-6	Ongoing	12/8/2015	

Item #	Activity Description	Technical Area	Cond. #	Status	Submittal	Agency
546	The project owner shall provide copies of the California ISO letter to the CPM when it is sent to the California ISO one (1) week prior to initial synchronization with the grid. The project owner shall contact the California ISO Outage Coordination Department, (Monday through Friday, between the hours of 0700 and 1530, at (916) 351-2300) at least one (1) business day prior to synchronizing the facility with the grid for testing. A report of conversation with the California ISO shall be provided electronically to the CPM one day before synchronizing the facility with the California transmission system for the first time.	Transmission	TSE-6	Ongoing	12/22/2015	Approval
547	The project owner shall be responsible for the inspection of the transmission facilities during and after project construction, and any subsequent CPM and CBO approved changes thereto, to ensure conformance with: CPUC GO-95 or NESC; Title 8 CCR; Articles 35, 36, and 37 of the High Voltage Electric Safety Orders; applicable interconnection standards; NEC; and related industry standards. In caseof nonconformance, the project owner shall inform the CPM and CBO in writing within 10 days of discovering such nonconformance and describe the corrective actions to be taken.	Transmission	TSE-7	Ongoing		
548	Within 60 days after first synchronization of the project, the project owner shall transmit to the CPM and CBO: "As built" engineering description(s) and one-line drawings of the electrical portion of the facilities signed and sealed by the registered electrical engineer in responsible charge. A statement attesting to conformance with CPUC GO- 95 or NESC; Title 8 CCR,; Articles 35, 36, and 37 of the High Voltage Electric Safety Orders; applicable interconnection standards; NEC; and related industry standards.	Transmission	TSE-7	Ongoing	2/13/2016	
549	An "as built" engineering description of the mechanical, structural, and civil portion of the transmission facilities signed and sealed by the registered engineer in responsible charge or acceptable alternative verification. "As built" drawings of the electrical, mechanical, structural, and civil portion of the transmission facilities shall be maintained at the power plant and made available, if requested, for CPM audit as set forth in the "Compliance Monitoring Plan."	Transmission	TSE-7	Ongoing	2/13/2016	
550	A summary of inspections of the completed transmission facilities and identification of any nonconforming work and corrective actions taken, signed and sealed by the registered engineer in charge.		TSE-7	Ongoing	2/13/2016	
551	The project owner shall construct the proposed transmission line according to the requirements of California Public Utility Commission's GO-95, GO-52, GO-131-D, Title 8, and Group 2. High Voltage Electrical Safety Orders, sections 2700 through 2974 of the California Code of Regulations, and Southern California Edison's Electric's EMF reduction guidelines. The project will follow Southern California Edison's EMF resign guideline for the design and construction of the 230-kV interconnection line except where it conflicts with Federal Aviation Agency (FAA) and/or the Riverside County Airport Land Use Commission (RCALUC) rules and regulations.	Transmission	TLSN-1	Ongoing		
552	At least 30 days before starting construction of the transmission line or related structures and facilities, the project owner shall submit to the Compliance Project Manager (CPM) a letter signed by a California registered electrical engineer affirming that the lines will be constructed according to the requirements stated in the condition.	Transmission	TLSN-1	Ongoing	12/22/2015	
	The project owner shall ensure that every reasonable effort will be made to identify and correct, on a case-specific basis, any complaints of interference with radio or television signals from operation of the project related line and associated switchyards.	Transmission	TLSN-2	Complete		
554	All reports of line-related complaints shall be summarized for the project-related lines and included during the first five years of plant operation in the Annual Compliance Report.	Transmission	TLSN-2	ACR		

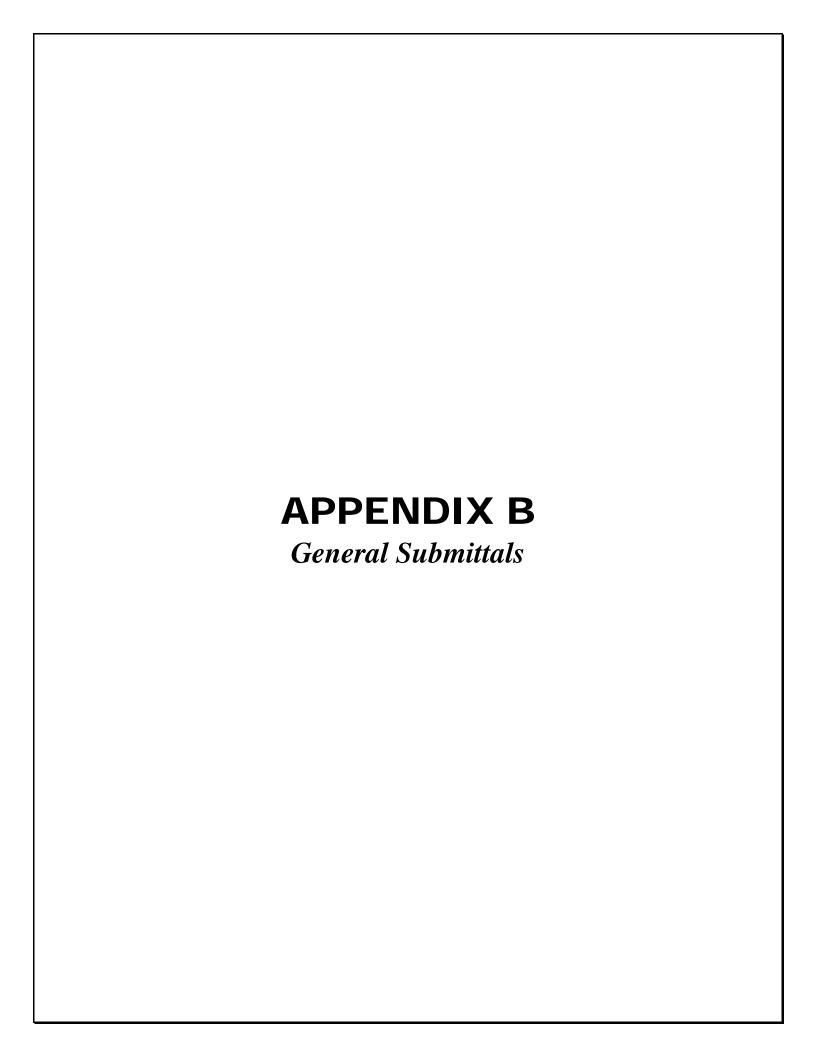
Item#	Activity Description	Technical Area	Cond. #	Status	Submittal Date	Agency Approval
555	The project owner shall use a qualified individual to measure the strengths of the electric and magnetic fields from the line at the points of maximum intensity along the route for which the Applicant provided specific estimates. The measurements shall be made before and after energization according to the American National standardinstitute/Institute of Electrical and Electronic Engineers (ANSI/IEEE) standard procedures. These measurements shall be completed no later than 6 months after the start of operations.	Transmission	TLSN-3	Ongoing		
556	The project owner shall file copies of the pre-and post energization measurements with the CPM within 60 days after completion of the measurements.	Transmission	TLSN-3	Ongoing	6/1/2016	
557	The project owner shall ensure that the rights-of-way of the proposed transmission line are kept free of combustible material, as required under the provisions of section 4292 of the Public Resources Code and section 1250 of Title 14 of the California Code of Regulations.		TLSN-4	Ongoing		
558	During the first five years of plant operation, the project owner shall provide a summary of inspection results and any fire prevention activities carried out along the right-of-way and provide such summaries in the Annual Compliance Report.	Transmission	TLSN-4	ACR		
559	The project owner shall ensure that all permanent metallic objects within the right-of-way of the project-related lines are grounded according to industry standards regardless of ownership.	1 ransmission	TLSN-5	Complete		
560	At least 30 days before the lines are energized, the project owner shall transmit to the CPM a letter confirming compliance with this condition.	Transmission	TLSN-5	Complete		
561	The project owner shall design, construct, and inspect the project in accordance with the 2010 California Building Standards Code (CBSC), also known as Title 24, California Code of Regulations.In the event that the initial engineering designs are submitted to the CBO when the successor to the 2010 CBSC is in effect, the 2010 CBSC provisions shall be replaced with the applicable successor provisions. The project owner shall ensure that all contracts with contractors, subcontractors, and suppliers clearly specify that all work performed and materials supplied comply with the codes listed above	Occupancy	GEN-1	Ongoing		
562	Within 30 days following receipt of the certificate of occupancy, the project owner shall submit to the CPM a statement of verification, signed by the responsible design engineer, attesting that all designs, construction, installation, and inspection requirements of the applicable LORS and the Energy Commission's decision have been met in the area of facility design. The project owner shall provide the CPM a copy of the certificate of occupancy within 30 days of receipt from the CBO.	Occupancy	GEN-1	Ongoing		
563	Once the certificate of occupancy has been issued, the project owner shall inform the CPM at least 30 days prior to any construction, addition, alteration, moving, demolition, repair, or maintenance to be performed on any portion(s) of the completed facility that requires CBO approval for compliance with the above codes. The CPM will then determine if the CBO needs to approve the work.	Occupancy	GEN-1	Ongoing		
564	At least 60 days (or a project owner- and CBO-approved alternative time frame) prior to the start of rough grading, the project owner shall submit to the CBO and to the CPM the schedule, the master drawing and master specifications lists of documents to be submitted to the CBO for review and approval.	Drawings and	GEN-2	Ongoing		
565	The project owner shall make payments to the CBO for design review, plan checks, and construction inspections, based upon a reasonable fee schedule to be negotiated between the project owner and the CBO.		GEN-3	Ongoing		
566	Description to the start of record another the majest express shall assign a California registered architect or a	Engineering	GEN-4	Complete		


Item #	Activity Description	Technical Area	Cond. #	Status	Submittal Date	Agency Approval
567	The RE may delegate responsibility for portions of the project to other registered engineers. Registered mechanical and electrical engineers may be delegated responsibility for mechanical and electrical portions of the project, respectively. A project may be divided into parts, provided that each part is clearly defined as a distinct unit. Separate assignments of general responsibility may be made for each designated part.	Engineering	GEN-4	Ongoing		
568	The RE shall: 1. Monitor progress of construction work requiring CBO design review and inspection to ensure compliance with LORS; 2. Ensure that construction of all facilities subject to CBO design review and inspection conforms in every material respect to applicable LORS, these conditions of certification, approved plans, and specifications; 3. Prepare documents to initiate changes in approved drawings and specifications when either directed by the project owner or as required by the conditions of the project; 4. Be responsible for providing project inspectors and testing agencies with complete and up-to-date sets of stamped drawings, plans, specifications, and any other required documents; 5. Be responsible for the timely submittal of construction progress reports to the CBO from the project inspectors, the contractor, and other engineers who have been delegated responsibility for portions of the project; and 6. Be responsible for notifying the CBO of corrective action or the dispositiohall include (1) a complaint summary, including the name and address of the complainant; (2) final results of glare reduction efforts; and (3) a signed statement by the complainant, if obtainable, in which complainant states that the glare problem	Engineering	GEN-4	Ongoing		
569	At least 30 days (or project owner- and CBO-approved alternative time frame) prior to the start of rough grading, the project owner shall submit to the CBO for review and approval, the resume and registration number of the RE and any other delegated engineers assigned to the project. The project owner shall notify the CPM of the CBO's approvals of the RE and other delegated engineer(s) within five days of the approval.	Engineering	GEN-4	Ongoing		
	Prior to the start of rough grading, the project owner shall assign at least one of each of the following California registered engineers to the project: a civil engineer; a soils, geotechnical, or civil engineer experienced and knowledgeable in the practice of soils engineering; and an engineering geologist.		GEN-5	Ongoing		
571	At least 30 days (or project owner- and CBO-approved alternative time frame) prior to the start of rough grading, the project owner shall submit to the CBO for review and approval, resumes and registration numbers of the responsible civil engineer, soils (geotechnical) engineer and engineering geologist assigned to the project.	Engingoring	GEN-5	Ongoing		
572	At least 30 days (or project owner- and CBO-approved alternative time frame) prior to the start of construction, the project owner shall submit to the CBO for review and approval, resumes and registration numbers of the responsible design engineer, mechanical engineer, and electrical engineer assigned to the project.	Engineering	GEN-5	Ongoing		
573	The project owner shall notify the CPM of the CBO's approvals of the responsible engineers within five days of the approval.	Engineering	GEN-5	Ongoing		
574	If the designated responsible engineer is subsequently reassigned or replaced, the project owner has five days in which to submit the resume and registration number of the newly assigned engineer to the CBO for review and approval. The project owner shall notify the CPM of the CBO's approval of the new engineer within five days of the approval.	Fngineering	GEN-5	Ongoing		

Item #	Activity Description	Technical Area	Cond. #	Status	Submittal	Agency
	Prior to the start of an activity requiring special inspection, including prefabricated assemblies, the				Date	Approval
575	project owner shall assign to the project, qualified and certified special inspector(s) who shall be responsible for the special inspections required by the 2010 CBC.	Engineering	GEN-6	Complete		4/30/2015
576	A certified weld inspector, certified by the American Welding Society (AWS), and/or American Society of Mechanical Engineers (ASME) as applicable, shall inspect welding performed on-site requiring special inspection (including structural, piping, tanks and pressure vessels).	Engineering	GEN-6	Complete	6/11/2015	
577	At least 15 days (or project owner- and CBO-approved alternative time frame) prior to the start of an activity requiring special inspection, the project owner shall submit to the CBO for review and approval, with a copy to the CPM, the name(s) and qualifications of the certified weld inspector(s), or other certified special inspector(s) assigned to the project to perform one or more of the duties set forth above. The project owner shall also submit to the CPM a copy of the CBO's approval of the qualifications of all special inspectors in the next monthly compliance report.	Engineering	GEN-6	Complete	6/11/2015	
578	If the special inspector is subsequently reassigned or replaced, the project owner has five days in which to submit the name and qualifications of the newly assigned special inspector to the CBO for approval. The project owner shall notify the CPM of the CBO's approval of the newly assigned inspector within five days of the approval.	Engineering	GEN-6	Ongoing		
579	If any discrepancy in design and/or construction is discovered in any engineering work that has undergone CBO design review and approval, the project owner shall document the discrepancy and recommend required corrective actions. The discrepancy documentation shall be submitted to the CBO for review and approval.	Engineering	GEN-7	Ongoing		
580	The project owner shall obtain the CBO's final approval of all completed work that has undergone CBO design review and approval. The project owner shall request the CBO to inspect the completed structure and review the submitted documents. The project owner shall notify the CPM after obtaining the CBO's final approval.	T.,	GEN-8	Ongoing		
	Within 15 days of the completion of any work, the project owner shall submit to the CBO, with a copy to the CPM, in the next monthly compliance report, (a) a written notice that the completed work is ready for final inspection, and (b) a signed statement that the work conforms to the final approved plans.		GEN-8	MCR		
	Within 90 days of the completion of construction, the project owner shall provide to the CBO three sets of electronic copies of the above documents at the project owner's expense. These are to be provided in the form of "read only" (Adobe .pdf 6.0) files, with restricted (password-protected) printing privileges, on archive quality compact discs		GEN-8	Ongoing		
583	At least 15 days (or project owner- and CBO-approved alternative time frame) prior to the start of site grading the project owner shall submit: 1. Design of the proposed drainage structures and the grading plan; 2. An erosion and sedimentation control plan; 3. Related calculations and specifications, signed and stamped by the responsible civil engineer; and 4. Soils, geotechnical, or foundation investigations reports required by the 2010 CBC.	CIVIL	CIVIL-1	Complete	3/27/2015	
584	to the CBO for design review and approval. In the next monthly compliance report following the CBO's approval, the project owner shall submit a written statement certifying that the documents have been approved by the CBO	CIVIL	CIVIL-1	Complete	8/11/2015	
585	The project owner shall notify the CPM within 24 hours, when earthwork and construction is stopped as a result of unforeseen adverse geologic/soil conditions. Within 24 hours of the CBO's approval to resume earthwork and construction in the affected areas, the project owner shall provide to the CPM a copy of the CBO's approval.	Geology	CIVIL-2	Ongoing		

Item#	Activity Description	Technical Area	Cond. #	Status	Submittal Date	Agency Approval
586	The project owner shall perform inspections in accordance with the 2010 CBC. All plant site-grading operations, for which a grading permit is required, shall be subject to inspection by the CBO.		CIVIL-3	Ongoing		
F07	If, in the course of inspection, it is discovered that the work is not being performed in accordance with the approved plans, the discrepancies shall be reported immediately to the resident engineer, the CBO, and the CPM. The project owner shall prepare a written report, with copies to the CBO and the CPM, detailing all discrepancies, non-compliance items, and the proposed corrective action.	CIVIL	CIVIL-3	Ongoing		
588	Within five days of the discovery of any discrepancies, the resident engineer shall transmit to the CBO and the CPM a non-conformance report (NCR), and the proposed corrective action for review and approval. Within five days of resolution of the NCR, the project owner shall submit the details of the corrective action to the CBO and the CPM. A list of NCRs, for the reporting month, shall also be included in the following monthly compliance report.	CIVIL	CIVIL-3	Ongoing		
589	Within 30 days (or project owner- and CBO-approved alternative time frame) of the completion of the erosion and sediment control mitigation and drainage work, the project owner shall submit to the CBO, for review and approval, the final grading plans (including final changes) and the responsible civil engineer's signed statement that the installation of the facilities and all erosion control measures were completed in accordance with the final approved combined grading plans, and that the facilities are adequate for their intended purposes, along with a copy of the transmittal letter to the CPM.	Erosion and Sediment Control	CIVIL-4	Complete		
590	The project owner shall submit a copy of the CBO's approval to the CPM in the next monthly compliance report.	Erosion and Sediment Control	CIVIL-4	Complete		
591	Prior to the start of any increment of construction of any major structure or component listed in Facility Design Table 2 of condition of certification GEN-2, above, the project owner shall submit to the CBO for design review and approval the proposed lateral force procedures for project structures and the applicable designs, plans and drawings for project structures. Proposed lateral force procedures, designs, plans and drawings shall be those for the following items (from Table 2, above): 1. Major project structures; 2. Major foundations, equipment supports, and anchorage; and 3. Large field-fabricated tanks. Construction of any structure or component shall not begin until the CBO has approved the lateral force procedures to be employed in designing that structure or component.	Structural	STRUC-1	Complete		
592	At least 60 days (or project owner- and CBO-approved alternative time frame) prior to the start of any increment of construction of any structure or component listed in Facility Design Table 2 of condition of certification GEN-2, above, the project owner shall submit to the CBO the above final design plans, specifications and calculations, with a copy of the transmittal letter to the CPM.	Plans	STRUC-1	Complete		
593	The project owner shall submit to the CPM, in the next monthly compliance report, a copy of a statement from the CBO that the proposed structural plans, specifications, and calculations have been	Compliance	STRUCT-1	Complete		

Item#	Activity Description	Technical Area	Cond. #	Status	Submittal Date	Agency Approval
594	The project owner shall submit to the CBO the required number of sets of the following documents related to work that has undergone CBO design review and approval: 1. Concrete cylinder strength test reports (including date of testing, date sample taken, design concrete strength, tested cylinder strength, age of test, type and size of sample, location and quantity of concrete placement from which sample was taken, and mix design designation and parameters); 2. Concrete pour sign-off sheets; 3. Bolt torque inspection reports (including location of test, date, bolt size, and recorded torques); 4. Field weld inspection reports (including type of weld, location of weld, inspection of non-destructive testing (NDT) procedure and results, welder qualifications, certifications, qualified procedure description or number (ref: AWS); and 5. Reports covering other structural activities requiring special inspections shall be in accordance with the 2010 CBC.	Engineering	STRUC-2	Ongoing		
595	If a discrepancy is discovered in any of the above data, the project owner shall, within five days, prepare and submit an NCR describing the nature of the discrepancies and the proposed corrective action to the CBO, with a copy of the transmittal letter to the CPM. The NCR shall reference the condition(s) of certification and the applicable CBC chapter and section. Within five days of resolution of the NCR, the project owner shall submit a copy of the corrective action to the CBO and the CPM.	Corrective Action	STRUC-2	Ongoing		
596	The project owner shall transmit a copy of the CBO's approval or disapproval of the corrective action to the CPM within 15 days. If disapproved, the project owner shall advise the CPM, within five days, the reason for disapproval, and the revised corrective action to obtain CBO's approval.		STRUC-2	Ongoing		
597	The project owner shall submit to the CBO design changes to the final plans required by the 2010 CBC, including the revised drawings, specifications, calculations, and a complete description of, and supporting rationale for, the proposed changes, and shall give to the CBO prior notice of the intended filing.	Dagian	STRUC-3	Ongoing		
598	On a schedule suitable to the CBO, the project owner shall notify the CBO of the intended filing of design changes, and shall submit the required number of sets of revised drawings and the required number of copies of the other above-mentioned documents to the CBO, with a copy of the transmittal letter to the CPM.	Dagian	STRUC-3	Ongoing		
599	Tanks and vessels containing quantities of toxic or hazardous materials exceeding amounts specified in the 2010 CBC shall, at a minimum, be designed to comply with the requirements of that chapter.		STRUC-4	Ongoing		
600	At least 30 days (or project owner- and CBO-approved alternate time frame) prior to the start of installation of the tanks or vessels containing the above specified quantities of toxic or hazardous materials, the project owner shall submit to the CBO for design review and approval final design plans, specifications, and calculations, including a copy of the signed and stamped engineer's certification.	Haz Material	STRUC-4	Ongoing		
601	The project owner shall send copies of the CBO approvals of plan checks to the CPM in the following monthly compliance report. The project owner shall also transmit a copy of the CBO's inspection approvals to the CPM in the monthly compliance report following completion of any inspection.		STRUC-4	MCR		







Keith Little

Document Controller/Project Manager Blattner Energy Inc.

Blythe Solar Power Project (BSPP) – First Review WC³ Permit No.: BSPP-GEN-07-01

Re: Plan Review: **BSPP-GEN-07-01**, Pile Retrofit

Location: Blythe Solar Power Project, Riverside County, CA

Dear Mr. Little:

On behalf of the California Energy Commission, West Coast Code Consultants, Inc. (WC³) has completed the **First** review of the submitted documents for the project stated above. Enclosed is a list of the documents reviewed along with an itemized list of plan review comments.

The 2010 California Building, Mechanical, Plumbing, and Electrical Codes (i.e., 2009 IBC, UMC, UPC, and 2008 NEC as amended by the State of California), 2010 California Energy Code, and the 2010 California Green Building Standards Code, as applicable, were used as the basis of our review as they relate to the specific scope of work.

Please resubmit revised plans and documents electronically, through the WC³ document portal, with all revisions clouded, along with an itemized response letter. When plans and documents are ready to be approved, WC³ will send a final letter requesting the stamped and signed documents.

Sincerely,

West Coast Code Consultants, Inc. (WC³)

West Coast Code Consultants, Inc. (WC³)

Giyan Senaratne, P.E., S.E., LEED AP., CASp.

Principal/CEO

ICC Certified Plans Examiner Senior Structural Engineer

Chris Rose

Deputy Building Official ICC Certified Plans Examiner

Document Controller

cc:

Keith Little, Document Controller, Blattner Energy Kevin Quinn, Project Manager, Nextera Energy.

Matt McCord, Project Manager, Nextera Energy

FIRST REVIEW
WC³ Permit No.: BSPP-GEN-07-01
Page 2

LIST OF DOCUMENTS REVIEWED

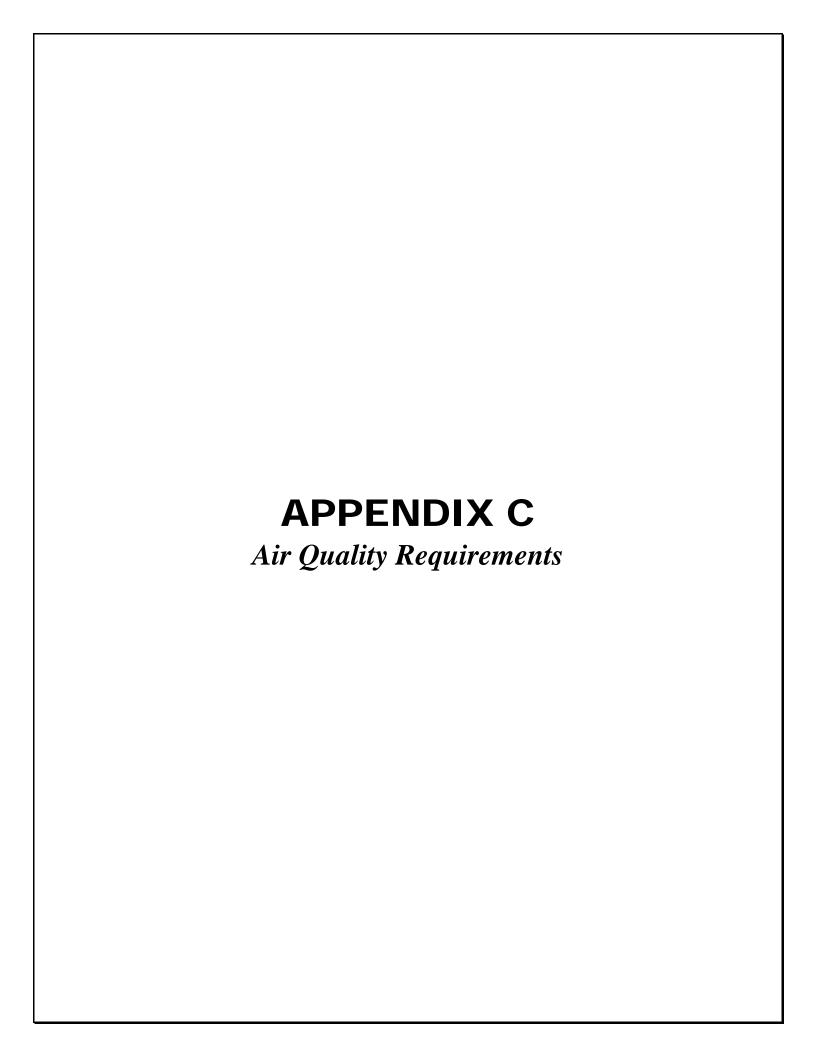
Transmittal Letter	WC3-GEN-07-01, Pile Retrofit.docx
Structural Calculations	Blythe - Pile Calculation-Existing W6x12 Pile Fix Calculation-R0.pdf
Plans	Pile Retrofit-BSPP-0-DW-024-107-003 (2).pdf
Plans	NexTracker Pile drawing S-209.pdf

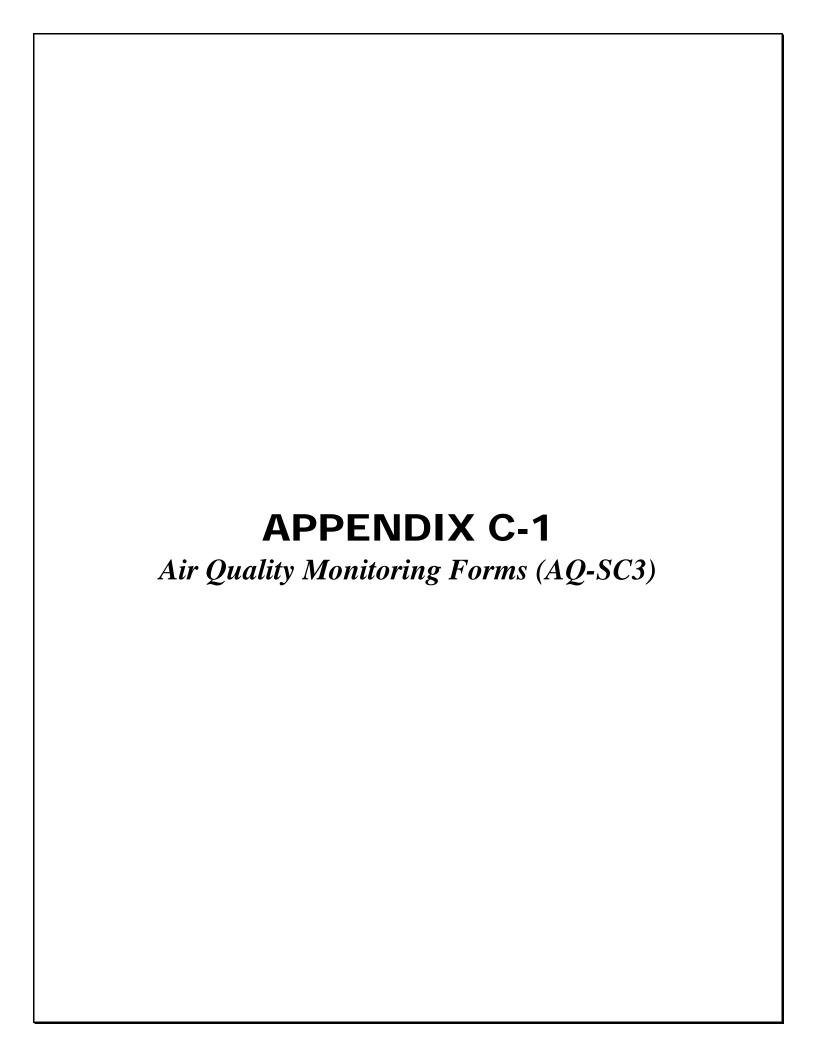
PLAN REVIEW COMMENTS

STRUCTURAL PLAN REVIEW (by Greg Mason of WC³)

S1.	Please perform a complete review of the pile in bending and deflection. Since the existing pile is A992
	50 ksi steel and the added plate is listed as A36 steel, a simple comparison of section modules and
	moment of inertia is insufficient.

If you have questions regarding our comments, please contact Greg Mason via email at	or
telephone at (
Thank You.	







	Record: 635
Date	2016-01-04
Form Completed by (AQCMM or Delegate)	Delegate
Delegate	Jamie Hall
Site Conditions (calm, windy) During the Day:	Light rain, calm
Current Construction Activities (e.g., Grading,	Crews worked on installing panels, trenching, backfill, pile driving, drilling, etc. Some crews left early due to
Pile-Driving, Facility Erection, Surface Coating, Area)	rain.
Grader	1 observed
Forklift	5 observed
Other	Observed 7 pile drivers, 3 track hoes, and 1 drill also operating during inspection.
Water Trucks	4 observed
The main access roads through the facility to the solar field areas will be either paved or stabilized using soil binders, or equivalent methods, to provide a stabilized surface that is similar for the purposes of dust control to paving, that may or may not include a crushed rock (gravel or similar material with fines removed) top layer, prior to initiating construction of the first Unit solar field. Delivery areas for operations materials	Yes
(chemicals, replacement parts, etc.) will be paved or treated prior to taking initial deliveries.	
Method of Checking Compliance	Visual
No vehicle will exceed 10 miles per hour on unpaved areas within the construction site, with the exception that vehicles may travel up to 25 miles per hour on stabilized unpaved roads as long as such speeds do not create visible dust emissions.	Yes
Method of Checking Compliance	Visual
Visible speed limit signs will be posted at the	Yes
construction site entrances.	
Method of Checking Compliance	Visual
All construction equipment vehicle tires will be inspected and washed as necessary to be cleaned free of dirt prior to entering off site paved roadways.	N/A
Gravel ramps of at least 20 feet in length must be	N/A
provided at the tire washing/cleaning station. All unpaved exits from the construction site will	Yes
be graveled or treated to prevent track-out to	165
public roadways.	
Method of Checking Compliance	Visual
All construction vehicles will enter the	Yes
construction site through the treated entrance roadways, unless an alternative route has been submitted to and approved by the CPM and BLM Authorized Officer.	
Method of Checking Compliance	Visual
Construction areas adjacent to any paved	N/A
roadway below the grade of the surrounding construction area or otherwise directly impacted by sediment from site drainage will be provided with sandbags or other equivalently effective measures to prevent run-off to roadways	
All paved roads within the construction site will	Yes
be swept daily or as needed (less during periods of precipitation) on days when construction activity occurs to prevent the accumulation of dirt and debris.	
Method of Checking Compliance	Visual
At least the first 500 feet of any paved public roadway exiting the construction site or exiting other unpaved roads en route from the construction site or construction staging areas will be swept as needed	Yes
Method of Checking Compliance	Visual
All soil storage piles and disturbed areas that	Yes



CREATOR OF RERATA TECHNOLOGI	ED DATA REFORM
remain inactive for longer than 10 days will be covered, or will be treated with appropriate dust suppressant compounds.	
Method of Checking Compliance	Visual
All unpaved construction roads and unpaved operation and maintenance site roads will be stabilized with a non-toxic soil stabilizer or soil weighting agent that is effective for fugitive dust control, and will not increase any other environmental impacts including loss of vegetation to areas beyond where the soil stabilizers are being applied for dust control.	Yes
Method of Checking Compliance	Visual
All vehicles that are used to transport solid bulk material on public roadways and that have potential to cause visible emissions will be provided with a cover, or the materials will be sufficiently wetted and loaded onto the trucks in a manner to provide at least one foot of freeboard.	N/A
All disturbed areas in the Project and linear construction sites will be watered as frequently as necessary during grading; and after active construction activities will be stabilized with a nontoxic soil stabilizer or soil weighting agent, or alternative approved soil stabilizing methods. The frequency of watering can be reduced or eliminated during periods of precipitation.	Yes
Method of Checking Compliance	Visual
Wind erosion control techniques (such as windbreaks, water, chemical dust suppressants, and/or vegetation) will be used on all construction areas that may be disturbed. Any windbreaks installed to comply with this condition will remain in place until the soil is stabilized or permanently covered with vegetation.	Yes
Method of Checking Compliance	Visual



	Record: 638
Date	2016-01-05
Form Completed by (AQCMM or Delegate)	Delegate
Delegate	Jamie Hall
Site Conditions (calm, windy) During the Day:	Calm, overcast, light rain showers
Current Construction Activities (e.g., Grading,	Observed crews working on trenching, backfilling, maintaining graded roads, moving materials, pile driving,
Pile-Driving, Facility Erection, Surface Coating, Area)	and drilling. Water was being applied to soils excavated during trenching for dust control.
Grader	1 observed
Forklift	7 observed
Other	Also observed 1 roller, 4 skid steers, 6 pile drivers, 2 drills, 1 backhoe, 3 track hoes, and 1 track hoe fitted
	with a spool attachment operating during inspection.
Water Trucks	5 observed
The main access roads through the facility to the solar field areas will be either paved or stabilized using soil binders, or equivalent methods, to provide a stabilized surface that is similar for the purposes of dust control to paving, that may or may not include a crushed rock (gravel or similar material with fines removed) top layer, prior to initiating construction of the first Unit solar field.	Yes
Delivery areas for operations materials (chemicals, replacement parts, etc.) will be paved or treated prior to taking initial deliveries.	
Method of Checking Compliance	Visual
No vehicle will exceed 10 miles per hour on unpayed areas within the construction site, with	Yes
the exception that vehicles may travel up to 25 miles per hour on stabilized unpaved roads as	
long as such speeds do not create visible dust emissions.	
Method of Checking Compliance	Visual
Visible speed limit signs will be posted at the	Yes
construction site entrances.	Visual
Method of Checking Compliance All construction equipment vehicle tires will be	N/A
inspected and washed as necessary to be cleaned free of dirt prior to entering off site paved roadways.	
Gravel ramps of at least 20 feet in length must be provided at the tire washing/cleaning station.	N/A
All unpaved exits from the construction site will	Yes
be graveled or treated to prevent track-out to public roadways.	
Method of Checking Compliance	Visual
All construction vehicles will enter the construction site through the treated entrance roadways, unless an alternative route has been	Yes
submitted to and approved by the CPM and BLM Authorized Officer.	
Method of Checking Compliance	Visual
Construction areas adjacent to any paved roadway below the grade of the surrounding construction area or otherwise directly impacted	N/A
by sediment from site drainage will be provided with sandbags or other equivalently effective measures to prevent run-off to roadways	
All paved roads within the construction site will	Yes
be swept daily or as needed (less during periods of precipitation) on days when construction activity occurs to prevent the accumulation of	
dirt and debris.	
Method of Checking Compliance	Visual
At least the first 500 feet of any paved public roadway exiting the construction site or exiting other unpaved roads en route from the construction site or construction staging areas	Yes
will be swept as needed	Vioual
Method of Checking Compliance	Visual



the state of the s	
All soil storage piles and disturbed areas that remain inactive for longer than 10 days will be covered, or will be treated with appropriate dust	Yes
suppressant compounds.	
Method of Checking Compliance	Visual
All unpaved construction roads and unpaved	Yes
operation and maintenance site roads will be	760
stabilized with a non- toxic soil stabilizer or soil	
weighting agent that is effective for fugitive dust	
control, and will not increase any other	
environmental impacts including loss of	
vegetation to areas beyond where the soil	
stabilizers are being applied for dust control.	
Method of Checking Compliance	Visual
All vehicles that are used to transport solid bulk	N/A
material on public roadways and that have potential to cause visible emissions will be	
provided with a cover, or the materials will be	
sufficiently wetted and loaded onto the trucks in	
a manner to provide at least one foot of	
freeboard.	
All disturbed areas in the Project and linear	Yes
construction sites will be watered as frequently	
as necessary during grading; and after active	
construction activities will be stabilized with a	
nontoxic soil stabilizer or soil weighting agent, or alternative approved soil stabilizing methods.	
The frequency of watering can be reduced or	
eliminated during periods of precipitation.	
Method of Checking Compliance	Visual
Wind erosion control techniques (such as	Yes
windbreaks, water, chemical dust suppressants,	
and/or vegetation) will be used on all	
construction areas that may be disturbed. Any	
windbreaks installed to comply with this	
condition will remain in place until the soil is	
stabilized or permanently covered with	
vegetation.	Viewel
Method of Checking Compliance	Visual



Record: 641	
Date	2016-01-06
Form Completed by (AQCMM or Delegate)	Delegate
Delegate	Jamie Hall
Site Conditions (calm, windy) During the Day:	Weather was calm in the morning and breezy later in the day and partly cloudy. Soil was wet from overnight rain showers.
Current Construction Activities (e.g., Grading,	Crews worked on maintaining access roads, maintaining straw wattles, installing panels, driving piles,
Pile-Driving, Facility Erection, Surface Coating,	moving materials, excavating trench and backfilling. Water trucks were seen working with excavators and
Area)	graders for dust control if needed, as surface soil was already wet from overnight rain.
Grader	2 observed
Loader	1 observed
Forklift Other	15 observed
Other	Also observed 2 mini excavators, 1 crane, 1 padder, 1 track hoe operating with a spool attachment, 3 track hoes excavating, and 2 skid steers.
Water Trucks	5 observed
The main access roads through the facility to the	Yes
solar field areas will be either paved or stabilized	
using soil binders, or equivalent methods, to	
provide a stabilized surface that is similar for the	
purposes of dust control to paving, that may or	
may not include a crushed rock (gravel or similar material with fines removed) top layer, prior to	
initiating construction of the first Unit solar field.	
Delivery areas for operations materials	
(chemicals, replacement parts, etc.) will be paved	
or treated prior to taking initial deliveries.	
Method of Checking Compliance	Visual
No vehicle will exceed 10 miles per hour on	Yes
unpaved areas within the construction site, with	
the exception that vehicles may travel up to 25 miles per hour on stabilized unpaved roads as	
long as such speeds do not create visible dust	
emissions.	
Method of Checking Compliance	Visual
Visible speed limit signs will be posted at the	Yes
construction site entrances.	
Method of Checking Compliance	Visual
All construction equipment vehicle tires will be	N/A
inspected and washed as necessary to be cleaned free of dirt prior to entering off site	
paved roadways.	
Gravel ramps of at least 20 feet in length must be	N/A
provided at the tire washing/cleaning station.	
All unpaved exits from the construction site will	Yes
be graveled or treated to prevent track-out to	
public roadways.	
Method of Checking Compliance	Visual
All construction vehicles will enter the construction site through the treated entrance	Yes
roadways, unless an alternative route has been	
submitted to and approved by the CPM and BLM	
Authorized Officer.	
Method of Checking Compliance	Visual
Construction areas adjacent to any paved	Yes
roadway below the grade of the surrounding	
construction area or otherwise directly impacted	
by sediment from site drainage will be provided with sandbags or other equivalently effective	
measures to prevent run-off to roadways	
Method of Checking Compliance	Visual
All paved roads within the construction site will	Yes
be swept daily or as needed (less during periods	
of precipitation) on days when construction	
activity occurs to prevent the accumulation of	
dirt and debris.	Viscosi
Method of Checking Compliance	Visual
At least the first 500 feet of any paved public roadway exiting the construction site or exiting	Yes
other unpaved roads en route from the	



CREATOR OF KERATA TECHNOLOGY	LD DATA KLI OKT
construction site or construction staging areas will be swept as needed	
Method of Checking Compliance	Visual
All soil storage piles and disturbed areas that remain inactive for longer than 10 days will be covered, or will be treated with appropriate dust suppressant compounds.	Yes
Method of Checking Compliance	Visual
All unpaved construction roads and unpaved operation and maintenance site roads will be stabilized with a non- toxic soil stabilizer or soil weighting agent that is effective for fugitive dust control, and will not increase any other environmental impacts including loss of vegetation to areas beyond where the soil stabilizers are being applied for dust control.	Yes
Method of Checking Compliance	Visual
All vehicles that are used to transport solid bulk material on public roadways and that have potential to cause visible emissions will be provided with a cover, or the materials will be sufficiently wetted and loaded onto the trucks in a manner to provide at least one foot of freeboard.	N/A
All disturbed areas in the Project and linear	Yes
construction sites will be watered as frequently as necessary during grading; and after active construction activities will be stabilized with a nontoxic soil stabilizer or soil weighting agent, or alternative approved soil stabilizing methods. The frequency of watering can be reduced or eliminated during periods of precipitation.	
Method of Checking Compliance	Visual
Wind erosion control techniques (such as windbreaks, water, chemical dust suppressants, and/or vegetation) will be used on all construction areas that may be disturbed. Any windbreaks installed to comply with this condition will remain in place until the soil is stabilized or permanently covered with vegetation.	Yes
Method of Checking Compliance	Visual
3	****



Record: 644	
Date	2016-01-07
Form Completed by (AQCMM or Delegate)	Delegate
Delegate	Jamie Hall
Site Conditions (calm, windy) During the Day:	Breezy, cloudy, soil wet from overnight showers.
Current Construction Activities (e.g., Grading, Pile-Driving, Facility Erection, Surface Coating, Area)	Crews worked to drive piles, drill holes, maintain roads, excavate trenches, backfill trenches, install panels, and move materials. Water trucks worked with track hoes on trench excavation to apply water if needed. Ground was wet from overnight rain showers.
Grader	1 observed
Loader	
Forklift	21 observed
Other	Also observed 1 mini excavator, 5 pile drivers, 3 track hoes, 1 track hoe with spool attachment, 1 padder, 1
	roller, and 1 drill operating during inspection.
Water Trucks	4 observed
The main access roads through the facility to the solar field areas will be either paved or stabilized using soil binders, or equivalent methods, to provide a stabilized surface that is similar for the	Yes
purposes of dust control to paving, that may or	
may not include a crushed rock (gravel or similar	
material with fines removed) top layer, prior to	
initiating construction of the first Unit solar field. Delivery areas for operations materials	
(chemicals, replacement parts, etc.) will be paved	
or treated prior to taking initial deliveries.	
Method of Checking Compliance	Visual
No vehicle will exceed 10 miles per hour on	Yes
unpaved areas within the construction site, with the exception that vehicles may travel up to 25	
miles per hour on stabilized unpaved roads as	
long as such speeds do not create visible dust	
emissions.	
Method of Checking Compliance	Visual
Visible speed limit signs will be posted at the	Yes
Construction site entrances.	Visual
Method of Checking Compliance All construction equipment vehicle tires will be	N/A
inspected and washed as necessary to be cleaned free of dirt prior to entering off site paved roadways.	
Gravel ramps of at least 20 feet in length must be	N/A
provided at the tire washing/cleaning station. All unpaved exits from the construction site will	Yes
be graveled or treated to prevent track-out to public roadways.	765
Method of Checking Compliance	Visual
All construction vehicles will enter the	Yes
construction site through the treated entrance roadways, unless an alternative route has been submitted to and approved by the CPM and BLM Authorized Officer.	
Method of Checking Compliance	Visual
Construction areas adjacent to any paved	Yes
roadway below the grade of the surrounding	
construction area or otherwise directly impacted by sediment from site drainage will be provided	
with sandbags or other equivalently effective	
measures to prevent run-off to roadways	
Method of Checking Compliance	Visual
Method of Checking Compliance	Visual
At least the first 500 feet of any paved public roadway exiting the construction site or exiting	Yes
other unpaved roads en route from the	
construction site or construction staging areas	
will be swept as needed	
Method of Checking Compliance	Visual
All soil storage piles and disturbed areas that	Yes
remain inactive for longer than 10 days will be	
covered, or will be treated with appropriate dust	



CREATOR OF REPORT FEEDINGS	
suppressant compounds.	
Method of Checking Compliance	Visual
All unpaved construction roads and unpaved	Yes
operation and maintenance site roads will be	
stabilized with a non- toxic soil stabilizer or soil	
weighting agent that is effective for fugitive dust	
control, and will not increase any other	
environmental impacts including loss of	
vegetation to areas beyond where the soil	
stabilizers are being applied for dust control.	
Method of Checking Compliance	Visual
All vehicles that are used to transport solid bulk	N/A
material on public roadways and that have	
potential to cause visible emissions will be	
provided with a cover, or the materials will be	
sufficiently wetted and loaded onto the trucks in	
a manner to provide at least one foot of	
freeboard.	
All disturbed areas in the Project and linear	Yes
construction sites will be watered as frequently	
as necessary during grading; and after active construction activities will be stabilized with a	
nontoxic soil stabilizer or soil weighting agent,	
or alternative approved soil stabilizing methods.	
The frequency of watering can be reduced or	
eliminated during periods of precipitation.	
Method of Checking Compliance	Visual
Wind erosion control techniques (such as	Yes
windbreaks, water, chemical dust suppressants,	160
and/or vegetation) will be used on all	
construction areas that may be disturbed. Any	
windbreaks installed to comply with this	
condition will remain in place until the soil is	
stabilized or permanently covered with	
vegetation.	
Method of Checking Compliance	Visual



	Record: 650
Date	2016-01-11
Form Completed by (AQCMM or Delegate)	Delegate
Delegate	Jamie Hall
Site Conditions (calm, windy) During the Day:	It was sunny with some wind today.
Current Construction Activities (e.g., Grading,	Crews worked to install panels, move materials, excavate and backfill trenches, drive piles and drill holes for
Pile-Driving, Facility Erection, Surface Coating,	pile driving. Water trucks worked primarily with graders and track hoes to keep dust down during earth moving activities.
Area) Grader	2 observed
Forklift	23 observed
Other	Also observed 3 track hoes, 1 track hoe with spool attachment, 5 pile drivers, 2 mini excavators, 1 roller, 1
	skid steer, 1 padder and 1 drill operating during inspection.
Water Trucks	5 observed
The main access roads through the facility to the	Yes
solar field areas will be either paved or stabilized using soil binders, or equivalent methods, to	
provide a stabilized surface that is similar for the	
purposes of dust control to paving, that may or	
may not include a crushed rock (gravel or similar	
material with fines removed) top layer, prior to	
initiating construction of the first Unit solar field. Delivery areas for operations materials	
(chemicals, replacement parts, etc.) will be paved	
or treated prior to taking initial deliveries.	
Method of Checking Compliance	Visual
No vehicle will exceed 10 miles per hour on	Yes
unpaved areas within the construction site, with	
the exception that vehicles may travel up to 25 miles per hour on stabilized unpaved roads as	
long as such speeds do not create visible dust	
emissions.	
Method of Checking Compliance	Visual
Visible speed limit signs will be posted at the	Yes
construction site entrances.	Visual
Method of Checking Compliance All construction equipment vehicle tires will be	N/A
inspected and washed as necessary to be	
cleaned free of dirt prior to entering off site	
paved roadways.	
Gravel ramps of at least 20 feet in length must be provided at the tire washing/cleaning station.	N/A
All unpayed exits from the construction site will	Yes
be graveled or treated to prevent track-out to	
public roadways.	
Method of Checking Compliance	Visual
All construction vehicles will enter the	Yes
construction site through the treated entrance roadways, unless an alternative route has been	
submitted to and approved by the CPM and BLM	
Authorized Officer.	
Method of Checking Compliance	Visual
Construction areas adjacent to any paved roadway below the grade of the surrounding	Yes
construction area or otherwise directly impacted	
by sediment from site drainage will be provided	
with sandbags or other equivalently effective	
measures to prevent run-off to roadways	Visual
Method of Checking Compliance All paved roads within the construction site will	Visual Yes
be swept daily or as needed (less during periods	100
of precipitation) on days when construction	
activity occurs to prevent the accumulation of	
dirt and debris.	
Method of Checking Compliance	Visual
At least the first 500 feet of any paved public roadway exiting the construction site or exiting	Yes
other unpaved roads en route from the	
construction site or construction staging areas	
will be swept as needed	



CREATOR OF RERATA TECHNOLOGI	LD DATA REFORM
Method of Checking Compliance	Visual
All soil storage piles and disturbed areas that	Yes
remain inactive for longer than 10 days will be	
covered, or will be treated with appropriate dust	
suppressant compounds.	
Method of Checking Compliance	Visual
All unpaved construction roads and unpaved	Yes
operation and maintenance site roads will be	
stabilized with a non- toxic soil stabilizer or soil	
weighting agent that is effective for fugitive dust	
control, and will not increase any other	
environmental impacts including loss of	
vegetation to areas beyond where the soil	
stabilizers are being applied for dust control.	Manage
Method of Checking Compliance	Visual
All vehicles that are used to transport solid bulk	N/A
material on public roadways and that have potential to cause visible emissions will be	
provided with a cover, or the materials will be	
sufficiently wetted and loaded onto the trucks in	
a manner to provide at least one foot of	
freeboard.	
All disturbed areas in the Project and linear	Yes
construction sites will be watered as frequently	
as necessary during grading; and after active	
construction activities will be stabilized with a	
nontoxic soil stabilizer or soil weighting agent,	
or alternative approved soil stabilizing methods.	
The frequency of watering can be reduced or	
eliminated during periods of precipitation.	
Method of Checking Compliance	Visual
Wind erosion control techniques (such as	Yes
windbreaks, water, chemical dust suppressants,	
and/or vegetation) will be used on all	
construction areas that may be disturbed. Any	
windbreaks installed to comply with this condition will remain in place until the soil is	
stabilized or permanently covered with	
vegetation.	
	Visual
Method of Checking Compliance	visuai



	2040.04.40
Form Completed by (AQCMM or Delegate)	2016-01-12
	Delegate
Delegate	Jamie Hall
Site Conditions (calm, windy) During the Day:	Weather was sunny and breezy.
	Observed crews grading to maintain roads and yards, installing panels, pre-drilling for piles, pile driving,
Pile-Driving, Facility Erection, Surface Coating,	excavating and backfilling trenches and moving materials. Water trucks watered down travel lanes and worked in tandem with earth-moving equipment to control dust.
•	2 observed
Forklift	22 observed
Other	Also observed 3 track hoes, 1 track hoe working with a spool attachment, 2 cranes, 3 skid steers, 1 roller, 1
	mini excavator, 1 padder, and 1 drill operating at time of inspection.
Water Trucks	~7 observed
The main access roads through the facility to the solar field areas will be either paved or stabilized using soil binders, or equivalent methods, to provide a stabilized surface that is similar for the purposes of dust control to paving, that may or may not include a crushed rock (gravel or similar material with fines removed) top layer, prior to	Yes
initiating construction of the first Unit solar field. Delivery areas for operations materials (chemicals, replacement parts, etc.) will be paved or treated prior to taking initial deliveries.	
	Visual
	Yes
unpaved areas within the construction site, with	
the exception that vehicles may travel up to 25	
miles per hour on stabilized unpaved roads as	
long as such speeds do not create visible dust emissions.	
	Visual
	Yes
construction site entrances.	100
	Visual
• .	N/A
inspected and washed as necessary to be cleaned free of dirt prior to entering off site paved roadways.	
Gravel ramps of at least 20 feet in length must be provided at the tire washing/cleaning station.	N/A
	Yes
be graveled or treated to prevent track-out to public roadways.	
	Yes
construction site through the treated entrance roadways, unless an alternative route has been submitted to and approved by the CPM and BLM Authorized Officer.	
5 .	Visual
Construction areas adjacent to any paved roadway below the grade of the surrounding construction area or otherwise directly impacted by sediment from site drainage will be provided with sandbags or other equivalently effective measures to prevent run-off to roadways	Yes
	Visual
	Yes
be swept daily or as needed (less during periods of precipitation) on days when construction activity occurs to prevent the accumulation of dirt and debris.	
3	Visual
At least the first 500 feet of any paved public roadway exiting the construction site or exiting other unpaved roads en route from the construction site or construction staging areas will be swept as needed	Yes
	Visual



the state of the s	
All soil storage piles and disturbed areas that remain inactive for longer than 10 days will be covered, or will be treated with appropriate dust	Yes
suppressant compounds.	
Method of Checking Compliance	Visual
All unpaved construction roads and unpaved	Yes
operation and maintenance site roads will be	760
stabilized with a non- toxic soil stabilizer or soil	
weighting agent that is effective for fugitive dust	
control, and will not increase any other	
environmental impacts including loss of	
vegetation to areas beyond where the soil	
stabilizers are being applied for dust control.	
Method of Checking Compliance	Visual
All vehicles that are used to transport solid bulk	N/A
material on public roadways and that have potential to cause visible emissions will be	
provided with a cover, or the materials will be	
sufficiently wetted and loaded onto the trucks in	
a manner to provide at least one foot of	
freeboard.	
All disturbed areas in the Project and linear	Yes
construction sites will be watered as frequently	
as necessary during grading; and after active	
construction activities will be stabilized with a	
nontoxic soil stabilizer or soil weighting agent, or alternative approved soil stabilizing methods.	
The frequency of watering can be reduced or	
eliminated during periods of precipitation.	
Method of Checking Compliance	Visual
Wind erosion control techniques (such as	Yes
windbreaks, water, chemical dust suppressants,	
and/or vegetation) will be used on all	
construction areas that may be disturbed. Any	
windbreaks installed to comply with this	
condition will remain in place until the soil is	
stabilized or permanently covered with	
vegetation.	Viewel
Method of Checking Compliance	Visual



Date Delegate Delegate Site Conditions (calm, windy) During the Day. Current Construction Activities (e.g., Grading, Deleving, Feeting, Surface Costing, Area) Ple-Driving, Facility Frection, Surface Costing, Area Ple-Driving, Facility Frection, Surface Costing, Surface Costing, Area Ple-Driving, Facility Frection, Surface Costing, Surface Cos		Record: 656
Seleconditions (calm, windy) During the Day:	Date	2016-01-13
Sia Conditions (calm, windy) During the Day: Current Construction Activities (e.g., Grading, Pile-Driving, Facility Erection, Surface Coating, Area) Grader Grader Grader 2 observed Forkilft 9 observed Other Also observed 3 truch to with real carrier, 3 skid stears, 1 roller, 1 drill, 1 padder, 2 min Associated and 5 pile drivers operating during inspection. The main access roads through the facility to Problems with earth-moving equipment doubter and the purposes of dust control and also applied vater to active travel larines. The main access roads through the facility to Problems with earth-moving equipment doubter and the purposes of dust control of basin similar for the purposes of dust control to paving, that may or may not include a cursade road (graved or similar material with fines removed) top layer, prior to initiating construction of the first this solar field. Chemicals, replacement parts, etc.) will be paved or treated prior to taking initial deliveries. Method of Checking Compliance Al construction sequipment whicle three will be pasted at the construction site entrances. Method of Checking Compliance Al construction sequipment whicle three will be pasted at the construction site entrances. Method of Checking Compliance Al construction sequipment whicle three will be pasted at the construction sequipment whicle three will be pasted at the construction site entrances. Method of Checking Compliance Al construction vehicles will enter the construction site or arting off site paved roadways. Al construction reas an alternative roadways unless an alternative ro	Form Completed by (AQCMM or Delegate)	Delegate
Current Construction Activities (e.g., Grading, Ire-Driving, Facility Frection, Surface Coating, Area) Pile-Driving, Facility Erection, Surface Coating, Area Corder 2 observed PortRIII 3 observed 19 observed		Jamie Hall
Pile-Driving, Facility Erection, Surface Coating, Aras) Asyng wire, installing panels, and road maintenance. Wide trucks worked with earth-moving equipment of account and also applied water to accive travel lanes.	Site Conditions (calm, windy) During the Day:	Calm, sunny
Grader Other Other Also observed of technicals, replacement parts of the provided at the time and the p	Pile-Driving, Facility Erection, Surface Coating,	laying wire, installing panels, and road maintenance. Water trucks worked with earth-moving equipment for
Pockered Also observed A	,	
Also observed 3 track hoe with neel carrier, 3 skid steers, 1 roller, 1 chill, 1 padder, 2 mini executions, and 5 pile drivers operating during inspection. Yes		
Water Trucks The main access roads through the facility to the solar field areas will be either pade of stabilized using soil binders, or equivalent methods, to provide a stabilized surface that is similar for the purposes of dust control to paving, that may or may not include a crushed rock (graved or simillar material with fines removed) top layer, prior to initiating construction of the first that solar field, (chemicals, replacement parts, etc.) will be paved or treated prior to taking initial deliveries. Method of Checking Compliance Visible speed limit signs will be posted at the construction site entrances. Method of Checking Compliance Visible speed limit signs will be posted at the construction site entrances. Method of Checking Compliance Visible speed limit signs will be posted at the construction site entrances. Method of Checking Compliance Visible speed limit signs will be posted at the construction site entrances. Method of Checking Compliance Visible speed in the speed so not created prior to entering off site provided at the intrances. Method of Checking Compliance Visible speed in the speed speed in the speed s		
Water Trucks To main access roads through the facility to the solar field areas will be either paved or stabilized using soil binders, or equivalent methods, to provide a stabilized surface that is similar for the purposes of dust control to paving, that may or may not include a crushed rock (gravel or similar material with fines removed) to player, prior to initiating construction of the first Unit solar field. Delivery areas for operations materials (chemicals, replacement parts, etc.) will be paved or treated prior to laking initial deliveries. Wethod of Checking Compliance Wisual Wisual Visual Visual Visual Visual Visual All construction equipment vehicle tires will be inspected and washed as necessary to be cleaned free of elit prior to entering off site paved roadways. All unpaved exits from the construction site will be graveled or the treated to prevent track-out to public roadways. All construction vehicles will enter the construction sets through the treated entrance roadways, unless an alternative route has been submitted to and approved by the CPM and BLM. Authorized Officer. Wethod of Checking Compliance All construction of approved by the CPM and BLM. Authorized Officer. Visual Ves Ves Visual Visu		
solar field areas will be either paved or stabilized using soil binders, or equivalent methods, to provide a stabilized surface that is similar for the purpose of dust control to paving, that may or may not include a crushed rock (gravel or similar material with fines removed) top layer, prior to initiating construction of the first Unit solar field. Delivery areas for operations materials (chemicals, replacement parts, etc.) will be paved or treated prior to taking initial deliveries. Method of Checking Compliance Visual Vis	Water Trucks	
Chemicals, replacement parts, etc.) will be paved or treated prior to taking initial deliveries.	solar field areas will be either paved or stabilized using soil binders, or equivalent methods, to provide a stabilized surface that is similar for the purposes of dust control to paving, that may or may not include a crushed rock (gravel or similar material with fines removed) top layer, prior to initiating construction of the first Unit solar field.	Yes
No vehicle will exceed 10 miles per hour on unpawed areas within the construction site, with the exception that vehicles may travel up to 25 miles per hour on stabilized unpawed roads as long as such speeds do not create visible dust emissions. Wethod of Checking Compliance Visual Visible speed limit signs will be posted at the construction site entrances. Method of Checking Compliance All construction equipment vehicle tires will be inspected and washed as necessary to be cleaned free of dirt prior to entering off site paved roadways. Gravel ramps of at least 20 feet in length must be provided at the tire washing/cleaning station. All unpawed exits from the construction site will be graveled or treated to prevent track-out to public roadways. Method of Checking Compliance All construction vehicles will enter the construction site through the treated entrance roadways, unless an alternative route has been submitted to and approved by the CPM and BLM Authorized Officer. Method of Checking compliance Visual Method of Checking compliance Visual Wes Visual Method of Checking compliance Visual Method of Checking compliance All construction area or otherwise directly impacted by sediment from site drainage will be provided with sandbags or other equivalently effective measures to prevent run-off to roadways Method of Checking Compliance Method of Checking compliance All paved roads within the construction site will be swept daily or as needed (less during periods of precipitation) on days when construction activity occurs to prevent the accumulation of dirt and debris. Method of Checking Compliance Method of Checking Compliance All paved roads within the construction site will be swept daily or as needed (less during periods of precipitation) on days when construction activity occurs to prevent the accumulation of dirt and debris.	(chemicals, replacement parts, etc.) will be paved	
unpaved areas within the construction site, with the exception that vehicles may travel up to 25 miles per hour on stabilized unpaved roads as long as such speeds do not create visible dust emissions. Method of Checking Compliance Visual All construction site entrances. All construction equipment vehicle tires will be inspected and washed as necessary to be cleaned free of dirt prior to entering off site paved roadways. All unpaved exits from the construction site will be graveled or treated to prevent track-out to public roadways. All unpaved exits from the construction site will be graveled or treated to prevent track-out to public roadways, unless an alternative route has been submitted to and approved by the CPM and BLM Authorized Officer. Method of Checking Compliance Visual Visual		
Iong as such speeds do not create visible dust emissions. Method of Checking Compliance Visual Visible speed limit signs will be posted at the construction site entrances. Method of Checking Compliance All construction equipment vehicle tires will be inspected and washed as necessary to be cleaned free of dirt prior to entering off site paved roadways. Gravel ramps of at least 20 feet in length must be provided at the tire washing/cleaning station. All unpaved exits from the construction site will be graveled or treated to prevent track-out to public roadways. Method of Checking Compliance All construction vehicles will enter the construction site through the treated entrance roadways, unless an alternative route has been submitted to and approved by the CPM and BLM Authorized Officer. Method of Checking Compliance Construction areas adjacent to any paved roadway below the grade of the surrounding construction area or otherwise directly impacted by sediment from site drainage will be provided with sandhags or other equivalently effective measures to prevent run-off to roadways. Method of Checking Compliance All paved roads within the construction site will be swept daily or as needed (less during periods of precipitation) on days when construction activity occurs to prevent the accumulation of dirt and debris. Method of Checking Compliance Visual Yes Visual Yes Visual Yes Visual Yes Visual Yes Visual Yes	unpaved areas within the construction site, with	Yes
Method of Checking Compliance Visual Yes	long as such speeds do not create visible dust	
Visible speed limit signs will be posted at the construction site entrances. Method of Checking Compliance All construction equipment vehicle tires will be cleaned free of dirt prior to entering off site paved roadways. All unpaved exits from the construction site will be graveled or treated to prevent track-out to public roadways. All unpaved exits from the construction site will be graveled or freated to prevent track-out to public roadways. All construction vehicles will enter the construction site through the treated entrance roadways, unless an alternative route has been submitted to and approved by the CPM and BLM Authorized Officer. Method of Checking Compliance Construction areas adjacent to any paved roadway below the grade of the surrounding construction area or otherwise directly impacted by sediment from site driange will be provided with sandbags or other equivalently effective measures to prevent run-off to roadways Method of Checking Compliance All paved roads within the construction site will be swept daily or as needed (less during periods of precipitation) on days when construction activity occurs to prevent the accumulation of dirt and debris. Method of Checking Compliance At least the first 500 feet of any paved public roadway exiting the construction site or exiting		Visual
Construction site entrances. Method of Checking Compliance All construction equipment vehicle tires will be inspected and washed as necessary to be cleaned free of dirt prior to entering off site paved roadways. Gravel ramps of at least 20 feet in length must be provided at the tire washing/cleaning station. All unpaved exits from the construction site will be graveled or treated to prevent track-out to public roadways. Method of Checking Compliance All construction vehicles will enter the construction site through the treated entrance roadways, unless an alternative route has been submitted to and approved by the CPM and BLM Authorized Officer. Method of Checking Compliance Method of Checking Compliance Method of Checking Compliance Visual Ves Ves Ves Visual Ves Ves Visual Ves Ves Ves Visual Ves Ves Ves Ves Ves Ves Ves Ve		
All construction equipment vehicle tires will be inspected and washed as necessary to be cleaned free of dirt prior to entering off site paved roadways. Gravel ramps of at least 20 feet in length must be provided at the tire washing/cleaning station. All unpaved exits from the construction site will be graveled or treated to prevent track-out to public roadways. Method of Checking Compliance All construction vehicles will enter the construction site through the treated entrance roadways, unless an alternative route has been submitted to and approved by the CPM and BLM Authorized Officer. Method of Checking Compliance Construction areas adjacent to any paved roadway below the grade of the surrounding construction area or otherwise directly impacted by sediment from site drainage will be provided with sandbags or other equivalently effective measures to prevent run-off to roadways Method of Checking Compliance Visual Ves Visual Yes Method of Checking Compliance Visual Yes	construction site entrances.	
inspected and washed as necessary to be cleaned free of ditr prior to entering off site paved roadways. Gravel ramps of at least 20 feet in length must be provided at the tire washing/cleaning station. All unpaved exits from the construction site will be graveled or treated to prevent track-out to public roadways. Method of Checking Compliance All construction vehicles will enter the construction site through the treated entrance roadways, unless an alternative route has been submitted to and approved by the CPM and BLM Authorized Officer. Method of Checking Compliance Construction areas adjacent to any paved roadway below the grade of the surrounding construction area or otherwise directly impacted by sediment from site drainage will be provided with sandbags or other equivalently effective measures to prevent run-off to roadways Method of Checking Compliance All paved roads within the construction site will be swept daily or as needed (less during periods of precipitation) on days when construction activity occurs to prevent the accumulation of dirt and debris. Method of Checking Compliance At least the first 500 feet of any paved public roadway exiting the construction site or exiting Visual At least the first 500 feet of any paved public roadway exiting the construction site or exiting	Method of Checking Compliance	Visual
Gravel ramps of at least 20 feet in length must be provided at the tire washing/cleaning station. All unpaved exits from the construction site will be graveled or treated to prevent track-out to public roadways. Method of Checking Compliance Visual All construction vehicles will enter the construction site through the treated entrance roadways, unless an alternative route has been submitted to and approved by the CPM and BLM Authorized Officer. Method of Checking Compliance Visual Construction areas adjacent to any paved roadway below the grade of the surrounding construction area or otherwise directly impacted by sediment from site drainage will be provided with sandbags or other equivalently effective measures to prevent run-off to roadways Method of Checking Compliance Visual All paved roads within the construction site will be swept daily or as needed (less during periods of precipitation) on days when construction activity occurs to prevent the accumulation of dirt and debris. Method of Checking Compliance Visual At least the first 500 feet of any paved public vesture of the construction site or exiting the construction sit	inspected and washed as necessary to be cleaned free of dirt prior to entering off site	N/A
All unpaved exits from the construction site will be graveled or treated to prevent track-out to public roadways. Method of Checking Compliance Visual All construction vehicles will enter the construction site through the treated entrance roadways, unless an alternative route has been submitted to and approved by the CPM and BLM Authorized Officer. Method of Checking Compliance Visual Construction areas adjacent to any paved roadway below the grade of the surrounding construction area or otherwise directly impacted by sediment from site drainage will be provided with sandbags or other equivalently effective measures to prevent run-off to roadways Method of Checking Compliance Visual All paved roads within the construction site will be swept daily or as needed (less during periods of precipitation) on days when construction activity occurs to prevent the accumulation of dirt and debris. Method of Checking Compliance Visual All teast the first 500 feet of any paved public roadway exiting the construction site or exiting	Gravel ramps of at least 20 feet in length must be	N/A
Method of Checking Compliance All construction vehicles will enter the construction site through the treated entrance roadways, unless an alternative route has been submitted to and approved by the CPM and BLM Authorized Officer. Method of Checking Compliance Construction areas adjacent to any paved roadway below the grade of the surrounding construction area or otherwise directly impacted by sediment from site drainage will be provided with sandbags or other equivalently effective measures to prevent run-off to roadways Method of Checking Compliance All paved roads within the construction site will be swept daily or as needed (less during periods of precipitation) on days when construction activity occurs to prevent the accumulation of dirt and debris. Method of Checking Compliance Visual Yes Yes Yes Yes Yes Yes Yes Ye	be graveled or treated to prevent track-out to	Yes
All construction vehicles will enter the construction site through the treated entrance roadways, unless an alternative route has been submitted to and approved by the CPM and BLM Authorized Officer. Method of Checking Compliance Construction areas adjacent to any paved roadway below the grade of the surrounding construction area or otherwise directly impacted by sediment from site drainage will be provided with sandbags or other equivalently effective measures to prevent run-off to roadways Method of Checking Compliance All paved roads within the construction site will be swept daily or as needed (less during periods of precipitation) on days when construction activity occurs to prevent the accumulation of dirt and debris. Method of Checking Compliance At least the first 500 feet of any paved public roadway exiting the construction site or exiting		Visual
construction site through the treated entrance roadways, unless an alternative route has been submitted to and approved by the CPM and BLM Authorized Officer. Method of Checking Compliance Construction areas adjacent to any paved roadway below the grade of the surrounding construction area or otherwise directly impacted by sediment from site drainage will be provided with sandbags or other equivalently effective measures to prevent run-off to roadways Method of Checking Compliance All paved roads within the construction site will be swept daily or as needed (less during periods of precipitation) on days when construction activity occurs to prevent the accumulation of dirt and debris. Method of Checking Compliance At least the first 500 feet of any paved public roadway exiting the construction site or exiting		
Construction areas adjacent to any paved roadway below the grade of the surrounding construction area or otherwise directly impacted by sediment from site drainage will be provided with sandbags or other equivalently effective measures to prevent run-off to roadways Method of Checking Compliance All paved roads within the construction site will be swept daily or as needed (less during periods of precipitation) on days when construction activity occurs to prevent the accumulation of dirt and debris. Method of Checking Compliance At least the first 500 feet of any paved public roadway exiting the construction site or exiting	construction site through the treated entrance roadways, unless an alternative route has been submitted to and approved by the CPM and BLM	
Construction areas adjacent to any paved roadway below the grade of the surrounding construction area or otherwise directly impacted by sediment from site drainage will be provided with sandbags or other equivalently effective measures to prevent run-off to roadways Method of Checking Compliance All paved roads within the construction site will be swept daily or as needed (less during periods of precipitation) on days when construction activity occurs to prevent the accumulation of dirt and debris. Method of Checking Compliance At least the first 500 feet of any paved public roadway exiting the construction site or exiting		Visual
Method of Checking Compliance All paved roads within the construction site will be swept daily or as needed (less during periods of precipitation) on days when construction activity occurs to prevent the accumulation of dirt and debris. Method of Checking Compliance At least the first 500 feet of any paved public roadway exiting the construction site or exiting	roadway below the grade of the surrounding construction area or otherwise directly impacted by sediment from site drainage will be provided with sandbags or other equivalently effective	Yes
be swept daily or as needed (less during periods of precipitation) on days when construction activity occurs to prevent the accumulation of dirt and debris. Method of Checking Compliance At least the first 500 feet of any paved public roadway exiting the construction site or exiting		Visual
At least the first 500 feet of any paved public roadway exiting the construction site or exiting	All paved roads within the construction site will be swept daily or as needed (less during periods of precipitation) on days when construction activity occurs to prevent the accumulation of	Yes
roadway exiting the construction site or exiting		
construction site or construction staging areas will be swept as needed	roadway exiting the construction site or exiting other unpaved roads en route from the construction site or construction staging areas	Yes



CREATOR OF RERATA TECHNOLOGI	LD DATA REFORM
Method of Checking Compliance	Visual
All soil storage piles and disturbed areas that	Yes
remain inactive for longer than 10 days will be	
covered, or will be treated with appropriate dust	
suppressant compounds.	
Method of Checking Compliance	Visual
All unpaved construction roads and unpaved	Yes
operation and maintenance site roads will be	
stabilized with a non- toxic soil stabilizer or soil	
weighting agent that is effective for fugitive dust	
control, and will not increase any other	
environmental impacts including loss of	
vegetation to areas beyond where the soil	
stabilizers are being applied for dust control.	Manage
Method of Checking Compliance	Visual
All vehicles that are used to transport solid bulk	N/A
material on public roadways and that have potential to cause visible emissions will be	
provided with a cover, or the materials will be	
sufficiently wetted and loaded onto the trucks in	
a manner to provide at least one foot of	
freeboard.	
All disturbed areas in the Project and linear	Yes
construction sites will be watered as frequently	
as necessary during grading; and after active	
construction activities will be stabilized with a	
nontoxic soil stabilizer or soil weighting agent,	
or alternative approved soil stabilizing methods.	
The frequency of watering can be reduced or	
eliminated during periods of precipitation.	
Method of Checking Compliance	Visual
Wind erosion control techniques (such as	Yes
windbreaks, water, chemical dust suppressants,	
and/or vegetation) will be used on all	
construction areas that may be disturbed. Any	
windbreaks installed to comply with this condition will remain in place until the soil is	
stabilized or permanently covered with	
vegetation.	
	Visual
Method of Checking Compliance	visuai



	Record: 659
Date	2016-01-14
Form Completed by (AQCMM or Delegate)	Delegate
Delegate	Jamie Hall
Site Conditions (calm, windy) During the Day:	Calm, sunny
Current Construction Activities (e.g., Grading,	Observed crews excavating and backfilling trenches, drilling and installing piles, moving materials and
Pile-Driving, Facility Erection, Surface Coating, Area)	installing panels. Water trucks wet down travel lanes and work areas where ground disturbance was occurring.
Grader	1 observed
Forklift	21 observed
Other	
other	Also observed 2 mini excavators, 2 skid steers, 1 roller, 1 padder, 1 drill, 5 pile drivers, 3 track hoes, and 1
Water Trucks	track hoe with reel carrier operating during inspection. 6 observed
The main access roads through the facility to the	Yes
solar field areas will be either paved or stabilized using soil binders, or equivalent methods, to	165
provide a stabilized surface that is similar for the purposes of dust control to paving, that may or	
may not include a crushed rock (gravel or similar	
material with fines removed) top layer, prior to	
initiating construction of the first Unit solar field.	
Delivery areas for operations materials	
(chemicals, replacement parts, etc.) will be paved	
or treated prior to taking initial deliveries.	
Method of Checking Compliance	Visual
No vehicle will exceed 10 miles per hour on	Yes
unpaved areas within the construction site, with	
the exception that vehicles may travel up to 25	
miles per hour on stabilized unpaved roads as	
long as such speeds do not create visible dust	
emissions.	
Method of Checking Compliance	Visual
Visible speed limit signs will be posted at the	Yes
construction site entrances.	
Method of Checking Compliance	Visual
All construction equipment vehicle tires will be	N/A
inspected and washed as necessary to be	
cleaned free of dirt prior to entering off site	
paved roadways.	
Method of Checking Compliance	
Gravel ramps of at least 20 feet in length must be	N/A
provided at the tire washing/cleaning station.	
All unpaved exits from the construction site will	Yes
be graveled or treated to prevent track-out to	
public roadways.	
Method of Checking Compliance	Visual
All construction vehicles will enter the	Yes
construction site through the treated entrance	
roadways, unless an alternative route has been submitted to and approved by the CPM and BLM Authorized Officer.	
Method of Checking Compliance	Visual
Construction areas adjacent to any paved	Yes
roadway below the grade of the surrounding	
construction area or otherwise directly impacted	
by sediment from site drainage will be provided	
with sandbags or other equivalently effective	
measures to prevent run-off to roadways	
Method of Checking Compliance	Visual
All paved roads within the construction site will	Yes
be swept daily or as needed (less during periods	
of precipitation) on days when construction	
activity occurs to prevent the accumulation of	
dirt and debris.	
Method of Checking Compliance	Visual
At least the first 500 feet of any paved public	Yes
roadway exiting the construction site or exiting	
roadway exiting the construction site or exiting other unpaved roads en route from the	



CREATOR OF RERAIA TECHNOLOGY	LED DATA RELIGINI
will be swept as needed	
Method of Checking Compliance	Visual
All soil storage piles and disturbed areas that remain inactive for longer than 10 days will be covered, or will be treated with appropriate dust suppressant compounds.	Yes
Method of Checking Compliance	Visual
All unpaved construction roads and unpaved operation and maintenance site roads will be stabilized with a non- toxic soil stabilizer or soil weighting agent that is effective for fugitive dust control, and will not increase any other environmental impacts including loss of vegetation to areas beyond where the soil stabilizers are being applied for dust control.	Yes
Method of Checking Compliance	Visual
All vehicles that are used to transport solid bulk material on public roadways and that have potential to cause visible emissions will be provided with a cover, or the materials will be sufficiently wetted and loaded onto the trucks in a manner to provide at least one foot of freeboard.	N/A
All disturbed areas in the Project and linear construction sites will be watered as frequently as necessary during grading; and after active construction activities will be stabilized with a nontoxic soil stabilizer or soil weighting agent, or alternative approved soil stabilizing methods. The frequency of watering can be reduced or eliminated during periods of precipitation.	Yes
Method of Checking Compliance	Visual
Wind erosion control techniques (such as windbreaks, water, chemical dust suppressants, and/or vegetation) will be used on all construction areas that may be disturbed. Any windbreaks installed to comply with this condition will remain in place until the soil is stabilized or permanently covered with vegetation.	Yes
Method of Checking Compliance	Visual



Record: 662	
Date	2016-01-15
Form Completed by (AQCMM or Delegate)	Delegate
Delegate	Jamie Hall
Site Conditions (calm, windy) During the Day:	Calm to breezy, partly cloudy
Current Construction Activities (e.g., Grading,	Crews conducted electrical work and other miscellaneous tasks with pickups and buggies. Pre-drilling for
Pile-Driving, Facility Erection, Surface Coating,	pile driving was also being conducted and some materials were being moved by forklifts.
Area)	
Forklift	Observed two forklifts operating.
Other	Observed two drills operating.
The main access roads through the facility to the	Yes
solar field areas will be either paved or stabilized using soil binders, or equivalent methods, to	
provide a stabilized surface that is similar for the	
purposes of dust control to paving, that may or	
may not include a crushed rock (gravel or similar	
material with fines removed) top layer, prior to	
initiating construction of the first Unit solar field.	
Delivery areas for operations materials	
(chemicals, replacement parts, etc.) will be paved	
or treated prior to taking initial deliveries. Method of Checking Compliance	Visual
No vehicle will exceed 10 miles per hour on	Yes
unpaved areas within the construction site, with	100
the exception that vehicles may travel up to 25	
miles per hour on stabilized unpaved roads as	
long as such speeds do not create visible dust	
emissions.	
Method of Checking Compliance	Visual
Visible speed limit signs will be posted at the	Yes
construction site entrances.	
Method of Checking Compliance	Visual
All construction equipment vehicle tires will be inspected and washed as necessary to be	N/A
cleaned free of dirt prior to entering off site	
paved roadways.	
Gravel ramps of at least 20 feet in length must be	N/A
provided at the tire washing/cleaning station.	
All unpaved exits from the construction site will	Yes
be graveled or treated to prevent track-out to	
public roadways.	
Method of Checking Compliance	Visual
All construction vehicles will enter the	Yes
construction site through the treated entrance roadways, unless an alternative route has been	
submitted to and approved by the CPM and BLM	
Authorized Officer.	
Method of Checking Compliance	Visual
Construction areas adjacent to any paved	Yes
roadway below the grade of the surrounding	
construction area or otherwise directly impacted	
by sediment from site drainage will be provided	
with sandbags or other equivalently effective measures to prevent run-off to roadways	
Method of Checking Compliance	Visual
All paved roads within the construction site will	Yes
be swept daily or as needed (less during periods	
of precipitation) on days when construction	
activity occurs to prevent the accumulation of	
dirt and debris.	
Method of Checking Compliance	Visual
At least the first 500 feet of any paved public	Yes
roadway exiting the construction site or exiting	
other unpaved roads en route from the construction site or construction staging areas	
will be swept as needed	
Method of Checking Compliance	Visual
All soil storage piles and disturbed areas that	Yes
remain inactive for longer than 10 days will be	
- •	



CREATOR OF RERATA TECHNOLOGI	
covered, or will be treated with appropriate dust suppressant compounds.	
Method of Checking Compliance	Visual
All unpaved construction roads and unpaved operation and maintenance site roads will be stabilized with a non- toxic soil stabilizer or soil weighting agent that is effective for fugitive dust control, and will not increase any other environmental impacts including loss of vegetation to areas beyond where the soil stabilizers are being applied for dust control.	Yes
Method of Checking Compliance	Visual
All vehicles that are used to transport solid bulk material on public roadways and that have potential to cause visible emissions will be provided with a cover, or the materials will be sufficiently wetted and loaded onto the trucks in a manner to provide at least one foot of freeboard.	N/A
All disturbed areas in the Project and linear construction sites will be watered as frequently as necessary during grading; and after active construction activities will be stabilized with a nontoxic soil stabilizer or soil weighting agent, or alternative approved soil stabilizing methods. The frequency of watering can be reduced or eliminated during periods of precipitation.	Yes
Method of Checking Compliance	Visual
Wind erosion control techniques (such as windbreaks, water, chemical dust suppressants, and/or vegetation) will be used on all construction areas that may be disturbed. Any windbreaks installed to comply with this condition will remain in place until the soil is stabilized or permanently covered with vegetation.	Yes
Method of Checking Compliance	Visual



	Record: 665
Date	2016-01-18
Form Completed by (AQCMM or Delegate)	Delegate
Delegate	Jamie Hall
Site Conditions (calm, windy) During the Day:	Partly cloudy, calm
Current Construction Activities (e.g., Grading,	Crews worked to excavate and backfill trenches, install wires, haul materials, install panels, pre-drill for
Pile-Driving, Facility Erection, Surface Coating, Area)	piles, and drive piles. Water trucks worked with earth-moving equipment to control dust and also to stabilize travel lanes.
Grader	1 observed
Loader	1 observed
Forklift	22 observed
Other	Also observed 2 skid steers, 1 roller, 1 padder, 2 backhoes, 6 pile drivers, 3 track hoes, 1 track hoe with a
	reel attachment, and 2 drills operating at time of inspection.
Water Trucks	7 observed
The main access roads through the facility to the solar field areas will be either paved or stabilized	Yes
using soil binders, or equivalent methods, to provide a stabilized surface that is similar for the	
purposes of dust control to paving, that may or	
may not include a crushed rock (gravel or similar	
material with fines removed) top layer, prior to	
initiating construction of the first Unit solar field.	
Delivery areas for operations materials	
(chemicals, replacement parts, etc.) will be paved	
or treated prior to taking initial deliveries.	
Method of Checking Compliance	Visual
No vehicle will exceed 10 miles per hour on	Yes
unpaved areas within the construction site, with	
the exception that vehicles may travel up to 25	
miles per hour on stabilized unpaved roads as	
long as such speeds do not create visible dust	
emissions.	Visual
Method of Checking Compliance	
Visible speed limit signs will be posted at the construction site entrances.	Yes
	Vieuel
Method of Checking Compliance	Visual
All construction equipment vehicle tires will be inspected and washed as necessary to be	N/A
cleaned free of dirt prior to entering off site	
paved roadways.	
Gravel ramps of at least 20 feet in length must be	N/A
provided at the tire washing/cleaning station.	
All unpaved exits from the construction site will	Yes
be graveled or treated to prevent track-out to public roadways.	
Method of Checking Compliance	Visual
All construction vehicles will enter the	Yes
construction site through the treated entrance	
roadways, unless an alternative route has been submitted to and approved by the CPM and BLM Authorized Officer.	
Method of Checking Compliance	Visual
Construction areas adjacent to any paved	Yes
roadway below the grade of the surrounding	153
construction area or otherwise directly impacted	
by sediment from site drainage will be provided	
with sandbags or other equivalently effective	
measures to prevent run-off to roadways	
Method of Checking Compliance	Visual
All paved roads within the construction site will	Yes
be swept daily or as needed (less during periods	
of precipitation) on days when construction	
activity occurs to prevent the accumulation of	
dirt and debris.	
Method of Checking Compliance	Visual
At least the first 500 feet of any paved public	Yes
roadway exiting the construction site or exiting	
other unpaved roads en route from the	
construction site or construction staging areas	



CREATOR OF RERAIA TECHNOLOGY	LED DATA RELIGINI
will be swept as needed	
Method of Checking Compliance	Visual
All soil storage piles and disturbed areas that remain inactive for longer than 10 days will be covered, or will be treated with appropriate dust suppressant compounds.	Yes
Method of Checking Compliance	Visual
All unpaved construction roads and unpaved operation and maintenance site roads will be stabilized with a non- toxic soil stabilizer or soil weighting agent that is effective for fugitive dust control, and will not increase any other environmental impacts including loss of vegetation to areas beyond where the soil stabilizers are being applied for dust control.	Yes
Method of Checking Compliance	Visual
All vehicles that are used to transport solid bulk material on public roadways and that have potential to cause visible emissions will be provided with a cover, or the materials will be sufficiently wetted and loaded onto the trucks in a manner to provide at least one foot of freeboard.	N/A
All disturbed areas in the Project and linear construction sites will be watered as frequently as necessary during grading; and after active construction activities will be stabilized with a nontoxic soil stabilizer or soil weighting agent, or alternative approved soil stabilizing methods. The frequency of watering can be reduced or eliminated during periods of precipitation.	Yes
Method of Checking Compliance	Visual
Wind erosion control techniques (such as windbreaks, water, chemical dust suppressants, and/or vegetation) will be used on all construction areas that may be disturbed. Any windbreaks installed to comply with this condition will remain in place until the soil is stabilized or permanently covered with vegetation.	Yes
Method of Checking Compliance	Visual



Record: 668	
Date	2016-01-19
Form Completed by (AQCMM or Delegate)	Delegate
Delegate	Jamie Hall
Site Conditions (calm, windy) During the Day:	Partly cloudy with a light breeze
Current Construction Activities (e.g., Grading,	Crews worked to drill for piles and drive piles, excavate and backfill trenches, install wires and panels, and
Pile-Driving, Facility Erection, Surface Coating, Area)	other miscellaneous tasks. Water trucks stabilized travel lanes and worked with earth-moving equipment for dust control.
Grader	2 observed
Forklift	21 observed
Other	Also observed 2 regular track hoes, 2 track hoes with reel attachments, 1 crane, 3 skid steers, 1 roller, 2
	drills, 2 backhoes, 5 pile drivers, and 1 cherry picker operating at time of inspection.
Water Trucks	7 observed
The main access roads through the facility to the solar field areas will be either paved or stabilized using soil binders, or equivalent methods, to	Yes
provide a stabilized surface that is similar for the purposes of dust control to paving, that may or	
may not include a crushed rock (gravel or similar	
material with fines removed) top layer, prior to	
initiating construction of the first Unit solar field.	
Delivery areas for operations materials	
(chemicals, replacement parts, etc.) will be paved	
or treated prior to taking initial deliveries.	Vious
Method of Checking Compliance	Visual
No vehicle will exceed 10 miles per hour on unpaved areas within the construction site, with	Yes
the exception that vehicles may travel up to 25	
miles per hour on stabilized unpaved roads as	
long as such speeds do not create visible dust	
emissions.	
Method of Checking Compliance	Visual
Visible speed limit signs will be posted at the	Yes
construction site entrances.	
Method of Checking Compliance	Visual
All construction equipment vehicle tires will be	N/A
inspected and washed as necessary to be	
cleaned free of dirt prior to entering off site	
paved roadways.	LAVA
Gravel ramps of at least 20 feet in length must be	N/A
provided at the tire washing/cleaning station.	Yes
All unpaved exits from the construction site will be graveled or treated to prevent track-out to	। res
public roadways.	
Method of Checking Compliance	Visual
All construction vehicles will enter the	Yes
construction site through the treated entrance	
roadways, unless an alternative route has been	
submitted to and approved by the CPM and BLM	
Authorized Officer.	
Method of Checking Compliance	Visual
Construction areas adjacent to any paved	Yes
roadway below the grade of the surrounding	
construction area or otherwise directly impacted	
by sediment from site drainage will be provided	
with sandbags or other equivalently effective measures to prevent run-off to roadways	
Method of Checking Compliance	Visual
All paved roads within the construction site will	Yes
be swept daily or as needed (less during periods	
of precipitation) on days when construction	
activity occurs to prevent the accumulation of	
dirt and debris.	
Method of Checking Compliance	Visual
At least the first 500 feet of any paved public	Yes
roadway exiting the construction site or exiting	
other unpaved roads en route from the	
construction site or construction staging areas	
will be swept as needed	



CREATOR OF RERATA TECHNOLOGI	LD DATA REFORM
Method of Checking Compliance	Visual
All soil storage piles and disturbed areas that	Yes
remain inactive for longer than 10 days will be	
covered, or will be treated with appropriate dust	
suppressant compounds.	
Method of Checking Compliance	Visual
All unpaved construction roads and unpaved	Yes
operation and maintenance site roads will be	
stabilized with a non- toxic soil stabilizer or soil	
weighting agent that is effective for fugitive dust	
control, and will not increase any other	
environmental impacts including loss of	
vegetation to areas beyond where the soil	
stabilizers are being applied for dust control.	Manage
Method of Checking Compliance	Visual
All vehicles that are used to transport solid bulk	N/A
material on public roadways and that have potential to cause visible emissions will be	
provided with a cover, or the materials will be	
sufficiently wetted and loaded onto the trucks in	
a manner to provide at least one foot of	
freeboard.	
All disturbed areas in the Project and linear	Yes
construction sites will be watered as frequently	
as necessary during grading; and after active	
construction activities will be stabilized with a	
nontoxic soil stabilizer or soil weighting agent,	
or alternative approved soil stabilizing methods.	
The frequency of watering can be reduced or	
eliminated during periods of precipitation.	
Method of Checking Compliance	Visual
Wind erosion control techniques (such as	Yes
windbreaks, water, chemical dust suppressants,	
and/or vegetation) will be used on all construction areas that may be disturbed. Any	
windbreaks installed to comply with this	
condition will remain in place until the soil is	
stabilized or permanently covered with	
vegetation.	
Method of Checking Compliance	Visual
,	



	Record: 671
Date	2016-01-20
Form Completed by (AQCMM or Delegate)	Delegate
Delegate	Jamie Hall
Site Conditions (calm, windy) During the Day:	Sunny with a light breeze
Current Construction Activities (e.g., Grading,	Crews worked on driving piles, trench excavation, padding trench, moving materials, installing panels and
Pile-Driving, Facility Erection, Surface Coating,	other miscellaneous tasks. Water trucks stabilized travel lanes and worked with earth-moving equipment for
Area)	dust control.
Grader	1 observed
Forklift	24 observed
Other	Also observed 1 cherry picker, 1 crane, 1 drill, 2 track hoes, 2 track hoes with reel attachments, 2 backhoes,
Citio	5 pile drivers, and 1 padder operating at time of inspection.
Water Trucks	8 observed
The main access roads through the facility to the	Yes
solar field areas will be either paved or stabilized	760
using soil binders, or equivalent methods, to	
provide a stabilized surface that is similar for the	
purposes of dust control to paving, that may or	
may not include a crushed rock (gravel or similar	
material with fines removed) top layer, prior to	
initiating construction of the first Unit solar field.	
Delivery areas for operations materials	
(chemicals, replacement parts, etc.) will be paved	
or treated prior to taking initial deliveries.	
Method of Checking Compliance	Visual
No vehicle will exceed 10 miles per hour on	Yes
unpayed areas within the construction site, with	
the exception that vehicles may travel up to 25	
miles per hour on stabilized unpaved roads as	
long as such speeds do not create visible dust	
emissions.	
Method of Checking Compliance	Visual
Visible speed limit signs will be posted at the	Yes
construction site entrances.	
Method of Checking Compliance	Visual
All construction equipment vehicle tires will be	N/A
inspected and washed as necessary to be	
cleaned free of dirt prior to entering off site	
paved roadways.	
Method of Checking Compliance	Visual
Gravel ramps of at least 20 feet in length must be	N/A
provided at the tire washing/cleaning station.	
Method of Checking Compliance	Visual
All unpaved exits from the construction site will	Yes
be graveled or treated to prevent track-out to	760
public roadways.	
Method of Checking Compliance	Visual
All construction vehicles will enter the	Yes
construction site through the treated entrance	
roadways, unless an alternative route has been	
submitted to and approved by the CPM and BLM	
Authorized Officer.	
Method of Checking Compliance	Visual
Construction areas adjacent to any paved	Yes
roadway below the grade of the surrounding	
construction area or otherwise directly impacted	
by sediment from site drainage will be provided	
with sandbags or other equivalently effective	
measures to prevent run-off to roadways	
Method of Checking Compliance	Visual
All paved roads within the construction site will	Yes
be swept daily or as needed (less during periods	
of precipitation) on days when construction	
activity occurs to prevent the accumulation of	
dirt and debris.	
Method of Checking Compliance	Visual
At least the first 500 feet of any paved public	Yes
roadway exiting the construction site or exiting	
other unpaved roads en route from the	
· · · · · · · · · · · · · · · · · · ·	I



CREATOR OF KERATA TECHNOLOGY	LED DATA RELIGINI
construction site or construction staging areas will be swept as needed	
Method of Checking Compliance	Visual
All soil storage piles and disturbed areas that remain inactive for longer than 10 days will be covered, or will be treated with appropriate dust suppressant compounds.	Yes
Method of Checking Compliance	Visual
All unpaved construction roads and unpaved operation and maintenance site roads will be stabilized with a non- toxic soil stabilizer or soil weighting agent that is effective for fugitive dust control, and will not increase any other environmental impacts including loss of vegetation to areas beyond where the soil stabilizers are being applied for dust control.	Yes
Method of Checking Compliance	Visual
All vehicles that are used to transport solid bulk material on public roadways and that have potential to cause visible emissions will be provided with a cover, or the materials will be sufficiently wetted and loaded onto the trucks in a manner to provide at least one foot of freeboard.	N/A
All disturbed areas in the Project and linear	Yes
construction sites will be watered as frequently as necessary during grading; and after active construction activities will be stabilized with a nontoxic soil stabilizer or soil weighting agent, or alternative approved soil stabilizing methods. The frequency of watering can be reduced or eliminated during periods of precipitation.	
Method of Checking Compliance	Visual
Wind erosion control techniques (such as windbreaks, water, chemical dust suppressants, and/or vegetation) will be used on all construction areas that may be disturbed. Any windbreaks installed to comply with this condition will remain in place until the soil is stabilized or permanently covered with vegetation.	Yes
Method of Checking Compliance	Visual
method of offecting compilative	Violati



	Record: 674
Date	2016-01-21
Form Completed by (AQCMM or Delegate)	Delegate
Delegate	Jamie Hall
Site Conditions (calm, windy) During the Day:	Breezy, partly cloudy
Current Construction Activities (e.g., Grading,	Crews worked on pile driving, trench excavation and backfill, drilling for pile driving, moving gravel at the
Pile-Driving, Facility Erection, Surface Coating,	substation, offloading materials, and other miscellaneous tasks. Water trucks worked with earth-moving
Area)	activities for dust control.
Grader	1 observed
Forklift	22 observed
Other	Also observed 2 skid steers, 2 backhoes, 3 track hoes, 1 track hoe with reel attachment, 1 drill, 5 pile
	drivers, and 1 roller operating at time of inspection.
Water Trucks	5 observed
The main access roads through the facility to the solar field areas will be either paved or stabilized	Yes
using soil binders, or equivalent methods, to provide a stabilized surface that is similar for the	
purposes of dust control to paving, that may or may not include a crushed rock (gravel or similar	
material with fines removed) top layer, prior to	
initiating construction of the first Unit solar field.	
Delivery areas for operations materials	
(chemicals, replacement parts, etc.) will be paved	
or treated prior to taking initial deliveries.	
Method of Checking Compliance	Visual
No vehicle will exceed 10 miles per hour on	Yes
unpaved areas within the construction site, with	100
the exception that vehicles may travel up to 25	
miles per hour on stabilized unpaved roads as	
long as such speeds do not create visible dust	
emissions.	
Method of Checking Compliance	Visual
Visible speed limit signs will be posted at the	Yes
construction site entrances.	
Method of Checking Compliance	Visual
All construction equipment vehicle tires will be	N/A
inspected and washed as necessary to be	TWA
cleaned free of dirt prior to entering off site	
paved roadways.	
Gravel ramps of at least 20 feet in length must be	N/A
provided at the tire washing/cleaning station.	7071
All unpaved exits from the construction site will	Yes
be graveled or treated to prevent track-out to	
public roadways.	
Method of Checking Compliance	Visual
All construction vehicles will enter the	Yes
construction site through the treated entrance	· · · ·
roadways, unless an alternative route has been	
submitted to and approved by the CPM and BLM	
Authorized Officer.	
Method of Checking Compliance	Visual
Construction areas adjacent to any paved	Yes
roadway below the grade of the surrounding	
construction area or otherwise directly impacted	
by sediment from site drainage will be provided	
with sandbags or other equivalently effective	
measures to prevent run-off to roadways	
Method of Checking Compliance	Visual
All paved roads within the construction site will	Yes
be swept daily or as needed (less during periods	
of precipitation) on days when construction	
activity occurs to prevent the accumulation of	
dirt and debris.	
Method of Checking Compliance	Visual
At least the first 500 feet of any paved public	Yes
landalista anticipa de la constanta della constanta della constanta della constanta della cons	
roadway exiting the construction site or exiting	
other unpaved roads en route from the	



CREATOR OF KERATA TECHNOLOGY	ED DATA REI ORT
Method of Checking Compliance	Visual
All soil storage piles and disturbed areas that	Yes
remain inactive for longer than 10 days will be	
covered, or will be treated with appropriate dust	
suppressant compounds.	
Method of Checking Compliance	Visual
All unpaved construction roads and unpaved	Yes
operation and maintenance site roads will be	
stabilized with a non- toxic soil stabilizer or soil	
weighting agent that is effective for fugitive dust	
control, and will not increase any other	
environmental impacts including loss of	
vegetation to areas beyond where the soil	
stabilizers are being applied for dust control.	No. 1
Method of Checking Compliance	Visual
All vehicles that are used to transport solid bulk	Yes
material on public roadways and that have potential to cause visible emissions will be	
provided with a cover, or the materials will be	
sufficiently wetted and loaded onto the trucks in	
a manner to provide at least one foot of	
freeboard.	
Method of Checking Compliance	Visual
All disturbed areas in the Project and linear	Yes
construction sites will be watered as frequently	The state of the s
as necessary during grading; and after active	
construction activities will be stabilized with a	
nontoxic soil stabilizer or soil weighting agent,	
or alternative approved soil stabilizing methods.	
The frequency of watering can be reduced or	
eliminated during periods of precipitation.	
Method of Checking Compliance	Visual
Wind erosion control techniques (such as	Yes
windbreaks, water, chemical dust suppressants,	
and/or vegetation) will be used on all	
construction areas that may be disturbed. Any	
windbreaks installed to comply with this	
condition will remain in place until the soil is	
stabilized or permanently covered with vegetation.	
Method of Checking Compliance	Visual
wethou of checking compliance	VISUAI



Record: 677	
Date	2016-01-22
Form Completed by (AQCMM or Delegate)	Delegate
Delegate	Jamie Hall
Site Conditions (calm, windy) During the Day:	Sunny with a light breeze.
Current Construction Activities (e.g., Grading,	Crews worked on pre-drilling for piles, installing panels, unloading materials, compacting roads and backfill
Pile-Driving, Facility Erection, Surface Coating,	with roller, cleaning up fuel containment pit, and other miscellaneous tasks.
Area)	
Grader	40.1
Forklift Other	13 observed Also observed 1 roller and 1 drill operating during inspection.
Water Trucks	1 observed
The main access roads through the facility to the	Yes
solar field areas will be either paved or stabilized	
using soil binders, or equivalent methods, to	
provide a stabilized surface that is similar for the	
purposes of dust control to paving, that may or	
may not include a crushed rock (gravel or similar material with fines removed) top layer, prior to	
initiating construction of the first Unit solar field.	
Delivery areas for operations materials	
(chemicals, replacement parts, etc.) will be paved	
or treated prior to taking initial deliveries.	
Method of Checking Compliance	Visual
No vehicle will exceed 10 miles per hour on unpaved areas within the construction site, with	Yes
the exception that vehicles may travel up to 25	
miles per hour on stabilized unpaved roads as	
long as such speeds do not create visible dust	
emissions.	
Method of Checking Compliance	Visual
Visible speed limit signs will be posted at the	Yes
construction site entrances. Method of Checking Compliance	Visual
All construction equipment vehicle tires will be	N/A
inspected and washed as necessary to be	IVA
cleaned free of dirt prior to entering off site	
paved roadways.	
Gravel ramps of at least 20 feet in length must be	N/A
provided at the tire washing/cleaning station.	Ven
All unpaved exits from the construction site will be graveled or treated to prevent track-out to	Yes
public roadways.	
Method of Checking Compliance	Visual
All construction vehicles will enter the	Yes
construction site through the treated entrance	
roadways, unless an alternative route has been	
submitted to and approved by the CPM and BLM Authorized Officer.	
Method of Checking Compliance	Visual
Construction areas adjacent to any paved	Yes
roadway below the grade of the surrounding	
construction area or otherwise directly impacted	
by sediment from site drainage will be provided	
with sandbags or other equivalently effective measures to prevent run-off to roadways	
Method of Checking Compliance	Visual
All paved roads within the construction site will	Yes
be swept daily or as needed (less during periods	
of precipitation) on days when construction	
activity occurs to prevent the accumulation of	
dirt and debris.	Visual
Method of Checking Compliance	Visual
At least the first 500 feet of any paved public roadway exiting the construction site or exiting	Yes
other unpaved roads en route from the	
construction site or construction staging areas	
will be swept as needed	
Method of Checking Compliance	Visual



All soil storage piles and disturbed areas that remain inactive for longer than 10 days will be covered, or will be treated with appropriate dust suppressant compounds. Whethod of Checking Compliance All unpaved construction roads and unpaved operation and maintenances ite roads will be stabilized with a non- toxic soil stabilizer or soil weighting agent that is effective for fugitive dust control, and will not increase any other environmental impacts including loss of vegetation to areas beyond where the soil stabilizers are being applied for dust control. Method of Checking Compliance All divelicles that are used to transport soild bulk material on public roadways and that have potential to cause visible emissions will be provided with a cover, or the materials will be sufficiently wetted and loaded onto the trucks in a manner to provide at least one foot of freeboard. Method of Checking Compliance All disturbed areas in the Project and linear construction sites will be watered as frequently as necessary during grading; and after active construction activities will be stabilized with a nontoxic soil stabilizer or soil weighting agent, or alternative approved soil stabilizing methods. The frequency of watering can be reduced or eliminated during periods of precipitation. Winder each system of the project and linear construction activities will be stabilized with a nontoxic soil stabilizer or soil weighting agent, or alternative approved soil stabilizing methods. The frequency of watering can be reduced or eliminated during periods of precipitation. Winder each system of the project and linear construction activities will be stabilized with a nontoxic soil stabilizer or soil weighting agent, or alternative approved soil stabilizing methods. The frequency of watering can be reduced or eliminated during periods of precipitation. Winder each system of the project and linear construction areas that may be disturbed. Any windbreaks installed to comply with this condition will remain in place until the soil	CREATOR OF RERAIA TECHNOLOGI	ED DATA REFORT
All unpaved construction roads and unpaved operation and maintenance site roads will be stabilized with a non- toxic soil stabilizer or soil weighting agent that is effective for fugitive dust control, and will not increase any other environmental impacts including loss of vegetation to areas beyond where the soil stabilizers are being applied for dust control. Method of Checking Compliance All vehicles that are used to transport solid bulk material on public roadways and that have potential to cause visible emissions will be provided with a cover, or the materials will be sufficiently wetted and loaded onto the trucks in a manner to provide at least one foot of freeboard. Method of Checking Compliance All disturbed areas in the Project and linear construction sites will be watered as frequently as necessary during grading; and after active construction activities will be stabilized with a nontoxic soil stabilizer or soil weighting agent, or alternative approved soil stabilizer or soil weighting agent, or alternative approved soil stabilizer or soil weighting agent, or alternative approved soil stabilizer or soil weighting agent, and after active construction activities will be stabilized with a nontoxic soil stabilizer os of weighting agent, or alternative approved soil stabilizer or soil weighting agent, and after active construction activities will be stabilized by the soil will remain in place until the soil is stabilized or permanently covered with vegetation.	remain inactive for longer than 10 days will be covered, or will be treated with appropriate dust	Yes
operation and maintenance site roads will be stabilized with a non- toxic soil stabilizer or soil weighting agent that is effective for fugitive dust control, and will not increase any other environmental impacts including loss of vegetation to areas beyond where the soil stabilizers are being applied for dust control. Method of Checking Compliance Visual All vehicles that are used to transport solid bulk material on public roadways and that have potential to cause visible emissions will be provided with a cover, or the materials will be sufficiently wetted and loaded onto the trucks in a manner to provide at least one foot of freeboard. Method of Checking Compliance Visual Method of Checking Compliance Visual All disturbed areas in the Project and linear construction sites will be watered as frequently as necessary during grading; and after active construction activities will be stabilized with a nontoxic soil stabilizer or soil weighting agent, or alternative approved soil stabilizing methods. The frequency of watering can be reduced or eliminated during periods of precipitation. Method of Checking Compliance Visual Wind erosion control techniques (such as windbreaks, water, chemical dust suppressants, and/or vegetation) will be used on all construction areas that may be disturbed. Any windbreaks installed to comply with this condition will remain in place until the soil is stabilized or permanently covered with vegetation.	Method of Checking Compliance	Visual
All vehicles that are used to transport solid bulk material on public roadways and that have potential to cause visible emissions will be provided with a cover, or the materials will be sufficiently wetted and loaded onto the trucks in a manner to provide at least one foot of freeboard. Method of Checking Compliance Visual All disturbed areas in the Project and linear construction sites will be watered as frequently as necessary during grading; and after active construction activities will be stabilized with a nontoxic soil stabilizer or soil weighting agent, or alternative approved soil stabilizing methods. The frequency of watering can be reduced or eliminated during periods of precipitation. Method of Checking Compliance Visual Wind erosion control techniques (such as windbreaks, water, chemical dust suppressants, and/or vegetation) will be used on all construction areas that may be disturbed. Any windbreaks installed to comply with this condition will remain in place until the soil is stabilized or permanently covered with vegetation.	operation and maintenance site roads will be stabilized with a non- toxic soil stabilizer or soil weighting agent that is effective for fugitive dust control, and will not increase any other environmental impacts including loss of vegetation to areas beyond where the soil stabilizers are being applied for dust control.	Yes
material on public roadways and that have potential to cause visible emissions will be provided with a cover, or the materials will be sufficiently wetted and loaded onto the trucks in a manner to provide at least one foot of freeboard. Method of Checking Compliance Visual All disturbed areas in the Project and linear construction sites will be watered as frequently as necessary during grading; and after active construction activities will be stabilized with a nontoxic soil stabilizer or soil weighting agent, or alternative approved soil stabilizing methods. The frequency of watering can be reduced or eliminated during periods of precipitation. Method of Checking Compliance Visual Wind erosion control techniques (such as windbreaks, water, chemical dust suppressants, and/or vegetation) will be used on all construction areas that may be disturbed. Any windbreaks installed to comply with this condition will remain in place until the soil is stabilized or permanently covered with vegetation.	Method of Checking Compliance	Visual
All disturbed areas in the Project and linear construction sites will be watered as frequently as necessary during grading; and after active construction activities will be stabilized with a nontoxic soil stabilizer or soil weighting agent, or alternative approved soil stabilizing methods. The frequency of watering can be reduced or eliminated during periods of precipitation. Method of Checking Compliance Wind erosion control techniques (such as windbreaks, water, chemical dust suppressants, and/or vegetation) will be used on all construction areas that may be disturbed. Any windbreaks installed to comply with this condition will remain in place until the soil is stabilized or permanently covered with vegetation.	material on public roadways and that have potential to cause visible emissions will be provided with a cover, or the materials will be sufficiently wetted and loaded onto the trucks in a manner to provide at least one foot of	Yes
construction sites will be watered as frequently as necessary during grading; and after active construction activities will be stabilized with a nontoxic soil stabilizer or soil weighting agent, or alternative approved soil stabilizing methods. The frequency of watering can be reduced or eliminated during periods of precipitation. Method of Checking Compliance Visual Wind erosion control techniques (such as windbreaks, water, chemical dust suppressants, and/or vegetation) will be used on all construction areas that may be disturbed. Any windbreaks installed to comply with this condition will remain in place until the soil is stabilized or permanently covered with vegetation.	Method of Checking Compliance	Visual
Wind erosion control techniques (such as windbreaks, water, chemical dust suppressants, and/or vegetation) will be used on all construction areas that may be disturbed. Any windbreaks installed to comply with this condition will remain in place until the soil is stabilized or permanently covered with vegetation.	construction sites will be watered as frequently as necessary during grading; and after active construction activities will be stabilized with a nontoxic soil stabilizer or soil weighting agent, or alternative approved soil stabilizing methods. The frequency of watering can be reduced or eliminated during periods of precipitation.	
windbreaks, water, chemical dust suppressants, and/or vegetation) will be used on all construction areas that may be disturbed. Any windbreaks installed to comply with this condition will remain in place until the soil is stabilized or permanently covered with vegetation.		
Method of Checking Compliance Visual	windbreaks, water, chemical dust suppressants, and/or vegetation) will be used on all construction areas that may be disturbed. Any windbreaks installed to comply with this condition will remain in place until the soil is stabilized or permanently covered with	Yes
	Method of Checking Compliance	Visual



	Record: 680
Date	2016-01-25
Form Completed by (AQCMM or Delegate)	Delegate
Delegate	Jamie Hall
Site Conditions (calm, windy) During the Day:	Sunny, somewhat windy
Current Construction Activities (e.g., Grading,	Crews worked on panel installation, moving and offloading materials, drilling, pile driving, trench excavation,
Pile-Driving, Facility Erection, Surface Coating, Area)	and padding and backfilling trenches. Water trucks worked to control dust.
Grader	1 observed
Forklift	26 observed
Other	Also observed 1 crane, 5 pile drivers, 3 track hoes, 2 drills, 1 track hoe with a reel attachment, 1 backhoe, 1
	padder, 1 roller, and 4 skid steers operating at time of inspection.
Water Trucks	5 observed
The main access roads through the facility to the solar field areas will be either paved or stabilized using soil binders, or equivalent methods, to provide a stabilized surface that is similar for the purposes of dust control to paving, that may or may not include a crushed rock (gravel or similar material with fines removed) top layer, prior to initiating construction of the first Unit solar field. Delivery areas for operations materials	Yes
(chemicals, replacement parts, etc.) will be paved	
or treated prior to taking initial deliveries.	
Method of Checking Compliance	Visual
No vehicle will exceed 10 miles per hour on	Yes
unpaved areas within the construction site, with the exception that vehicles may travel up to 25	
miles per hour on stabilized unpaved roads as	
long as such speeds do not create visible dust	
emissions.	
Method of Checking Compliance	Visual
Visible speed limit signs will be posted at the	Yes
construction site entrances.	
Method of Checking Compliance	Visual
All construction equipment vehicle tires will be	N/A
inspected and washed as necessary to be cleaned free of dirt prior to entering off site	
paved roadways.	
Method of Checking Compliance	
Gravel ramps of at least 20 feet in length must be	N/A
provided at the tire washing/cleaning station.	
All unpaved exits from the construction site will	Yes
be graveled or treated to prevent track-out to	
public roadways.	\(\lambda_{i=1}^{n}\)
Method of Checking Compliance	Visual
All construction vehicles will enter the construction site through the treated entrance	Yes
roadways, unless an alternative route has been submitted to and approved by the CPM and BLM Authorized Officer.	
Method of Checking Compliance	Visual
Construction areas adjacent to any paved	Yes
roadway below the grade of the surrounding	
construction area or otherwise directly impacted by sediment from site drainage will be provided	
with sandbags or other equivalently effective	
measures to prevent run-off to roadways	
Method of Checking Compliance	Visual
All paved roads within the construction site will	Yes
be swept daily or as needed (less during periods	
of precipitation) on days when construction activity occurs to prevent the accumulation of	
dirt and debris.	
Method of Checking Compliance	Visual
At least the first 500 feet of any paved public	Yes
roadway exiting the construction site or exiting	
other unpaved roads en route from the	
construction site or construction staging areas	
	ı



CREATOR OF KERATA TECHNOLOGY	LD DATA KET OKT
will be swept as needed	
Method of Checking Compliance	Visual
All soil storage piles and disturbed areas that	Yes
remain inactive for longer than 10 days will be	
covered, or will be treated with appropriate dust	
suppressant compounds.	
Method of Checking Compliance	Visual
All unpaved construction roads and unpaved	Yes
operation and maintenance site roads will be	
stabilized with a non- toxic soil stabilizer or soil	
weighting agent that is effective for fugitive dust	
control, and will not increase any other	
environmental impacts including loss of	
vegetation to areas beyond where the soil	
stabilizers are being applied for dust control.	
Method of Checking Compliance	Visual
All vehicles that are used to transport solid bulk	Yes
material on public roadways and that have	
potential to cause visible emissions will be	
provided with a cover, or the materials will be	
sufficiently wetted and loaded onto the trucks in	
a manner to provide at least one foot of	
freeboard.	
Method of Checking Compliance	Visual
All disturbed areas in the Project and linear	Yes
construction sites will be watered as frequently	
as necessary during grading; and after active	
construction activities will be stabilized with a	
nontoxic soil stabilizer or soil weighting agent,	
or alternative approved soil stabilizing methods.	
The frequency of watering can be reduced or	
eliminated during periods of precipitation.	
Method of Checking Compliance	Visual
Wind erosion control techniques (such as	Yes
windbreaks, water, chemical dust suppressants,	
and/or vegetation) will be used on all	
construction areas that may be disturbed. Any	
windbreaks installed to comply with this condition will remain in place until the soil is	
stabilized or permanently covered with	
vegetation.	Visual
Method of Checking Compliance	Visual



	Record: 683
Date	2016-01-26
Form Completed by (AQCMM or Delegate)	Delegate
Delegate	Jamie Hall
Site Conditions (calm, windy) During the Day:	Sunny and windy
Current Construction Activities (e.g., Grading,	Crews worked on drilling for piles, pile driving, material hauling, panel installation, trench excavation, and
Pile-Driving, Facility Erection, Surface Coating,	backfill. Water trucks worked to control dust.
Area)	
Grader	1 observed
Forklift Other	22 observed Also observed 5 pile drivers, 2 drills, 1 track hoe, 1 roller, 1 padder, 3 skid steers, 1 mini trencher, 1
Other	backhoe, and 1 track hoe with reel attachment working at time of inspection.
Water Trucks	5 observed.
The main access roads through the facility to the	Yes
solar field areas will be either paved or stabilized	
using soil binders, or equivalent methods, to	
provide a stabilized surface that is similar for the	
purposes of dust control to paving, that may or	
may not include a crushed rock (gravel or similar material with fines removed) top layer, prior to	
initiating construction of the first Unit solar field.	
Delivery areas for operations materials	
(chemicals, replacement parts, etc.) will be paved	
or treated prior to taking initial deliveries.	
Method of Checking Compliance	Visual
No vehicle will exceed 10 miles per hour on	Yes
unpaved areas within the construction site, with	
the exception that vehicles may travel up to 25 miles per hour on stabilized unpaved roads as	
long as such speeds do not create visible dust	
emissions.	
Method of Checking Compliance	Visual
Visible speed limit signs will be posted at the	Yes
construction site entrances.	
Method of Checking Compliance	Visual
All construction equipment vehicle tires will be	N/A
inspected and washed as necessary to be cleaned free of dirt prior to entering off site	
paved roadways.	
Gravel ramps of at least 20 feet in length must be	N/A
provided at the tire washing/cleaning station.	
All unpaved exits from the construction site will	Yes
be graveled or treated to prevent track-out to	
public roadways.	
Method of Checking Compliance	Visual
All construction vehicles will enter the construction site through the treated entrance	Yes
roadways, unless an alternative route has been	
submitted to and approved by the CPM and BLM	
Authorized Officer.	
Method of Checking Compliance	Visual
Construction areas adjacent to any paved	Yes
roadway below the grade of the surrounding	
construction area or otherwise directly impacted by sediment from site drainage will be provided	
with sandbags or other equivalently effective	
measures to prevent run-off to roadways	
Method of Checking Compliance	Visual
All paved roads within the construction site will	Yes
be swept daily or as needed (less during periods	
of precipitation) on days when construction	
activity occurs to prevent the accumulation of	
dirt and debris.	Viousl
Method of Checking Compliance	Visual
At least the first 500 feet of any paved public roadway exiting the construction site or exiting	Yes
other unpaved roads en route from the	
•	
construction site or construction staging areas	



CREATOR OF KERATA TECHNOLOGY	ED DATA REI ORT
Method of Checking Compliance	Visual
All soil storage piles and disturbed areas that	Yes
remain inactive for longer than 10 days will be	
covered, or will be treated with appropriate dust	
suppressant compounds.	
Method of Checking Compliance	Visual
All unpaved construction roads and unpaved	Yes
operation and maintenance site roads will be	
stabilized with a non- toxic soil stabilizer or soil	
weighting agent that is effective for fugitive dust	
control, and will not increase any other	
environmental impacts including loss of	
vegetation to areas beyond where the soil	
stabilizers are being applied for dust control.	No. 1
Method of Checking Compliance	Visual
All vehicles that are used to transport solid bulk	Yes
material on public roadways and that have potential to cause visible emissions will be	
provided with a cover, or the materials will be	
sufficiently wetted and loaded onto the trucks in	
a manner to provide at least one foot of	
freeboard.	
Method of Checking Compliance	Visual
All disturbed areas in the Project and linear	Yes
construction sites will be watered as frequently	1
as necessary during grading; and after active	
construction activities will be stabilized with a	
nontoxic soil stabilizer or soil weighting agent,	
or alternative approved soil stabilizing methods.	
The frequency of watering can be reduced or	
eliminated during periods of precipitation.	
Method of Checking Compliance	Visual
Wind erosion control techniques (such as	Yes
windbreaks, water, chemical dust suppressants,	
and/or vegetation) will be used on all	
construction areas that may be disturbed. Any	
windbreaks installed to comply with this	
condition will remain in place until the soil is	
stabilized or permanently covered with vegetation.	
Method of Checking Compliance	Visual
wethou of checking compliance	VISUAI



	Record: 686
Date	2016-01-27
Form Completed by (AQCMM or Delegate)	Delegate
Delegate	Jamie Hall
Site Conditions (calm, windy) During the Day:	Sunny and breezy
Current Construction Activities (e.g., Grading,	Crews worked on drilling, pile driving, excavation, backfill, offloading and moving materials, panel
Pile-Driving, Facility Erection, Surface Coating,	installation, and electrical work. Water trucks worked on dust control.
Area)	
Scraper	
Grader	1 observed
Loader	
Forklift	23 observed
Other	Also observed 2 cranes, 1 track hoe, 1 track hoe with reel attachment, 2 backhoes, 5 pile drivers, 2 drills, 1
= .	padder, 1 roller, and 3 skid steers operating at time of inspection.
Water Trucks	5 observed
The main access roads through the facility to the	Yes
solar field areas will be either paved or stabilized using soil binders, or equivalent methods, to	
provide a stabilized surface that is similar for the	
purposes of dust control to paving, that may or	
may not include a crushed rock (gravel or similar	
material with fines removed) top layer, prior to	
initiating construction of the first Unit solar field.	
Delivery areas for operations materials	
(chemicals, replacement parts, etc.) will be paved	
or treated prior to taking initial deliveries.	Visual
Method of Checking Compliance	
No vehicle will exceed 10 miles per hour on unpaved areas within the construction site, with	Yes
the exception that vehicles may travel up to 25	
miles per hour on stabilized unpaved roads as	
long as such speeds do not create visible dust	
emissions.	
Method of Checking Compliance	Visual
Visible speed limit signs will be posted at the	Yes
construction site entrances.	
Method of Checking Compliance	Visual
All construction equipment vehicle tires will be	N/A
inspected and washed as necessary to be cleaned free of dirt prior to entering off site	
paved roadways.	
Gravel ramps of at least 20 feet in length must be	N/A
provided at the tire washing/cleaning station.	
All unpaved exits from the construction site will	Yes
be graveled or treated to prevent track-out to	
public roadways.	
Method of Checking Compliance	Visual
All construction vehicles will enter the	Yes
construction site through the treated entrance	
roadways, unless an alternative route has been	
submitted to and approved by the CPM and BLM Authorized Officer.	
Method of Checking Compliance	Visual
Construction areas adjacent to any paved	Yes
roadway below the grade of the surrounding	
construction area or otherwise directly impacted	
by sediment from site drainage will be provided	
with sandbags or other equivalently effective	
measures to prevent run-off to roadways	
Method of Checking Compliance	Visual
All paved roads within the construction site will	Yes
be swept daily or as needed (less during periods of precipitation) on days when construction	
activity occurs to prevent the accumulation of	
dirt and debris.	
Method of Checking Compliance	Visual
At least the first 500 feet of any paved public	Yes
roadway exiting the construction site or exiting	
other unpaved roads en route from the	
I .	ı



CREATOR OF KERATA TECHNOLOGY	LED DATA RELIGITI
construction site or construction staging areas will be swept as needed	
Method of Checking Compliance	Visual
All soil storage piles and disturbed areas that	Yes
remain inactive for longer than 10 days will be	
covered, or will be treated with appropriate dust	
suppressant compounds.	
Method of Checking Compliance	Visual
All unpaved construction roads and unpaved	Yes
operation and maintenance site roads will be	
stabilized with a non- toxic soil stabilizer or soil	
weighting agent that is effective for fugitive dust	
control, and will not increase any other	
environmental impacts including loss of	
vegetation to areas beyond where the soil	
stabilizers are being applied for dust control.	
Method of Checking Compliance	Visual
All vehicles that are used to transport solid bulk	Yes
material on public roadways and that have	
potential to cause visible emissions will be	
provided with a cover, or the materials will be	
sufficiently wetted and loaded onto the trucks in	
a manner to provide at least one foot of	
freeboard.	
Method of Checking Compliance	Visual
All disturbed areas in the Project and linear	Yes
construction sites will be watered as frequently	
as necessary during grading; and after active	
construction activities will be stabilized with a	
nontoxic soil stabilizer or soil weighting agent,	
or alternative approved soil stabilizing methods.	
The frequency of watering can be reduced or	
eliminated during periods of precipitation.	Marie
Method of Checking Compliance	Visual
Wind erosion control techniques (such as	Yes
windbreaks, water, chemical dust suppressants,	
and/or vegetation) will be used on all construction areas that may be disturbed. Any	
windbreaks installed to comply with this	
condition will remain in place until the soil is	
stabilized or permanently covered with	
vegetation.	
Method of Checking Compliance	Visual
method of offecking compliance	vioual



	Record: 692
Date	2016-01-28
Form Completed by (AQCMM or Delegate)	Delegate
Delegate	Jamie Hall
Site Conditions (calm, windy) During the Day:	Sunny, breezy
Current Construction Activities (e.g., Grading,	Crews worked on drilling, pile driving, moving materials with fork lifts, installing panels, electrical work,
Pile-Driving, Facility Erection, Surface Coating,	trench excavation, and backfill. Water trucks worked to control dust.
Area) Grader	1 observed
Forklift	20 observed
Other	Also observed 1 track hoe, 1 track hoe with reel attachment, 2 backhoes, 1 crane, 2 drills, and 4 pile drivers
Cilio	operating at time of inspection.
Water Trucks	4 observed
The main access roads through the facility to the solar field areas will be either paved or stabilized	Yes
using soil binders, or equivalent methods, to	
provide a stabilized surface that is similar for the	
purposes of dust control to paving, that may or	
may not include a crushed rock (gravel or similar material with fines removed) top layer, prior to	
initiating construction of the first Unit solar field.	
Delivery areas for operations materials	
(chemicals, replacement parts, etc.) will be paved	
or treated prior to taking initial deliveries.	
Method of Checking Compliance	Visual
No vehicle will exceed 10 miles per hour on unpayed areas within the construction site, with	Yes
the exception that vehicles may travel up to 25	
miles per hour on stabilized unpaved roads as	
long as such speeds do not create visible dust	
emissions.	
Method of Checking Compliance	Visual
Visible speed limit signs will be posted at the	Yes
construction site entrances.	Vi
Method of Checking Compliance	Visual
All construction equipment vehicle tires will be inspected and washed as necessary to be	N/A
cleaned free of dirt prior to entering off site	
paved roadways.	
Gravel ramps of at least 20 feet in length must be	N/A
provided at the tire washing/cleaning station.	
All unpaved exits from the construction site will	Yes
be graveled or treated to prevent track-out to public roadways.	
Method of Checking Compliance	Visual
All construction vehicles will enter the	Yes
construction site through the treated entrance	
roadways, unless an alternative route has been	
submitted to and approved by the CPM and BLM	
Authorized Officer.	Vioual
Method of Checking Compliance	Visual
Construction areas adjacent to any paved roadway below the grade of the surrounding	Yes
construction area or otherwise directly impacted	
by sediment from site drainage will be provided	
with sandbags or other equivalently effective	
measures to prevent run-off to roadways	
Method of Checking Compliance	Visual
All paved roads within the construction site will be swept daily or as needed (less during periods	Yes
of precipitation) on days when construction	
activity occurs to prevent the accumulation of	
dirt and debris.	
Method of Checking Compliance	Visual
At least the first 500 feet of any paved public	Yes
roadway exiting the construction site or exiting	
other unpaved roads en route from the	
construction site or construction staging areas will be swept as needed	
Tim 50 Shopt as nooded	



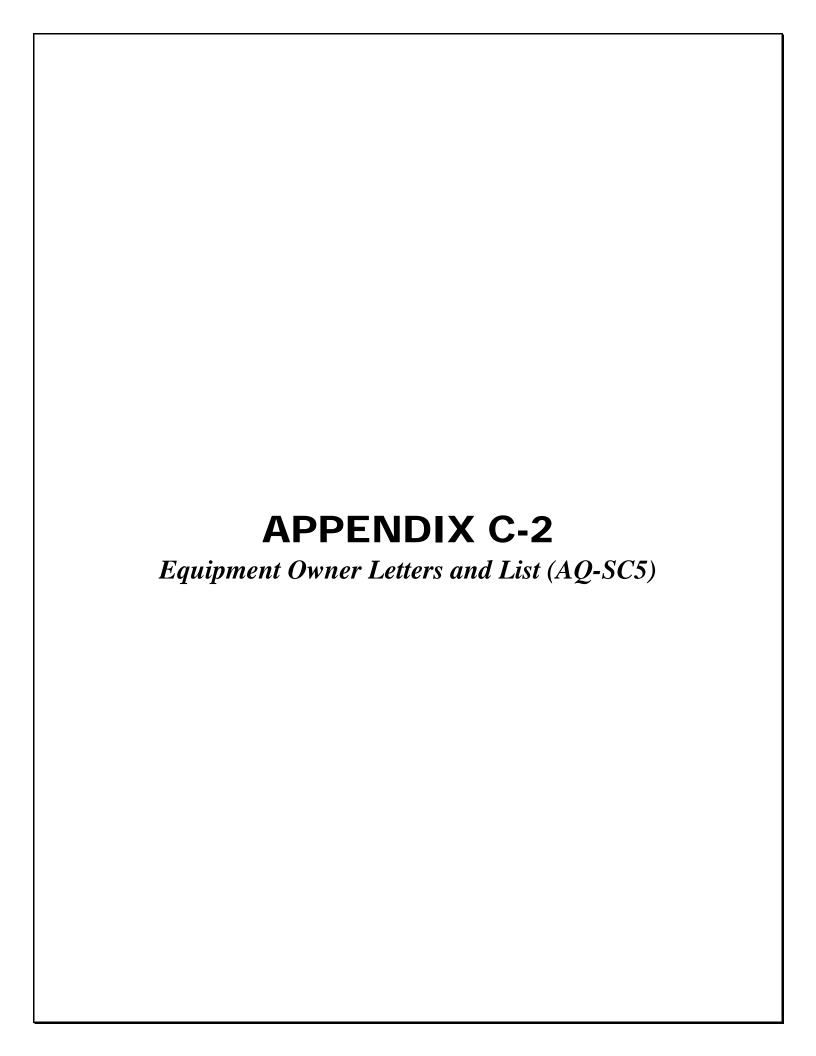
CREATOR OF RERATA TECHNOLOGI	LD DATA REFORM
Method of Checking Compliance	Visual
All soil storage piles and disturbed areas that	Yes
remain inactive for longer than 10 days will be	
covered, or will be treated with appropriate dust	
suppressant compounds.	
Method of Checking Compliance	Visual
All unpaved construction roads and unpaved	Yes
operation and maintenance site roads will be	
stabilized with a non- toxic soil stabilizer or soil	
weighting agent that is effective for fugitive dust	
control, and will not increase any other	
environmental impacts including loss of	
vegetation to areas beyond where the soil	
stabilizers are being applied for dust control.	Manage
Method of Checking Compliance	Visual
All vehicles that are used to transport solid bulk	N/A
material on public roadways and that have potential to cause visible emissions will be	
provided with a cover, or the materials will be	
sufficiently wetted and loaded onto the trucks in	
a manner to provide at least one foot of	
freeboard.	
All disturbed areas in the Project and linear	Yes
construction sites will be watered as frequently	
as necessary during grading; and after active	
construction activities will be stabilized with a	
nontoxic soil stabilizer or soil weighting agent,	
or alternative approved soil stabilizing methods.	
The frequency of watering can be reduced or	
eliminated during periods of precipitation.	
Method of Checking Compliance	Visual
Wind erosion control techniques (such as	Yes
windbreaks, water, chemical dust suppressants,	
and/or vegetation) will be used on all	
construction areas that may be disturbed. Any	
windbreaks installed to comply with this condition will remain in place until the soil is	
stabilized or permanently covered with	
vegetation.	
	Visual
Method of Checking Compliance	visuai



Record: 689				
Date	2016-01-29			
Hours of Operation - Start	06:00:00			
Hours of Operation - End	10:30:00			
Form Completed by (AQCMM or Delegate)	Delegate			
Delegate	PK Sharp-Garcia			
Site Conditions (calm, windy) During the Day:	Calm			
Current Construction Activities (e.g., Grading,	No construction activities. Deliveries and unloading.			
Pile-Driving, Facility Erection, Surface Coating,	The desiration administration and amounting.			
Area)				
Scraper	N/A			
Grader	N/A			
Loader	N/A			
Forklift	unknown			
Other	Remote controlled compactor was used at switchgear 6			
Water Trucks	Three water trucks were observed			
The main access roads through the facility to the	Yes			
solar field areas will be either paved or stabilized				
using soil binders, or equivalent methods, to				
provide a stabilized surface that is similar for the				
purposes of dust control to paving, that may or				
may not include a crushed rock (gravel or similar material with fines removed) top layer, prior to				
initiating construction of the first Unit solar field.				
Delivery areas for operations materials				
(chemicals, replacement parts, etc.) will be paved				
or treated prior to taking initial deliveries.				
Method of Checking Compliance	visual inspection.			
No vehicle will exceed 10 miles per hour on	Yes			
unpaved areas within the construction site, with				
the exception that vehicles may travel up to 25				
miles per hour on stabilized unpaved roads as				
long as such speeds do not create visible dust				
emissions.				
Method of Checking Compliance	No visible dust plumes were observed			
Visible speed limit signs will be posted at the	Yes			
Construction site entrances.	vigual inapportion			
Method of Checking Compliance All construction equipment vehicle tires will be	visual inspection. Yes			
inspected and washed as necessary to be	res			
cleaned free of dirt prior to entering off site				
paved roadways.				
Method of Checking Compliance	All vehicles were washed and inspected before being allowed to work.			
Gravel ramps of at least 20 feet in length must be	N/A			
provided at the tire washing/cleaning station.				
Method of Checking Compliance	No washing station on site?			
All unpaved exits from the construction site will	Yes			
be graveled or treated to prevent track-out to				
public roadways.				
Method of Checking Compliance	visual inspection.			
All construction vehicles will enter the	Yes			
construction site through the treated entrance				
roadways, unless an alternative route has been submitted to and approved by the CPM and BLM				
Authorized Officer.				
Method of Checking Compliance	visual inspection.			
Construction areas adjacent to any paved	Yes Yes			
roadway below the grade of the surrounding				
construction area or otherwise directly impacted				
by sediment from site drainage will be provided				
with sandbags or other equivalently effective				
measures to prevent run-off to roadways				
Method of Checking Compliance	visual inspection.			
All paved roads within the construction site will	Yes			
be swept daily or as needed (less during periods				
of precipitation) on days when construction				
activity occurs to prevent the accumulation of				
dirt and debris.				



CREATOR OF REIGHT DESCRIPTION	
Method of Checking Compliance	visual inspection.
At least the first 500 feet of any paved public	Yes
roadway exiting the construction site or exiting	
other unpaved roads en route from the	
construction site or construction staging areas	
will be swept as needed	
Method of Checking Compliance	visual inspection.
All soil storage piles and disturbed areas that	Yes
remain inactive for longer than 10 days will be	
covered, or will be treated with appropriate dust	
suppressant compounds.	
Method of Checking Compliance	visual inspection.
All unpaved construction roads and unpaved	Yes
operation and maintenance site roads will be	
stabilized with a non- toxic soil stabilizer or soil	
weighting agent that is effective for fugitive dust	
control, and will not increase any other	
environmental impacts including loss of	
vegetation to areas beyond where the soil	
stabilizers are being applied for dust control.	
Method of Checking Compliance	visual inspection.
All vehicles that are used to transport solid bulk	N/A
material on public roadways and that have	
potential to cause visible emissions will be	
provided with a cover, or the materials will be	
sufficiently wetted and loaded onto the trucks in	
a manner to provide at least one foot of	
freeboard.	
Method of Checking Compliance	
All disturbed areas in the Project and linear	Yes
construction sites will be watered as frequently	
as necessary during grading; and after active	
construction activities will be stabilized with a nontoxic soil stabilizer or soil weighting agent,	
or alternative approved soil stabilizing methods.	
The frequency of watering can be reduced or	
eliminated during periods of precipitation.	
Method of Checking Compliance	visual inspection.
Wind erosion control techniques (such as	Yes
wind erosion control techniques (such as windbreaks, water, chemical dust suppressants,	160
and/or vegetation) will be used on all	
construction areas that may be disturbed. Any	
windbreaks installed to comply with this	
condition will remain in place until the soil is	
stabilized or permanently covered with	
vegetation.	
Method of Checking Compliance	visual inspection.
	,





January 31, 2016

David Farkas Next Era Energy Resources 1990 Dracker Road Blythe, CA 92225

RE: Blythe Solar Power Project – Blattner Equipment Maintenance

Mr. Farkas: For the month of January, Blattner Energy had the following construction equipment on site.

Date	Equipment #	Туре	Model or S/N
6/30/2015	245020	Skid Steer Loader 299C XPS HF	JSP01116
6/30/2015	245026	Skid Steer Loader 299C XPS HF	JSP02204
7/20/2015	313010	Motor Grader, JD 872GP ripper	DW872GPBE639415
6/29/2015	395009	Pier Driver Vermeer PD 10	1VRB100Z6F1002004
6/29/2015	395010	Pier Driver Vermeer PD 10	1VRB100Z8F1002005
6/29/2015	395012	Pier Driver Vermeer PD 10	1VRB100Z6F1002021
	395013	Pier Driver Vermeer PD 10	1VRB100Z9G10002046
	395014	Pier Driver Vermeer PD 10	1VRB100Z2G1002048
9/1/2015	7500737	Skid Steer Loader 299D XHP	IJST00248
11/9/2015	7501040	Tractor Backhoe,420F IT	JWJ02031
7/3/2015	7501383	Tractor Backhoe,430F IT	RGS00582
7/5/2015	7501582	Excavator 245G Deere	FF245GXHEE600501
8/14/2015	7501909	Skid Steer Loader 299D	GTC01914
6/01/2015	7501971	Forklift Cat TL1255C 12K Tele	DHW00340
12/16/2015	7501994	JLG G12-55 12K Tele	160066458
6/26/2015	7502061	Excavator 245G Hitachi	HCMDCP60C00400102
6/26/2015	7502062	Motor Grader 672GP Deere	DW672GPCEF664763
7/6/2015	7502069	Excavator 245G Deere	FF245GXTEE600499
7/6/2015	7502070	Excavator 245G Deere	FF245GXTFE600682
8/3/2015	7502071	Cat TL255C Tele	DHW00343
7/10/2015	7502086	Tractor, Deere 5045E Ag. MFD	PY5045ECCB002943

7/9/2015	7502093	Forklift Cat TL1255C 12K Tele	DHW00492
7/25/2015	7502117	Crane Link Belt RTC8090	N4K3-3710
7/31/2015	7502141	Tractor, Massey 2635 Ag. MFD	FW681357
8/14/2015	7502170	Fork Lift, TL1255C 12K	DHW01310
8/14/2015	7502171	Fork Lift, TL1255C 12K	DHW00282
8/17/2015	7502176	SkidSteer Loader 333E Deere	1T0333EMLDE244411
8/13/2015	7502188	Loader 966M Cat	KJP00714
8/27/2015	7502217	Padder, Superior SPD-150	PM113
8/21/2015	7502221	Fork Lift, TL1255C 12K	DHW00606
9/11/2015	7502237	Forklift, TL1255C 12,000 lbs	DHW01414
9/11/2015	7502239	Forklift, TL1255C 12,000 lbs	DHW01412
9/11/2015	7502240	Forklift, TL1255C 12,000 lbs	DHW00487
9/21/2015	7502263	Forklift, TL1255C 12,000 lbs	DHW01077
9/25/2015	7502273	Fork Lift, TL1255C 12K	DHW01016
9/25/2015	7502287	Forklift, TL1255D 12,000lbs	ML700309
9/25/2015	7502288	Forklift, TL1255D 12,000lbs	ML700316
9/30/2015	7502290	Foklift, TL1255C 12,000lbs	DHW01032
10/2/2015	7502301	Trencher Ditchwitch RT45	CMWRT45XHD0001865
10/5/2015	7502305	244J loader	1LU244JXTZB036198
10/8/2015	7502312	Loader 244J Deer	1LU244JXEZB036344
10/7/2015	7502317	Forklift, TL1255C 12,000 lbs	DHW01464
10/9/2015	7502318	Roller CS56B Cat	L8H00759
10/21/2015	7502359	Crane Link Belt RTC8070 70 ton	DJ2-5979
10/22/2015	7502362	Loader 244J Deere	1LU244JXHZB032731
10/26/2015	7502368	Loader 244K Deere	1LU244KXCZB038926
10/28/2015	7502375	Fork Lift, Cat TH406C	GAT00299
10/28/2015	7502376	Fork Lift, Cat TH406C	GAT00183
10/28/2015	7502377	Fork Lift, Cat TH406C	GAT00310
10/28/2015	7502378	Fork Lift, Cat TH406C	MLH00832
11/6/2015	7502415	Loader 908M Cat	H8800417
11/6/2015	7502416	Loader 908M Cat	H8800413
11/9/2015	7502417	Loader 244J Deere	1LU244JXAB035190

11/12/2015	7502419	Loader 908M Cat	H8800416
11/12/2015	7502421	Loader 908M Cat	H8800414
11/16/2015	7601425	Manlift, Genie Z45 Art Boom	Z452515A-54553
12/15/2015	7701145	Roller, Wacker Walkbehind	101720122773

Blattner Energy has maintained the equipment per their respective PM requirements for the Blythe Solar Project.

Please contact me if you have any questions.

Regards,

T.J. Bird
Site Manager – Blattner Energy Inc.

Periodic Maintenance Agreement

Blattner Energy

1000 Dracker rd.

Blythe, Ca

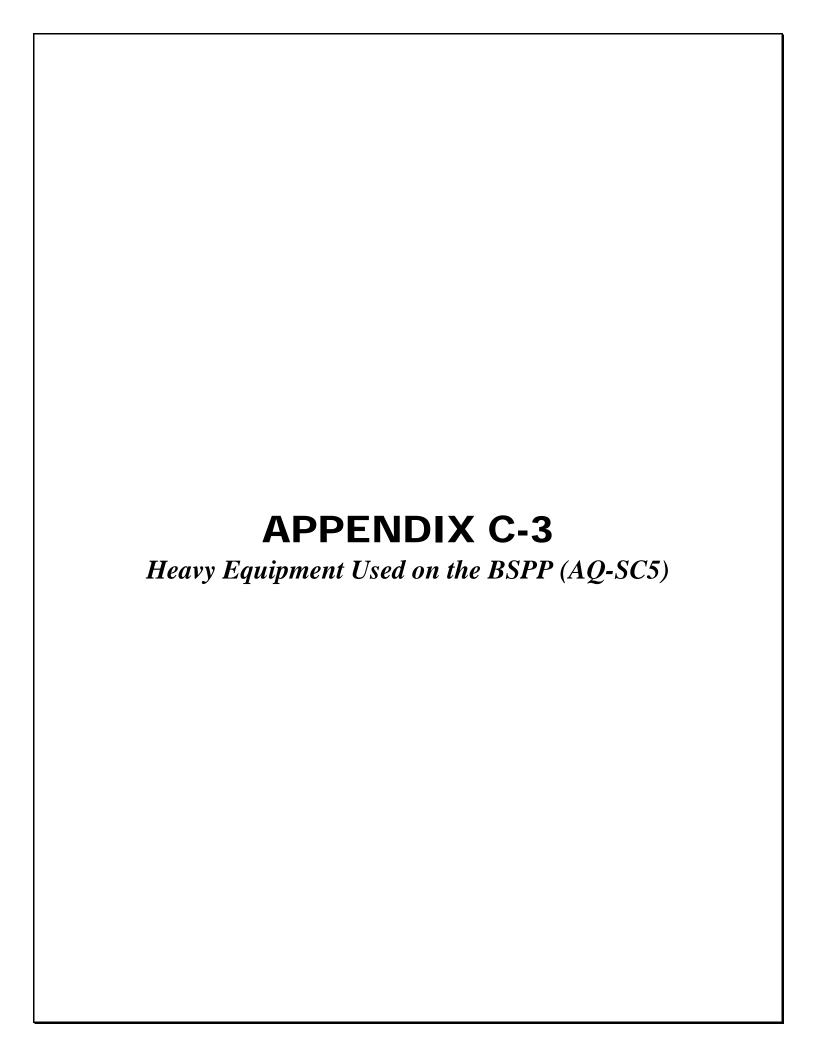
Project: Blythe Solar

RE: 6x6 water truck maintenance

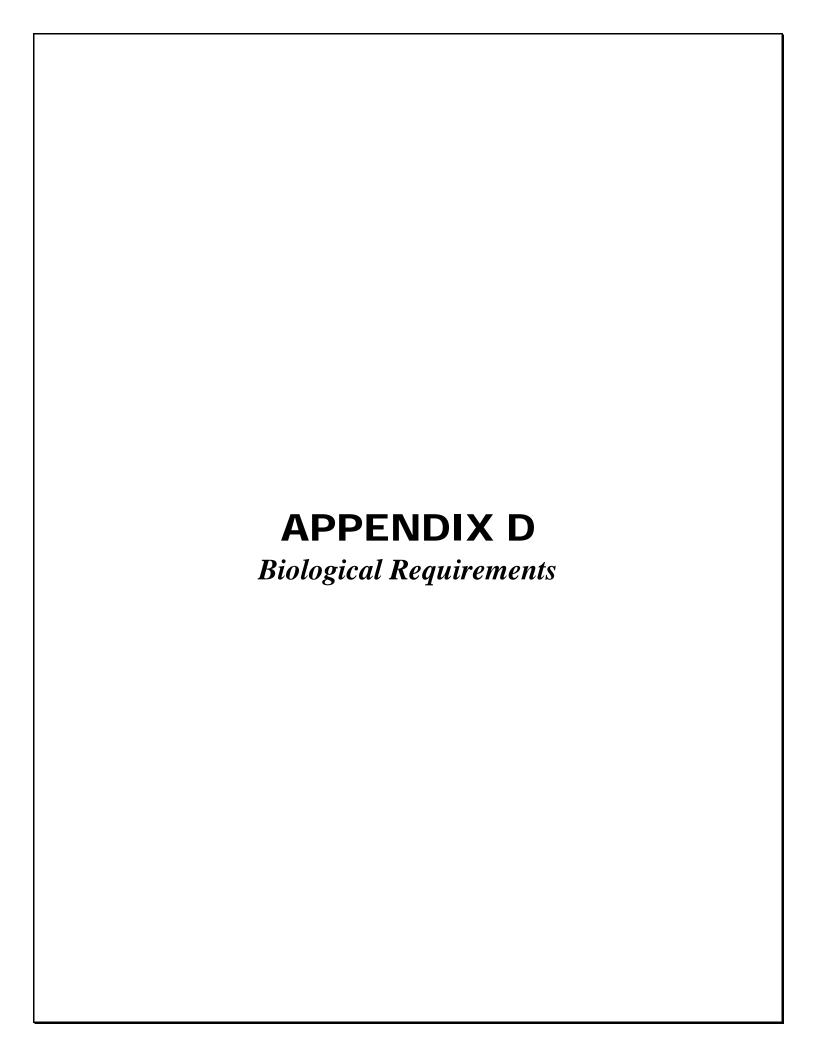
It is agreed that RMR Water Trucks will provide monthly PM services (oil changes, lubes, repairs, and inspections) on all the trucks rented from our company. Additionally, we will repair our trucks in a timely manner for all unplanned down time events (IE: flat tires and miscellaneous breakdowns) while we are working on the site.

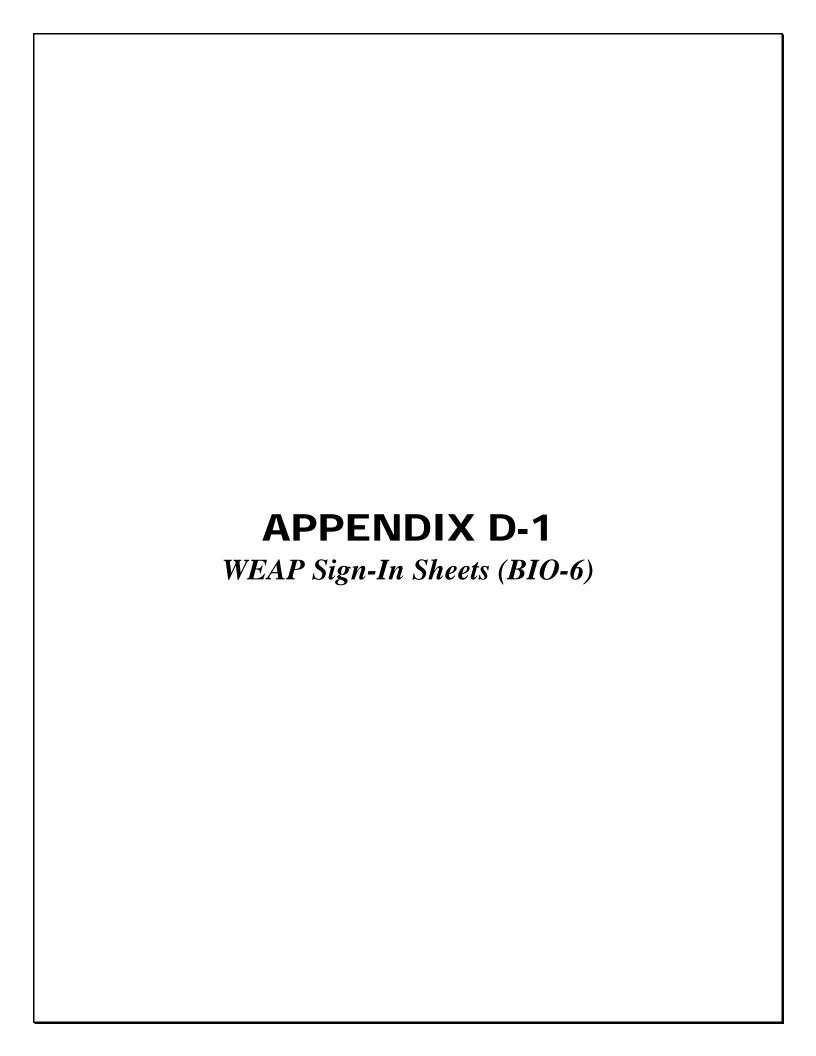
Deke Pike - President

RMR Water Trucks



	Blythe Solar P	ower Project										Janua	ry-16
Date	Equipment #	Type	Model or S/N	Engine Family	EIN#	< 6 Days on Site	< 50 HP	Engine TIER	TIER Record	Owner	Maint Letter/Rcrds	Days Expected on	Date Off Site
		**						_			On File	Site	
6/30/2015	245020	Skid Steer Loader 299C XPS HF	JSP01116			215	Yes	T4			Yes		
6/30/2015	245026	Skid Steer Loader 299C XPS HF	JSP02204			215	Yes	T4			Yes		
7/20/2015	313010	Motor Grader, JD 872GP ripper	DW872GPBE639415			195	Yes	T4			Yes		
9/1/2015	7500737	Skid Steer Loader 299D XHP	IJST00248		DY4D67		Yes	T4I	Yes	Ziegler	Yes		
11/9/2015	7501040	Tractor Backhoe,420F IT	JWJ02031	EPKXL04.4MK1	JS3654		Yes	T4					
7/3/2015	7501383	Tractor Backhoe,430F IT	RGS00582			212	Yes	T4			Yes		
7/5/2015	7501582	Excavator 245G Deere	FF245GXHEE600501	ESZXL05.2MXA	SG8N33	210	Yes	T4		RDO CA	Yes	440	
8/14/2015	7501909	Skid Steer Loader 299D	GTC01914			170	Yes	T4			Yes		
12/16/2015	7501994	JLG G12-55 12K Tele	160066458		MV5H59	46	Yes	T41	Yes	United Rental	Yes		
7/6/2015	7502069	Excavator 245G Deere	FF245GXTEE600499	ESZXL05.2MXA	FY7B65	209	Yes	T4		RDO CA	Yes	440	
7/6/2015	7502070	Excavator 245G Deere	FF245GXTFE600682	ESZVK05.2MXA	A105L95	209	Yes	T4		RDO CA	Yes	440	
7/10/2015	7502086	Tractor, Deere 5045E Ag. MFD	PY5045ECCB002943			205	Yes	T4			Yes		
7/25/2015	7502117	Crane Link Belt RTC8090	N4K3-3710		RW7B74	190	Yes	T4F		Mardian	Yes	180	
7/31/2015	7502141	Tractor, Massey 2635 Ag. MFD	FW681357			184	Yes	T4			Yes		
8/14/2015	7502170	Fork Lift, TL1255C 12K	DHW01310	EPKXL04.4MK1	K58M68	170	Yes	T4		Quinn Cat Rental	Yes	28	
8/14/2015	7502171	Fork Lift, TL1255C 12K	DHW00282	DPKXL04.4MK1	WM9U35	170	Yes	T4		Quinn Cat Rental	Yes	28	
8/17/2015	7502176	SkidSteer Loader 333E Deere	1T0333EMLDE244411			167	Yes	T4		RDO CA	Yes	28	
8/13/2015	7502188	Loader 966M Cat	KJP00714		TJ8W68	171	Yes	T4		Empire Cat	Yes	28	
8/27/2015	7502217	Padder, Superior SPD-150	PM113		LC5F89	157	Yes	T4I	Yes	World Wide Rental	Yes		
8/21/2015	7502221	Fork Lift, TL1255C 12K	DHW00606	DPKXL04.4MK1		163	Yes	T4	Yes	Quinn Cat Rental	Yes		
9/11/2015	7502237	Forklift, TL1255C 12,000 lbs	DHW01414		NJ7C45	142	Yes	T4I	Yes	Empire Cat	Yes		
9/11/2015	7502239	Forklift, TL1255C 12,000 lbs	DHW01412	EPKXL04.4MK1	GL7B78	142	Yes	T4		Empire Cat	Yes		
9/11/2015	7502240	Forklift, TL1255C 12,000 lbs	DHW00487	CPKXL04.4MK1	EE9W33	142	Yes	T4		Empire Cat	Yes		
9/21/2015	7502263	Forklift, TL1255C 12,000 lbs	DHW01077		HBBE88	132	Yes	T4I	Yes	Empire Cat	Yes		
9/25/2015	7502273	Fork Lift, TL1255C 12K	DHW01016		BN4N66	128	Yes	T4I	Yes	Empire Cat	Yes		
9/25/2015	7502287	Forklift, TL1255D 12,000lbs	ML700309	FPKXL04.4MT1		128	Yes	T4		Quinn Cat Rental	Yes		
9/25/2015	7502288	Forklift, TL1255D 12,000lbs	ML700316	FPKXL04.4MT1		128	Yes	T4		Quinn Cat Rental	Yes		
9/30/2015	7502290	Foklift, TL1255C 12,000lbs	DHW01032			123	Yes	T4		Empire Cat	Yes		
10/5/2015	7502305	244J loader	1LU244JXTZB036198		VS6T33	118	Yes	T4F	Yes		Yes		
10/8/2015	7502312	Loader 244J Deer	1LU244JXEZB036344		FS3P48	115	Yes	T4F	Yes	RDO CA	Yes		
10/7/2015	7502317	Forklift, TL1255C 12,000 lbs	DHW01464	EPKXL04.4MK1		116	Yes	T4		Empire Cat	Yes		
10/9/2015	7502318	Roller CS56B Cat	L8H00759	EPKXL04.4MK1		114	Yes	T4		Empire Cat	Yes		
10/21/2015	7502359	Crane Link Belt RTC8070 70 ton	DJ2-5979			102	Yes			Bigge Crane	Yes		
10/22/2015	7502362	Loader 244J Deere	1LU244JXHZB032731		SR8J47	101	Yes	T4I	Yes	RDO CA	Yes		
10/26/2015	7502368	Loader 244K Deere	1LU244KXCZB038926		PG6K36	97	Yes	T4F	Yes	RDO CA	Yes		
10/28/2015	7502375	Fork Lift, Cat TH406C	GAT00299	EPKXL04.4MK1	MV7R84	95	Yes	T4		Ziegler	Yes		
10/28/2015	7502376	Fork Lift, Cat TH406C	GAT00183	DPKXL04.4MK1	GS3N55	95	Yes	T4		Ziegler	Yes		
10/28/2015	7502377	Fork Lift, Cat TH406C	GAT00310	EPKXL04.4MK1	TL7W45	95	Yes	T4		Ziegler	Yes		
10/28/2015	7502378	Fork Lift, Cat TH406C	MLH00832	EFPXL03.4.ADC	EP6U49	95	Yes	T4		Ziegler	Yes		
11/6/2015	7502415	Loader 908M Cat	H8800417	DKBXL03.3EKD	BP5J33	86	Yes	T4		Ziegler	Yes		
11/6/2015	7502416	Loader 908M Cat	H8800413	DKBXL03.3EKD	FK8R47	86	Yes	T4		Ziegler	Yes		
11/9/2015	7502417	Loader 244J Deere	1LU244JXAB035190		81241	83	Yes	T4F	Yes	RDO CA	Yes		
11/12/2015	7502419	Loader 908M Cat	H8800416	DKBXL03.3EKD	AU6A54	80	Yes	T4F	Yes	Ziegler	Yes		
11/12/2015	7502421	Loader 908M Cat	H8800414	DKBXL03.3EKD	DG9S39	80	Yes	T4		Ziegler	Yes		



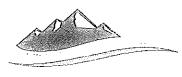




Certification of Completion Worker Environmental Awareness Program (WEAP) Training

Mo	<u>Limployeel/ame</u>	TileConpany/	\ Sipalue
1	DARE STALLINGS	Commission 1 pg Bu	Daw Mallings
2	Chousen Flrais	RMR	Carrie Carrier
3	Trewor Larimore	BEI	Fredom
4			
5			
6			24A - 171 1 1 1 1 1 1 1 1 1
7			
8			11 Y 1817 - 111 / AUDITORNIU GERMANI POLITICA E SER SER SELECIO GEOGRAFIA GERMANI GERMANI POLITICA POLITICA P
9			
10			
11			
12			
13		·	
14			
15			
16			
17			
18	-		
19			
20			
21			
22			
23			
24			•
25			
26			
27			
28			
29			•
30			
ultural	Trainer:	Signature:	Date:

Cultural Trainer:	Signature:	Date:
Paleontology Trainer:	Signature:	Date:
Biology Trainer: Tame Hall	Signature:	Date: 1-4/5



Certification of Completion Worker Environmental Awareness Program (WEAP) Training

Nb.	<u>lāujloy</u>	eellame	HEATSING,		Squalue
1	TERRY	Magre	HEATSING	16	7 XM on
2	7				
3					
4	-				
5					The state of the s
6					
7					
8					
9					
10					
11			· · · · · · · · · · · · · · · · · · ·		
12			**************************************		and the second second control of the second
13	- The second sec				
14					
15	·				
16	· · ·				
17					
18	-				
19					
20					
21					
22	_				
23					
24	_		A THE STREET STREET		
25					
26					
27					
28	_				
29					
30					
ultural	Trainer:		Signature:		Date:

Cultural Trainer:	Signature:	Date:
Paleontology Trainer:	Signature:	Date:
Biology Trainer: Jamie Mall	Signature: Jack fall	Date: _/-5-15
		



Retraining Certification of Completion Worker Environmental Awareness Program (WEAP) Training

This is to certify these individuals have completed a mandatory Bureau of Land Management-approved Worker Environmental Awareness Program (WEAP). The WEAP includes pertinent information on cultural, paleontological, and biological resources for all personnel (that is, construction supervisors, crews, and plant operators) working on site or at related facilities. By signing below, the participant indicates that he/she understands and shall abide by the guidelines set forth in the program materials. Include this completed form in the Monthly Compliance Report.

Mb.	lamployeg Mame	Tille/Company	Squature,
1	Hogo Huxa	BEL	Hagy Ryske
2	BORKET VAINEZ	BLATTIKE CO.	A sout lastell
3	JOSEPH LODEZ	BLATTNER.	Longin xon
4	Jes Eph Murally		
5	EDWARD SHAZAR	Blattach	E Soland
6	Christian Harmon	Righthuc	and
7	Samundancz	A-LE	Laveler out
8	PAFAEL DUMAN	BLATTNER CO	MW H
9	CHEISTAPHER RODEIGUEZ	BUTT	MILC.
10	Tyler Inman	Blattnec	The Lours
11	MarkHellebrandi	Blottner	TARRIA TO
12	Phil Buchitz	Blattuer	Lh Buckt
13	Jose L. Molina	11	Josep Woline
14	Ray Rangel	Blattuce	NERDE
15			,
16			
17			
18			
19			
20			
21			
22			
23			
24			•
25			
26			
27			
28			
29			
30			

Signature:

Signature:

Signature:

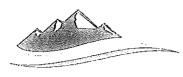
Date: _

rexx 9. here x x a grant of the

Cultural Trainer:

Paleontology Trainer:


Biology Trainer: Jamie Hall



Certification of Completion Worker Environmental Awareness Program (WEAP) Training

Nb.	- Jāmployga Name	THE Company ELECTRICAL / KOONTE WASHER ELECTRICIAN / KOONTE WASHER Main Income	Signature
1	Jonathon Lenmark	ELECTRICAL / KOONTELL LONE	Jan Hermert
2	THOMS 1040	ELECTRICIAN/ KOUNTZ WASHER	The farmer
3	6006901 M9(109014	Minlaine	Dell.
4	The second secon		
5			
6			
7			
8			AND
9			
10			CANALAGA BARANGA CONTON
11			
12			
13		·	
14			
15			Managari Sara
16			
17			the state of the s
18			
19			
20			
21			
22			
23			
24			•
25			
26			
27			
28			
29			
30			
Cultural	Trainer:	Signature:	Date:

Cultural Trainer: Si	gnature:	Лate:
Paleontology Trainer:Si	gnature:	Date:
The second secon	gnature:	Date: 1-1/-16



Biology Trainer: Jame Hall

Certification of Completion Worker Environmental Awareness Program (WEAP) Training

This is to certify these individuals have completed a mandatory Bureau of Land Management-approved Worker Environmental Awareness Program (WEAP). The WEAP includes pertinent information on cultural, paleontological, and biological resources for all personnel (that is, construction supervisors, crews, and plant operators) working on site or at related facilities. By signing below, the participant indicates that he/she understands and shall abide by the guidelines set forth in the program materials. Include this completed form in the Monthly Compliance Report.

Np.	lanployeelkane Javier Nuñez	TileCompany	Signature
1	Jayler Nuner	LAROK I BLATTWER G	& Olar Jun
2		LAROR BLATTWER G /NEXTVACKE	9/1/1/1
3			
4		000000000000000000000000000000000000000	
5			
6			
7			
8			
9			
10			
11			
12			
13			
14			
15			
16			
17			
18			
19			
20			
21			
22			
23			
24			•
25			
26			
27			
28			
29			
30	<u></u>		
Cultural	Trainer:	Signature:	Date:
Paleonto	ology Trainer:	Signature:	Date:

Signature: _




Certification of Completion Worker Environmental Awareness Program (WEAP) Training

Nb.	Employee Name	Tille/Company	, Signature
1	Michael Benavides	BLATTNER	Meta Bernette
2	I food left in persona	I truckbed by mistake	
3			Special Control of the Control of th
4			
5			
6			
7			
8			
9			
10			
11			and the second s
12			
13			
14			
15			
16			
17			
18			
19			
20			
21			
22			
23			
24			
25			
26 27			
28			
29			
30			
	Trainer:	Signature:	Date:
	ology Trainer:	Signature:	Date: Date:
Biology '	Trainer: Jamie Mall	Signature: June Hall	Date: 1-17-16



Certification of Completion Worker Environmental Awareness Program (WEAP) Training

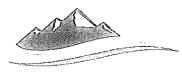
Nb.	<u> Buployee</u> Name	BillaCoupany	Signature
1	Lino Velasquez	TPILLIUM	Log well wage
2	Janie Hernandez	Trillium	Hame Bernand
3	JIAMIES DiAZ	trillium	Cours Dear
4		. , ,	
5			
6	# CERTIFICATION CONTROL OF THE CONTR		
7			
8			
9			
10			
11	***************************************		
12		***************************************	
13			
14			
15			
16			
17			
18			
19			
20			
21			
22	4.4.4		
23			
24			
25		-	
26			
27			
28			
29			
30			
Cultural	Trainer:	Signature:	Date:
vnoloif	ology Trainer:	Signature:	Date:



Certification of Completion Worker Environmental Awareness Program (WEAP) Training

Nb.	Langloyee Name	Till/Company	Signature
1	William Coneo	Local 944	B. Lander
2	David 1000	944	finding the state of the state
3	Emmanuel Ramirez	Local 944	Linus Allient
4	Ruben Sandoval	local 944	Waste A.P
5	1		
6			
7			
8			
9			
10			
11			
12			
13			A STATE OF THE STA
14			
15			
16			
17			
18			
19			
20			
21			VANO,
22			
23			
24			•
25			
26			
27			
28	Address of the Control of the Contro		
29			
30			
Cultural	Trainer:	Signature:	Date:


Cultural Trainer:	Signature:	Date:
Paleontology Trainer:	Signature:	Date:
	Signature:	Date: 1-2016
3)		



Certification of Completion Worker Environmental Awareness Program (WEAP) Training

Nb.	lämployee Name	TilleCompany	Signature
1	Aronal Sandez	Sort / Rhathner Foreman Blattner	
2	Armando Sundez	Farences / Blatimer	A
3	Valuation of the state of the s		
4			·
5			
6			
7			
8			
9			
10			
11			
12			
13			
14			
15			
16			
17			
18			
19			
20			
21			
22			
23			
24			•
25			
26			
27			
28			
29			
30			
ultural	Trainer:	Signature:	Date:

Cultural Trainer:	Signature:		Date: _	
Paleontology Trainer:	Signature:		Date: _	
Biology Trainer:	Signature:		Date: _	1/25/16
~ ,	•	and the same of th		, ,



Certification of Completion Worker Environmental Awareness Program (WEAP) Training

Nb.	Employee Name	Tilla/Company	Synature Carrio McBraya
1 (Chris McBrayer	FE GE Orion	Chair McBrauge
2			V
3		·	
4			
5			
6			
7			
8			
9			
10			
11			- Maria de como de Constante do
12			The second secon
13			
14			
15			
16			
17			
18	`		
19			
20			
21			
22			
23			
24			•
25			
26			
27			
28			
29			
30			
) 1/ T	77	0. (D (

Cultural Trainer:	Signature:		Date: _	
Paleontology Trainer:	Signature:		Date: _	
Biology Trainer:	Signature:	Morle	Date: _	1/26/1

* Note: Foreman Chris says cesar & Anthony were not responsible and someone else probably but it in there, but he will check all his crew & Ceruilication of Completion buggies daily now,



SOLAR CONSTRUCTION

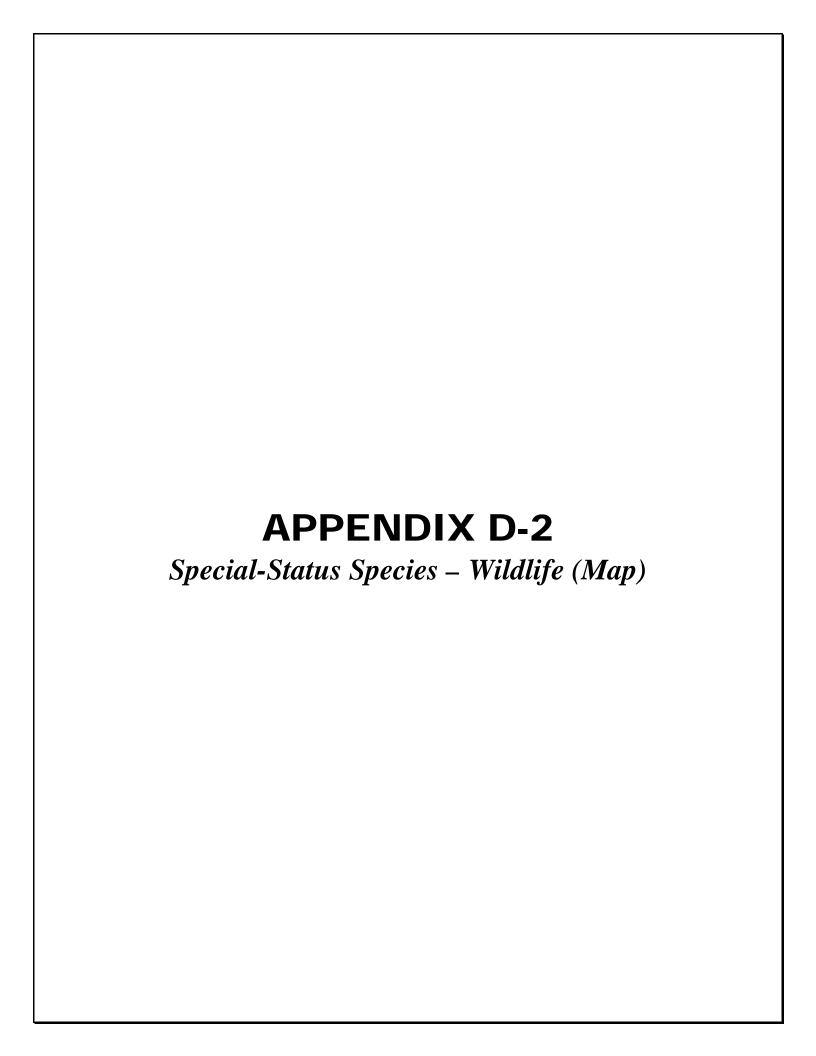
Trash retraining

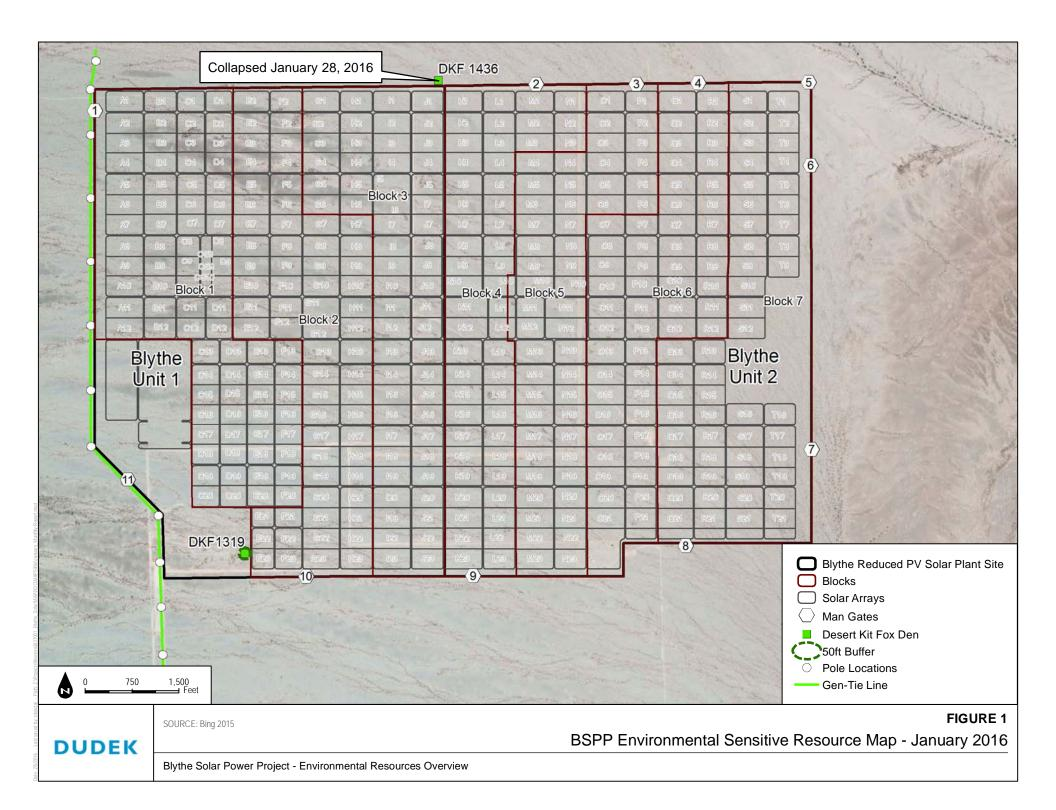
Worker Environmental Awareness Program (WEAP) Training

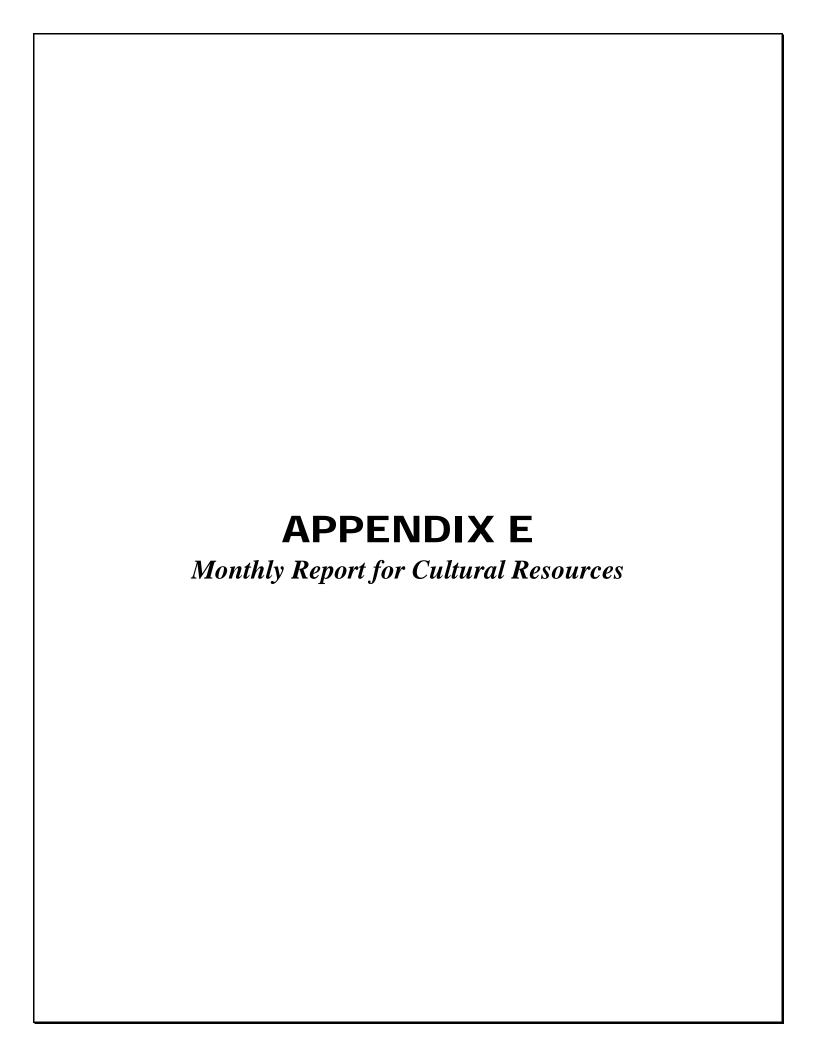
This is to certify these individuals have completed a mandatory Bureau of Land Management-approved Worker Environmental Awareness Program (WEAP). The WEAP includes pertinent information on cultural, paleontological, and biological resources for all personnel (that is, construction supervisors, crews, and plant operators) working on site or at related facilities. By signing below, the participant indicates that he/she understands and shall abide by the guidelines set forth in the program materials. Include this completed form in the Monthly Compliance Report.

lamployeelleme : Tille/Company Signature GONIZALES BLATTNER HITHONY ABABA ATHER Park 3 Nextracker 4 5 6 7 8 9 10 11 12 13 14 15 16 17 18 19 20 21 22 23 24 25 26 27 28 29 30

Cultural Trainer:	Signature:	Date: .	
Paleontology Trainer:	Signature:	Date:	
	Signature: Signature	Date:	1-27-16







Blythe Solar Power Project (09-AFC-6C) MCR for Cultural Resources in Unit 1

CUL-15: Worker Environmental Awareness Program (WEAP)

Requirement: Submit past 30 days of training records

Workers Environmental Awareness Program

Every Person employed or present on the ROW, including specialty subcontractor personnel, has been instructed in environmental compliance through the Workers Environmental Awareness Program, which includes a training video and verbal instruction. In each case the new employee has signed a roster providing proof of his/her participation and received a hard-hat sticker to provide job-site training verification.

CUL-16: Construction Monitoring Program

There were no compliance issues this month.

Requirement: Submit a summary report of construction-related monitoring and any new DPR 523A forms.

Ground disturbing activities were observed by CEC - approved Cultural Resources Monitors (CRMs) and Tribal Cultural Consultants (TCCs). Table 1 lists the number of CRMs and TCCs onsite during the month of January.

Table 1. CRMs and TCCs onsite during January (by day)

January 2016				
Date	Number of CRMs	Number of TCCs		
1/4/2016	1	1		
1/5/2016	1	1		
1/6/2016	1	1		
1/7/2016	1	1		
1/11/2016	1	1		
1/12/2016	1	1		
1/13/2016	1	0		
1/14/2016	1	1		
1/15/2016	1	1		
1/20/2016	1	1		
1/25/2016	1	1		
1/26/2016	1	1		
1/27/2016	1	1		
1/28/2016	1	0		

Number of Isolate Forms submitted- 0

Number of Site Forms submitted-0

Construction activities were monitored in Unit 1 and associated access roads, consisting primarily of removal of pilings, trenching for cable placement, and excavation at inverter foundations. Zero artifacts were found during the month of January 2016.

Blythe Solar Power Project (09-AFC-6C) MCR for Cultural Resources

CUL-16: Worker Environmental Awareness Program (WEAP)

Requirement: Submit past 30 days of training records

Workers Environmental Awareness Program

Every Person employed or present on the ROW, including specialty subcontractor personnel, has been instructed in environmental compliance through the Workers Environmental Awareness Program, which includes a training video and verbal instruction. In each case the new employee has signed a roster providing proof of his/her participation and received a hard-hat sticker to provide job-site training verification.

CUL-16: Construction Monitoring Program

There were no compliance issues this month.

Requirement: Submit a summary report of construction-related monitoring and any new DPR 523A forms.

Ground disturbing activities were observed by CEC - approved Cultural Resources Monitors (CRMs) and Tribal Cultural Consultants (TCCs). Table 1 lists the number of CRMs and TCCs onsite during the month January.

Table 1. CRMs and TCCs onsite during January (by day)

January 2016


	Number of	Number of
Date	CRM	TCC
1/4/16	3	2
1/5/16	3	3
1/6/16	3	3
1/7/16	3	3
1/7/16	3	3
1/8/16	1	1
1/11/16	3	3
1/12/16	3	3
1/13/16	3	3
1/14/16	3	3
1/15/16	1	3
1/18/16	3	3
1/19/16	3	3
1/20/16	3	3
1/21/16	3	3
1/22/16	1	1
1/25/16	3	3
1/26/16	3	3

January 2016

Date	Number of CRM	Number of TCC
1/27/16	3	3
1/28/16	3	3
1/29/16	1	1

Number of Isolate Forms submitted- 2 Number of Site Forms submitted- 0

All initial ground disturbing construction activities were monitored in BSPP Unit 2 during January, 2016. The construction activities consisted of road subgrade, ground preparation, cable trenching, pole remediation, and kit fox den collapse. Two (2) isolated archaeological resources were identified within BSPP Unit 2 construction areas during the month of January, 2016. No newly identified archaeological sites were identified during the month of January. DPR 523 forms for all newly identified resources have been prepared and have been provided to the Energy Commission and BLM under confidential cover.





Pasadena Office 150 S. Arroyo Parkway, 2nd Floor Pasadena, CA 91105 Tel

Ms. Mary Dyas, CPM (09-AFC-06C) California Energy Commission 1516 Ninth Street Sacramento, CA 95814

January 31, 2016

RE: PAL-5, Summary of paleontological monitoring and mitigation activities at the Blythe Solar Power Project (BSPP) for the period of January 2016

Dear Ms. Dyas,

This letter is to update you on SWCA Environmental Consultants paleontological monitoring and mitigation activities at the BSPP site during the period of January 1st through January 31st, 2016. Project WEAP training was provided to construction staff during this period, per the terms of Condition of Certification PAL-4.

No construction-related grading, excavation, trenching, or augering in areas where potential fossil-bearing materials have been identified took place during this period. Consequently, no paleontological monitoring took place, per the terms of Condition of Certification PAL-5.

No fossil localities were recorded and no fossils were collected during the monitoring period. No significant fossil resources were impacted by construction activity, and no concerns regarding paleontological resources were identified during paleontological monitoring.

It is a pleasure working with you on this project. If you have any questions please do not hesitate to contact me at

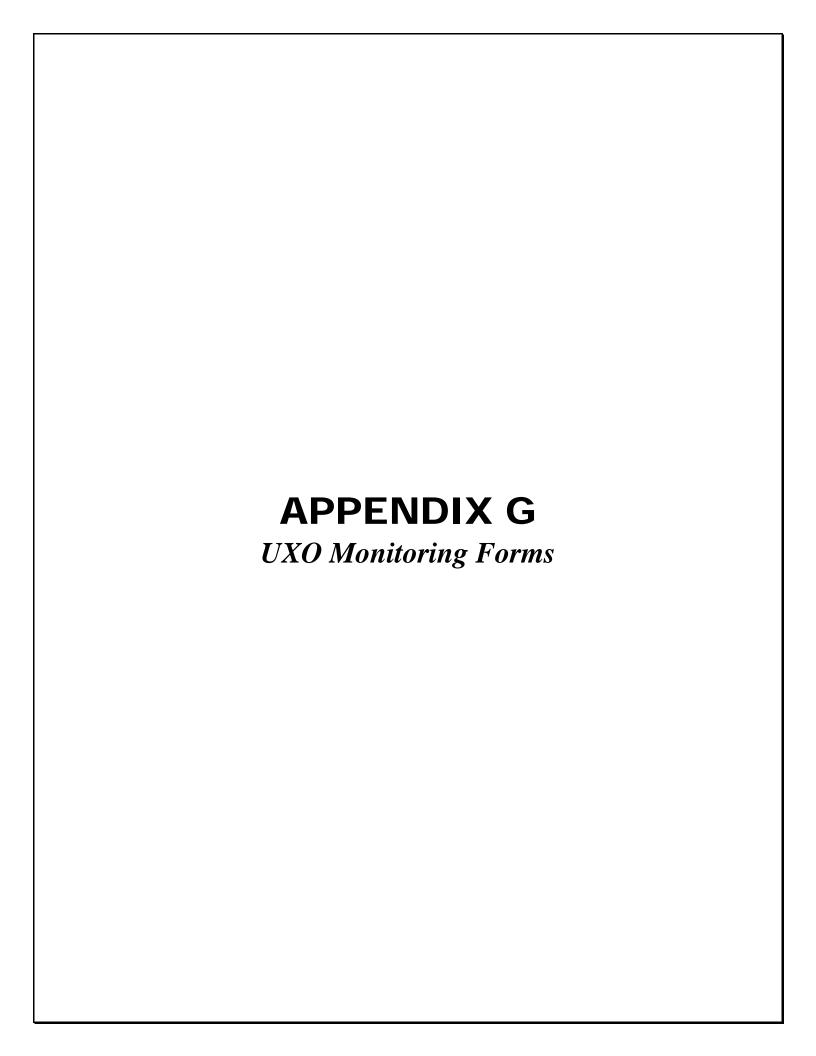
Respectfully,

Cara Corsetti, M.S.

Cara Cost

Senior Principal

Paleontological Resources Specialist, BSPP





Engineering/Remediation Resources Group, Inc. 4585 Pacheco Blvd. Martinez, CA 94553



February 3, 2015 Ref.: 2015-081

January 2016 UXO Monitoring Report, Blythe Solar Power Project

- 1. Name/Location of Work Area/s: Blythe, CA
- 2. Was munition/munitions debris/unexploded ordnance/small arms identified? Yes
- **3. Monthly Weather Conditions:** Mostly sunny with a low of 34 and a high of 82; highest winds were 47 MPH.
- 4. Personnel on Site:

ERRG –David French.

Blattner Energy - Jeff Barry, T.J. Bird

Dudek - Amy Anderson, Abby Bergsma

TCC CRIT - Angelo Gonzales, Marcello Moreno, Keith Nopha, Noah Charles, Albert Chavez,

Brian Etsitty

BLM – Hannah Buckley

5. Safety Inspection/Safety Memo/s

Lost time accidents? None

Was Trenching/Scaffolding/High Volt Electrical/High Work Done? Yes

Was Hazardous Material/Waste Released into the Environment? No

Were Quality Control inspection Performed? No

Were Job Safety Meetings Held? Yes

Other: None to report

6. Work Performed

General: Observed trenching operations and grading of roads. Several daily spot checks of the area were made.

Unit 1 – No activity.

Unit 2 – Observed daily operations.

T-line – No activity.

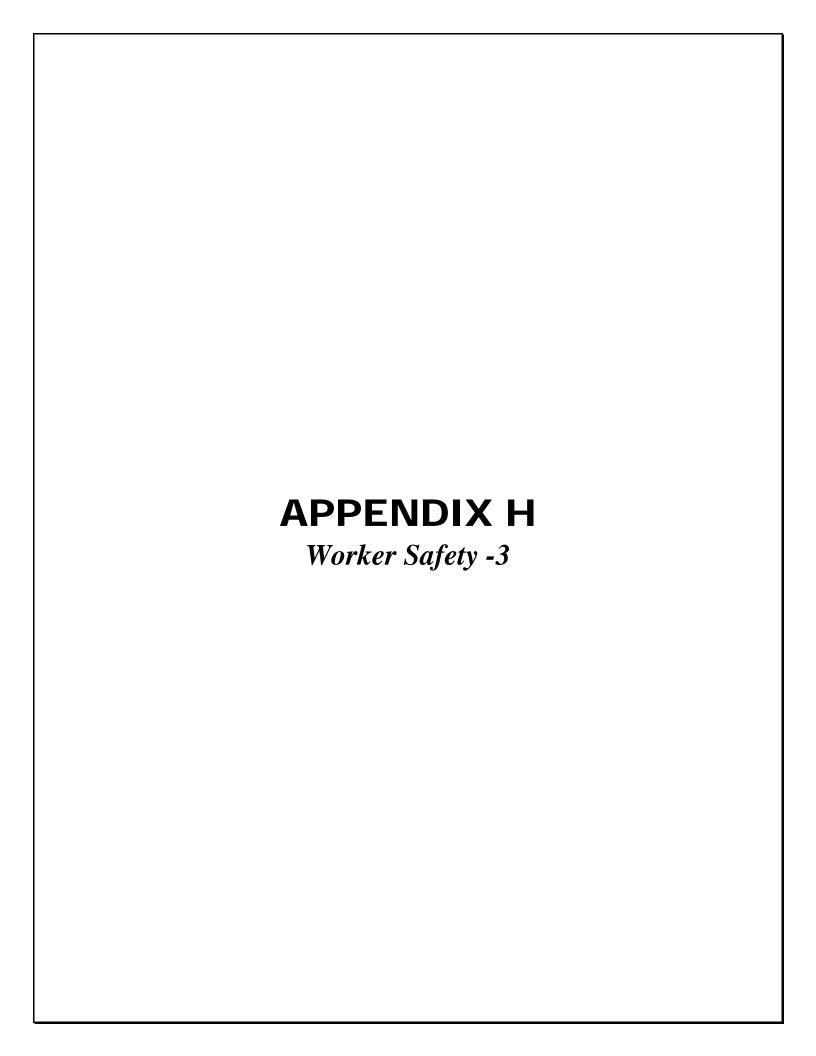
7. UXO/MEC/Small Arms Discovery

None.

Submitted by:

Dave Williams

MEC Operations Manager



Blattner Energy Inc. (BEI) Monthly Compliance Report

January 2016

- BEI held site orientation for 3 subcontractors and 7 Blattner Employees during the month of January. GE had 1 employee, HeatSinc had 2 and Koontz & Wagner had 1 employee.
- The safety management team conducted orientations for subcontractor groups as well as new hire Blattner Employees. JHA meetings are being observed and participated in by Blattner Energy management. The safety management team would also observe all work throughout the day to help with any compliance issues. Temperatures have moved consistently under 80 degrees but hydration continues to be trained. Blattner continues to conduct monthly audits and monthly tool inspections. Blattner's C.A.T.S. process has been implemented and behavior based safety observations are being completed. Blattner management has been conducting a weekly safety drive through. Blattner also held an American Red Cross, First Aid/CPR/AED training for 24 Blattner team members.
- At this time there are no unresolved safety situations and there were six incidents on site.

1/11/16

At 9:45 AM, EE1 and EE2 were placing PV Panels on the racking system. When EE1 took out a PV panel from the box and rotated it to place it on the racking system, he felt a "sharp" pain on his left wrist.

The employee informed his foreman what happened and his foreman proceeded to bring him into the office. After applying ice to the affected area, the employee stated that he was ready to go back to work; his foreman assigned him to another task for the rest of the day to allow him to recover.

- Direct Causes: "Sharp Pain" on left wrist.
- **Indirect Causes**: Panels must be lifted from the pallet in a vertical position and must be accommodated in a horizontal position.
- **Basic Cause**: Repetitive movements.
- **Recommendations to prevent a recurrence**: Stretch & Flex regularly and Task Rotation.

1/18/16

At 6:45am, Operator #1 and Operator #2 were moving front end loaders out from the laydown area. Operator #1 was operating front end loader #7502415 and Operator #2 had front end loader #7502312. Operator #2 drove off first, followed by Operator #1. When both operators were about to leave the laydown area, Operator #2 noticed an ATV approaching towards him. At this time Operator #2 slowed down to yield and was hit by Operator #1, causing a crack on the left side of the rear hood.

- **Direct Causes**: Operator #1 struck Operator #2
- **Indirect Causes**: Operator #1 didn't pay attention to Operator #2 yielding.
- **Basic Cause**: Operator #1 not keeping his eyes on path
- **Recommendations to prevent a recurrence**: Always keep your eyes on your path of travel.

1/20/16

At approximately 7:00 am the panel set crew discovered that one of their front end loaders had a damaged window. EE discovered the window when EE was performing a walk around inspection. EE stated the glass was spider webbed, so in order to safely operate it they had to remove the glass. EE stated that nothing was wrong with the loader at the end of their shift the previous day and when the night crew foreman was interviewed he stated that they never use the loaders and they were not working anywhere near the parked loader.

• Direct Causes: Damaged window in loader

Indirect Causes: N/ABasic Cause: N/A

• **Recommendations to prevent a recurrence**: Continue to ask employees to bring damages forward so we are able to learn from any possible mistakes or correct any unsafe operations.

1/21/16

At approximately 4:00 pm, off load crew was helping to stage panels in the "G" array. OP2 was placing the panels near the array then OP2 would disperse them out into the array. OP1 placed one set of double stacked panels further into the road then usual and when OP2 backed out of the array, OP2 did not notice the different placement and backed into the double stack. This caused the top pallet to fall off the stack landing on the ground damaging 3 of the panels. 3 panels on the bottom pallet were also damaged. OP1 stated that the pallets are usually placed at the end of the array not in the road. OP2 stated that he thought it would be more convenient for OP1 but did not communicate the change in placement.

- Direct Causes: Loader hitting pallets
- **Indirect Causes**: Pallets placed further into the road
- **Basic Cause**: Not communicating the change in placement of the panels
- **Recommendations to prevent a recurrence**: Communicate all change of plans when they are made, update JHA to reflect possible new hazards and make sure everyone is aware of the changes.

<u>1/27/16</u>

At approximately 11:45 A.M., EE was getting into a skid steer to move it out of his way. When EE proceeded to close the door from the inside of the equipment, a gust of wind came up and slammed the door, catching the back of his right hand against the door latch.

EE tried to work through it, but towards the end of the day his hand began to swell up and reported it to his foreman. EE did get an X-ray on his right hand and the results came back as a mild bruise.

- **Direct Causes**: Door closed on employee's hand
- **Indirect Causes**: Employee didn't have a full grip on the door, allowing him to lose control.
- **Basic Cause**: Windy conditions.
- **Recommendations to prevent a recurrence**: Always pay attention to weather conditions

1/28/16

At approximately 12:30 PM, EE was driving the RTFL #7502093 after changing the Fork-Carriage Assembly. Due to the uneven ground conditions the Fork-Carriage Assembly began to shake and fell off. After the Fork-Carriage Assembly fell off, EE accidently drove forward hitting/bending the spreader bar.

- **Direct Causes**: Bent spreader bar
- Indirect Causes: Not properly attaching Fork-Carriage Assembly to the RTLF
- Basic Cause: Driving on uneven surface
- **Recommendations to prevent a recurrence**: Take the time to properly install your equipment to make sure it is secured