DOCKETED	
Docket Number:	23-OPT-02
Project Title:	Darden Clean Energy Project
TN #:	258572
Document Title:	Data Response Set 6 - Appendix D REV 1 DR TSD-1 BRA Vol 3
Description:	Includes the PG&E Downstream Network Upgrades Addendum to the Biological Resources Assessment for the Darden Clean Energy Project, provided in response to REV 1 DR TSD-1 as Appendix D of Response Set 6.
Filer:	Evelyn Langsdale
Organization:	Rincon Consultants
Submitter Role:	Applicant Consultant
Submission Date:	8/19/2024 5:42:18 PM
Docketed Date:	8/20/2024

## Appendix D - Volume 3

Addendum to the Biological Resources Assessment for the Darden Clean Energy Project - Appendix A Figures

Figure 7a CNDDB 10-Mile Search Results **PG&E Downstream Network Upgrades for** the Darden Clean **Energy Project** Fresno, Merced, and Kern Counties, California 1 Mapbook Page 10-Mile Buffer PG&E Downstream Upgrades
Study Areas **CNDDB** Natural Communities 152 Substation Source:
CNDDB (August 2024)
The occurrences shown on this map represent the known locations of the species listed here as of the date of this version. There may be additional occurrences or additional species within this area which have not yet been surveyed and/or mapped. Lack of information in the CNDDB about species or an area can never be used as proof that no special RINCON CONSULTANTS, INC.
Page 2 of 21 Imagery provided by ESRI and its licensors © 2024.

Figure 7b CNDDB 10-Mile Search Results

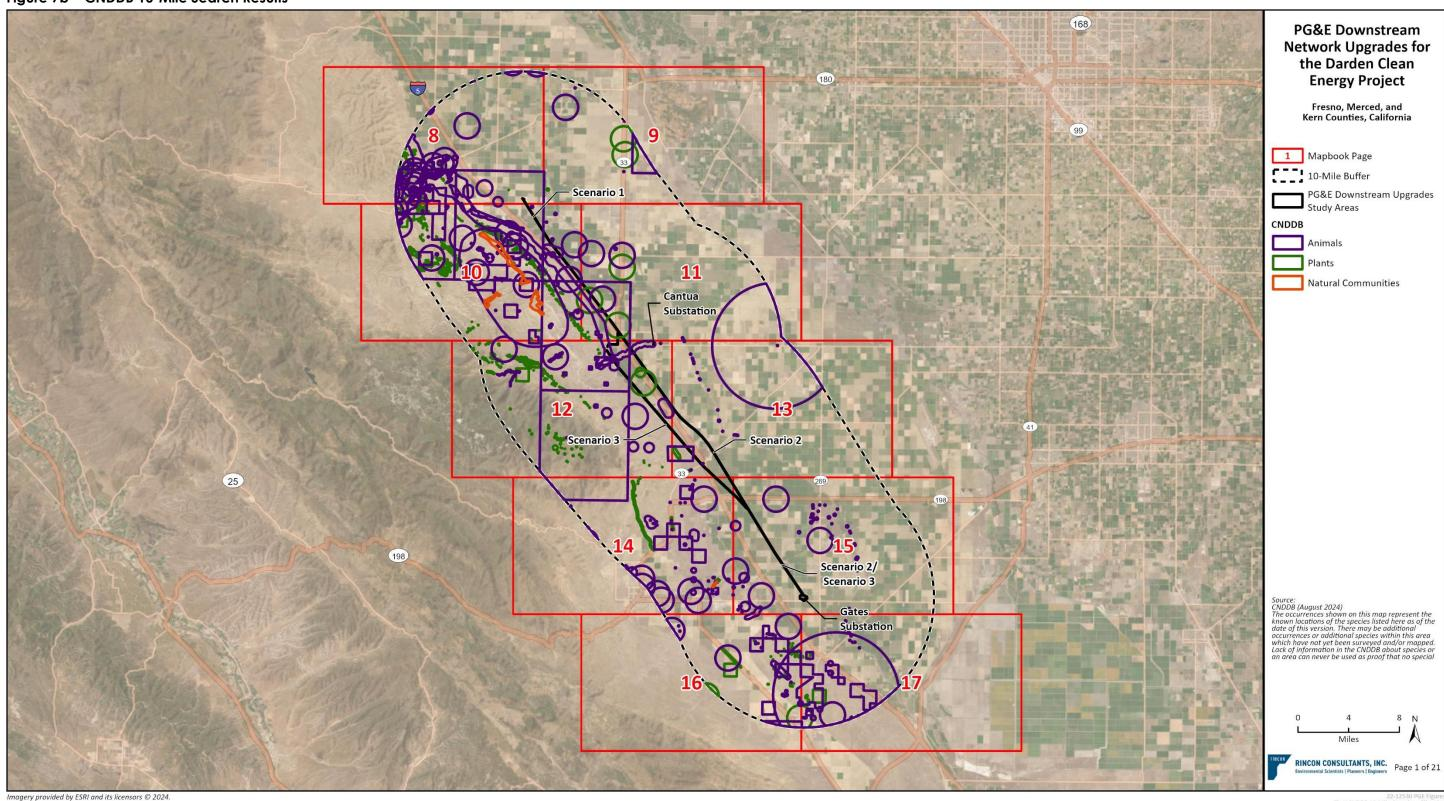
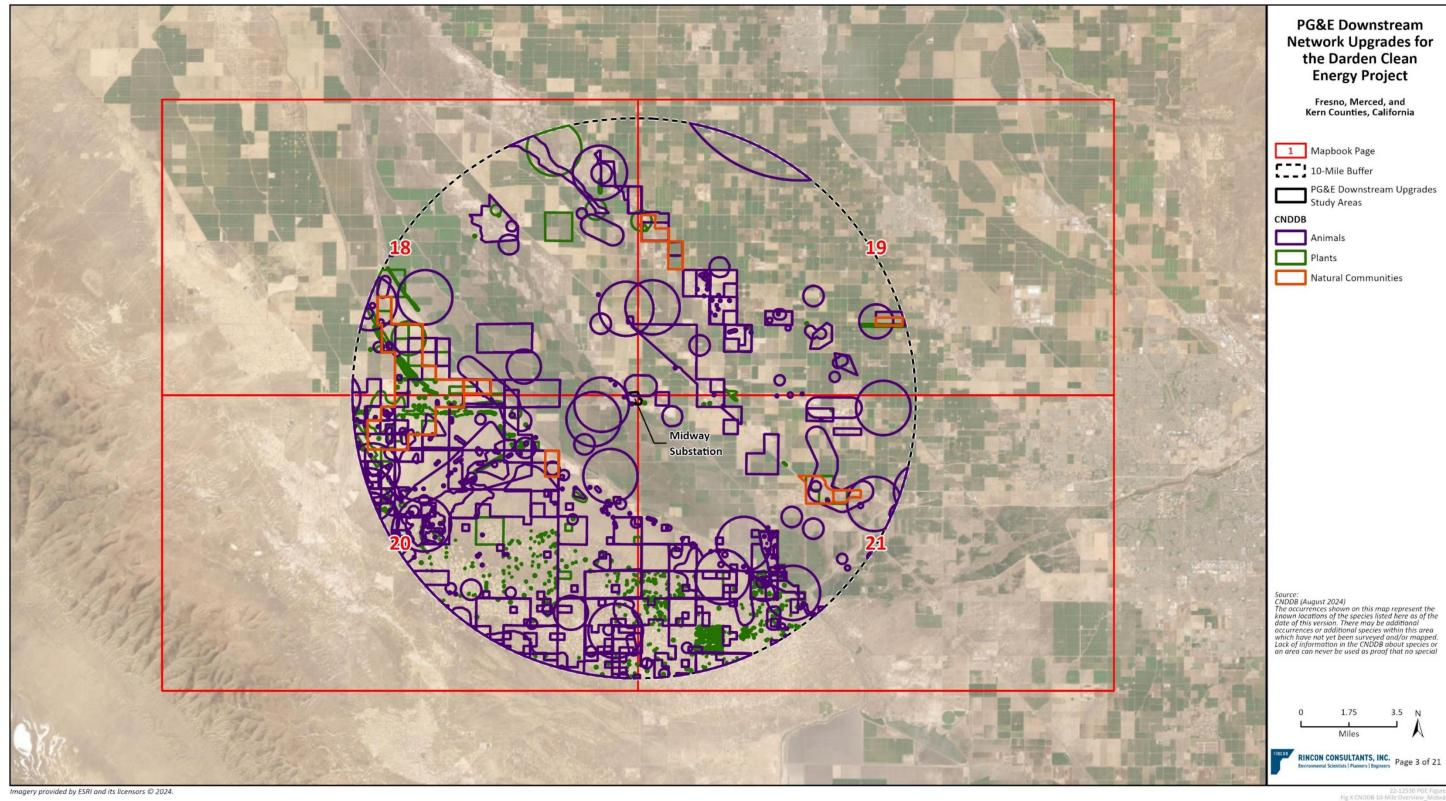


Figure 7c CNDDB 10-Mile Search Results



Addendum to the Biological Resources Assessment for the Darden Clean Energy Project

Figure 7d CNDDB 10-Mile Search Results

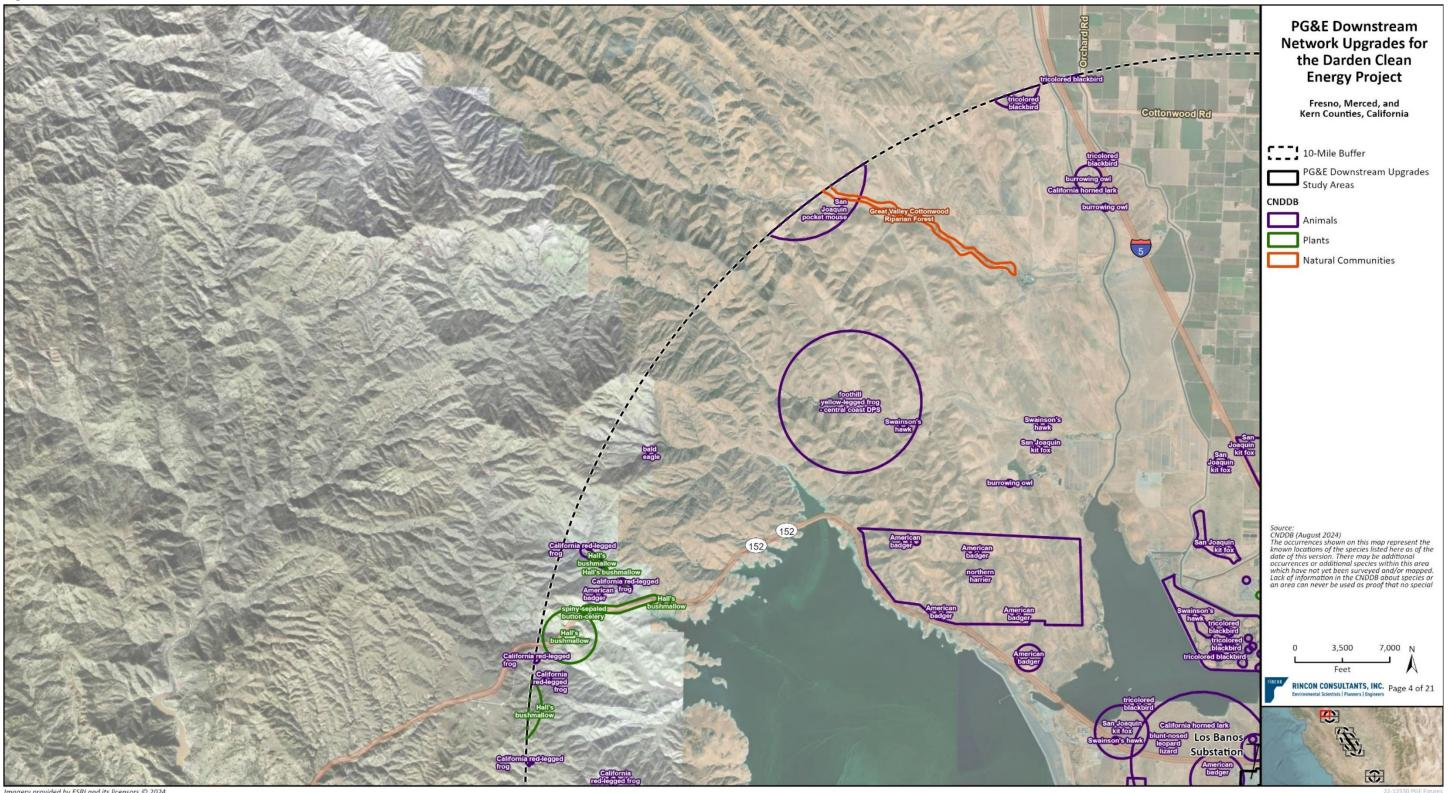


Figure 7e CNDDB 10-Mile Search Results

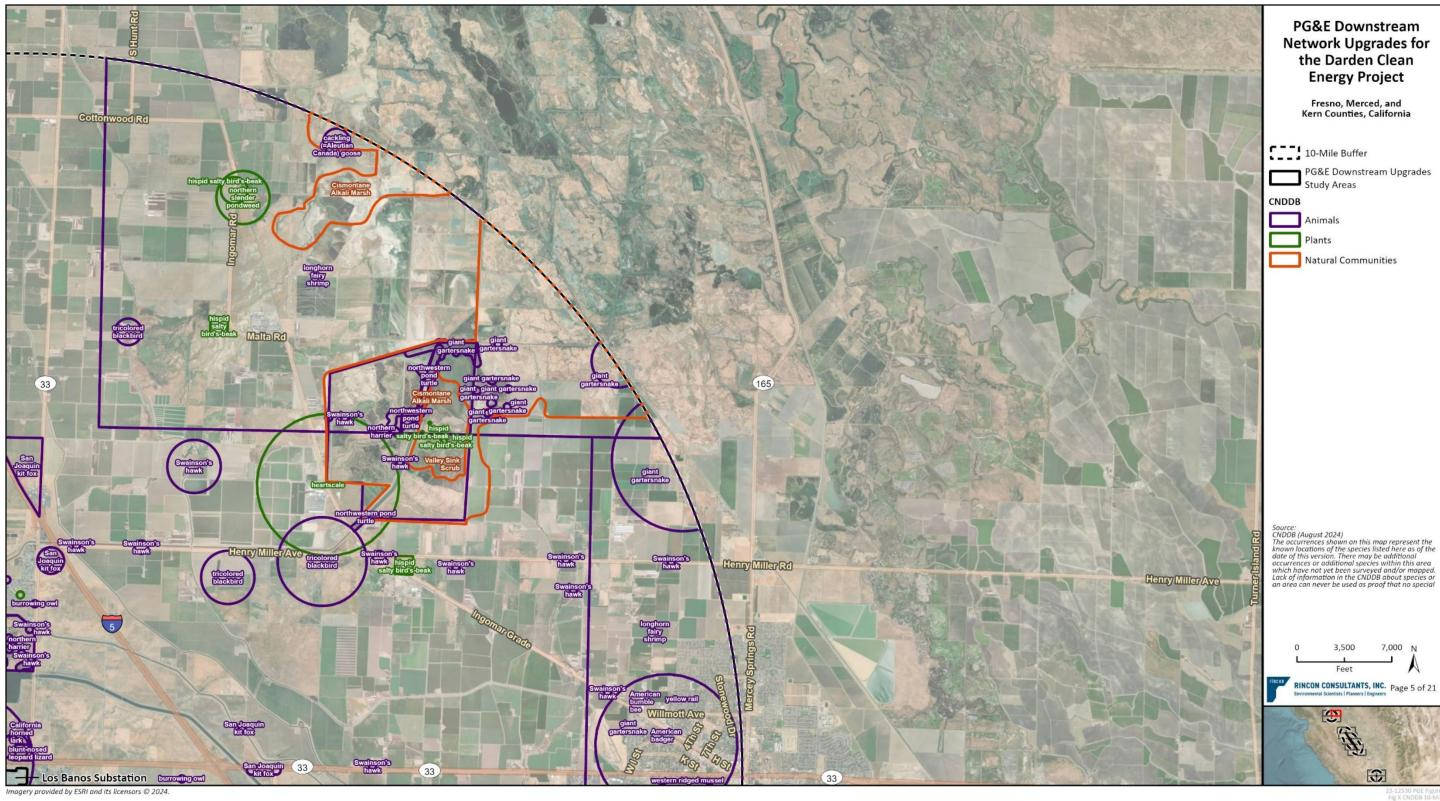
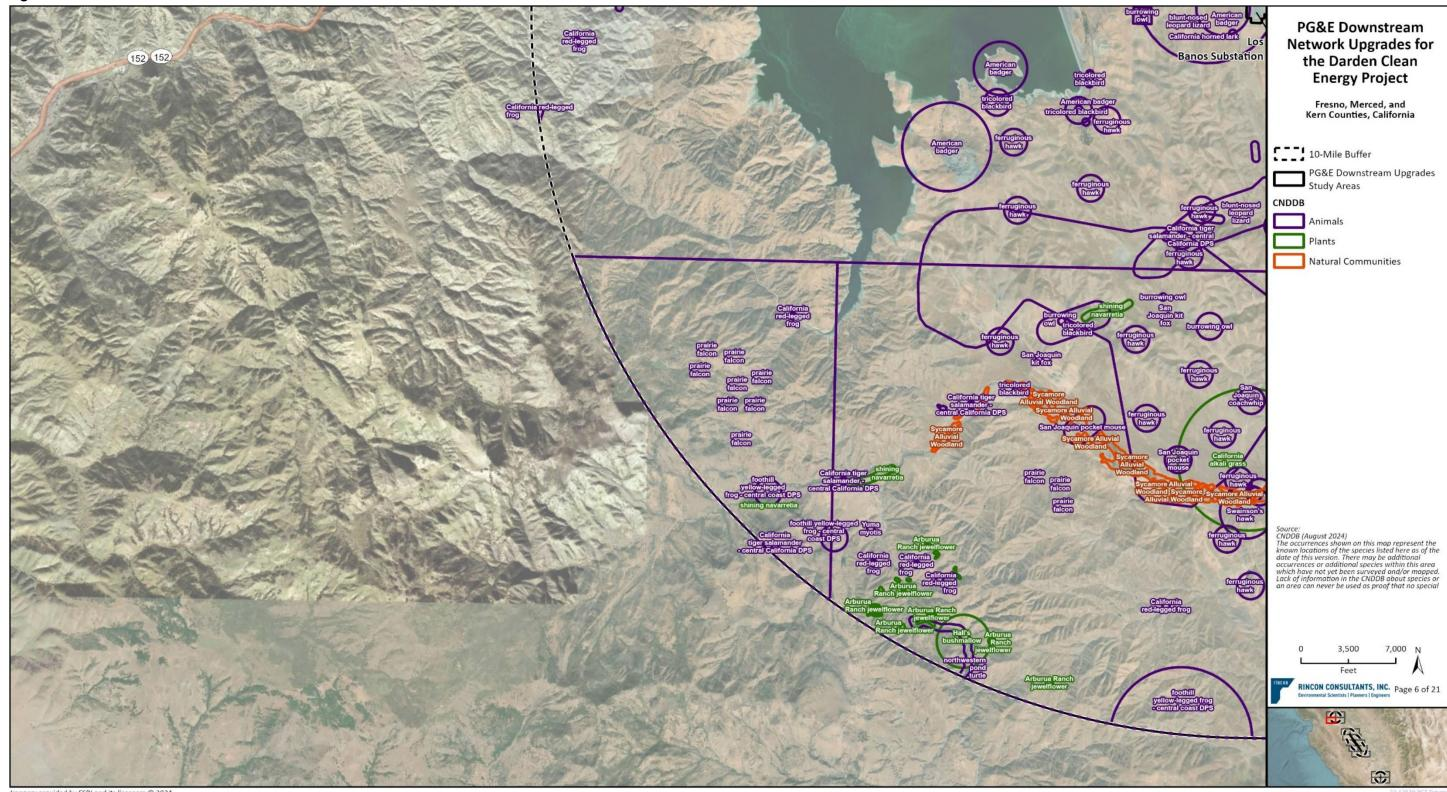


Figure 7f CNDDB 10-Mile Search Results



Imagery provided by ESRI and its licensors © 2024.

22-12530 PGE Figure Fig X CNDDB 10-Mile

Los Banos 33 33 **PG&E Downstream** Substation **Network Upgrades for** the Darden Clean **Energy Project** Fresno, Merced, and Kern Counties, California 10-Mile Buffer PG&E Downstream Upgrades Study Areas **CNDDB** Animals Natural Communities Source:
CNDDB (August 2024)
The occurrences shown on this map represent the known locations of the species listed here as of the date of this version. There may be additional occurrences or additional species within this area which have not yet been surveyed and/or mapped. Lack of information in the CNDDB about species or an area can never be used as proof that no special RINCON CONSULTANTS, INC. Page 7 of 21

Figure 7g CNDDB 10-Mile Search Results

Figure 7h CNDDB 10-Mile Search Results

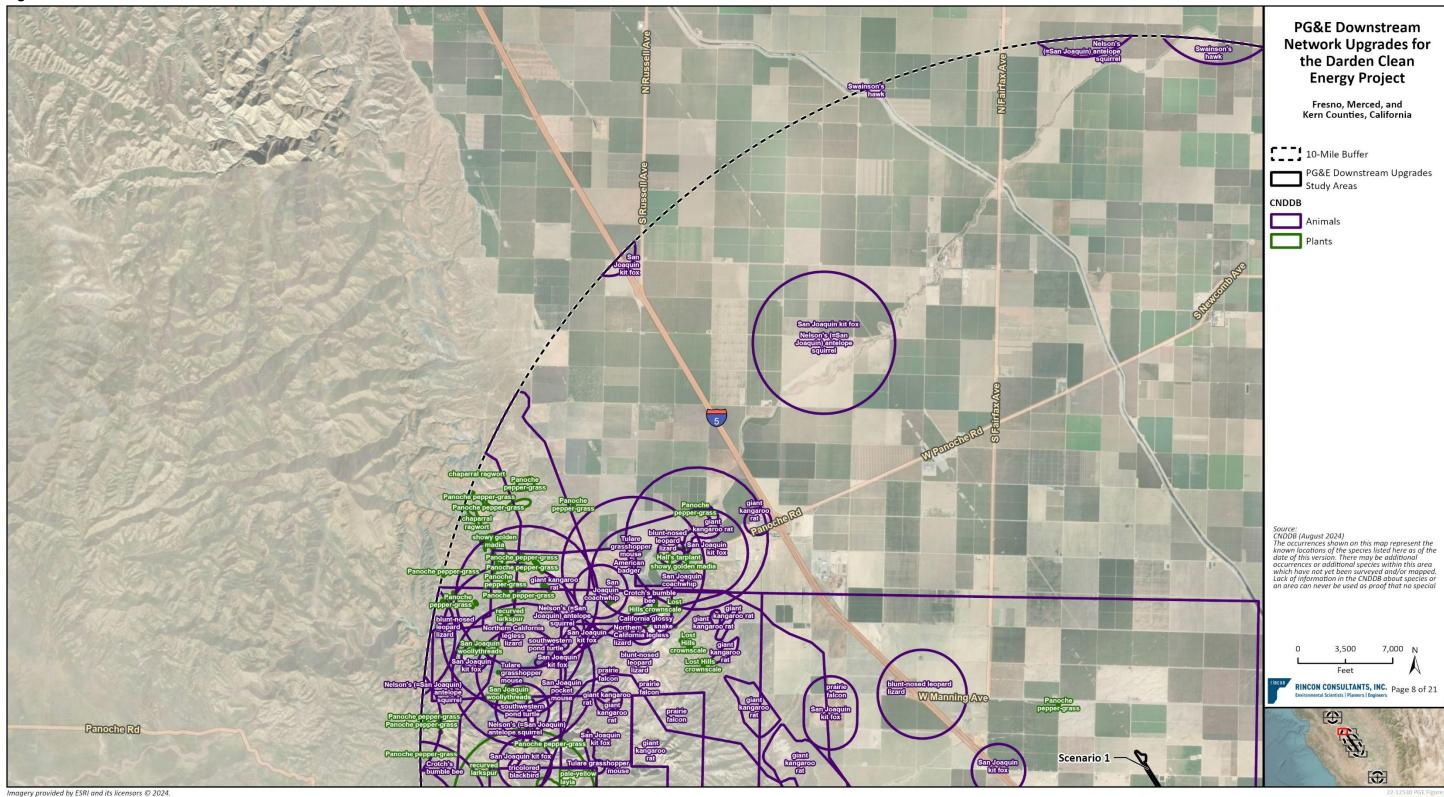


Figure 7i CNDDB 10-Mile Search Results

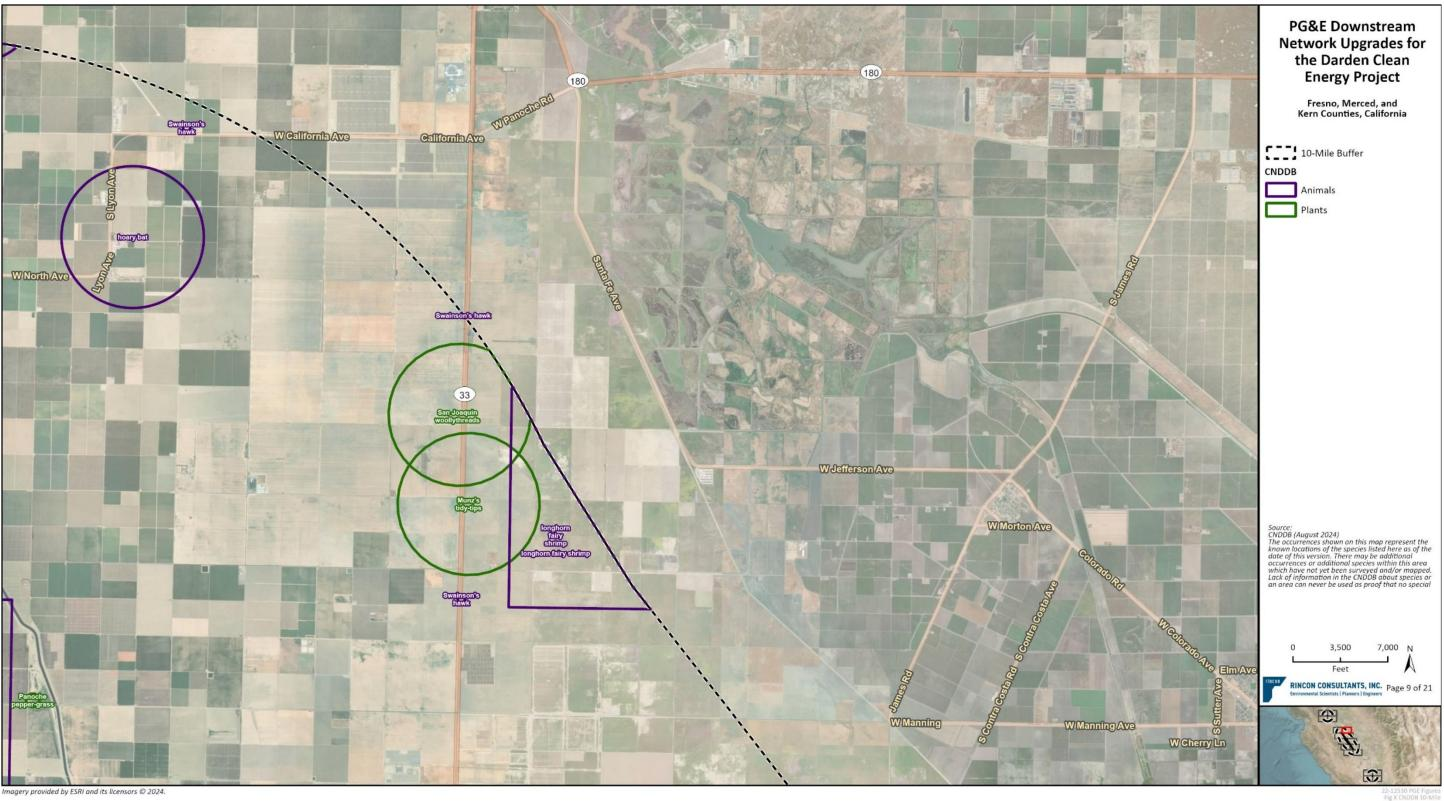


Figure 7j CNDDB 10-Mile Search Results

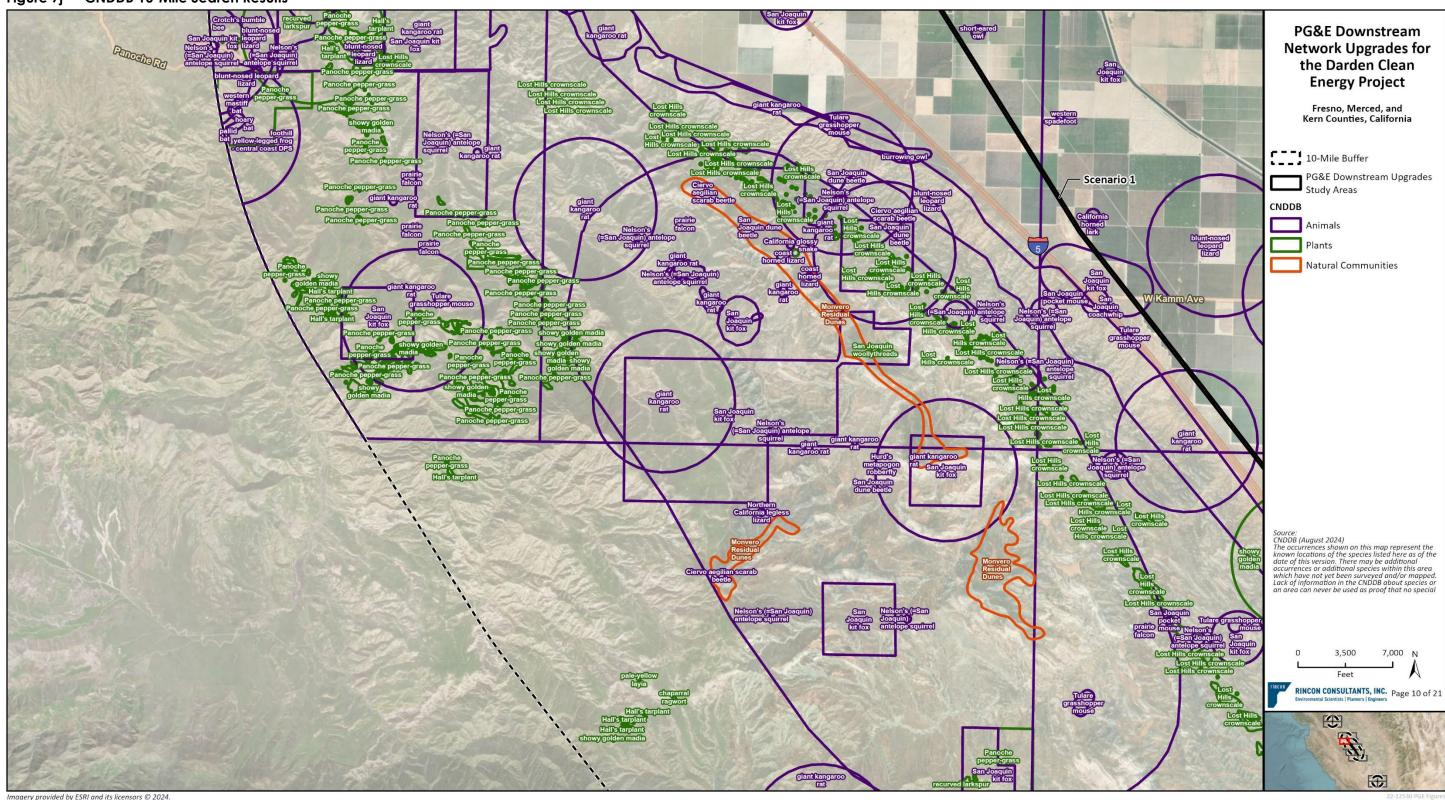


Figure 7k CNDDB 10-Mile Search Results

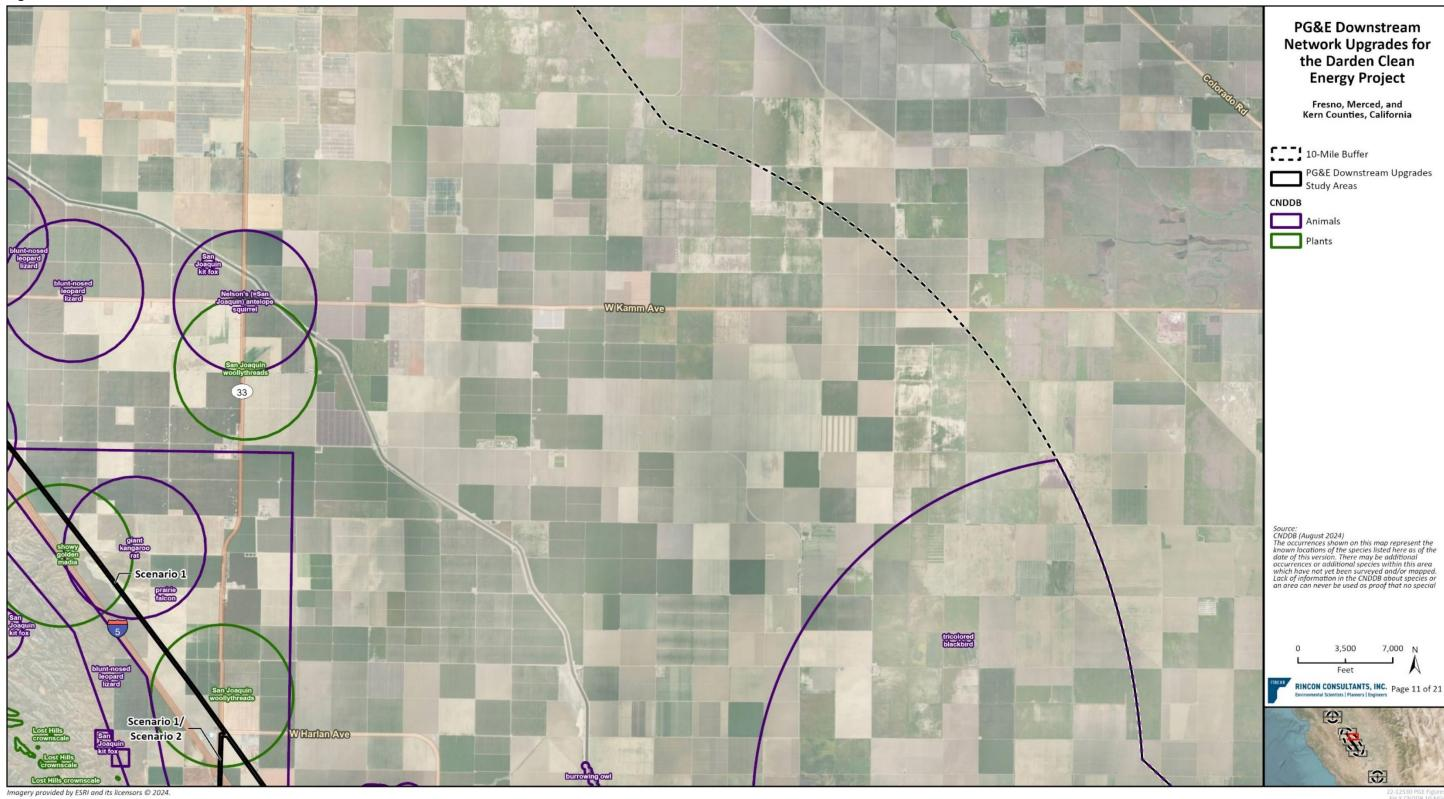


Figure 7I CNDDB 10-Mile Search Results

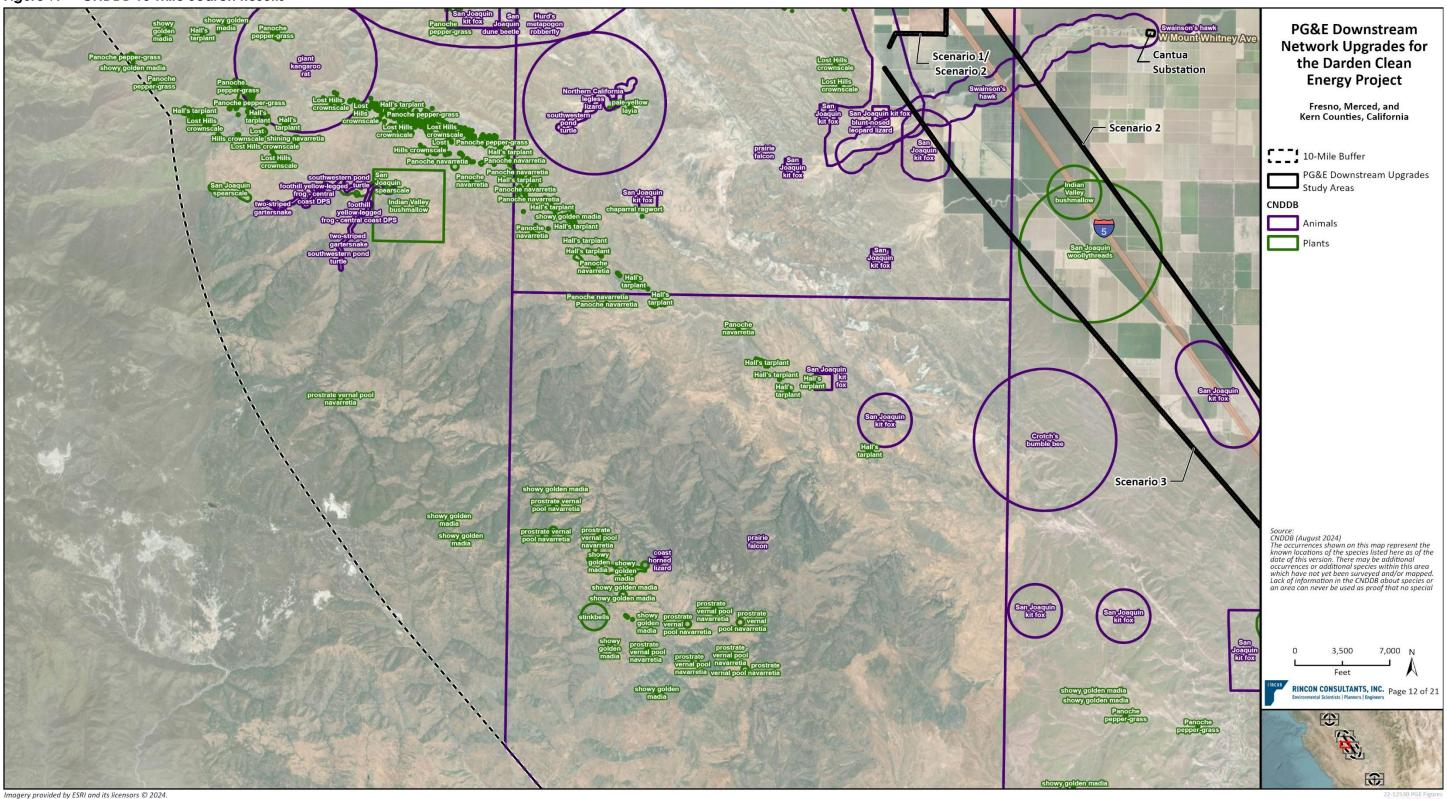


Figure 7m CNDDB 10-Mile Search Results



Figure 7n CNDDB 10-Mile Search Results

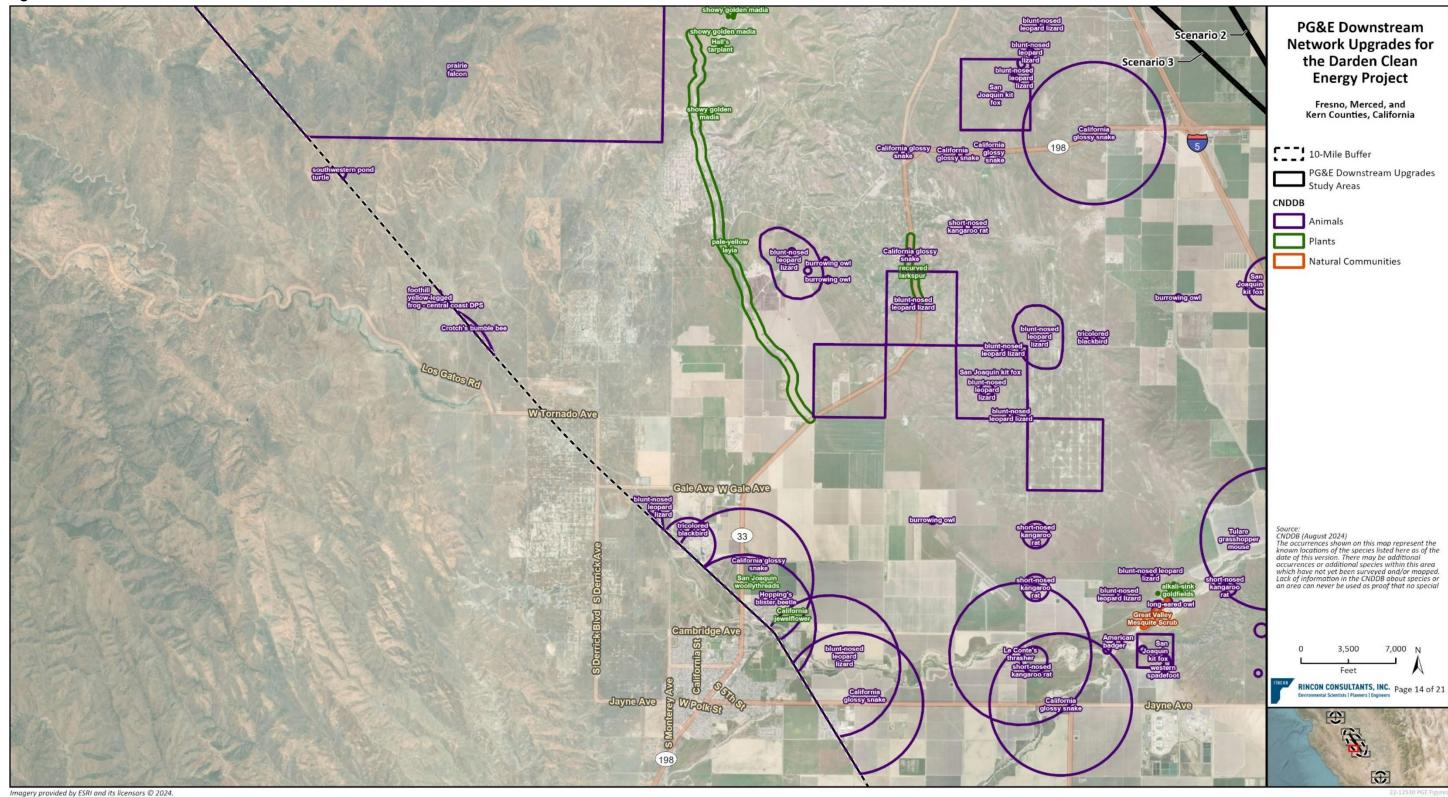
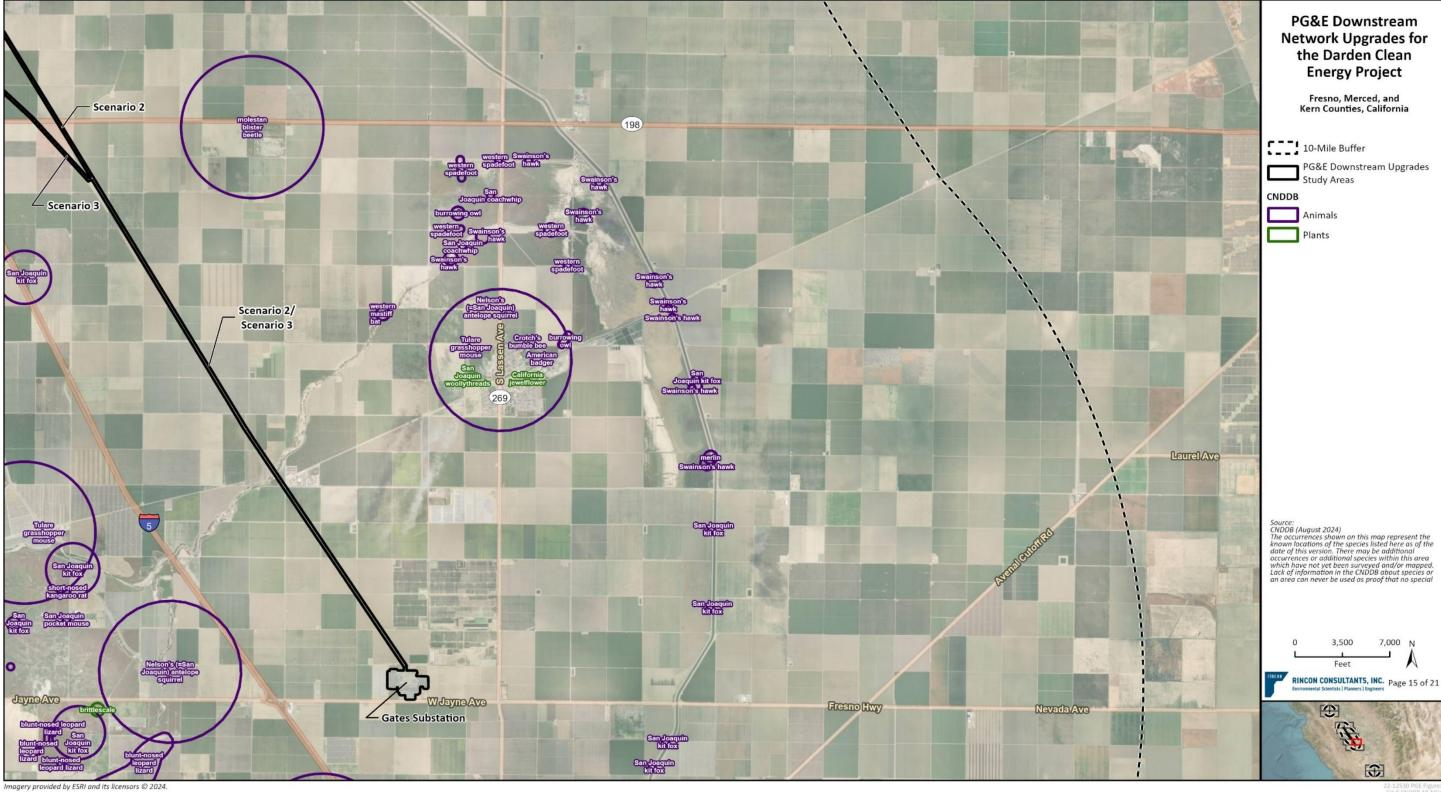


Figure 70 CNDDB 10-Mile Search Results



Addendum to the Biological Resources Assessment for the Darden Clean Energy Project

Figure 7p CNDDB 10-Mile Search Results

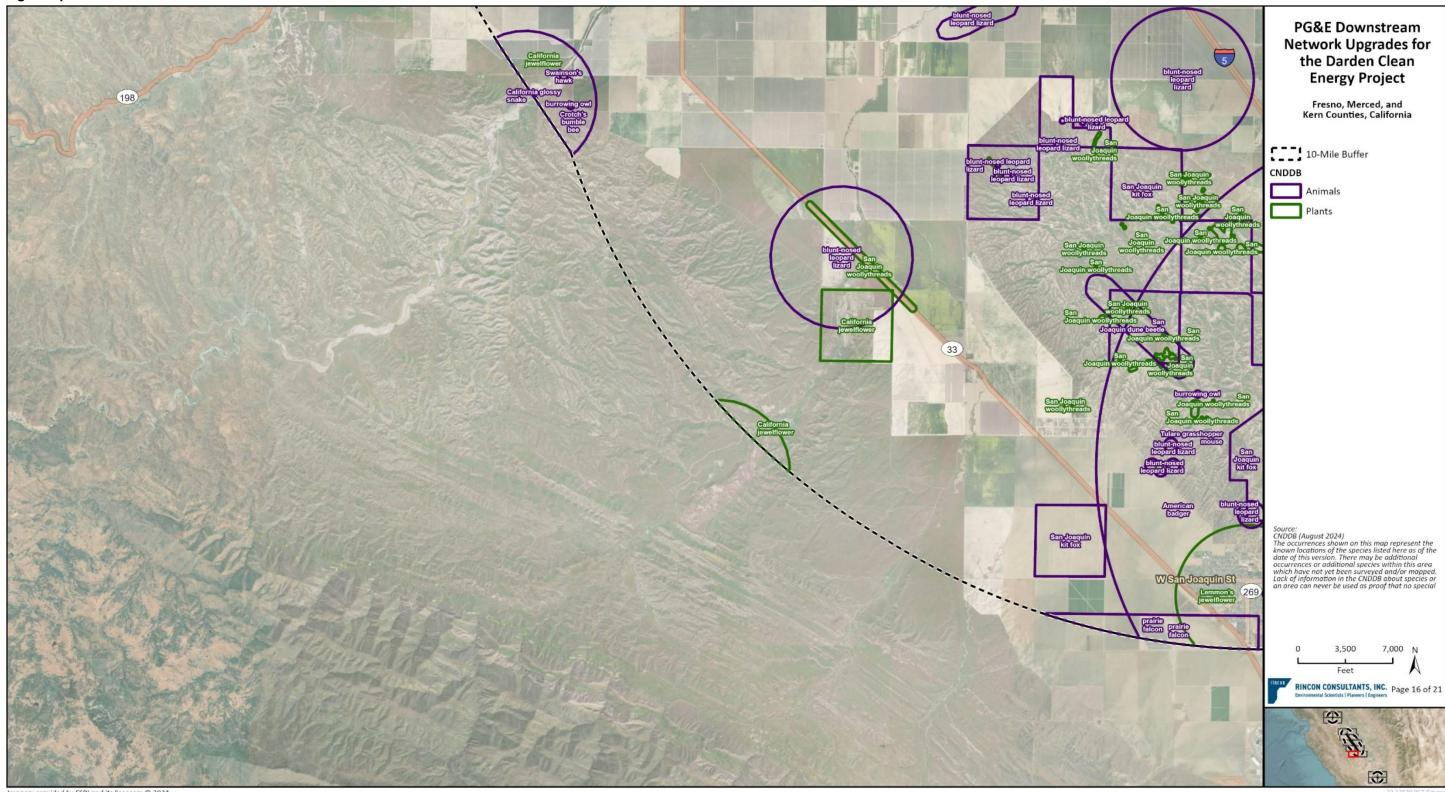


Figure 7q CNDDB 10-Mile Search Results

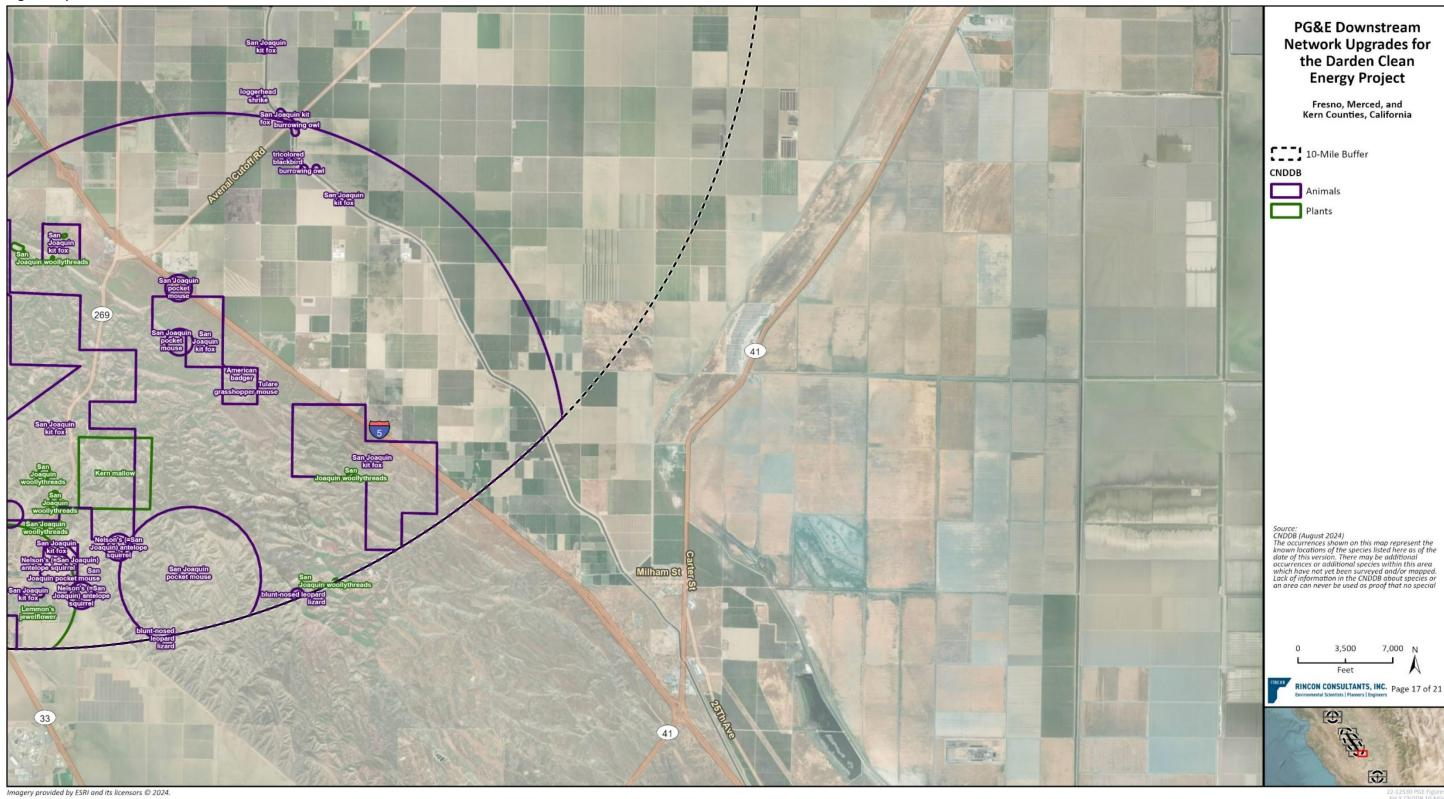


Figure 7r CNDDB 10-Mile Search Results

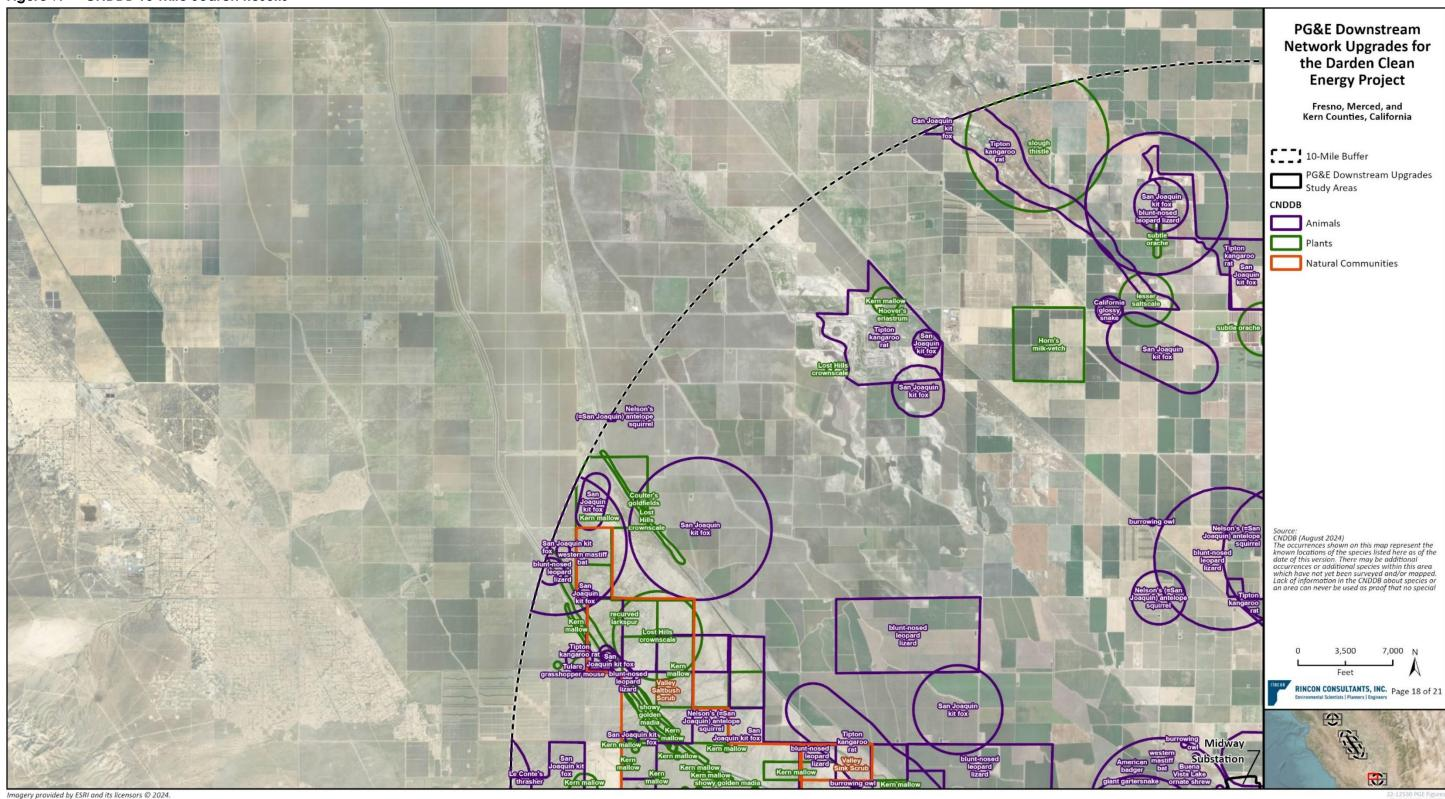


Figure 7s CNDDB 10-Mile Search Results

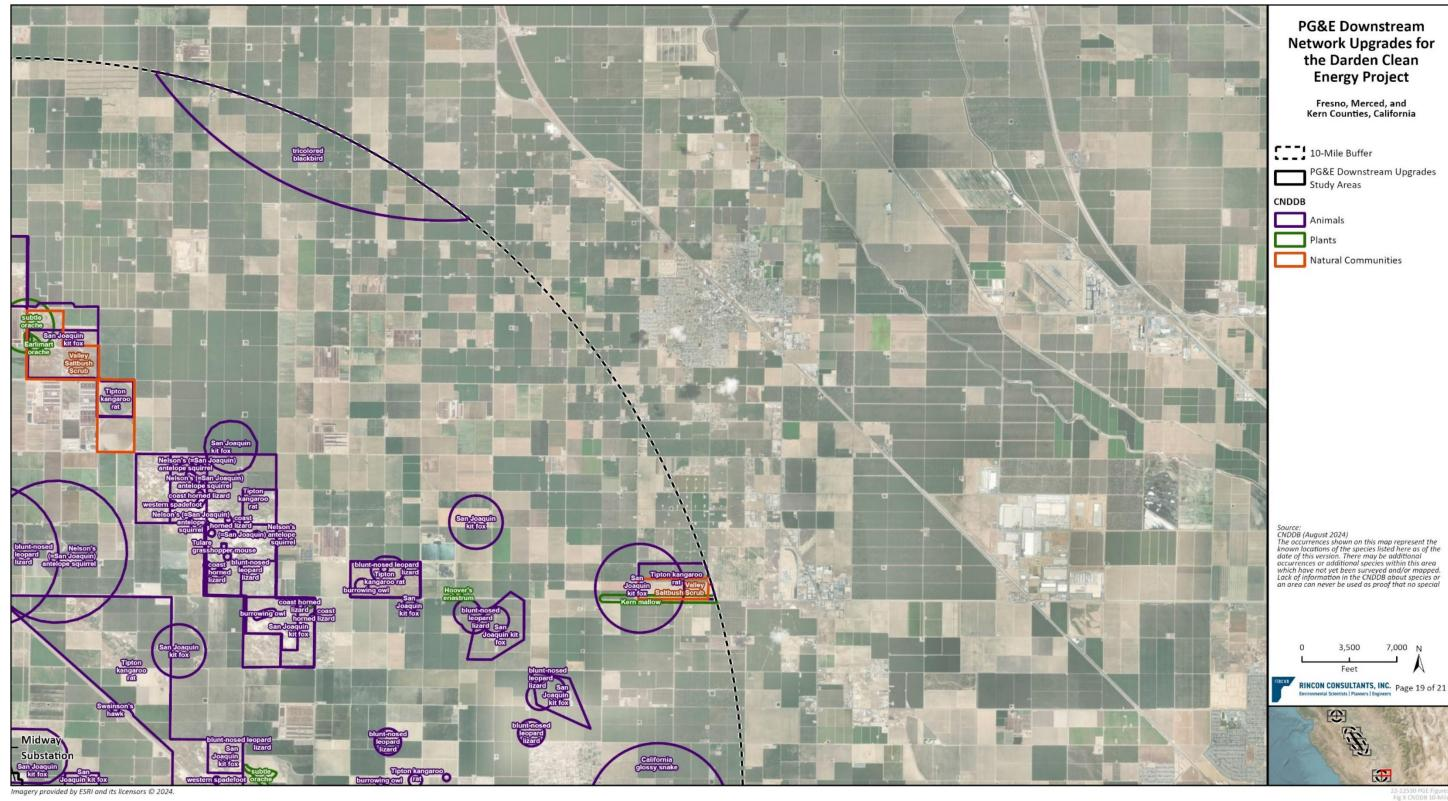


Figure 7t CNDDB 10-Mile Search Results

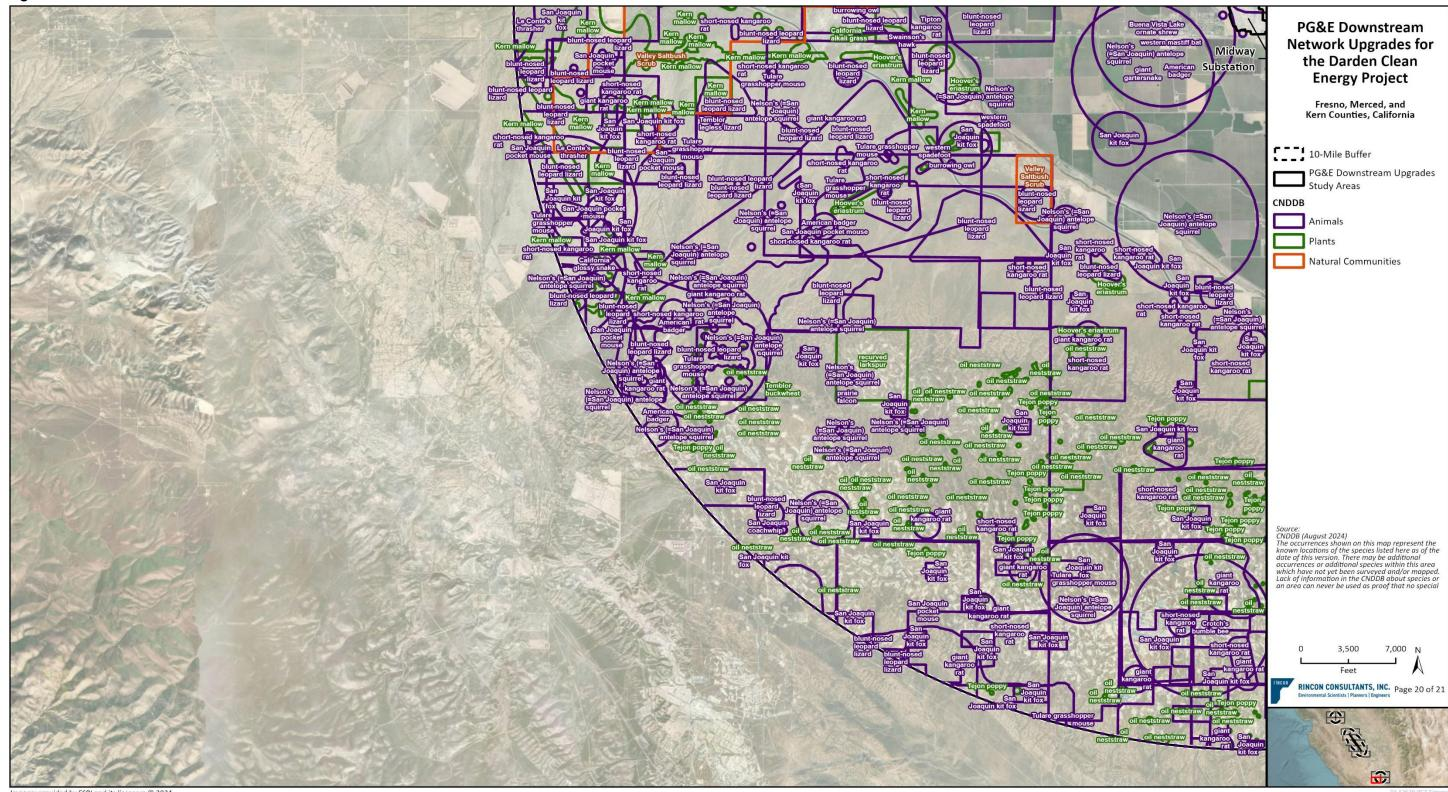


Figure 7u CNDDB 10-Mile Search Results

