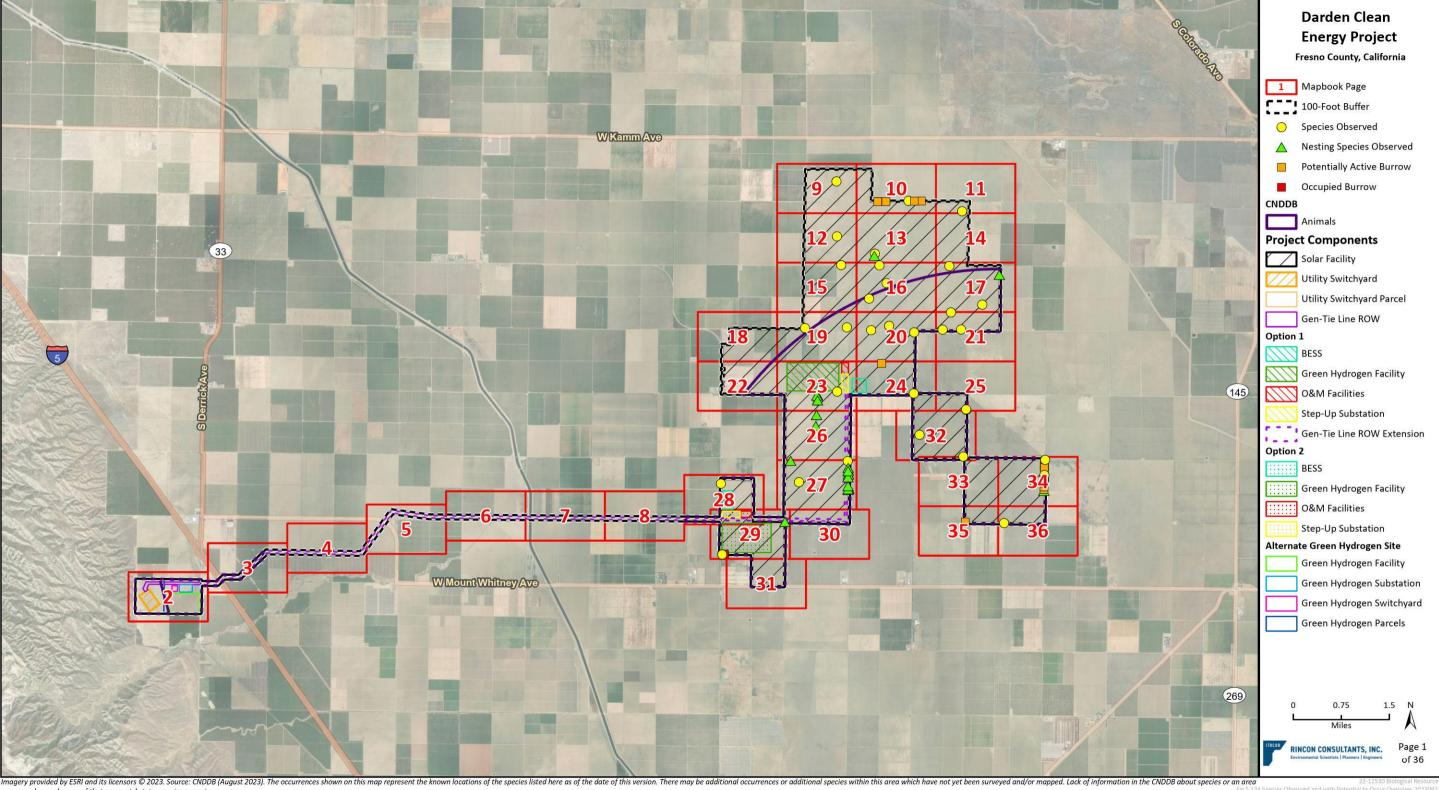
| DOCKETED         |   |
|------------------|---|
| Docket Number:   | 23-OPT-02   |
| Project Title:   | Darden Clean Energy Project   |
| TN #:            | 253534  |
| Document Title:  | Appendix R Species Observed and with Potential to Occur and 10-mile CNDDB_Darden Clean Energy |
| Description:     | Species Observed and with Potential to Occur and 10-mile CNDDB                                |
| Filer:           | Evelyn Langsdale  |
| Organization:    | Rincon Consultants  |
| Submitter Role:  | Applicant Consultant  |
| Submission Date: | 12/6/2023 12:49:42 PM   |
| Docketed Date:   | 12/6/2023   |




Species Observed and with Potential to Occur and 10-mile CNDDB












Imagery provided by ESRI and its licensors © 2023.





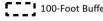






Darden Clean **Energy Project** 

Fresno County, California

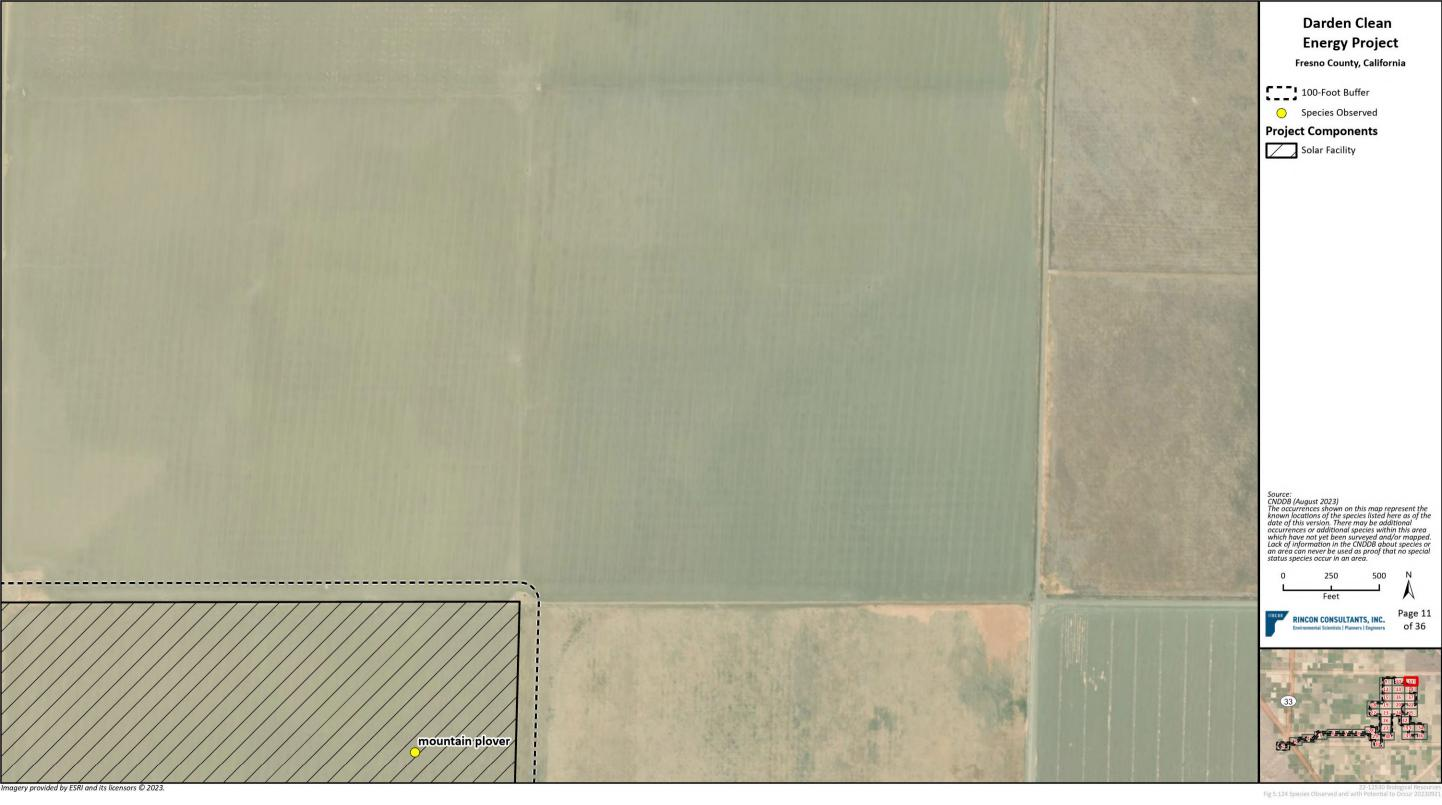


Source:
CNDDB (August 2023)
The occurrences shown on this map represent the known locations of the species listed here as of the date of this version. There may be additional occurrences or additional species within this area which have not yet been surveyed and/or mapped. Lack of information in the CNDDB about species or an area can never be used as proof that no special status species occur in an area.













**Darden Clean Energy Project** 

Fresno County, California


100-Foot Buffer

Species Observed

△ Nesting Species Observed


**Project Components** 

Source: CNDDB (August 2023)
The occurrences shown on this map represent the known locations of the species listed here as of the date of this version. There may be additional occurrences or additional species within this area which have not yet been surveyed and/or mapped. Lack of information in the CNDDB about species or an area can never be used as proof that no special status species occur in an area.

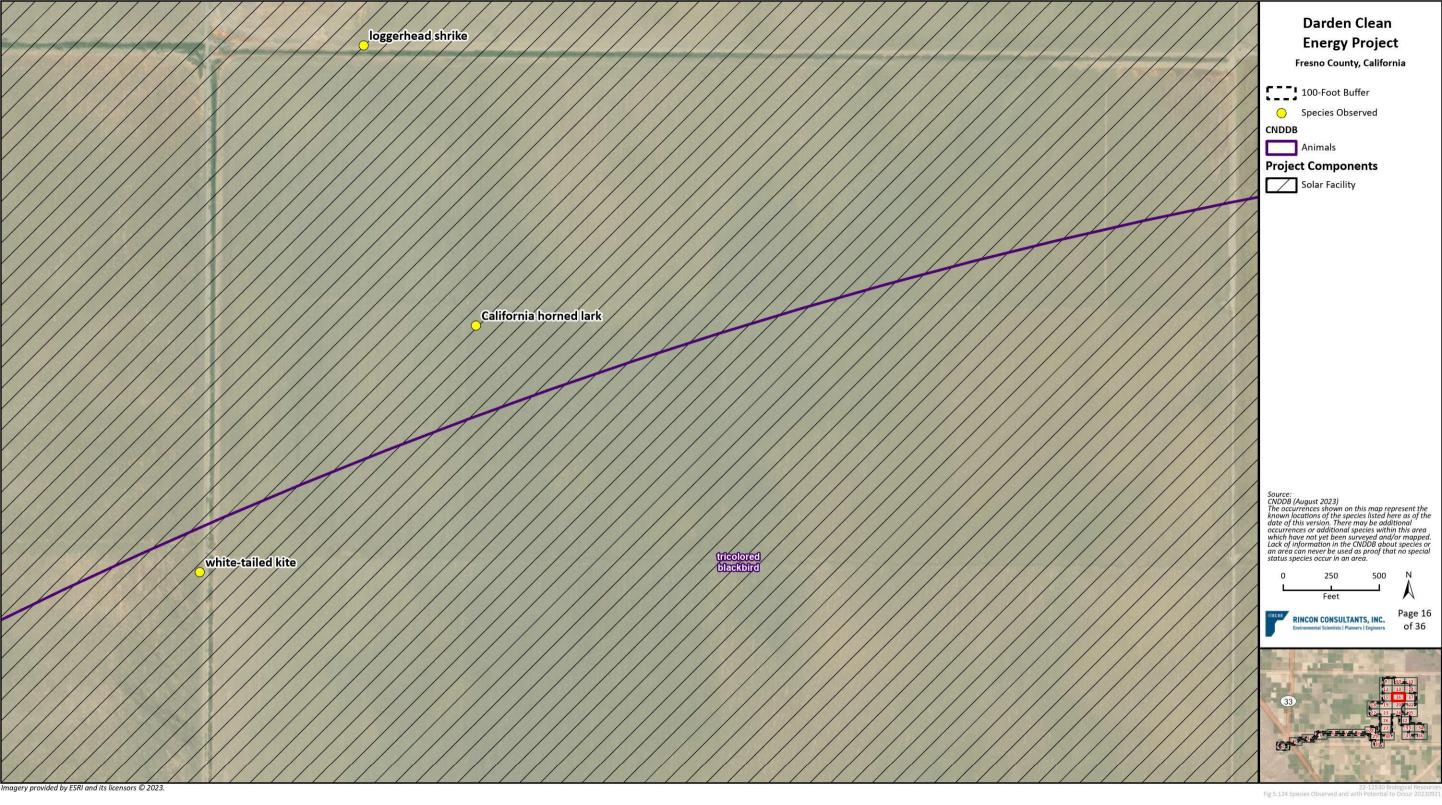





RINCON CONSULTANTS, INC.









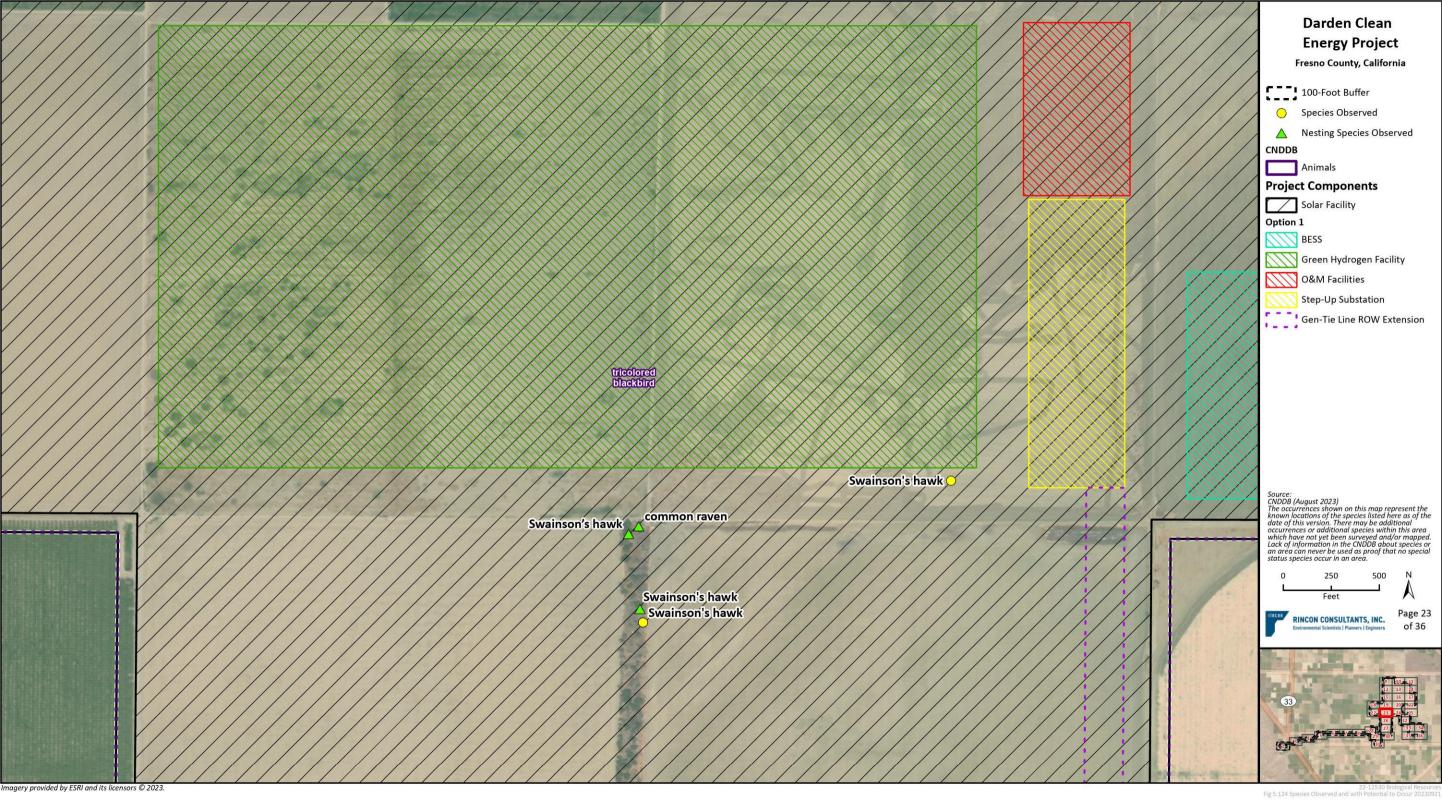


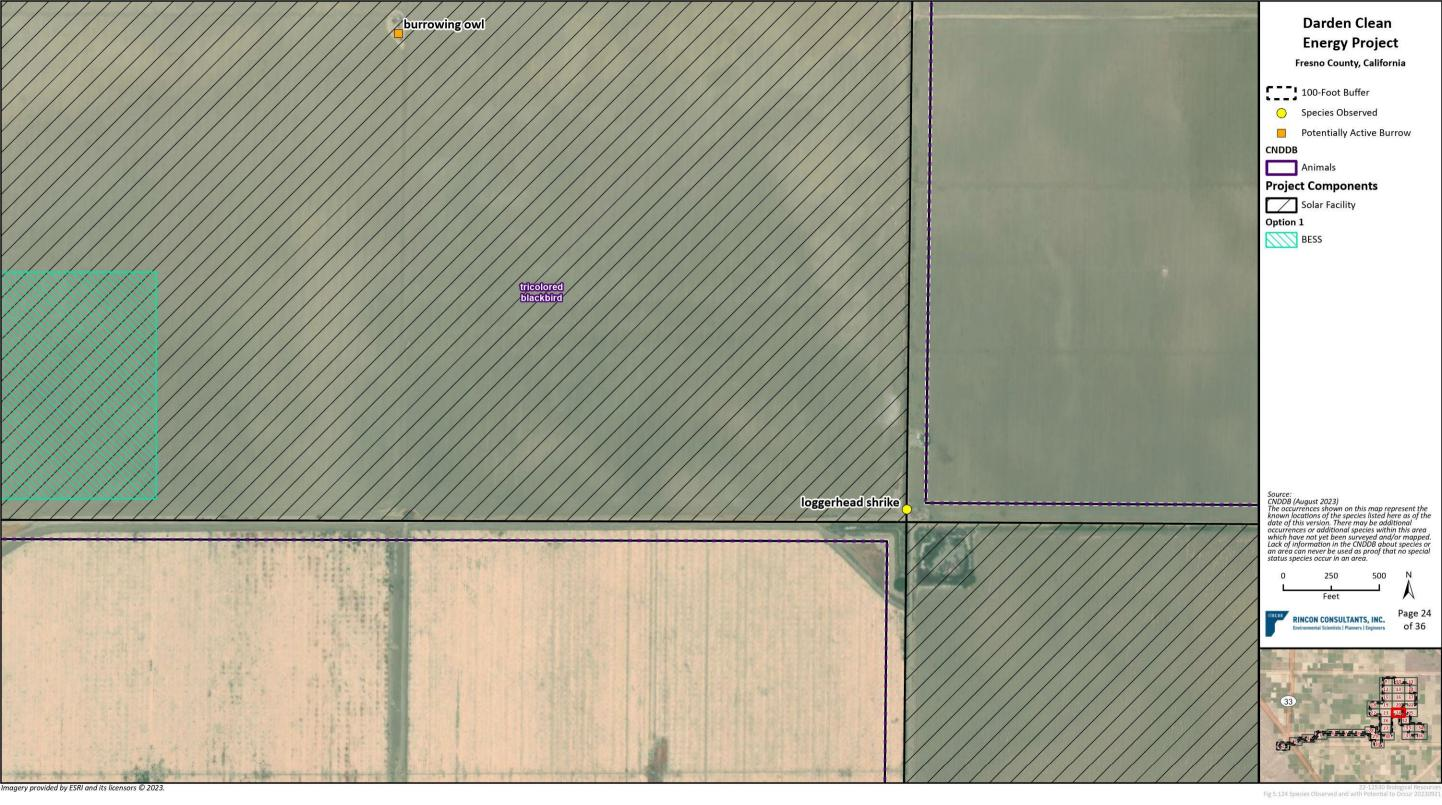




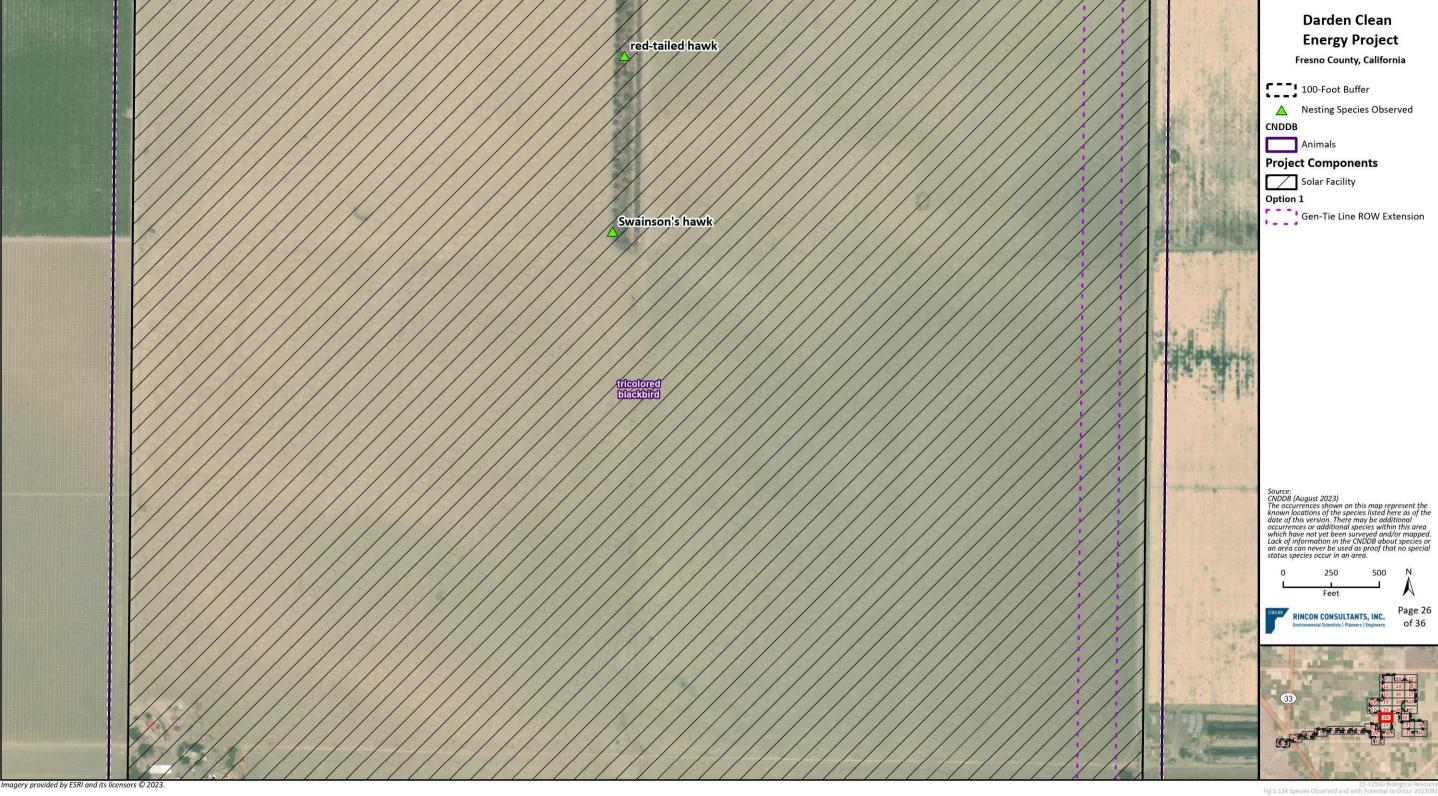














**Darden Clean Energy Project** 

Fresno County, California

100-Foot Buffer

Species Observed

△ Nesting Species Observed

**CNDDB** 

Animals

**Project Components** 

Solar Facility

Option 1

Gen-Tie Line ROW Extension

Source: CNDDB (August 2023)
The occurrences shown on this map represent the known locations of the species listed here as of the date of this version. There may be additional occurrences or additional species within this area which have not yet been surveyed and/or mapped. Lack of information in the CNDDB about species or an area can never be used as proof that no special status species occur in an area.



RINCON CONSULTANTS, INC.







