DOCKETED	
Docket Number:	20-SPPE-02
Project Title:	Lafayette Backup Generating Facility
TN #:	233041-4
Document Title:	LBGF SPPE Application - Part 4 - App D cont
Description:	N/A
Filer:	Scott Galati
Organization:	DayZenLLC
Submitter Role:	Applicant Representative
Submission Date:	5/20/2020 1:47:22 PM
Docketed Date:	5/20/2020

## APPENDIX F

# **AERIAL PHOTOGRAPHS**

# 2845 Lafayette Street

2845 Lafayette Street Santa Clara, CA 95050

Inquiry Number: 5266256.12 April 20, 2018

# The EDR Aerial Photo Decade Package



6 Armstrong Road, 4th floor Shelton, CT 06484 Toll Free: 800.352.0050 www.edrnet.com

# EDR Aerial Photo Decade Package

## Site Name:

### Client Name:

2845 Lafayette Street 2845 Lafayette Street Santa Clara, CA 95050 EDR Inquiry # 5266256.12

## ATC Group Services LLC 2400 Camino Ramon, Suite 360 San Ramon, CA 94583 Contact: Gyan Rusconi-Rodrigues



Environmental Data Resources, Inc. (EDR) Aerial Photo Decade Package is a screening tool designed to assist environmental professionals in evaluating potential liability on a target property resulting from past activities. EDR's professional researchers provide digitally reproduced historical aerial photographs, and when available, provide one photo per decade.

Search	Results:			
<u>Year</u>	Scale	Details	Source	
2014	1"=500'	Flight Year: 2014	USDA/NAIP	
2010	1"=500'	Flight Year: 2010	USDA/NAIP	
2006	1"=500'	Flight Year: 2006	USDA/NAIP	
1998	1"=500'	Flight Date: September 06, 1998	USDA	
1993	1"=500'	Acquisition Date: June 12, 1993	USGS/DOQQ	
1982	1"=500'	Flight Date: July 05, 1982	USDA	
1974	1"=500'	Flight Date: June 06, 1974	USGS	
1968	1"=500'	Flight Date: June 14, 1968	USGS	
1963	1"=500'	Flight Date: June 23, 1963	USGS	
1956	1"=500'	Flight Date: June 09, 1956	USDA	
1950	1"=500'	Flight Date: April 01, 1950	USDA	
1948	1"=500'	Flight Date: September 26, 1948	USDA	
1939	1"=500'	Flight Date: July 31, 1939	USDA	

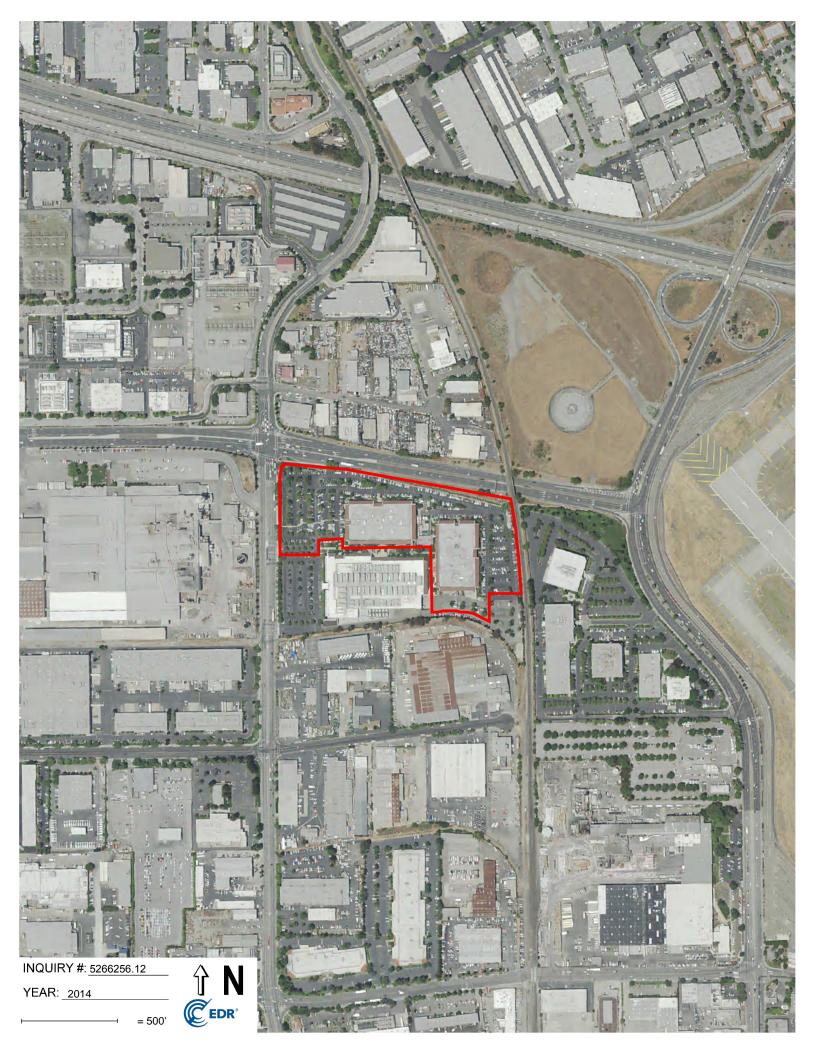
When delivered electronically by EDR, the aerial photo images included with this report are for ONE TIME USE ONLY. Further reproduction of these aerial photo images is prohibited without permission from EDR. For more information contact your EDR Account Executive.

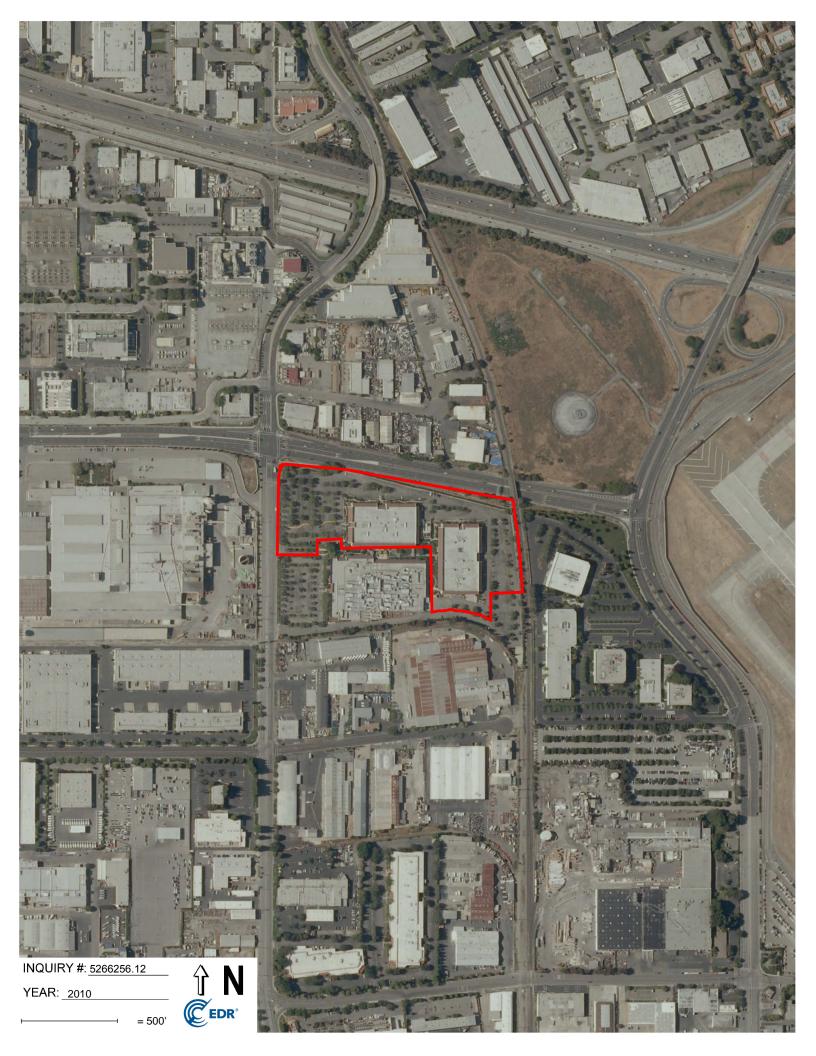
#### **Disclaimer - Copyright and Trademark Notice**

This Report contains certain information obtained from a variety of public and other sources reasonably available to Environmental Data Resources, Inc. It cannot be concluded from this Report that coverage information for the target and surrounding properties does not exist from other sources. NO WARRANTY EXPRESSED OR IMPLIED, IS MADE WHATSOEVER IN CONNECTION WITH THIS REPORT. ENVIRONMENTAL DATA RESOURCES, INC. SPECIFICALLY DISCLAIMS THE MAKING OF ANY SUCH WARRANTIES, INCLUDING WITHOUT LIMITATION, MERCHANTABILITY OR FITNESS FOR A PARTICULAR USE OR PURPOSE. ALL RISK IS ASSUMED BY THE USER. IN NO EVENT SHALL ENVIRONMENTAL DATA RESOURCES, INC. BE LIABLE TO ANYONE, WHETHER ARISING OUT OF ERRORS OR OMISSIONS, NEGLIGENCE, ACCIDENT OR ANY OTHER CAUSE, FOR ANY LOSS OF DAMAGE, INCLUDING, WITHOUT LIMITATION, SPECIAL, INCIDENTAL, CONSEQUENTIAL, OR EXEMPLARY DAMAGES. ANY LIABILITY ON THE PART OF ENVIRONMENTAL DATA RESOURCES, INC. IS STRICTLY LIMITED TO A REFUND OF THE AMOUNT PAID FOR THIS REPORT. Purchaser accepts this Report "AS IS". Any analyses, estimates, ratings, environmental risk levels or risk codes provided in this Report are provided for illustrative purposes only, and are not intended to provide, nor should they be interpreted as providing on prediction or forecast of, any environmental risk for any property. Only a Phase I Environmental Site Assessment performed by an environmental professional can provide information regarding the environmental risk for any property. Additionally, the information provided in this Report is not to be construed as legal advice.

Copyright 2018 by Environmental Data Resources, Inc. All rights reserved. Reproduction in any media or format, in whole or in part, of any report or map of Environmental Data Resources, Inc., or its affiliates, is prohibited without prior written permission.

EDR and its logos (including Sanborn and Sanborn Map) are trademarks of Environmental Data Resources, Inc. or its affiliates. All other trademarks used herein are the property of their respective owners.

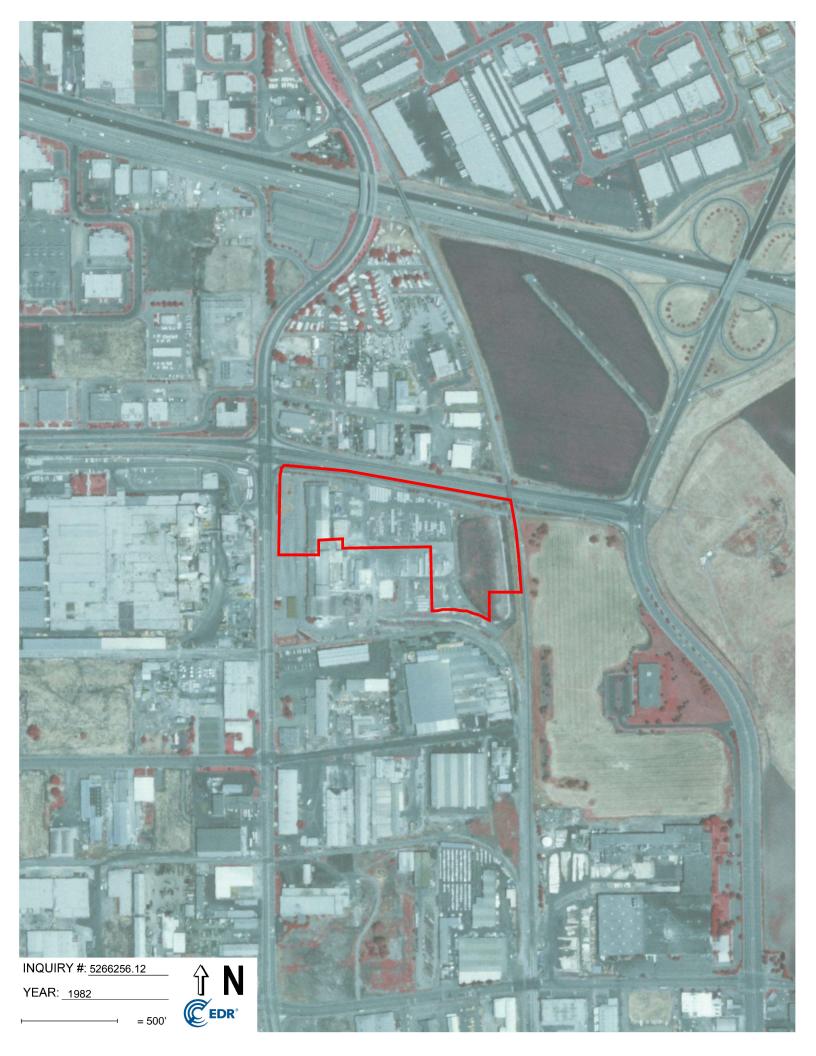




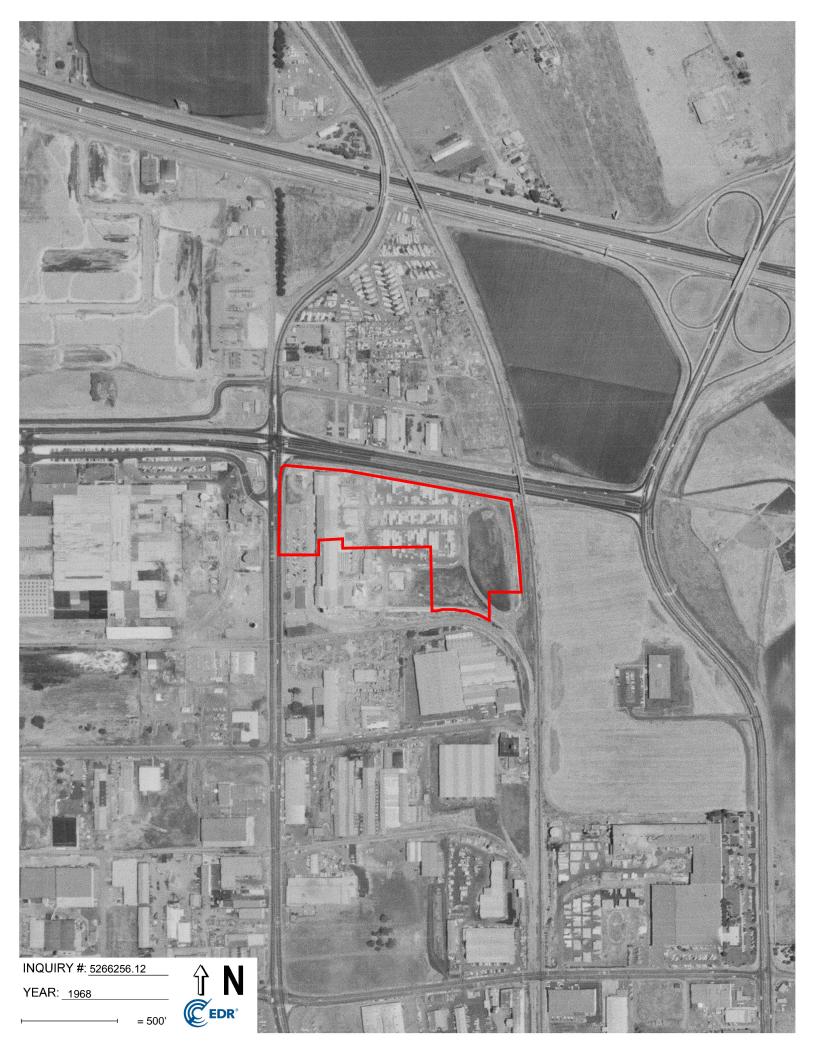




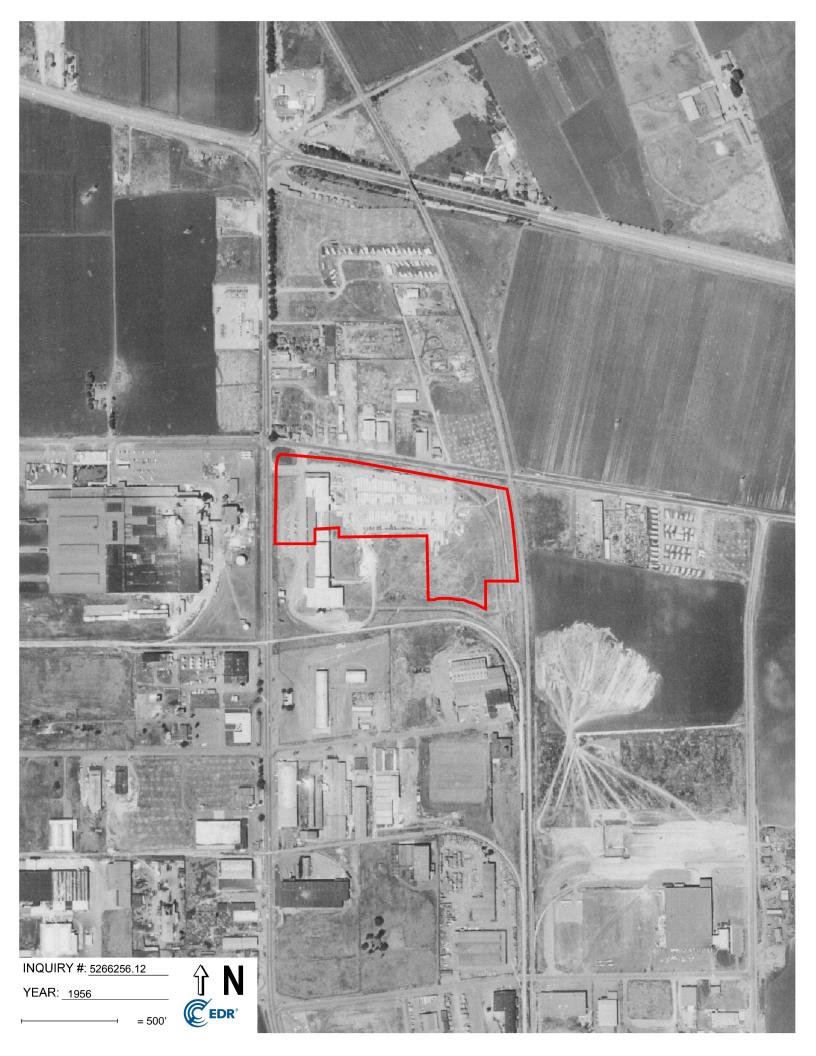




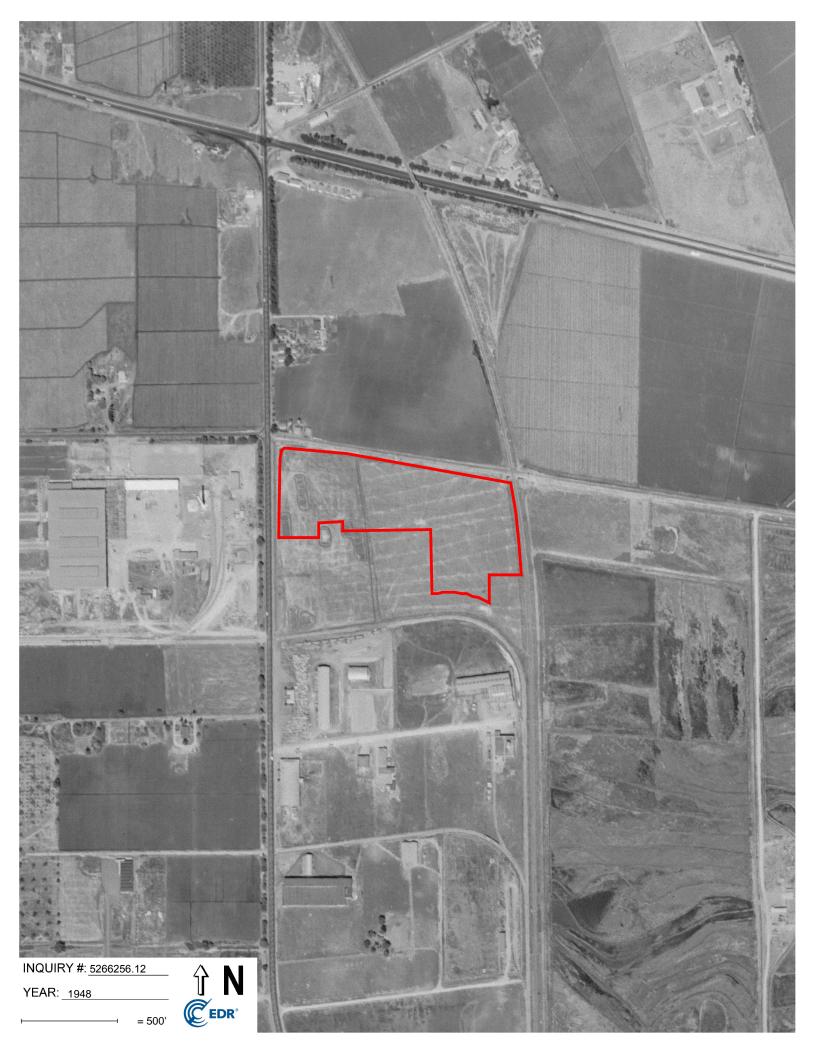














## APPENDIX G

# HISTORICAL RESEARCH DOCUMENTATION

# 2845 Lafayette Street

2845 Lafayette Street Santa Clara, CA 95050

Inquiry Number: 5266256.8 April 20, 2018

# EDR Building Permit Report

# **Target Property and Adjoining Properties**



6 Armstrong Road Shelton, CT 06484 800.352.0050 www.edrnet.com

# **TABLE OF CONTENTS**

## **SECTION**

About This Report Executive Summary Findings Glossary

> *Thank you for your business.* Please contact EDR at 1-800-352-0050 with any questions or comments.

## **Disclaimer - Copyright and Trademark Notice**

This Report contains certain information obtained from a variety of public and other sources reasonably available to Environmental Data Resources, Inc. It cannot be concluded from this Report that coverage information for the target and surrounding properties does not exist from other sources. NO WARRANTY EXPRESSED OR IMPLIED, IS MADE WHATSOEVER IN CONNECTION WITH THIS REPORT. ENVIRONMENTAL DATA RESOURCES, INC. SPECIFICALLY DISCLAIMS THE MAKING OF ANY SUCH WARRANTIES, INCLUDING WITHOUT LIMITATION, MERCHANTABILITY OR FITNESS FOR A PARTICULAR USE OR PURPOSE. ALL RISK IS ASSUMED BY THE USER. IN NO EVENT SHALL ENVIRONMENTAL DATA RESOURCES, INC. BE LIABLE TO ANYONE, WHETHER ARISING OUT OF ERRORS OR OMISSIONS, NEGLIGENCE, ACCIDENT OR ANY OTHER CAUSE, FOR ANY LOSS OR DAMAGE, INCLUDING. WITHOUT LIMITATION, SPECIAL, INCIDENTAL, CONSEQUENTIAL, OR EXEMPLARY DAMAGES. ANY LIABILITY ON THE PART OF ENVIRONMENTAL DATA RESOURCES, INC. IS STRICTLY LIMITED TO A REFUND OF THE AMOUNT PAID FOR THIS REPORT. Purchaser accepts this Report "AS IS". Any analyses, estimates, ratings, environmental risk levels or risk codes provided in this Report are provided for illustrative purposes only, and are not intended to provide, nor should they be interpreted as providing any facts regarding, or prediction orforecast of, any environmental risk for any property. Only a Phase I Environmental Site Assessment performed by an environmental professional can provide information regarding the environmental risk for any property. Additionally, the information provided in this Report is not to be construed as legal advice.

Copyright 2017 by Environmental Data Resources, Inc. All rights reserved. Reproduction in any media or format, in whole or in part, of any report or map of Environmental Data Resources, Inc. or its affiliates is prohibited without prior written permission.

EDR and its logos (including Sanborn and Sanborn Map) are trademarks of Environmental Data Resources, Inc. or its affiliates. All other trademarks used herein are the property of their respective owners.

# EDR BUILDING PERMIT REPORT

## About This Report

The EDR Building Permit Report provides a practical and efficient method to search building department records for indications of environmental conditions. Generated via a search of municipal building permit records gathered from more than 1,600 cities nationwide, this report will assist you in meeting the search requirements of EPA's Standards and Practices for All Appropriate Inquiries (40 CFR Part 312), the ASTM Standard Practice for Environmental Site Assessments (E 1527-13), or custom requirements developed for the evaluation of environmental risk associated with a parcel of real estate.

Building permit data can be used to identify current and/or former operations and structures/features of environmental concern. The data can provide information on a target property and adjoining properties such as the presence of underground storage tanks, pump islands, sumps, drywells, etc., as well as information regarding water, sewer, natural gas, electrical connection dates, and current/former septic tanks.

#### **ASTM and EPA Requirements**

ASTM E 1527-13 lists building department records as a "standard historical source," as detailed in § 8.3.4.7: "Building Department Records - The term building department records means those records of the local government in which the property is located indicating permission of the local government to construct, alter, or demolish improvements on the property." ASTM also states that "Uses in the area surrounding the property shall be identified in the report, but this task is required only to the extent that this information is revealed in the course of researching the property itself."

EPA's Standards and Practices for All Appropriate Inquires (AAI) states: "§312.24: Reviews of historical sources of information. (a) Historical documents and records must be reviewed for the purposes of achieving the objectives and performance factors of §312.20(e) and (f). Historical documents and records may include, but are not limited to, aerial photographs, fire insurance maps, building department records, chain of title documents, and land use records."

#### Methodology

EDR has developed the EDR Building Permit Report through our partnership with BuildFax, the nation's largest repository of building department records. BuildFax collects, updates, and manages building department records from local municipal governments. The database now includes 30 million permits, on more than 10 million properties across 1,600 cities in the United States.

The EDR Building Permit Report comprises local municipal building permit records, gathered directly from local jurisdictions, including both target property and adjoining properties. Years of coverage vary by municipality. Data reported includes (where available): date of permit, permit type, permit number, status, valuation, contractor company, contractor name, and description.

Incoming permit data is checked at seven stages in a regimented quality control process, from initial data source interview, to data preparation, through final auditing. To ensure the building department is accurate, each of the seven quality control stages contains, on average, 15 additional quality checks, resulting in a process of approximately 105 quality control "touch points."

For more information about the EDR Building Permit Report, please contact your EDR Account Executive at (800) 352-0050.





# **EXECUTIVE SUMMARY: SEARCH DOCUMENTATION**

A search of building department records was conducted by Environmental Data Resources, Inc (EDR) on behalf of ATC Group Services LLC on Apr 20, 2018.

## TARGET PROPERTY

2845 Lafayette Street Santa Clara, CA 95050

## SEARCH METHODS

EDR searches available lists for both the Target Property and Surrounding Properties.

## RESEARCH SUMMARY

Building permits identified: YES

The following research sources were consulted in the preparation of this report. An "X" indicates where information was identified in the source and provided in this report.

## Santa Clara

<u>Year</u>	Source	<u>TP</u>	<u>Adjoining</u>
2018	City of Santa Clara, Building Inspection Division		
2017	City of Santa Clara, Building Inspection Division		
2016	City of Santa Clara, Building Inspection Division		Х
	City of Santa Clara, Building Inspection Division	Х	
2015	City of Santa Clara, Building Inspection Division		Х
	City of Santa Clara, Building Inspection Division	Х	
2014	City of Santa Clara, Building Inspection Division		Х
	City of Santa Clara, Building Inspection Division	Х	
2013	City of Santa Clara, Building Inspection Division		Х
	City of Santa Clara, Building Inspection Division	Х	
2012	City of Santa Clara, Building Inspection Division		Х
	City of Santa Clara, Building Inspection Division	Х	
2011	City of Santa Clara, Building Inspection Division		Х
2010	City of Santa Clara, Building Inspection Division		Х
2009	City of Santa Clara, Building Inspection Division		Х
	City of Santa Clara, Building Inspection Division	Х	
2008	City of Santa Clara, Building Inspection Division		Х
2007	City of Santa Clara, Building Inspection Division		Х
2006	City of Santa Clara, Building Inspection Division		Х
2005	City of Santa Clara, Building Inspection Division		
2004	City of Santa Clara, Building Inspection Division		Х
2003	City of Santa Clara, Building Inspection Division		Х
2002	City of Santa Clara, Building Inspection Division		Х
2001	City of Santa Clara, Building Inspection Division		
2000	City of Santa Clara, Building Inspection Division		
1999	City of Santa Clara, Building Inspection Division		
1998	City of Santa Clara, Building Inspection Division		
1997	City of Santa Clara, Building Inspection Division		

# **EXECUTIVE SUMMARY: SEARCH DOCUMENTATION**

<u>Year</u>	<u>Source</u>	<u>TP</u>	<u>Adjoining</u>
1996	City of Santa Clara, Building Inspection Division		
1995	City of Santa Clara, Building Inspection Division		
1994	City of Santa Clara, Building Inspection Division		
1993	City of Santa Clara, Building Inspection Division		
1992	City of Santa Clara, Building Inspection Division		
1991	City of Santa Clara, Building Inspection Division		
1990	City of Santa Clara, Building Inspection Division		
1989	City of Santa Clara, Building Inspection Division		
1988	City of Santa Clara, Building Inspection Division		
1987	City of Santa Clara, Building Inspection Division		
1986	City of Santa Clara, Building Inspection Division		
1985	City of Santa Clara, Building Inspection Division		
1984	City of Santa Clara, Building Inspection Division		
1983	City of Santa Clara, Building Inspection Division		
1982	City of Santa Clara, Building Inspection Division		
1981	City of Santa Clara, Building Inspection Division		
1980	City of Santa Clara, Building Inspection Division		
1979	City of Santa Clara, Building Inspection Division		
1978	City of Santa Clara, Building Inspection Division		
1977	City of Santa Clara, Building Inspection Division		
1976	City of Santa Clara, Building Inspection Division		
1975	City of Santa Clara, Building Inspection Division		
1974	City of Santa Clara, Building Inspection Division		
1973	City of Santa Clara, Building Inspection Division		
1972	City of Santa Clara, Building Inspection Division		
1971	City of Santa Clara, Building Inspection Division		
1970	City of Santa Clara, Building Inspection Division		
1969	City of Santa Clara, Building Inspection Division		
1968	City of Santa Clara, Building Inspection Division		
1967	City of Santa Clara, Building Inspection Division		
1966	City of Santa Clara, Building Inspection Division		
1965	City of Santa Clara, Building Inspection Division		
1964	City of Santa Clara, Building Inspection Division		
1963	City of Santa Clara, Building Inspection Division		
1962	City of Santa Clara, Building Inspection Division		
1961	City of Santa Clara, Building Inspection Division		
1960	City of Santa Clara, Building Inspection Division		

## BUILDING DEPARTMENT RECORDS SEARCHED

Name:	Santa Clara
Years:	1960-2018
Source:	City of Santa Clara, Building Inspection Division, Santa Clara, CA
Phone:	(408) 615-2200

Name:Santa Clara County Unincorporated AreaYears:1990-2016Source:Santa Clara County, Development Services Office, SAN JOSE, CAPhone:(408) 299-5700